1	New insights on lake sediment DNA from the catchment: importance of taphonomic and analytical					
2	issues on the record quality					
3						
4	Giguet-Covex C. ^{1,2} , Ficetola G.F. ^{3,4} , Walsh K. ¹ , Poulenard J. ² , Bajard M. ² , Fouinat L. ² , Sabatier P. ² ,					
5	Gielly L. ³ , Messager E. ² , Develle A.L. ² , David F. ⁵ , Taberlet P. ³ , Brisset E. ⁶ , Guiter F. ⁶ , Sinet R. ⁶					
6	Arnaud F. ²					
7						
8	1- BioArch-Department of Archaeology, University of York, YO10 5DD, UK					
9	2- EDYTEM, UMR 5204 CNRS, Université de Savoie, Pôle Montagne, 73376 Le Bourget					
10	du Lac, France					
11	3- Univ. Grenoble Alpes, Univ. Savoie Mont Blanc, CNRS, LECA, 38000 Grenoble, France					
12	4- Department of Environmental Science and Policy, Unviersità degli Studi di Milano. Via					
13	Celoria 26, 20133 Milano, Italy					
14	5- CEREGE, UMR CNRS 7330, IRD 161-Marseille Université, Technopôle de l'Arbois					
15	Méditerranée, BP 80, 13545 Aix en Provence cedex 4, France					
16	6- IMBE, UMR CNRS 7263, IRD 237, Aix-Marseille Université, Technopôle de l'Arbois					
17	Méditerranée, BP 80F, 13545 Aix en Provence cedex 4, France					
18						
19 20	corresponding author: charline.giguet-covex@univ-smb.fr					
21						

22 Abstract

23 Over the last decade, an increasing number of studies have used lake sediment DNA to trace past 24 landscape changes, agricultural activities or human presence. However, the processes responsible for 25 lake sediment formation might affect DNA archiving via taphonomic and analytical processes. It is 26 crucial to understand these processes to ensure reliable interpretations for "palaeo" studies. Here, we 27 combined plant and mammal DNA metabarcoding analyses with sedimentological and geochemical 28 analyses from three lake-catchment systems that are characterised by different erosion dynamics. The 29 new knowledge from this approach concern the DNA sources and transfer processes. The sources of 30 eroded materials strongly affect the "catchment-DNA" concentration in the sediments. For instance, 31 erosion of upper organic and organo-mineral soil horizons provides higher amount of plant DNA in 32 lake sediments than deep horizons, bare soils or glacial flours. Moreover, high erosion rates along with 33 a well-developed hydrographic network, are proposed as factors positively affecting the representation 34 of the catchment flora. The development of open and agricultural landscapes, which favour the erosion, 35 could thus bias the reconstructed landscape trajectory. Regarding domestic animals, pastoral practices

36 and animal behaviour might affect their DNA record because they control the type of source of DNA

37 ("point" *vs.* "diffuse").

38

- Key words: ancient DNA (aDNA), extracellular DNA, catchment DNA, lake sediment DNA,
 metabarcoding, taphonomy, plant cover, agriculture, landscape archaeology
- 41

42 **1. Introduction**

43 1.1. History and potential of the lake sediment DNA 44 (sedDNA)

45 The earliest studies on ancient DNA (aDNA) from lake sediment archives date to the mid-1990s ^{1,2}. 46 However, molecular biology techniques have been applied more extensively on lake sediments for the last eight years only ³⁻⁸. Lake sediments accumulate through time both autochthonous (in-lake biological 47 48 production and chemical precipitation) and allochthonous (particles brought from the catchment and 49 beyond) materials that can bear DNA. Their study using molecular biology techniques, therefore, has a 50 great potential to identify any of organisms present within the "lake's sediment source area" (i.e., the 51 lake itself, its catchment area as well as the atmosphere). Downstream, this could help to trace changes 52 of biodiversity over time, from the scale of the population to that of the ecosystem and to address a wide range of questions, especially in ecology ^{5,9,10}. Before 2008, only a few studies were performed on 53 aDNA of terrestrial organisms from lake sediments, and all focused on pollen DNA ^{2,11,12}. In the 54 meantime, most studies focused on aquatic organisms $^{1,13-19}$. This may be due to the perception that the 55 56 DNA from organisms within the lake would be preferentially archived in the sediments (or in higher 57 quantities) compared to the DNA derived from the catchment area. However, since 2008, researchers 58 have successfully tracked organisms derived from terrestrial environments, using bulk sediments and 59 focusing on extracellular or total DNA 20. These studies on bulk sediments targeted plants 21-30, mammals^{25,31}, humans and/or animal specific faecal bacteria^{31–36} and more recently eukaryotes⁶ in the 60 aim of reconstructing past vegetation cover, landscape, climate, agro-pastoral activities, human 61 62 occupation or the relationships between humans and landscapes and the wide spectrum of diversity. 63 They demonstrated the great potential of this tool in providing new knowledge for palaeoecology and 64 archaeology.

1.2. Issues and limits: taphonomic considerations

66 1.2.1. Plant DNA records

67 Despite several positive results, several studies questioned the interpretation of lake sedDNA results, suggesting concern over analytical and/or taphonomic processes, i.e. all the processes that govern the 68 production, transfer, incorporation and preservation of the lake sedDNA (modified from ³⁷). For 69 70 instance, Pedersen et al. ³⁸ did not detect a substantial proportion of DNA from the local flora which 71 was independently identified by macrofossils. They proposed multiple, non-exclusive explanations, 72 such as the high abundance of some taxa that may overwhelm the rarest taxa. The taxonomic resolution 73 and assignment rate could have been limited by the degradation of DNA sequences, the sequencing 74 depth or the incompleteness of the reference database. Indeed, in a more recent study, also from the 75 Arctic, the authors obtained superior taxonomic recovery between aDNA and macrofossils, probably 76 due to the use of an almost complete reference library, as well as optimised extraction protocols 77 (sediment quantity) and sequencing conditions ²¹. Several studies also revealed discrepancies between 78 records of plant DNA, pollen and macrofossils, which may reflect differences in the source (production, 79 origin), transfer modalities, depositional environment as well as preservation conditions for these different vegetation-cover proxies ^{23,29,38}. Whereas taphonomic processes are relatively well-known for 80 pollen and plant macroremains, their understanding for lake sediment DNA is still limited ^{3,9,37}, 81 82 especially for extracellular DNA, which by definition excludes the DNA from pollen and plant macroremains. However, a recent review ^{3,20} and two studies based on the comparison of modern 83 vegetation with pollen and DNA analyses from surface sediments of a large set of lakes in different 84 85 vegetation environments (tundra to forest tundra environments ³⁹; boreal and alpine ⁴⁰) suggested that 86 1) pollen does not significantly contribute to the DNA records, 2) the DNA has a local origin and 87 probably has a similar source as the macrofossils, 3) aquatic plants are well-represented, 4) taxa 88 detection seems to depend on the distance to lake shore, the relief and its abundance (biomass) in the 89 vegetation, 5) different types of sediments might have an impact on the DNA preservation. These 90 studies targeted both intra and extracellular DNA, of which the respective contribution to the sediments remains unclear³ while the taphonomic processes affecting each of these DNA pools can be expected 91 92 to differ.

93

94 1.2.2. Mammal DNA records

95

96 Regarding the DNA of mammals, some studies also raised questions about taphonomic processes which 97 might affect the DNA records. For instance, ²⁵ did not find sheep extracellular DNA in modern 98 sediments from a small subalpine lake (Lake Anterne, 2063 m a.s.l, Northern French Alps), while sheep 99 flocks are present today in the catchment. Here, low stocking-rates (low biomass) and scattered 100 distributions of domestic animals (representing a "diffuse source" of DNA) have been proposed as an 101 explanation for the non-detection of DNA. On the contrary, high stocking-rates and/or the existence of 102 areas used for the herding or flocking of animals (e.g. enclosures or folds, representing a "point source" of DNA because of the « concentration effect » of animals) might explain the enhanced supply of 103 104 mammal DNA in the sediments during previous periods ²⁵. Moreover, urine and faeces - two main 105 sources of animal DNA ^{41,42} - are produced especially during the night within the enclosures or folds ⁴³. 106 The presence of enclosures within a catchment is thus expected to significantly favour the detection of 107 domestic animal DNA. Another study that aimed to identify the presence of humans in a catchment 108 using human-specific bacteria DNA also proposed potential biases in the record due to taphonomic issues ³². In fact, the absence of human-specific bacteria DNA while pollen data suggests the presence 109 110 of humans might be due to DNA concentrations below the limit of detection, for instance, if human 111 camps/villages are at far from the lake or the inlet (thus limiting the DNA transfer to the lake), and/or 112 as a consequence of a low population density (thus limiting the DNA production and biomass). An 113 alternative explanation might also be that pollen reflect a more regional record.

114 1.2.3. "Time shifts"

Several studies raised the question of potential "time shifts" in lake sediment DNA records related to 115 DNA leaching through the sediment layers ²⁹ or DNA preservation and storage in soils and its release 116 117 into the environment several centuries after its production ²⁵. The release into the environment of 118 molecules stored in soils for decades has already been observed for pesticides, which are persistent 119 molecules ⁴⁴. Nevertheless, for DNA in alpine soils, it has been shown that very little DNA from crops cultivated more than 50 years ago, can be detected ⁴⁵. This study also shows a significant correlation 120 121 between the proportion of DNA in soils and the proportion of above ground biomass for different 122 functional plant groups, suggesting that the DNA brought by soil erosion will mainly reflect the 123 ecosystem established at the time of the erosion event and will only weakly be influenced by long-term 124 DNA storage in soils. This is supported by recent studies in which DNA accurately recorded the timing of changes in a vegetation cover and mammal distribution, in accordance with detailed evidence from 125 historical and other sedimentological sources ²⁹⁻³⁰. This good concordance with an independent 126 127 approach highlights not only the absence of release of old DNA stored in soils but also suggests limited 128 DNA leaching through the sediment layers.

129

130 1.2.4. DNA Degradation/preservation processes

DNA degradation/preservation processes have also to be considered within the lake water-column and sediments. DNA preservation/degradation is the most studied taphonomic process because it concerns several research communities and issues, including nutrient cycles, gene transfer, palaeoenvironmental reconstructions or genetic studies from archaeological remains like bones.

136 DNA degradation is triggered by both abiotic and biotic mechanisms. From the cell death, mechanisms 137 of DNA repair cease and DNA starts to degrade through several chemical reactions (oxidation, 138 hydrolysis, alkylation and Maillard reaction) acting both inside and outside the cells after their lysis, thus affecting both intracellular and extracellular DNA^{46,47}. The rate of chemically-induced degradation 139 140 is controlled by several environmental factors. Low temperature, high salt concentration (high ionic 141 strength) and high pH limit the hydrolysis and thus favour the DNA preservation ^{48–50}. Environments 142 protected from ultraviolet (UV) radiation also favour DNA preservation as this radiation causes DNA 143 damage ⁵⁰. The extracellular DNA is also affected by microbial activity. In fact, the degradation by 144 DNases produced by bacteria is considered as the primary mechanism of extracellular DNA degradation 145 ⁵¹. However, DNA can be protected from this process when it is adsorbed onto charged surfaces (clays 146 and humic substances), or absorbed into the crystal lattice of fine particles, amorphous crystals and 147 particulate organic compounds ^{51,52}. This protection can also be due to the inactivation of DNases via their binding on particles ⁵³. The binding of extracellular DNA on particles, as well as the degree of 148 149 protection, are complex processes as they are dependent on the mineralogy of the sorbent, the presence 150 of organic material, pH conditions, the ionic strength and length of the DNA molecules ^{54,55}. In soils, nucleic acids released from cells were found to be quickly bound to particles ^{51,53,55,56}, which delays the 151 152 DNA degradation and might explain the detection of a few sequences of crop DNA in the alpine soils, 153 50 years after the stop of crops ⁴⁵. Inside the lake, bacterial activity, oxygenation, salt concentration, 154 organic and mineral particles, UV penetration and pH conditions can vary through time and thus 155 differentially affect the DNA preservation. When sediments are deposited in the lake bottom, they 156 quickly become anoxic after burying, which limits microbial activity and thus favours long-term DNA 157 preservation. However, the uppermost sediments often represent an active layer that can significantly 158 modify the concentration and composition of microbial DNA⁸. With burial, DNA becomes also totally protected from UV radiation. In marine sediments, it has also been shown that a high proportion of 159 extracellular DNA is bound to minerals or humic substances ^{56,58}. Given the mechanism of DNA 160 161 protection provided by the binding, the absence of oxygen and UV, aquatic sediments are, a priori, good environments for DNA preservation ²⁰. However, the low bacterial activity and the DNA binding 162 163 on particles do not prevent chemically induced DNA degradation, especially hydrolysis. DNA 164 degradation should trigger a decrease of the DNA pool with time and decrease the size of DNA 165 fragments still present. A time-dependent DNA decrease was reported in a study of dinoflagellate DNA 166 from fjord sediments in Antarctica ⁵⁹, and several studies reported the loss of long fragments with age 167 ^{5,28,60}. Ageing also triggers cytosine to thymine substitutions at the single-stranded ends of the DNA fragments, which can be used to discriminate between ancient DNA sequences and contaminations from 168 modern DNA ^{28,61,62}. DNA preservation can also vary among different groups of organisms as well as 169 170 among different species of the same group ^{59,63,64}.

171 **1.3. Challenges ahead**

172 In the light of all the previous considerations, there is a need to investigate the potential distortions of

- the lake sediment DNA record due to taphonomic processes (production, transfer, preservation of DNA)
- 174 and/or analytical procedures (extraction/amplification/identification) ^{9,10,37} (Fig. 1). Without a good
- 175 understanding of these processes, the full potential of lake sediment DNA cannot be realised. Especially
- 176 important is the issue as to whether the DNA archived in the sediment represents a reliable diachronic
- signal; i.e. are the following characteristics or processes constant over time: 1) the source of DNA, 2)
- 178 processes and efficiency of DNA transfer, and 3) preservation conditions of DNA?
- Our review of the literature demonstrates that the knowledge of the DNA preservation processes is
 increasingly good. However, few studies have focused on identifying terrestrial DNA sources and
 transfer processes from catchments to lakes.
- 182 We therefore present the empirical analysis of temporal lake sedDNA datasets from three mountainous 183 lake-catchment systems characterised by various erosion dynamics due to the different geological 184 formations, topographical characteristics and vegetation and soil covers (Figure 2A/B), in order to get 185 information on these taphonomic (i.e. source and transfer) processes. Both plant and mammal 186 extracellular DNA were investigated using the DNA metabarcoding approach, which is the 187 amplification and sequencing of DNA molecules found in the environment using universal markers ⁶⁵. 188 This extracellular DNA may represent the main DNA pool in sediments ^{57,66} and is of great interest as it may provide the most integrated view of aquatic, sedimentary and terrestrial biodiversity ⁵⁸. Here, we 189 190
- 190 only focused on this particular DNA pool to avoid the extraction of DNA from plant macroremains,
- 191 which might lead to an overrepresentation of these taxa and limit the detection of the other, rarer taxa.
- 192 Sedimentological and geochemical data were also acquired to get information about the processes of
- 193 sediment production, transfer and deposit as well as of lake water physico-chemical conditions. Pollen 194 or coprophilous fungi data were included in the study as complementary evidence of vegetation cover
- 195 changes and domestic herds presence. All these data are key to understand the processes which drive
- 196 the DNA records as well as to emphasise how changes in taphonomic conditions over time can affect
- the quality of the DNA record and thus of the landscape and land-use reconstructions.
- 198

199 2. Results and interpretations

200 201

2.1. Plant and mammal DNA detected in the three lakes

After the filtering procedure, 107 and 83 MOTUs of plants are detected in lakes La Thuile and Muzelle, respectively, while only 19 MOTU are found in Lake Serre de l'Homme. In Lake Muzelle, we exclusively detected DNA from terrestrial plants (100% of the reads). Lake La Thuile presents a mixed recording, but most of the DNA reads are of terrestrial origin (71% of reads distributed in 96 MOTU,
Table 1). Conversely, most of the DNA reads detected in Lake Serre de l'Homme are aquatic in origin
(79% of reads distributed in 7 MOTUs but probably only representing 3 different taxa, Table 1 and
Supplementary figure 3).

209

210 Based on the comparison between the proportions of samples in which terrestrial plants are detected in 211 0, 1, 2, 3 or 4 replicates, it is clear that the low terrestrial plant richness detected in Lake Serre de 212 l'Homme also corresponds to very low quantities of DNA extracted from the samples compared to the 213 two other lakes. In fact, we never detected terrestrial plants in more than three replicates over eight and, 214 in 85% of the samples, either we did not detect terrestrial plants, or we detect them in just one replicate 215 (Table 1). On the contrary, in most of the samples from lakes Muzelle and La Thuile (87% and 76%, 216 respectively), terrestrial plant DNA is detected in the four replicates performed on these lakes (Table 217 1). However, in 12% of the samples from Lake Serre de l'Homme, aquatic plants are detected in more 218 than 4 replicates (44% of the samples detect aquatic plants in more than 1 replicate). The three lake-219 catchment systems are thus characterised by different plant DNA records in terms of quantity and of 220 quality.

221

Mammal DNA is only detected in the sediments from Lake La Thuile (Table 2), while herds/flocks of domestic animals currently graze on all study sites, with high pastoral pressure around lakes Serre de l'Homme and Muzelle (Figure 2). In the first run of sequencing (four PCR replicates per sample), only cattle are detected in La Thuile (Table 2), and always in only one replicate. In the second run of sequencing (twelve PCR replicates), the number of positive replicates (where mammals were detected) increases up to four, and we detected two additional taxa (*Ovis sp.* and *Canis sp.* in addition to *Bos sp.*) (Table 2).

229

230 **2.2. Plant DNA: what can we learn from the**

231 sedimentological/geochemical records and pollen?

232

233 2.2.1. La Thuile

The record of terrestrial plant DNA content (Figure 3) can be divided into seven phases ((a) from 0 to 1000 cal. BP, (b) from 1000 to 1400 cal. BP, (c) from 1400 to 2500 cal. BP, (d) from 2500 to 3600 cal. BP, phase (e) 3600 to 4500 cal. BP, (f) from 4500 to 5200 cal. BP and (g) from 5200 to 6400 cal. BP). These phases correspond to changes in environmental conditions inferred from the sedimentological and geochemical proxies (Bajard et al. 2016). In most of these phases (a, b, c, e and g), the terrestrial plant DNA content is positively correlated with the organic matter content (r=0.82, p<0.001 excluding

- 240 phases d and f; Figure 3). This relationship probably reflects the significant role of the biomass 241 production described in previous studies 3,40 . However, this relationship is lacking during phases (d) and 242 (f). They are, respectively, impoverished and enriched in DNA, compared to the organic content. Phase 243 (d) is also characterised by a very low carbonate content (<4%) (Figure 3), which might indicate the 244 presence of acid conditions in the water column. Acid conditions are not favourable for DNA 245 preservation ⁴⁸⁻⁵⁰. Moreover, our method of DNA extraction might not be efficient enough to unbound 246 organically (humic substances)-complexed DNA ⁵⁸, which might be an important pool of extracellular 247 DNA in this part of the sediment pile mostly made of leaves and needles ⁶⁷. Humic substances are also known to inhibit the PCR reaction ⁶⁸. The poor-DNA content in phase (d) might thus be due to 248 unfavourable preservation conditions and/or analytical limits. Phase (f) contains as much organic matter 249 250 as phase (g), but the DNA content is higher. However, phase (f) contains much more organic matter of 251 terrestrial origin (vs aquatic; cf Figure 3), and coming from the erosion of forest litter and/or the direct fall of the upper parts of plants inside the lake ⁶⁷. Very high content in organic matter from the forest 252 253 litter is also recorded in phase (e), but the DNA content does not significantly increase relative to the 254 phase (f). This result is probably due to the presence of humic substances and the acidic conditions 255 suggested by the low carbonate content as in phase (d). Phase (b) has a slightly lower DNA content than in phase (a), while there is as much organic matter. Moreover, this phase presents a very low number 256 257 of MOTU, especially compared to those detected by pollen analyses (Figure 4). However, this phase is 258 dominated by a contribution from deep soils, i.e. mineral soil horizons, while phase (a) is dominated by 259 a contribution of the soil surface, i.e. organo-mineral soil horizons (Figure 3, ⁶⁹). The sediments are thus 260 enriched in terrestrial plant DNA when the erosion strongly affects the soil surface horizons, such as 261 the litters and the organo-mineral soil horizons (except when the lake water is acidic and/or contains 262 humic substances, which does not favour the DNA preservation/recovery). Consequently, the erosion 263 processes (e.g. sheet erosion, gully erosion or bank undercutting), controlling the origin of the organic 264 matter, are key processes driving the terrestrial plant DNA concentration in the sediments.
- 265

266 Both pollen and DNA records show an increase in floristic diversity from 2500 cal. BP, i.e. from phase 267 (c) (Figure 4). Before this period, 31 and 11 taxa on average are detected by pollen and DNA analyses, 268 respectively (without taking into account phases d and e of lower DNA detection). From 2500 cal. BP, 269 the number of taxa detected with pollen increases to 34 on average for the phase (c) and to 38 for the 270 phase (a). With the DNA analyses, the mean number of MOTU in phases (c) and (a) are 19 and 30, 271 respectively. The number of MOTU detected by DNA is thus always lower than that obtained from 272 pollen analyses. However, the increases of floristic diversity in phases (c) and mostly (a) are more 273 important with the DNA analyses. The efficiency in detecting plant communities through DNA analyses 274 might thus be higher after 2500 cal. BP than during the previous period. Moreover, from this moment 275 up to 1400 cal. BP (i.e. in phase (c)), an increase of the proportion of arboreal taxa is recorded by DNA 276 whereas pollen data suggests deforestation. The significant increase of the erosion from 2500 cal. BP 277 (Figure 3; ^{67,69}), which led to a high increase of the total flux of sediments (13 to 504 mg/cm²/yr), is in

278 agreement with this assumption of deforestation, as this human activity decreased soil stability. 279 Consequently, the higher detection of trees (for instance, *Ouercus sp., Acer sp.*, Betulaceae, Ulmaceae 280 and to a lesser extent Viburnum opulus and lantana, Figure 4 and Supplementary figure 8) and the 281 higher increase of the richness in the DNA dataset (compared to the pollen dataset) might be due to 282 higher erosion rate. In fact, the erosion increases the degree of connectivity in the catchment area (i.e. 283 creates new connexions between patches of the catchment and the hydrographic web, including the 284 lake). On the contrary, before 2500 cal. BP, in the forested landscape there is a probable bias towards 285 recording plants growing on the lakeshore and the riverside (through the proximal litter erosion or the 286 direct fall of tree leaves) as suggested by the dominance of *Alnus sp.*, which includes two riparian 287 species (Alnus glutinosa and incana), and by the presence of Frangula sp. (Supplementary figure 8).

288

289 Temporal inconsistencies are recorded between Cannabis sativa, detected via DNA analyses, and 290 Cannabis sativa or Humulus lupulus (from the Cannabaceae family), detected via pollen analyses 291 (Figure 4). These pollens are present at rather high abundances (around 10-15%), suggesting that they 292 originate from retting activity. In this case, both pollen and DNA are directly transferred to the lake. 293 Consequently, high quantities of DNA from Cannabis sativa can be transferred to the sediments which 294 might explain the high detection during the phase (b), i.e. when the erosion affects the deep soil horizons 295 and dilutes the DNA inputs of other terrestrial plants (Figure 3 and 4). On the contrary, in phases (a) 296 and (c), i.e. when the erosion predominantly affects soil surface horizons, the DNA from Cannabis 297 sativa may be diluted by the DNA from other plants in the catchment. As the DNA from this species 298 becomes rarer, it competes with other more abundant DNA fragments and is therefore no longer 299 amplified. Nevertheless, we can point out that for many taxa DNA and pollen signals are the same 300 (excluding phases b and d). Trends are particularly coherent for tree taxa such as Taxus sp., Tilia sp., 301 Abies sp., Alnus sp., Fagus sp., Cupressaceae (Juniperus with pollen) and Juglandaceae (Juglans with 302 pollen). Herbaceous plants, like Rumex sp., Plantago sp., Mentha sp./ Mentheae, Helianthemum 303 nummularium (Helianthemum with pollen) and others (Figure 4 and Supplementary figure 8) also 304 record the same history.

305

306 2.2.2. Serre de l'Homme

307 Very little land plant DNA (low DNA concentration and richness) is recorded in the Lake Serre de 308 l'Homme (Figure 5). The sediments mostly comprised non-carbonate mineral matters (35.5-78 %) of 309 clastic and biogenic (diatoms) origins and organic matter (20.4-62%). The C:N atomic ratio fluctuates 310 from 9.3 to 15.4, i.e. between a pure aquatic end-member and a mixed terrestrial/aquatic end-member ^{70–74} (Figure 5). The sediments contain terrestrial plant macrofossils. The lake catchment is flat and the 311 312 "lake surface: catchment surface" ratio is high, which explains the low terrigenous inputs reflected by 313 the low total flux of sediments (between 1 and 20 mg/cm²/yr). In these topographical conditions, only 314 the most easily erodible materials are mobilised. These materials may be the plant remains fallen on the 315 soils (constituting the source of terrestrial plant macrofossils) as well as the bare soils on sandstones 316 (Figure 2), which contribute to the non-carbonate mineral matter. These materials are not expected to 317 bear extracellular DNA from plants, which probably participate to the poor detection of terrestrial plant 318 DNA. Moreover, poor-DNA preservation conditions may be triggered by the soil acidity (pH of 4.3-5.3 319 have been measured on soils developed on the same geological substratum and close to the catchment) 320 and/or by the low water depth favouring high temperature and oxygenation in the lake bottom. Higher 321 detection probability of taxa was demonstrated in deeper lakes in boreal to alpine environments in 322 Northern Norway⁴⁰. In Lake Serre de l'Homme, better in-lake preservation conditions are assumed 323 from 300-100 cal. BP due to the higher organic matter production favouring the establishment of anoxic 324 conditions and thus reducing the bacterial activity. These good preservation conditions may contribute 325 to the detection of high quantity of aquatic plant DNA, which is otherwise in agreement with the 326 decrease of the C:N atomic ratio (Figure 5).

327

328 The poor quality of the terrestrial flora reconstruction is characterised by a stochastic detection of only 329 eight different taxa (Figure 6). At least four of these plants live in wet environments (Athyrium sp., 330 Caltha sp., Saliceae and Filipendula ulmaria). The proximity or good connection between these wet 331 environments and the lake might have favoured the DNA transfer of plants that grow in these environments, like the DNA from the aquatic plants ^{29,40}, which are nearly continuously detected in 332 333 Serre de l'Homme (successions of Myriophyllum sp., Sparganium sp. and Potamogeton sp. as well as 334 Potamogetonaceae, Figure 6). On the contrary, the very poor spatial representativeness of the 335 catchment-scale flora at Serre de l'Homme probably reflects the low connectivity between the whole 336 catchment and the lake due to the absence of a well-developed hydrographic network and the low 337 erosion, both due to the flat topography. The role of catchment relief on catchment flora reconstructions has also been proposed in two recent studies, in Arctic and African environments ^{40,75}. 338

339

340 2.2.3. Muzelle

341

342 The sediments from Lake Muzelle present substantial variations in terrestrial-plant DNA concentration 343 (from 0.28 to 2.10, Figure 7A) but have nearly homogeneous concentrations all along the core in non-344 carbonate mineral matter (93.6% +/-0.8), total organic matter (4.2% +/-0.6) and carbonates (2.2% +/-345 0.4). The sedimentological dynamic of this lake is dominated by significant changes in grain size 76 . 346 The quantity of terrestrial-plant DNA tends to decrease with the increase in clay content (r=-0.72, 347 p<0.0001; Figure 7B). These inputs of clays increase substantially during two phases, i.e. 750-625 and 348 310-50 cal. BP (Figure 7A), which are in the Little Ice Age (LIA) ⁷⁷. In this context, and given the 349 presence of a glacier in the catchment, clays are interpreted as representing a proxy of inputs in glacier 350 sediments (glacial flour) to the lake. In fact, glacier advances triggered by colder and/or wetter 351 conditions produce more glacial flour, which increase the input of clays into the lake, especially during high precipitation events as shown by the increase of the flood frequency ⁷⁶. Because these clays do not
come from soils covered by plants, no extracellular DNA fragments from terrestrial plants are expected
to be bound to these clays. Thus, the inputs of these DNA-free clays might dilute the DNA coming from
vegetated-soil erosion and thereby explain the decreases in DNA content when clays increase (Figure
7A).

357

358 The taxonomic richness strongly increases from 550 cal. BP, i.e. when the tree-shrub cover % decreases. 359 From this period, plant communities with different ecological preferences are recorded. In fact, 360 heathland plants, characteristic of well-developed acid soils (e.g. Vaccinium uliginosum) are detected 361 together with plants of calcareous meadow (Myosotis alpestris), siliceous screes, snow beds or moraines 362 (Oxyria digyna, Veronica alpina), siliceous rocks (Eritrichium sp.), calcareous rocks (Saxifraga 363 paniculata), nutrient rich soils (Rumex sp., most of Mentheae sp.) and wet environments (Bartsia 364 alpina) (Figure 9). This record of a mosaic landscape may have been favoured by the well-developed 365 hydrographic network connecting different parts of the catchment to the lake (Figure 2), by the high 366 erosion dynamic as shown by the high total sediment flux (14-77 mg/cm²/yr) and by the contribution 367 of non-carbonate mineral matter (Figure 7). This mosaic landscape is probably the result of the 368 landscape opening caused by the development of pastoral activities, as suggested by the presence of 369 plants that have preferences for nutrient-rich soils. Mammal DNA analyses can be performed to test 370 this hypothesis.

371

372 2.3. Mammal DNA detection and indirect evidence of 373 pastoral activities

374

375 In Lake La Thuile, more mammal DNA is detected in the last thousand years, which is in agreement 376 with the detection of *Rumex sp.* (Figure 8A), a nitrophilous plant commonly associated with animal 377 stalls. Plantago sp., generally associated with grazing activity because it is resistant to trampling and 378 not eaten by animals (especially P. alpina and P. Lanceolata), is also detected in previous periods (DNA 379 and pollen, Figure 4), e.g. from the Late Iron Age to the Early Medieval Period. Its occurrence suggests 380 that herds/flocks of domestic animals might have been present in the catchment before the last 381 millennia, although they are not detected from the mammal DNA analyses. This possible divergence 382 between the proxies might be due to 1) a low number of animals and/or a dominance of sheep or goats 383 relative to cattle (the smaller biomass of these animals can lead to less DNA production) before 1000 384 cal. BP, 2) the fact that areas of animal stalls (representing high stock density and favouring the 385 development of nitrophilous plants such as *Rumex sp.*), depending on their position relative to the 386 lake/hydrographic web, can increase the detection probability of livestock farming relative to scattered 387 distributions of animals, because they represent "point sources" vs "diffuse sources", 3) the relatively low DNA transfer due to the high erosion of deep soil horizons between 1400 and 1000 yr cal. BP (Figure 3) or 4) a combination of these factors. In another alpine lake (Anterne), sheep DNA was detected in only one over eight replicates during the Late Bronze Age, whereas *Plantago sp.* DNA started to be regularly recorded from this period ^{25,26}. In this case, the low DNA content may also be explained by a dilution triggered by the significant increase in deep soil horizons erosion ^{26,78}. Furthermore, as observed for Lake La Thuile (Figure 3), this period was also characterised by the 394 detection of few terrestrial plant taxa ²⁶.

395

396 The absence of mammal DNA in sediments from Lake Muzelle is guite unexpected. Indeed, DNA from 397 Rumex sp. and spore of coprophilous fungi (Sporomiella sp.) are found in the sediments dated to the 398 last few centuries (⁷⁶, Figure 9B), which strongly suggests the presence of domestic flocks/herds at least 399 during this period. Coprophilous fungi spores, as well as extracellular DNA from both Rumex sp. and 400 domestic animals, are supposed to share the same area of production. Sporomiella spores mainly come 401 from the faeces of herbivores, mammal DNA is assumed to be largely derived from dung and urine ⁴¹ 402 and DNA from *Rumex* comes from places of high nutrient accumulation, such as domestic animal stalls 403 where faeces accumulate (hence the good correspondence with the mammal DNA observed for La 404 Thuile). However, the production (and thus concentration) of each of these proxies as well as their 405 distribution in the soil profiles may be different. Consequently, the non-detection of mammal DNA in 406 the sediments from Lake Muzelle might be due to low production/concentration of mammal DNA 407 compared to DNA from Rumex sp. and to spores of sporomiella sp., and/or to differential limit of 408 detection between the different proxies. The difficulty of detecting mammal DNA is well illustrated by 409 the repeated amplification of DNA from sediments of Lake La Thuile. In fact, a better detection (higher 410 number of positive replicates and more taxa) of mammal DNA is recorded when increasing the number 411 of DNA replicates (Lake La Thuile Table 2 and Figure 9A), because this increases the detection probability of "rare" taxa ^{79,80}. In particular, *Ovis sp.* is consistently detected in Lake La Thuile only 412 413 when many PCR replicates are performed (Table 2). Even if these taxa are not "rare" in the catchment, 414 because of contaminations by human DNA (still high even with the use of blocking primers, see 415 supplementary figure 6) of samples, these taxa have to be considered as "rare" in the sediments. 416 Consequently, the low number of replicates analysed in Lake Muzelle (only four), could contribute to 417 the non-detection of the domestic animals.

418

The absence of mammal DNA in the sediments from Lake Serre de l'Homme, where spores of *Sporomiella sp.* are also detected, is probably due to the low detrital supplies combined to the poorDNA preservation conditions as was hypothesised for terrestrial plants.

- 422
- 423

424 **3. Discussion**

425

426 Our case studies and the review of the literature allows to, we propose a model summarising the 427 archiving of the extracellular DNA from the catchment in a lake (Figure 10). This model can be used 428 to guide the choice of lakes most suitable for the reconstruction of the catchment history (landscape 429 changes, agropastoral activities, biodiversity).

430 It integrates three equations. The first one is a mixing equation between the different materials affected
431 by erosion in the catchment and transferred to the lake. This equation can be written as follow, for one
432 taxon (Eq 1) and several taxa (Eq 2):

433 Eq 1)

434

435
$$\left[\text{DNA}_{Taxa \ j, TERRinit}\right] = \sum_{i=0}^{x1} \left[\text{DNA}_{Taxa \ j, Source \ i}\right] [\text{Source } i]$$

436

438

439
$$[DNA_{TERRinit}] = \sum_{i=0}^{x1} (\sum_{j=0}^{x2} [DNA_{Taxa \ j, Source \ i}]) [Source \ i]$$

440 , where [DNA_{Taxa j,TERRinit}] and [DNA_{TERRinit}] are the concentrations, respectively of the taxon j and of a 441 group of taxa targeted by the primer (from 0 to x2), in the terrigenous materials affected by the erosion 442 $(\log(N \text{ reads}+1)/g \text{ of terrigenous materials})$ and *Source i* represents the different sources of terrigenous 443 materials (from 0 to x1 sources). We hypothesise that these materials contain different concentrations 444 of DNA from different taxa j ([DNA_{Taxa i}, Source i]) due to variations in 1) spatial distribution of the taxa 445 in the catchment, 2) DNA distribution in soil profiles, 3) soil type, and 4) biomass produced by each 446 taxon. For instance, according to our interpretations from Lake La Thuile, the soil litter is the most 447 extracellular DNA-rich source for plants (humic substances-bound DNA; Figure 10). However, we 448 anticipate different DNA contents in different types of litter (for instance forest vs meadow), especially 449 due to the different biomass production, litter turnover, and pH conditions, as proposed by a study in 450 boreal environments but on total DNA⁴⁵. Data from La Thuile also suggests that the organo-mineral soil horizons contain less extracellular plant DNA (clay-bound DNA) than the litter, but much more 451 452 than the mineral (deep) soil horizons. The distribution of extracellular plant DNA in soil profiles should 453 thus have a decreasing trend from the top to the bottom (Figure 2). A lower total extracellular DNA 454 concentration was also observed in deeper horizons (B) than in upper horizons (A) from Inceptisols (forest soils from Mediterranean regions)⁸¹. In case of presence of buried palaeosoils⁸² higher DNA 455 content might be expected in the "palaeo" soil surface horizon. Acidic soils and bare soils would be 456 457 very poor or free of extracellular plant DNA which probably contributes to the poor DNA record from 458 Lake Serre de l'Homme. Moreover, glacial flour is free of extracellular plant DNA, as exemplified by459 the data from Muzelle.

460 The content of extracellular DNA from animals in soil profiles can be different from that of plants.

461 Total DNA was shown to be strongly related to the animal biomass (which is much lower than the

biomass of plants) as well as to the soil texture, with significant leaching in sandy soils and for larger
animals ⁴¹. For the livestock, this biomass depends on the stocking rate and more precisely on the stock

464 density, which is driven by the animal behaviour and pastoral practices (Figure 10). These factors will

465 also produce spatial variations in mammal DNA distribution in the catchment. However, as for plants

- 466 and microbes, the highest animal DNA quantities are found in top soils 41 .
- 467 The concentration of the different sources of terrigenous materials ([Source i]) will depend on their 468 erodibility (capacity to be mobilised), the slope and the connections between the sources and the lake 469 (direct or via runoff waters and tributaries). A well-developed hydrographic web should provide 470 terrigenous inputs from the different parts of the catchment and thus afford a more reliable 471 reconstruction of the floristic diversity at the catchment scale, as exemplified by the records of a 472 landscape mosaic in the sediments from Lake Muzelle as well as another mountain lake, Anterne²⁶. 473 Moreover, open landscapes, with a higher erosion dynamic triggered by higher soil erodibility should 474 yield better spatial representativeness, for example, the range of plants in the catchment. This process 475 is well exemplified on Lake La Thuile. However, the erosion should preferentially affect the upper parts 476 of the soils as previously written. This also means that significant developments in agricultural activities 477 should be well reflected in the aDNA record of this activity. On the contrary, extensive practices, such 478 as unmanaged grazing without stockading or animal enclosures, with less impact on the erosion 479 dynamic, might be more difficult to detect.
- 480 Previous studies proposed that the biomass, distance and relief determine the terrestrial plant DNA 481 record in the sediments ^{3,40}. Here, our model goes further, integrating more explicitly the mechanisms 482 behind the production and transfer of extracellular DNA in lake sediments. In fact, our data demonstrate 483 that the nature of erosion processes (such as sheet erosion, gully erosion, bank undercutting or glacial 484 erosion) is important to consider because it controls the sources and quantity of catchment derived extracellular DNA inputs to the lake. Furthermore, the concept of "catchment connectivity" combining 485 486 the hydrographic web and the catchment erodibility, reflects the features and processes controlling the 487 spatial representativeness of the DNA record, which is key for good quality reconstructions, especially 488 when landscapes have high habitat diversity (i.e. are made of plant metacommunity).
- 489
- 490 The second equation of the model reflects the dilution by the autochthonous production (lake491 production):
- 492 Eq 3) $[DNA_{TERRSED}] = [DNA_{TERRinit}][TERR_{SED}] \text{ or } [DNA_{TERRinit}](1 [AquaMat_{SED}])$
- 493 where [DNA_{TERRSED}] is the concentration of terrestrial DNA in the sediments (log(N reads+1)/g dry
- 494 sediments), [TERR_{SED}] is the concentration of terrigenous materials in the sediments (g of terrigenous
- 495 materials/g of dry sediments) and [AquaMat_{SED}] represents the concentration of the aquatic production.

496 The aquatic end-member of the sediments can include organic matter from microalgae, and aquatic

- 497 plants as well as mineral matters produced or induced by aquatic organisms or chemical reactions. The
- 498 dilution effect by the aquatic end-member is illustrated by the records from phases (a), (c) and (g) at
- 499 Lake La Thuile and probably contributes to the poor terrestrial DNA record in lake Serre de L'Homme.
- 500 In the dilution equation, we did not consider the materials coming from the atmosphere because they
- 501 represent very low quantities beside the aquatic and terrestrial materials.
- 502

503 Finally, the third equation integrates the DNA degradation process in the lake water column and the 504 sediments into the model.

505 Eq 4)

506
$$[DNA_{TERRSED}] = (1 - \alpha) \left(\sum_{i=0}^{x1} (\sum_{j=0}^{x2} [DNA_{Taxa \ j \ Source \ i}]) [Source \ i] \right) [TERR_{SED}]$$

507

508 where α is a factor of degradation (if α =1 all the DNA is degraded and if α =0 all the DNA is preserved). 509 Theoretically,

- 510
- $\alpha = f(pH, T^{\circ}, UV, O_2, microbial activity, salinity, sediment composition, time)$
- 511

In case of Lake La Thuile, we were able to recognise a probable negative impact of acidic conditions in the water column on the DNA preservation (or on the capacity of our method to detect DNA due to the presence of humic substances). A hypothesis of DNA degradation in the lake Serre de l'Homme due to low water depth favouring warm conditions and oxygenation is also proposed. Interestingly, our data do not provide any clear evidence for a significant effect of the DNA degradation over time. Indeed, the DNA concentration is not especially higher in the top cores, and all changes of DNA content occur abruptly and are always associated with sedimentological and/or geochemical changes.

519

520 Some of the factors influencing the quantity and the spatial representativeness of the DNA archived in 521 the lake sediments are relatively constant over time (catchment slopes, lake surface/catchment surface 522 ratio and the hydrographic web at the scale of the Holocene). Therefore, they can be used to initially 523 guide the choice of lakes most suitable for the reconstruction of the catchment history (landscape and 524 agropastoral activities). However, as the other factors could change over time (especially the soil 525 erodibility), a DNA record of good quality cannot be guaranteed throughout the DNA record and thus 526 required to be assessed. In fact, changes in the quality of the DNA record over time will result in the 527 limitation of inter-period comparisons. This assessment is particularly essential because the 528 palaeosciences are largely concerned with the identification and understanding of changes in socio-529 ecosystem trajectories, including tipping points and resilience. We demonstrate that the integration of 530 data from sedimentary geology, geochemistry and soil studies is a powerful approach to assess the 531 potential taphonomic biases in the DNA records. Similar approaches, integrating the context of 532 sediment formation, should be more routinely adopted as interpretative tools.

The model that we propose is based on the study of only three lake-catchment systems. Therefore, a similar empirical field-study on modern sediments from a larger collection of lakes located across diverse geological and ecological environments, in order to avoid confounding variables, would be relevant. Studies on soil collections integrating the different soil horizons would also be informative and complementary. Moreover, there would be a need for experimental projects that recreate a series of different taphonomic scenarios. These projects will thus test and enhance the model proposed in the manuscript.

541

Lake sediment DNA is often considered as a biological/ecological proxy because it gives information about organisms. However, lake sediment DNA should also be considered as a bio-geological proxy because 1) the understanding of the record requires to involve earth scientists (taphonomic study) and 2) it might be used to answer questions about the evolution of geological processes of the critical zone. Indeed, we feel that there is a potential to use the terrestrial DNA composition detected in lake sediments as a signature of the sources mobilised in a catchment to determine areas affected by erosion, today ⁸³ and in the past.

550

551 4. Material and methods

552 4.1. Regional setting and site presentation

553

554 All three study sites are located in the French Alps, although in different ecological zones (Figure 555 2A/B). The catchment of Lake La Thuile (874 m above sea level (asl)) is located in the mountainous 556 belt of a pre-alpine massif (the Bauges Massif, Northern French Alps). The catchment of lakes Muzelle 557 (2105 m asl) and Serre de l'Homme (2235 m asl) are located in the Ecrins massif (central part of the 558 French Alps), i.e. in a more internal position relative to the alpine range. These sites are at a higher 559 altitude than Lake La Thuile. Lake Muzelle's catchment area includes several ecological 560 zones/ecotones: the upper subalpine zone, the alpine zone, and the nival zone, with the presence of a 561 relict glacier in the catchment (Figure 2B). Serre de l'Homme is in the subalpine zone. The subalpine 562 belt comprises the so-called "alpages" areas (i.e. high-altitude pastoral units used in summer following 563 the growth of grass). Given the range of altitudes covered by the sites, they cover zones that can support 564 different types of agricultural activity. Until recently, the Lake La Thuile catchment hosted pastoral 565 activities (including the presence of permanent farms), and multiple crops. The two other sites only 566 support pastoral activity, nowdays (Figure 2B; ⁶⁷). 567

568 4.2. Sites topography/ geology

569

570 Each of the catchment areas studied possesses different physical characteristics (Figure 2B). The Lake 571 Muzelle catchment area has the highest proportion of steep slopes of the three sites, a well-developed 572 hydrographic network, highly erodible rocks, including schist, and partial meadow vegetation, with 573 some bare soils exposed to erosion. The lake surface constitutes <2% of the catchment, which implies 574 there is an important "concentration effect" of sediments derived from the catchment. Combined, these 575 characteristics lead to significant terrigenous inputs to the lake. Furthermore, the catchment comprises 576 a glacier. Thus, a part of these terrigenous inputs comes from glacial erosion. This type of erosion 577 provides glacial clayey materials ("glacial flour")⁷⁶.

578 At Lake La Thuile, the lake surface to catchment surface ratio is 4.7%, i.e. 2.4 times higher than for 579 Muzelle. This implies that in Lake La Thuile the "concentration effect" is lower than in Lake Muzelle. 580 The slopes are also less steep, the hydrographic network is poorly developed, and the vegetation cover 581 greater (meadows, some agricultural and forested areas) than in the catchment of Lake Muzelle. 582 However, the presence of agricultural activities triggers significant soil erosion and thus terrigenous inputs to the lake ^{67,69}. The physical characteristics of Serre de l'Homme's catchment are the opposite 583 584 of those at Muzelle: high lake to catchment surface ratio (12.9%), gentle slopes, and no hydrographic 585 network. These characteristics are not favourable for detrital supplies into the lake. However, rocks 586 around the lake are easily erodible (sandstones), and there are some small barren/exposed areas (bare 587 soils), which are susceptible to provide a few terrigenous (and more precisely clastic) inputs.

588

589 4.3. Vegetation cover

590

591 Around Lake La Muzelle, the vegetation cover is dominated by subalpine and alpine meadows with 592 herbs such as grasses (Poaceae), wormwood (Artemisia), sedges (Cyperaceae) and creeping willows 593 (Salix)⁸⁴. Lake Serre de l'Homme is surrounded by a eutrophic subalpine meadow with goosefoot 594 (Chenopodium bonus henricus), yellow gentian (Gentiana lutea) and docks (Rumex sp.) (H. Cortot, 595 Pers. Com.). Lake La Thuile (in mountainous area) is surrounded by meadows and pastures. According 596 to the exhaustive floristic survey undertaken around the lake (M. Pienne, T. Delahaye, S. Henriquet; 597 Conservatoire Naturel de Savoie, 1999 and 2000), two types of meadows are present: a meadow with 598 orchard grass (Dactvlis glomerata) and heath false brome (Brachvpodium pinnatum), which is 599 sometimes grazed, and a mesophylic meadow dominated by grasses such as crested dogstail (Cynosurus 600 cristatus), and ryegrass (Lolium perenne) used for grazing and mowing. Artificial grassland and kitchen 601 garden are found in the northwest and southeast extremities of the lake. White willow (Salix alba), ashy 602 willow (Salix cinerea), black poplar (Populus nigra), ash tree (Fraxinus excelsior) were also described at the edge of the lake. In the higher part of the catchment, there are coniferous forests comprised ofspruce (*Picea abies*) on the north side, and of deciduous forest on the east side.

605

606 4.4. Coring and dating

607

608 All lake sediment cores were taken in the deepest part of the lakes, which are located approximately in 609 the centre of the lakes (Figure 2). For lake La Thuile, cores were taken using a UWITEC platform and 610 coring devices. The sediment sequence comprises two core sites. Sections from the second hole are 611 shifted by one meter in depth in order to have overlapping sections and create a continuous sequence 612 (THU10, N45 31.813, E6 03.394, IGSN:IEFRA00BB - IGSN codes refer to an open international 613 database. www.geosamples.org). Cores from lake Muzelle (MUZ12, N44 57.037, E6 05.845, IGSN : 614 IEFRA00A4) and two from lake Serre de l'Homme (SDH-09-P1 and P2, N44 77.459, E6 23.772, 615 IGSN : IEFRA00AW and IEFRA00AV, respectively) were taken using a UWITEC gravity corer. Core 616 diameters are 90 mm for La Thuile and Serre de l'Homme and 63 and 90 mm for Muzelle. Another core 617 on Lake Serre de l'Homme (SDH-1) was also taken with a Russian corer close to the shore line. After 618 coring, sediment cores were stored at 4°C. 619 The lake sediment cores used for DNA analyses as well as sedimentological/geochemical analyses

620 measured 283.5 cm at Muzelle (core MUZ-12, 90 mm diameter from 0 to 130 cm depth and 63 mm 621 from 130 to 183.5 cm depth), 549 cm at La Thuile (upper part of the core THU-10) and 81.5 cm (core 622 SDH-09-P1) and 93 cm (core SDH-09-P2) at Serre de L'Homme. These cores cover different periods: 623 1700 years for Muzelle, 6450 years for La Thuile and 4000 years for Serre de L'Homme. Depending 624 on the lakes, age-depth models are based on ¹⁴C dates, geomagnetic field secular variations, short-lived 625 radionuclide measurements and known lead-pollution levels. All age-depth models were generated 626 using the *R* software and the *R*-code package 'Clam' version 2.2⁸⁵. Details about sediment lithology 627 and the age-depth models are provided in the "sediment lithology and dating" section of the 628 supplementary materials. For Lake Serre de l'Homme, several cores were used. Thus, core correlations 629 are also presented in detail in the "sediment lithology and dating" section of the supplementary 630 materials. Age-depth models were used to estimate the sedimentation rate for each lake (cm/yr).

631

4.5. Sedimentological, geochemical and microfossilsanalyses

634

The cores were longitudinally cut, and a half-core was subsampled for DNA analyses (the heart of the
slices, see section 2.7.) and for basic sedimentological analyses (edges of the slices). Samples reserved
for DNA analyses were weighed wet. Edges of the sediment slices were weighed wet (Wet weight_{Edge};

- 638 g) and dry (dried at 60°C, Dry weight_{Edge}; g) to determine the water content (WC) and be able to 639 calculate the total dry weight of the sediments (Dry weight_{Total}; g) and finally the total flux of sediments 640 (Flux_{Totsed}; g/cm²/yr), as follow:
- 641 1) $Flux_{Totsed} = (Dry weight_{Total} * Sedimentation rate) / (Half core surface * Sample thickness)$
- 642 Where, Dry weight_{Total} = Dry weight_{Edge} + Wet weight_{Heart} (WC* Wet weight_{Heart});
- 643 and WC = (Wet weight_{Edge} -Dry weight_{Edge})/Wet weight_{Edge}
- The edge samples were then used for Loss on Ignition (LOI) analyses, except for Lake Serre de l'Homme for which the analyses were performed on another core (SDH-09-P2). Samples were firstly ground in an agate mortar, and then the standardised procedure proposed by ⁸⁶ was applied. The LOI at 550°C and then at 950°C burns the organic matter and carbonate particles, respectively. The contributions (%) of these two components can thus be estimated. The residue of these two successive
- 649 ignitions provides an estimation of the content in non-carbonate mineral matter (%) and corresponds to
- alumina and silica-rich particles, i.e. clastic particles and/or biogenic silica.
- 651 In Lake Muzelle, where the sediments are dominated by the mineral terrigenous fraction, grain size
- measurements were also undertaken at the same sampling resolution as that employed for DNA analyses
- 653 (on the other half of the core). Particle size analyses were carried out on bulk sediments using a Malvern
- Mastersizer S, which operates on the laser diffraction principle. Only the proportion of clays (< 2 μm),
 will be used in this study.
- 656 Complementary information about organic matter quality is used for lakes La Thuile and Serre de 657 L'Homme (i.e. for which sediments are the richest in organic matter). In the case of Lake La Thuile, 658 pyrolysis Rock Eval and XRF core scanner analyses from a previous study provide indices (Hydrogen 659 Index, HI mgHC/gTOC, Oxygen Index, OI mgO₂/gTOC and Si/Ti as proxy of biogenic silica 660 production) allowing us to distinguish the aquatic organic matter, the organic matter produced in the litter, the soil surface organo-mineral horizons, and the deep mineral soil horizons ^{67,69}. For Serre de 661 l'Homme, the C/N atomic ratio was used as indicator of aquatic organic matter and organic matter 662 derived from soils and land plant macroremains ^{70,87}. The carbon (C) and nitrogen (N) contents were 663 664 measured with an elemental analyser (CEREGE, Aix en Provence).
- Pollen analyses from Lake La Thuile and spores of coprophilous fungi from Lake Muzelle were already published in ⁶⁷ and ⁷⁶, respectively. For Lake La Thuile, samples do not correspond to those used for the lake sediment DNA analyses. For Lake Muzelle, samples analysed for coprophilous fungi are the same as those for DNA.
- 669

670 **4.6. DNA metabarcoding approach**

- 4.6.1. Lake sediment core sub-sampling
- 672

673 To avoid contamination, the sampling of the three half-cores was performed in a room dedicated to 674 sedimentological analyses at the EDYTEM laboratory (University of Savoie Mont Blanc, Le Bourget 675 du Lac-France), where no DNA analyses were previously performed. Sediment core slices were taken 676 using sterilised metal plates. The edges of slices were removed using sterile scalpels as the surface of 677 the half-core was in contact with the air, and the concave edge was in contact with water that circulates 678 along the coring tubes. For each lake, samples were cut in two parts to perform two extractions by 679 sediment slices. Fifty, 30 and 41 samples were taken from the cores corresponding to lakes - La Thuile, 680 Muzelle and Serre de l'Homme, respectively. The thicknesses of sediment slices are 1 cm for lakes 681 Muzelle and Serre de l'Homme but 0.5 or 1 cm for Lake La Thuile due to substantial variations in the 682 sedimentation rate (greater than 10-fold variations) and thus to avoid high differences in time covered 683 by the different samples. Sample wet weights were between 2.22 and 13.04 g for Lake La Thuile, 684 between 4.08 and 15.63 g for Lake La Muzelle and 10.49 and 23.92 g for Lake Serre de l'Homme. 685 These significant differences are due to different water content values, particle densities (organic vs 686 mineral) and, in cases of lakes La Thuile and Muzelle, also due to the changes in sample thickness and 687 core diameters, respectively. In dry weights, these differences are higher because of the wide variability 688 of the water content, especially between the top and bottom sediments (0.58 to 9.46 g for Lake La 689 Thuile, 1.97 to 10.88 g for Lake La Muzelle and 0.76 to 14.3 g for Lake Serre de l'Homme.

690

691 4.6.2. DNA extraction

692

To limit artefacts and biases that can occur in metabarcoding studies, we followed strict laboratory conditions, we performed multiple controls at the different steps of laboratory work (extraction, PCR and blanks), we analysed samples in several replicates⁸⁸. DNA extractions were performed in the Laboratoire d'Ecologie Alpine (University Grenoble-Alpes, France), in a room dedicated to ancient DNA extraction. Eleven extraction controls were performed (3 for lakes Muzelle and La Thuile and 8 for Lake Serre de L'Homme).

699 DNA extraction was performed by mixing the sediment with 20 mL of saturated phosphate buffer (0.12 700 M Na₂HPO₄; pH \approx 8) for 15 minutes. Then, the mixture was centrifuged (10 minutes at 10000 g) to 701 recover 400 µL of the resulting supernatant. DNA was extracted from the supernatant using the 702 NucleoSpin[®] Soil commercial kit (Macherey-Nagel, Düren, Germany), following the manufacturer's 703 instructions but omitting the lysis step. The DNA extract was eluted in 100 µL of SE buffer. This method 704 of extraction allows the retrieval of the extracellular DNA pool that is dissolved in pore water and 705 adsorbed onto mineral surfaces. It is unlikely that organically/inorganically complexed DNA is released 706 by DNA-desorbing phosphate buffer ⁵⁸.

708 4.6.3. DNA amplification and high-throughput sequencing

709

710 DNA amplification was realised in a second room of the ancient DNA laboratory using PCR. For the 711 amplification of plants, we used the primers g-h, targeting the P6 loop region of the chloroplast trnL 712 (UAA) intron⁸⁹. For the amplification of mammals, we used universal primer MamP007 amplifying 713 60-84 bp fragment of the mitochondrial 16S gene²⁵. To limit the amplification of human DNA, we used 714 human-specific blocking oligonucleotide (MamP007 B Hum1, 5'а 715 GGAGCTTTAATTTAATGCAAACAGTACC-C3-3'). A unique combination of 8 bp long 716 sequence of nucleotides (tag) was added at the 5'end of each primer, in order to recognise each sample 717 after the parallel sequencing of multiple samples 90. 718 To improve the reliability of the detection/ non-detection pattern, we performed multiple PCR replicates 719 on each DNA extract ⁷⁹. For Lake Serre de l'Homme, we performed four PCR replicates on two DNA

extraction replicates, yielding eight analyses replicates. For Muzelle and La Thuile samples we
performed four PCR replicates on one single extraction replicate using the g-h and Mam-P007 primers.
For mammals in the La Thuile samples, we performed 12 additional PCR replicates per sample (33 over

50 selected samples) on a second extract obtained from the same samples (which were divided into twoparts).

All DNA amplifications were carried out at a final volume of 30 µL containing 2.5 µL of DNA template.

726 The amplification mixture contained 1 U of AmpliTag Gold[®] DNA polymerase (Applied Biosystems),

727 15 mM Tris-HCl, 50 mM KCl, 2.5 mM MgCl₂, 0.2 mM of each dNTP, 0.1 μM of each primer and 4.8

728 μg of bovine serum albumin (Roche Diagnostic). We added 2 μM of the human-specific blocking

729 oligonucleotide to the PCR mixture in mammal analyses. For all primer pairs, the PCR mixture was

denatured at 95°C for 10 minutes, followed by 45 cycles of 30 s at 95°C also for the denaturation, 30 s

731 at 50°C for the hybridation and 1 min at 72°C for the elongation. A final elongation step was applied

732 for 7 min at 72°C. The PCR products were then purified and mixed (equivolume mixes) before

733 sequencing. Seventy-two PCR controls were included for each primer.

734 Sequencing was carried out using the Illumina Hi-seq technology (2*100 bp, paired-end reads), in three

separate runs, one comprising four PCR replicates for plants and mammals from La Thuile and Muzelle
samples; one for the additional 12 replicates of mammals in La Thuile samples and one for mammals
and plants in Serre de l'Homme samples.

738

739 4.6.4. Data treatment and representation

740

741 The analysis of sequences and the taxonomic assignment were realised using the OBITOOLS software

- 742 (<u>http://www.grenoble.prabi.fr/trac/OBITools</u>)⁹¹. The forward and reverse reads corresponding to the
- same DNA fragment were aligned and merged applying the *IlluminaPairEnd* function that takes into

- account the quality of merging. An "ngsfilter" file containing the list of samples and their associatedcombination of primer and tag was created and then used to assign each sequence to the relevant sample
- 746 applying the *ngsfilter* function. Only sequences containing perfect tags and primers with a maximum of
- 747 three errors were considered. The next step was to identify and merge the identical sequences for each
- sample using the *obiunig* function. Afterwards, the *obigrep* function allowed the filtering of sequences
- based on two parameters, 1) the sequence length and 2) the sequence occurrence in the entire dataset.
- 750 For plants, sequences shorter than 10 bp and sequences detected less than 100 times were removed. The
- 751 same filters were applied for mammals, but we only retained sequences longer than 60 bp. *Obiclean*
- 752 was then used to determine the status of each sequence in each PCR product: "head", "internal" or
- 753 "singleton" ⁹¹. Only sequences that were more often "head" and "singleton" than "internal" in the global
- dataset were retained for the subsequent steps. Reference databases were built from the EMBL database
- with the *ecoPCR* program (gh-database-r113, mamP007-database-r113) and then used to assign a taxon
- 756 to each unique sequence with the *ecoTag* function (the % of sequence similarity was calculated and
- 757 specified in the final file).
- 758 For the subsequent analyses, only the sequences with a similarity >95% to taxa in the reference database 759 were selected. We considered a sequence as present in a PCR replicate when at least five reads were 760 counted ²⁵. In each lake dataset, we did not consider taxa that were only detected in one sample, or 761 stochastically in less than two replicates (i.e. taxa always detected in only one replicate but with 762 detections in consecutive samples were kept). To remove contaminants, we excluded taxa frequently 763 present in extraction and PCR negative controls (in more than 5 controls, where the total number of 764 reads was greater than 10000), and taxa allochthonous in the Alps (like Actinidia sp.) (see 765 Supplementary section 2.1 as well as Supplementary figures 3, 6 and table 2 for more details on 766 contamination and on the data filtering steps). Potential impacts of the filtering procedure on the main 767 results of the study are also presented and discussed in the supplementary material (Supplementary 768 section 2.2. and Supplementary figures 4 and 5).
- 769 For each PCR replicate, we summed the total number of reads corresponding to terrestrial plants, aquatic 770 plants and mammals separately. Then, we determined the mean and standard deviation of the log-771 transformed total number of reads across PCR replicates, as well as the number of replicates where 772 more than 20 reads were detected. These two parameters are positively correlated (see Supplementary 773 section 3), which supports the assumption that the number of reads is correlated to the DNA quantity 774 available for amplification as suggested by previous studies on soils and lake sediments ^{29,45}. We 775 normalised the log-transformed number of reads by the dry weight of sediments used for the extractions 776 in order to obtain a proxy of the DNA concentration that we can compare with the concentrations of the 777 main sediment components. The log-transformation helps to correct the exponential DNA amplification 778 during the PCR. We also determined a proxy of the richness (number of MOTUs: Molecular 779 Operational Taxonomic Units) of mammals and plants, considering the presence of the taxa (more than 780 5 reads). As part of this process, for terrestrial plants, the mean value and standard deviation across
- replicates were calculated. We also determined a "maximum richness" from the sum of reads obtained

in all the replicates for each detected taxa. For Lake La Thuile, we also calculated the pollen taxon
richness to compare it with the proxy of the plant DNA richness, as that had already been carried out
on another lake, but with plant macroremain data ²¹. For mammals, we only determined the maximum
richness from the sum of reads obtained in all the replicates for each detected taxa.

786

787 Acknowledgments

788 This work was realised in the framework of several programs funded by the following organisms: 789 DiPEE Chambéry-Grenoble (University Grenoble Alpes and University Savoie Mont Blanc), the Zone 790 Atelier Alpes (ZAA), the PEPS de site Grenoble and the Conseil Général of Isère (AAP on biodiversity). 791 These researches were also supported by the Parc National des Ecrins to obtain the funding as well as 792 for the lakes coring. C. Giguet-Covex's salary was first supported by the University of Grenoble and 793 the University Savoie Mont Blanc and then by the European Commission in the framework of a Marie 794 Sklodowska Curie fellowship (PALEO-AGRI project, EC grant number 655331). We have also 795 benefited of previous researches led by the pluridisciplinary team of the FRECHALP research program 796 and conducted by F. Mocci. We would also like to thank Fransesco Carrer for the production of the 797 maps of the lake catchments with their slope distributions.

798

799 Author contributions

800 C.G.-C., J. P and F.A. and K.J.W., contributed to the concept and designed the study. C.G.-C. and 801 L.G. performed the DNA experiments, the sequence analyses and taxa assignment. M. B., L. F., A.-802 L.D., P.S., E.B., R.S., F.G., F.D. created the sedimentological, geochemical and pollen datasets. C.G.-803 C. analysed the data with the help of F.G.F. and P.S. F.A. and J. Poulenard contributed their expertise 804 on the reconstruction of soil erosion and dynamics. E.M. provided expertise on the reconstructions of 805 plant cover based on pollen analyses. K.J.W. provided its expertise on taphonomic processes in 806 archaeological contexts and and skills in english. C.G.-C. wrote the manuscript with the contributions 807 of all co-authors. C.G.-C. and K.J.W. coordinated the Marie Sklodowska Curie Individual fellowship 808 (PALEO-AGRI project, EC grant number 655331) and the program funded by the Parc national des 809 Ecrins. C.G.-C. and P.T. coordinated the Amaryllis program funded by the Conseil Général of Isère.

811 Data availability

Sequences for plant and mammal DNA (Raw and filtered data with the obitools) will be deposited in
the DRYAD database under an accession number that will be provided after the acceptation of the
manuscript.
The final DNA datasets and sedimentological/geochemical data will be available in the PANGAEA
repository.

817

818 **Competing financial interest**

L.G. and P.T. are co-inventors of patents related to the gh primers and the use of the P6 loop of the
chloroplast trnL (UAA) intron for plant identification using degraded template DNA. These patents
only restrict commercial applications and have no impact on the use of this locus by academic
researchers.

823

References

- Coolen, M. J. L. & Overmann, J. R. Analysis of Subfossil Molecular Remains of Purple Sulfur
 Bacteria in a Lake Sediment. *APPL Env. MICROBIOL* 64, 9 (1998).
- Suyama, Y. *et al.* DNA sequence from a fossil pollen of Abies spp. from Pleistocene peat. *Genes Genet. Syst.* 71, 145–149 (1996).
- 829 3. Parducci, L. et al. Ancient plant DNA in lake sediments. New Phytol. 214, 924–942 (2017).
- 4. Ahmed, E. *et al.* Archaeal community changes in Lateglacial lake sediments: Evidence from
 ancient DNA. *Quat. Sci. Rev.* 181, 19–29 (2018).
- 5. Domaizon, I., Winegardner, A., Capo, E., Gauthier, J. & Gregory-Eaves, I. DNA-based methods in
 paleolimnology: new opportunities for investigating long-term dynamics of lacustrine biodiversity.
- 834 *J. Paleolimnol.* 58, 1–21 (2017).
- 6. Kisand, V. *et al.* From microbial eukaryotes to metazoan vertebrates: Wide spectrum paleodiversity in sedimentary ancient DNA over the last ~14,500 years. *Geobiology* 16, 628–639 (2018).

- 837 7. Olajos, F. *et al.* Estimating species colonization dates using DNA in lake sediment. *Methods Ecol.*838 *Evol.* 9, 535–543 (2018).
- 839 8. Vuillemin, A. *et al.* Preservation and Significance of Extracellular DNA in Ferruginous Sediments
 840 from Lake Towuti, Indonesia. *Front. Microbiol.* 8, (2017).
- 841 9. Bálint, M. *et al.* Environmental DNA Time Series in Ecology. *Trends Ecol. Evol.* 33, 945–957
 842 (2018).
- 843 10. Seddon, A. W. R. *et al.* Looking forward through the past: identification of 50 priority research
 844 questions in palaeoecology. *J. Ecol.* 102, 256–267 (2014).
- 845 11. Bennett, K. D. & Parducci, L. DNA from pollen: principles and potential. *The Holocene* 16, 1031–
 846 1034 (2006).
- Parducci, L., Suyama, Y., Lascoux, M. & Bennett, K. D. Ancient DNA from pollen: a genetic
 record of population history in Scots pine. *Mol. Ecol.* 14, 2873–2882 (2005).
- 849 13. Bissett, A., Gibson, J. A. E., Jarman, S. N., Swadling, K. M. & Cromer, L. Isolation, amplification,
 850 and identification of ancient copepod DNA from lake sediments: Ancient copepod DNA. *Limnol.*851 *Oceanogr. Methods* 3, 533–542 (2005).
- 852 14. Coolen, M. Combined DNA and lipid analyses of sediments reveal changes in Holocene haptophyte
 853 and diatom populations in an Antarctic lake. *Earth Planet. Sci. Lett.* 223, 225–239 (2004).
- 854 15. Coolen, M. J. L. *et al.* Evolution of the methane cycle in Ace Lake (Antarctica) during the
 855 Holocene: response of methanogens and methanotrophs to environmental change. *Org. Geochem.*856 35, 1151–1167 (2004).
- 857 16. D'Andrea, W. J. *et al.* Alkenone producers inferred from well-preserved 18S rDNA in Greenland
 858 lake sediments. *J. Geophys. Res.* 111, (2006).
- 859 17. Limburg, P. A. & Weider, L. J. 'Ancient' DNA in the resting egg bank of a microcrustacean can
 860 serve as a palaeolimnological database. *Proc. R. Soc. Lond. B Biol. Sci.* 269, 281–287 (2002).
- 18. Marková, S., Černý, M., Rees, D. & Stuchlík, E. Are they still viable? Physical conditions and
- abundance of Daphnia pulicaria resting eggs in sediment cores from lakes in the Tatra Mountains.
- 863 *Biologia (Bratisl.)* 61, (2006).

- Reid, V. A., Carvalho, G. R. & George, D. G. Molecular genetic analysis of Daphnia in the English
 Lake District: species identity, hybridisation and resting egg banks. *Freshw. Biol.* 44, 247–253
 (2000).
- 20. Parducci, L., Nota, K. & Wood, J. Reconstructing Past Vegetation Communities Using Ancient
 DNA from Lake Sediments. in (Springer International Publishing, 2018).
 doi:10.1007/13836 2018 38
- 870 21. Alsos, I. G. *et al.* Sedimentary ancient DNA from Lake Skartjørna, Svalbard: Assessing the
 871 resilience of arctic flora to Holocene climate change. *The Holocene* 26, 627–642 (2016).
- 872 22. Anderson-Carpenter, L. L. *et al.* Ancient DNA from lake sediments: Bridging the gap between
 873 paleoecology and genetics. *BMC Evol. Biol.* 11, (2011).
- 874 23. Boessenkool, S. *et al.* Use of Ancient Sedimentary DNA as a Novel Conservation Tool for High875 Altitude Tropical Biodiversity: Reconstructing Afro-Alpine Biodiversity. *Conserv. Biol.* 28, 446–
- 876 455 (2014).
- 877 24. Epp, L. S. *et al.* Lake sediment multi-taxon DNA from North Greenland records early post-glacial
 878 appearance of vascular plants and accurately tracks environmental changes. *Quat. Sci. Rev.* 117,
 879 152–163 (2015).
- 880 25. Giguet-Covex, C. *et al.* Long livestock farming history and human landscape shaping revealed by
 881 lake sediment DNA. *Nat. Commun.* 5, (2014).
- 26. Pansu, J. *et al.* Reconstructing long-term human impacts on plant communities: an ecological
 approach based on lake sediment DNA. *Mol. Ecol.* 24, 1485–1498 (2015).
- 884 27. Parducci, L. *et al.* Molecular- and pollen-based vegetation analysis in lake sediments from central
 885 Scandinavia. *Mol. Ecol.* 22, 3511–3524 (2013).
- 28. Pedersen, M. W. *et al.* Postglacial viability and colonization in North America's ice-free corridor. *Nature* 537, 45–49 (2016).
- 888 29. Sjögren, P. *et al.* Lake sedimentary DNA accurately records 20 th Century introductions of exotic
 889 conifers in Scotland. *New Phytol.* 213, 929–941 (2017).
- 30. Ficetola, G.F. *et al.* DNA from lake sediments reveals long-term ecosystem changes after a
 biological invasion. *Sci. Adv.* 4, eaar4292 (2018).

- 893 31. Etienne, D. *et al.* Two thousand-year reconstruction of livestock production intensity in France
 894 using sediment-archived fecal *Bacteroidales* and source-specific mitochondrial markers. *The*895 *Holocene* 25, 1384–1393 (2015).
- 32. Madeja, J. A new tool to trace past human presence from lake sediments: the human-specific
 molecular marker *Bacteroides* strain HF 183: PAST HUMAN PRESENCE FROM LAKE
 SEDIMENTS. *J. Quat. Sci.* 30, 349–354 (2015).
- 33. Madeja, J., Wacnik, A., Wypasek, E., Chandran, A. & Stankiewicz, E. Integrated palynological and
 molecular analyses of late Holocene deposits from Lake Miłkowskie (NE Poland): Verification of
 local human impact on environment. *Ouat. Int.* 220, 147–152 (2010).
- 34. Madeja, J. *et al.* Bacterial ancient DNA as an indicator of human presence in the past: its correlation
 with palynological and archaeological data. *J. Quat. Sci.* 24, 317–321 (2009).
- 35. Mahaney, W. C. *et al.* Biostratigraphic Evidence Relating to the Age-Old Question of Hannibal's
 Invasion of Italy, II: Chemical Biomarkers and Microbial Signatures: *Hannibal's invasion of Italy II. Archaeometry* **59**, 179–190 (2017).
- 36. Matisoo-Smith, E. *et al.* Recovery of DNA and pollen from New Zealand lake sediments. *Quat. Int.* 184, 139–149 (2008).
- 37. Birks, H. J. B. & Birks, H. H. How have studies of ancient DNA from sediments contributed to the
 reconstruction of Quaternary floras? *New Phytol.* 209, 499–506 (2016).
- 911 38. Pedersen, M. W. *et al.* A comparative study of ancient environmental DNA to pollen and
 912 macrofossils from lake sediments reveals taxonomic overlap and additional plant taxa. *Quat. Sci.*913 *Rev.* 75, 161–168 (2013).
- 914 39. Niemeyer, B., Epp, L. S., Stoof-Leichsenring, K. R., Pestryakova, L. A. & Herzschuh, U. A
 915 comparison of sedimentary DNA and pollen from lake sediments in recording vegetation
 916 composition at the Siberian treeline. *Mol. Ecol. Resour.* 17, e46–e62 (2017).
- 917 40. Alsos, I. G. *et al.* Metabarcoding lake sediments: taphonomy and representation of contemporary
 918 vegetation in environmental DNA (eDNA) records. *bioRxiv* (2018). doi:10.1101/264903
- 919 41. Andersen, K. et al. Meta-barcoding of 'dirt' DNA from soil reflects vertebrate biodiversity: META-
- 920 BARCODING OF 'DIRT' DNA FROM SOIL. *Mol. Ecol.* **21**, 1966–1979 (2012).

- 42. Lydolph, M. C. *et al.* Beringian Paleoecology Inferred from Permafrost-Preserved Fungal DNA. *Appl. Environ. Microbiol.* 71, 1012–1017 (2005).
- 923 43. Dorioz, J.-M. Alpages, prairies et pâturages d'altitude : l'exemple du Beaufortain. *Courr. Environ.*924 *INRA Paris Inst. Natl. Rech. Agron. Délégation Perm. À Environ.* 35, 33–42 (1998).
- 44. Sabatier, P. *et al.* Long-term relationships among pesticide applications, mobility, and soil erosion
 in a vineyard watershed. *Proc. Natl. Acad. Sci.* 111, 15647–15652 (2014).
- 927 45. Yoccoz, N. G. *et al.* DNA from soil mirrors plant taxonomic and growth form diversity: DNA
 928 FROM SOIL MIRRORS PLANT DIVERSITY. *Mol. Ecol.* 21, 3647–3655 (2012).
- 929 46. Hofreiter, M., Serre, D., Poinar, H. N., Kuch, M. & Pääbo, S. Ancient DNA. *Nat. Rev. Genet.* 2,
 930 353 (2001).
- 931 47. Willerslev, E. & Cooper, A. Review Paper. Ancient DNA. Proc. R. Soc. B Biol. Sci. 272, 3–16
 932 (2005).
- 48. Lindahl, T. & Nyberg, B. Heat-induced deamination of cytosine residues in deoxyribonucleic acid. *Biochemistry* 13, 3405–3410 (1974).
- 49. Lindahl, T. & Nyberg, B. Rate of depurination of native deoxyribonucleic acid. *Biochemistry* 11, 3610–3618 (1972).
- 50. Strickler, K. M., Fremier, A. K. & Goldberg, C. S. Quantifying effects of UV-B, temperature, and
 pH on eDNA degradation in aquatic microcosms. *Biol. Conserv.* 183, 85–92 (2015).
- 939 51. Blum, S. A. E., Lorenz, M. G. & Wackernagel, W. Mechanism of Retarded DNA Degradation and
 940 Prokaryotic Origin of DNases in Nonsterile Soils. *Syst. Appl. Microbiol.* 20, 513–521 (1997).
- 52. Levy-Booth, D. J. *et al.* Cycling of extracellular DNA in the soil environment. *Soil Biol. Biochem.*39, 2977–2991 (2007).
- 943 53. Pietramellara, G. *et al.* Extracellular DNA in soil and sediment: fate and ecological relevance. *Biol.*944 *Fertil. Soils* 45, 219–235 (2009).
- 945 54. Ogram, A., Sayler, G. S., Gustin, D. & Lewis, R. J. DNA adsorption to soils and sediments.
 946 *Environ. Sci. Technol.* 22, 982–984 (1988).
- 55. Crecchio, C. & Stotzky, G. Binding of DNA on humic acids: Effect on transformation of Bacillus
 subtilis and resistance to DNase. *Soil Biol. Biochem.* 30, 1061–1067 (1998).

- 56. Lorenz, M. G. & Wackernagel, W. Bacterial Gene Transfer by Natural Genetic Transformation in
 the Environment. *MICROBIOL REV* 58, 40 (1994).
- 951 57. Dell'Anno, A., Stefano, B. & Danovaro, R. Quantification, base composition, and fate of
 952 extracellular DNA in marine sediments. *Limnol. Oceanogr.* 47, 899–905 (2002).
- 58. Torti, A., Lever, M. A. & Jørgensen, B. B. Origin, dynamics, and implications of extracellular DNA
 pools in marine sediments. *Mar. Genomics* 24, 185–196 (2015).
- 955 59. Boere, A. C. et al. Exploring preserved fossil dinoflagellate and haptophyte DNA signatures to
- 956 infer ecological and environmental changes during deposition of sapropel S1 in the eastern
 957 Mediterranean: FOSSIL DNA IN SAPROPEL S1. *Paleoceanography* 26, n/a-n/a (2011).
- 60. Capo, E. *et al.* Long-term dynamics in microbial eukaryotes communities: a palaeolimnological
 view based on sedimentary DNA. *Mol. Ecol.* 25, 5925–5943 (2016).
- 960 61. Slon, V. *et al.* Neandertal and Denisovan DNA from Pleistocene sediments. *Science* 356, 605–608
 961 (2017).
- 962 62. Wagner, S. *et al.* High-Throughput DNA sequencing of ancient wood. *Mol. Ecol.* 27, 1138–1154
 963 (2018).
- 964 63. Epp, L. S. *et al.* New environmental metabarcodes for analysing soil DNA: potential for studying
 965 past and present ecosystems: METABARCODES TO ANALYSE SOIL DNA. *Mol. Ecol.* 21,
 966 1821–1833 (2012).
- 967 64. Pedersen, M. W. *et al.* Ancient and modern environmental DNA. *Philos. Trans. R. Soc. B Biol. Sci.*968 370, 20130383 (2015).
- 65. Taberlet, P., Coissac, E., Pompanon, F., Brochmann, C. & Willerslev, E. Towards next-generation
 biodiversity assessment using DNA metabarcoding: NEXT-GENERATION DNA
 METABARCODING. *Mol. Ecol.* 21, 2045–2050 (2012).
- 66. Corinaldesi, C., Danovaro, R. & Dell'Anno, A. Simultaneous Recovery of Extracellular and
 Intracellular DNA Suitable for Molecular Studies from Marine Sediments. *Appl. Environ. Microbiol.* 71, 46–50 (2005).
- 975 67. Bajard, M. *et al.* Erosion record in Lake La Thuile sediments (Prealps, France): Evidence of
 976 montane landscape dynamics throughout the Holocene. *The Holocene* 26, 350–364 (2016).

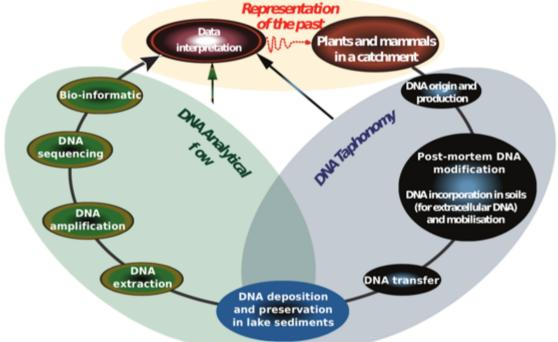
68. Albers, C. N., Jensen, A., Bælum, J. & Jacobsen, C. S. Inhibition of DNA Polymerases Used in QPCR by Structurally Different Soil-Derived Humic Substances. *Geomicrobiol. J.* 30, 675–681

979 (2013).

- 980 69. Bajard, M. *et al.* Progressive and regressive soil evolution phases in the Anthropocene. *CATENA*981 150, 39–52 (2017).
- 982 70. Bertrand, S. *et al.* Bulk organic geochemistry of sediments from Puyehue Lake and its watershed
 983 (Chile, 40°S): Implications for paleoenvironmental reconstructions. *Palaeogeogr. Palaeoclimatol.*984 *Palaeoecol.* 294, 56–71 (2010).
- 985 71. Duarte, C. M. Nutrient concentration of aquatic plants: Patterns across species. *Limnol. Oceanogr.*986 37, 882–889 (1992).
- 987 72. Li, W. *et al.* Effects of water depth on carbon, nitrogen and phosphorus stoichiometry of five
 988 submersed macrophytes in an in situ experiment. *Ecol. Eng.* 61, 358–365 (2013).
- 989 73. Meyers, P. A. Organic geochemical proxies of paleoceanographic, paleolimnologic, and
 990 paleoclimatic processes. *Org. Geochem.* 27, 213–250 (1997).
- 74. Thevenon, F., Adatte, T., Spangenberg, J. E. & Anselmetti, F. S. Elemental (C/N ratios) and
 isotopic (δ15Norg, δ13Corg) compositions of sedimentary organic matter from a high-altitude
 mountain lake (Meidsee, 2661 m a.s.l., Switzerland): Implications for Lateglacial and Holocene
 Alpine landscape evolution. *The Holocene* 22, 1135–1142 (2012).
- 995 75. Bremond, L. *et al.* Five thousand years of tropical lake sediment DNA records from Benin. *Quat.*996 *Sci. Rev.* 170, 203–211 (2017).
- 997 76. Fouinat, L. *et al.* One thousand seven hundred years of interaction between glacial activity and
 998 flood frequency in proglacial Lake Muzelle (western French Alps). *Quat. Res.* 87, 407–422 (2017).
- 999 77. Buntgen, U. *et al.* 2500 Years of European Climate Variability and Human Susceptibility. *Science*1000 331, 578–582 (2011).
- 1001 78. Giguet-Covex, C. *et al.* Changes in erosion patterns during the Holocene in a currently treeless
 1002 subalpine catchment inferred from lake sediment geochemistry (Lake Anterne, 2063 m a.s.l., NW
- 1003 French Alps): The role of climate and human activities. *The Holocene* **21**, 651–665 (2011).
- 1004 79. Ficetola, G. F. *et al.* Replication levels, false presences and the estimation of the presence/absence
 1005 from eDNA metabarcoding data. *Mol. Ecol. Resour.* 15, 543–556 (2015).

- 1006 80. Furlan, E. M., Gleeson, D., Hardy, C. M. & Duncan, R. P. A framework for estimating the
 1007 sensitivity of eDNA surveys. *Mol. Ecol. Resour.* 16, 641–654 (2016).
- 1008 81. Agnelli, A. *et al.* Purification and isotopic signatures (δ 13C, δ 15N, Δ14C) of soil extracellular
 1009 DNA. *Biol. Fertil. Soils* 44, 353–361 (2007).
- 1010 82. Bajard, M. *et al.* Long-term changes in alpine pedogenetic processes: Effect of millennial agro1011 pastoralism activities (French-Italian Alps). *Geoderma* 306, 217–236 (2017).
- 1012 83. Evrard, O. *et al.* Environmental DNA provides information on sediment sources: A study in
 1013 catchments affected by Fukushima radioactive fallout. *Sci. Total Environ.* 665, 873–881 (2019).
- 1014 84. Coûteaux, M. Fluctuations glaciaires de la fin du Würm dans les Alpes françaises, établies par des
 1015 analyses polliniques. *Boreas* 12, 35–56 (1983).
- 1016 85. Blaauw, M. Methods and code for 'classical' age-modelling of radiocarbon sequences. *Quat.*1017 *Geochronol.* 5, 512–518 (2010).
- 1018 86. Heiri, O., Lotter, A. F. & Lemcke, G. Loss on ignition as a method for estimating organic and
 1019 carbonate content in sediments: reproducibility and comparability of results. *J. Paleolimnol.* 25,
 1020 101–110 (2001).
- 1021 87. Meyers, P. A. & Ishiwatar, R. Lacustrine organic geochemistryman overview of indicators of
 1022 organic matter sources and diagenesis in lake sediments. *Org. Geochem.* 20, 867–900 (1993).
- 1023 88. Zinger, L. *et al.* DNA metabarcoding need for robust experimental designs to draw sound
 1024 ecological conclusions. *Mol. Ecol.* in press
- 1025 89. Taberlet, P. *et al.* Power and limitations of the chloroplast trnL (UAA) intron for plant DNA
 1026 barcoding. *Nucleic Acids Res.* 35, e14–e14 (2007).
- 90. Binladen, J. *et al.* The Use of Coded PCR Primers Enables High-Throughput Sequencing of
 Multiple Homolog Amplification Products by 454 Parallel Sequencing. *PLoS ONE* 2, e197 (2007).
- 91. Boyer, F. *et al.* OBITOOLS:aUNIX-inspired software package for DNAmetabarcoding. *Mol. Ecol. Resour.* 16, 176–182 (2016).
- 1031
- 1032
- 1033
- 1034
- 1035





1042 Figure 1. Flow chart of taphonomic processes and analytical process likely to affect reconstructions of the

1043 past, especially reconstructions of landscapes and agricultural activities.

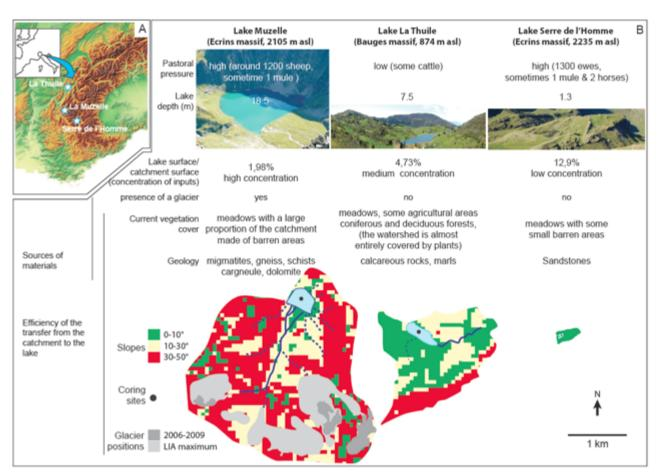
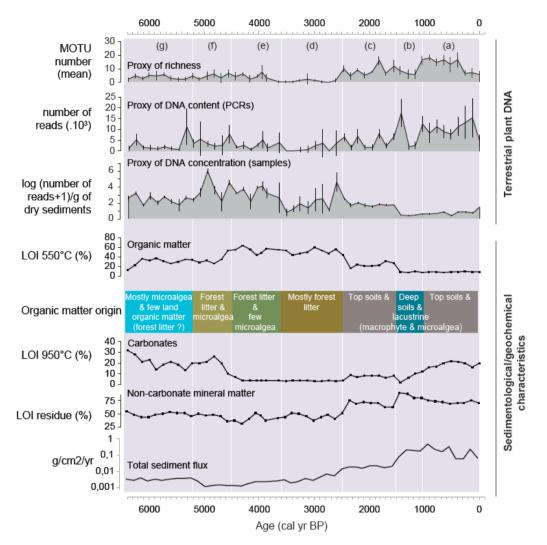


Figure 2. Presentation of the study sites. A) Location of sites. B) Presentation of the characteristics of each
catchment-lake systems (pastoral pressure, physical characteristics and plant cover).

Table 1. Synthesis of plant DNA results for the three lakes. Grey shaded areas mean no analyses with theseanalytical conditions were realised. La Thuile and Muzelle were analysed in the same sequencing run.

					Serre de
	L	akes	La Thuile	Muzelle	l'Homme
number of samples			50	30	41
replicate number performed			4	4	8
Illumina H	Illumina Hi-seq run numero			run 1	run 2
number of	Terrestrial		96	83	12
ΜΟΤυ	Aquatic		11	0	7
_	umber of <u>Aquatic</u> reads <u>Terrestrial (%)</u> Aquatic (%)		796266	1836110	1205395
number of			326988	0	4517931
reads			70,90	100	21,10
			29,10	0	78,90
	_	0	2	0	58,5
	- Terrestrial - % of -	1	4	0,3	26,8
		2	6	0	4,9
% of		3	12	10	9,8
samples		4	76	86,7	0
with x -		>4			0
positive	sitive -	0	28	0	44
replicates		1	22	0	22
replicates		2	2	0	22
	Aquatic	3	14	0	0
	-	4	34	0	0
		>4		_	12



1056 Figure 3. Comparison between global terrestrial plant DNA and the sedimentological/geochemical 1057 properties of sediments in Lake La Thuile over the last 6500 years. To study the behaviour of land plant 1058 extracellular DNA we focused on the proxies of the richness (mean and standard deviations of the number of 1059 MOTU) and the DNA contents in the extracts (number of DNA reads) and the samples (mean and standard 1060 deviations of the log(number of DNA reads+1)/dry mass of sediment). These variables were compared to several 1061 selected sedimentological and geochemical data: the organic matter content (LOI550°C) and origin, the contents in 1062 non-carbonate mineral matter (LOI residue) and carbonates (LOI_{950°C}) and the total sediment flux (g/cm²/yr). The 1063 organic matter origin is determined from the combination of data from pyrolysis Rock Eval analyses (Hydrogen 1064 Index in mg HC/ g TOC and Oxygen Index in mg O₂/g TOC, Bajard et al. 2017), X-Ray fluorescence core scanner 1065 analyses (Si/Ti as a proxy of biogenic silica, Bajard et al. 2016), the lithological description and the aquatic plant 1066 DNA analyses (Supplementary Material figures 2 and 4). Seven specific phases of changes in DNA content were 1067 defined and discussed in the text (purple shaded areas a, b, c, d, e, f and g). They correspond to different 1068 sedimentological and geochemical characteristics, which inform hypotheses explaining the behaviour of the 1069 extracellular DNA from the catchment. 1070

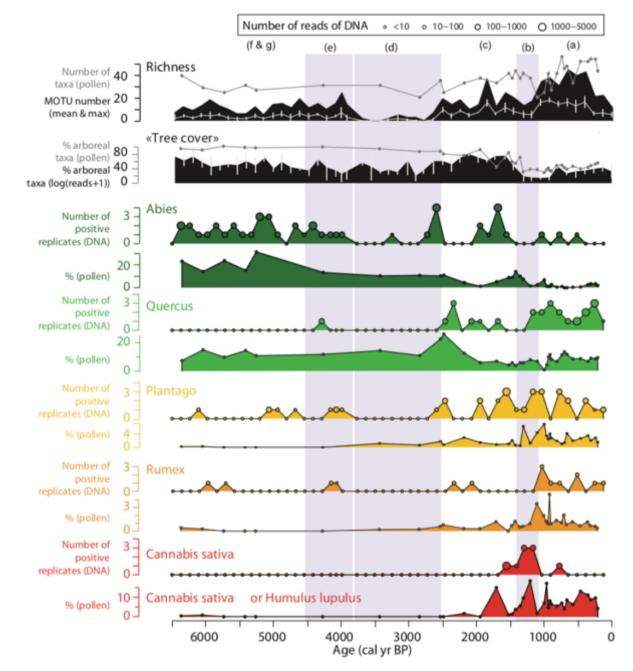
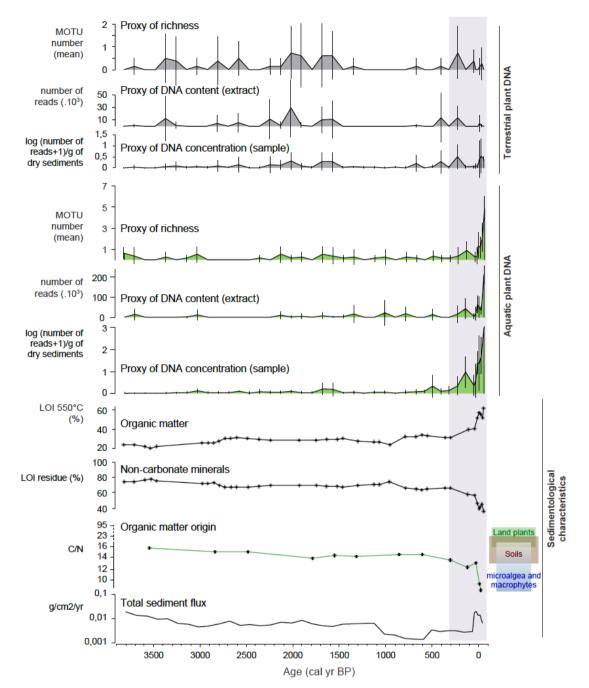
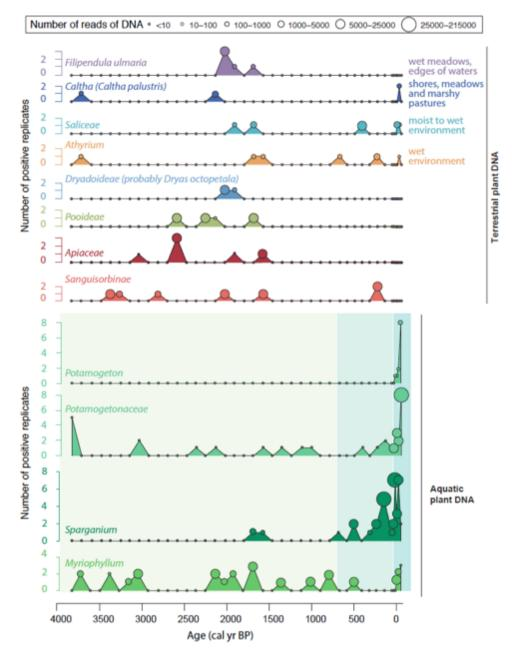


Figure 4. Comparison between lake sediment DNA and pollen data from Lake La Thuile. The temporal evolution of the richness, the percentage of arboreal taxa, and several selected taxa are presented for the both methods. For the richness and the percentage of arboreal taxa determined from the terrestrial plant DNA dataset, we present the mean values and standard deviations of the four replicates. The maximum richness, i.e. cumulating all the replicates is also presented as it provide a more pertinent absolute value to compare with that of pollen. For each taxon in DNA, the size of circles is proportional to the number of reads (see scale on the top of the figure). The purple shaded areas underline the periods (b), (d) and (e), when no or very few DNA was detected.



1081

1082 Figure 5. Comparison between plant DNA (terrestrial and aquatic) and the sedimentological/geochemical 1083 properties of sediments from Lake Serre de L'Homme over the last 3800 years. To study the behaviour of 1084 plant extracellular DNA we focused on the proxies of the richness (mean and standard deviations of the number 1085 of MOTU) and the DNA content (mean and standard deviations of the log(number of DNA reads+1)/dry mass of 1086 sediment), These variables were compared to the organic matter content (LOI550°C) and origin (C/N atomic ratio), 1087 the content in non-carbonate mineral matter (LOI residue) and the total sediment flux (g/cm2/yr). The ranges of 1088 C/N values of land plants (green shaded area), soils (brown shaded area) and algea and aquatic plants (blue shaded 1089 area) come from the literature (Bertrand et al., 2010; Duarte, 1992; Li et al. 2013; Meyers, 1997; Thevenon et al., 1090 2012). The main change in sediment composition is characterised by an increase in aquatic organic matter 1091 production corresponding to an increase in aquatic plant DNA. 1092



1093

1094 Figure 6. Community composition of terrestrial and aquatic plants provided by the DNA analyses. For each 1095 taxon, the size of circles is proportional to the number of reads (see scale on the top of the figure). Four over eight 1096 terrestrial taxa are specific of wet environments. The detection of terrestrial taxa is relatively stochastic and only 1097 three taxa are detected in more than one replicate but in one sample (Filipendula ulmaria, Caltha and Apiaceae). 1098 However, each aquatic taxon is more frequently detected and often in at least two replicates. Moreover, their 1099 detections are clustered in specific periods highlighted by the green areas: the periods 3800-2950 and 2250-700 1100 cal. BP are mostly characterised by Myriophyllum sp., the period 700-10 cal. BP by Sparganium sp. and the period 1101 from 10 to -59 cal. BP the three taxa.

- 1102
- 1103

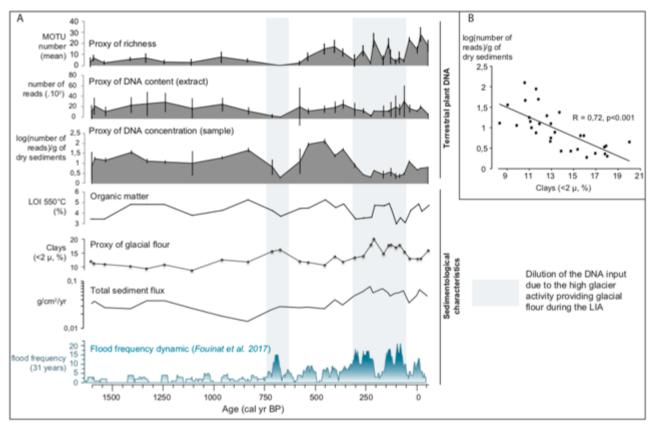
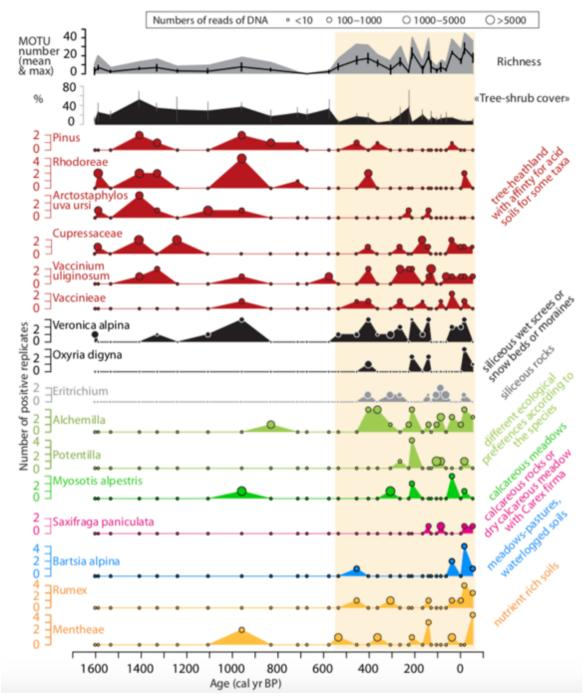


Figure 7. Comparison between terrestrial plants DNA archived in Lake Muzelle sediments and the sedimentological/geochemical properties of sediments. A) Evolutions of the richness (mean values and standard deviations of the four replicates), the contents in DNA reads in the extracts (mean number of DNA reads) and the samples (mean number of DNA reads normalised by the dry mass of sediment and standard deviations of the four replicates), the organic matter content (LOI 550°C), the clay content and the flood frequency over the last 1600 years. Blue areas highlight phases of high inputs of clays and high flood frequency, which corresponds to low DNA concentration in the sediments samples. B) Relationship between the DNA content in the samples and the clay content.



1117 Figure 8. Plant cover evolution around Lake Muzelle from lake sediment DNA analyses. The richness (mean 1118 and maximum), the percentage of arboreal taxa and several taxa (species and genus) of different ecological 1119 preferences (mentioned on the right side of the figure) were selected to document the landscape and environmental 1120 changes. Alchemilla sp. and Potentilla sp. can have different ecological preferences according to the species. 1121 However, these pollen types were frequently observed in overgrazed and trampling sites (Court-Picon et al. 2005). 1122 A study on lake sediments DNA also observed these taxa during phases when pastoral activities with sheep and/or 1123 cow were recognised (Pansu et al. 2015). For each taxon, the size of circles is proportional to the number of reads 1124 (see scale on the top of the figure).

- 1125
- 1126

1127 Table 2. Synthesis of mammal DNA results from the three lake sediment cores. Grey shaded areas mean no

analyses with these analytical conditions were realised.

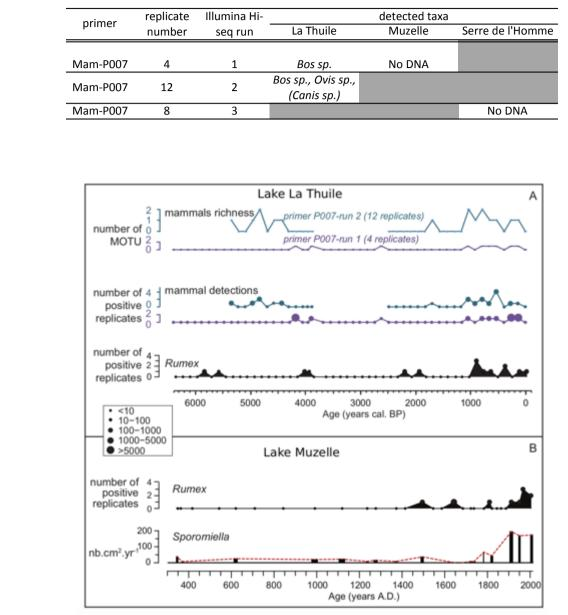
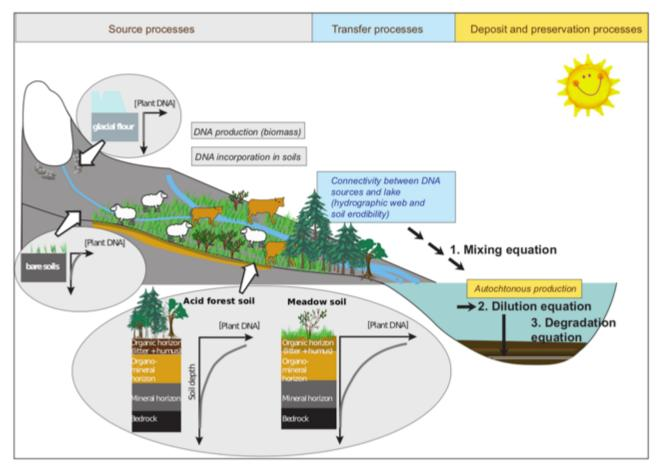


Figure 9. Comparison of proxies of the presence of domestic animals in the aim of studying the taphonomic processes and analytical biases affecting mammal DNA. A) Comparison for Lake La Thuile between the mammal DNA results obtained from the same primer "mam P007", but not with the same replicate numbers (4 vs 12). The DNA from *Rumex sp.* is also presented as a proxy of high animal stocking rate or stock density (nitrophilous plant) to compare with the mammal DNA. B) Comparison on Lake Muzelle between the DNA from *Rumex sp.* and spores of coprophilous fungi (*Sporomiella sp.*).



1139

1140 Figure 10. Proposition of a model describing the processes driving the archiving of extracellular DNA from

1141 plants and mammals in the lake sediments. Taphonomic processes acting at the source and driving the transfer,

- 1142 deposit and preservation of the DNA in the lake sediments are summarised.
- 1143
- 1144