1	
2	
3	
4	
5 6 7 8 9	This manuscript is currently undergoing peer-review. Please note that the manuscript is yet to be formally accepted for publication. Subsequent versions of this manuscript may have slightly different content. If accepted, the final version of this manuscript will be available via the 'Peer-reviewed Publication DOI' link on the right-hand side of this webpage. Please feel free to contact any of the authors. We look forward to your feedback.
10	
11	
12	
13	
14	
15	
16	
17	
18 19	
20	
20	
22	
23	
24	
25	
26	
27	
28	
29	

30	CONTROLS OF BASEMENT FABRIC ON RIFT COUPLING AND DEVELOPMENT
31	OF NORMAL FAULT GEOMETRIES: INSIGHTS FROM THE RUKWA – NORTH
32	MALAWI RIFT
33	
34	
35	
36	
37	
38	Erin Heilman ¹
39	Folarin Kolawole ²
40	Estella A. Atekwana ³ *
41	$\mathbf{Micah}\;\mathbf{Mayle}^{I}$
42	Mohamed G. Abdelsalam ¹
43	
44	
45	
46	¹ Boone Pickens School of Geology
47	Oklahoma State University
48	Stillwater, Oklahoma, USA
49	
50	² ConocoPhillips School of Geology & Geophysics
51	University of Oklahoma
52	Norman, Oklahoma, USA
53	
54	³ Department of Geological Sciences
55	College of Earth, Ocean, and Environment
56	University of Delaware
57	Newark, Delaware, USA
58	
59	*Corresponding author email: atekwana@udel.edu
60	
61	
62 63	
63 64	
65	
66	
67	
68	
69	
70	
71	
72	August 2018

73 Highlights

To the SW, newfound strike-slip fault links the Rukwa and North Malawi Rift (RNMRS)
To the NE, RNMRS border faults, intervening faults and volcanic centers are colinear
RNMRS border faults and transfer structures align with pre-existing basement fabrics
Basement fabrics guide the development of normal fault geometries and rift bifurcation
Basement fabrics facilitate the coupling of the RMRS border faults and transfer structures

80

81 ABSTRACT

The Rukwa Rift and North Malawi Rift Segments (RNMRS) both define a major rift-oblique 82 83 segment of the East African Rift System (EARS), and although the two young rifts show colinear approaching geometries, they are often regarded as discrete rifts due to the presence of the 84 85 intervening Mbozi Block uplift located in-between. This problem has been complicated by the 86 dominance of the Rungwe volcanic features along the northeastern boundary of the Mbozi Block and lack of distinct normal faults along the southwestern boundary of the block. Here, we 87 investigate the coupling of discrete rift segments during the onset of continental rifting, 88 modulated by the control of pre-existing basement fabrics on the development of the border fault 89 geometries and linkage across the intra-rift transfer zone. We utilized the Shuttle Radar 90 Topography Mission Digital Elevation Models (SRTM-DEM) to investigate the morphological 91 architecture of the rift domains; and aeromagnetic data and SRTM-DEM to assess the 92 relationships between the rift structures and the pre-existing basement fabric (in plan-view). Our 93 results show that the present-day morphology of the RNMRS is characterized by along-rift 94 alternation of rift shoulder polarity, characteristic of coupled rift segments. Careful interpretation 95

96	of filtered aeromagnetic maps along the northeastern and southwestern boundaries of the
97	RNMRS reveal striking alignment of the rift-bounding faults with colinear NW-SE-trending pre-
98	existing basement fabrics. We find that rift coupling along the northeastern boundary of the
99	Mbozi Block transfer zone is accommodated by magmatism utilizing pre-existing fault systems,
100	whereas, coupling along the southwestern boundary is accommodated by a new-found dextral
101	strike-slip fault. Additionally, we show how the configuration of the pre-existing basement
102	fabrics may influence the development of rectilinear or curvilinear normal fault geometries
103	(plan-view) along the rifts, and the formation of basin-scale rift bifurcation around basement
104	inter-rift transfer zones. In summary, we suggest that the structural continuation of the boundary
105	faults along the RNMRS, and their alignment with colinear basement fabrics demonstrate the
106	influence of structural inheritance on the coupling and amalgamation of approaching rift
107	segments.
108	
109	
110	
111	
112	
113	
114	
115	
116	
117	
118	

119 **1. INTRODUCTION**

Pre-existing basement fabrics are often major facilitators of continental rifting environments. 120 Mechanically, they represent areas of structural weakness that can become reactivated and allow 121 rifts to propagate preferentially along them (e.g., Daly et al., 1989). Several studies have 122 documented the relationships between rift faults and the pre-existing basement fabrics (e.g., 123 124 Wheeler and Karson, 1989; Kinabo et al., 2007, 2008; Taylor et al., 2011; Phillips et al., 2016; Kolawole et al., 2018; Siuda et al., 2018). Further, recent studies have assessed the 3-125 126 dimensional relationship between pre-existing basement thrusts and intra-rift normal faults, 127 revealing the control of the pre-existing basement structures on the nucleation and strain distribution along the normal faults (e.g., Collanega et al., 2018). In the Cenozoic East African 128 Rift System (EARS), which is divided into an Eastern, a Western and a Southwestern Branch 129 (Fig. 1A), several zones of well-developed basement fabric influence rifting. One of the best 130 recently-documented examples highlighting the influence of the Precambrian basement shear 131 132 zones on rifting in eastern Africa is the role of the Mwembeshi Shear Zone on the development of the Luangwa Rift (Fig. 1A; Sarafian et al., 2018). It was demonstrated that the Mwembeshi 133 Shear Zone acted as lithospheric conduit for fluids to migrate up the lithosphere, thus facilitating 134 135 the weakening and subsequent initiation of the Luangwa rift in the Permo-Triassic.

However, the relationship between rift segments along the western branch of the EARS and the Precambrian shear zones is rather complex and warrants detailed and careful examination. For example, the Precambrian NW-trending Aswa shear zone resulted in the termination (rather than facilitation) of the northeastward propagation of the Albertine-Rhino graben which represents the northern-most segment of the Western Branch (Katumwehe et al., 2015) (Fig. 1A). On a basin scale, previous studies have also shown that pre-existing basement shear zones can influence the localization of fault development (e.g., Phillips et al., 2016;
Kolawole et al., 2018), and in fact control fault segmentation and across-basin strain transfer at
later stages of rift development (e.g., Muirhead and Kattenhorn, 2018).

The border faults along large continental rift systems, e.g., the EARS, are typically ~100 145 km long (e.g., Foster et al., 1997; Lao-Davila et al., 2015), and the development of such large 146 147 normal faults with complex segment linkage styles are yet to be fully understood (e.g., Fossen and Rotevath, 2016; Gawthorpe et al., 2003; Rotevath et al., 2018). However, since the 148 interactions between the large normal faults within juvenile extensional tectonic settings lead to 149 the systematic coupling of rift segments across transfer zones (e.g., Corti, 2012), border fault 150 segmentation, geometries and continuity between rift segments can provide insight into the 151 152 larger process of coupling between the segments of a rift system.

In this study, we focus on the Rukwa-North Malawi segment of the EARS, which is a 153 major rift-oblique segment of the rift system and serves as the central segment of the system. For 154 155 simplicity, we here-in refer to the Rukwa - Northern Malawi Rift segment of the East African Rift as the "RNMRS". This segment is composed of the Rukwa Rift basin, the North Malawi 156 157 Rift basin and the Mbozi Block which represents the accommodation zone between the two rifts 158 (Fig. 1B). We address the longstanding question of the role of long-lived pre-existing basement 159 structures in the development of the trends and geometries of rift-bounding faults, leading to 160 subsequent coupling of individual rift segments during the onset of continental rifting. We 161 demonstrate that there is continuous structural connectivity along the boundaries of the RNMRS, 162 modulated by reactivation of the Precambrian metamorphic fabrics, and show that the characteristic plan-view geometries of the rift-bounding faults are modulated by the 163 configuration of the basement fabric. 164

165 2. GEOLOGIC SETTING

166 2.1. The Precambrian Domains

167 The Rukwa-North Malawi Rift Segment is located within the NW-trending Paleoproterozoic Ubendian orogenic belt which is sandwiched between the Archean Tanzanian craton in the 168 northeast and the Bangweulu cratonic block to the southwest (Figs. 2A-B; Fritz et al., 2013). The 169 170 Ubendian Belt is composed of different Precambrian terranes bounded by steep shear zones (Delvaux et al., 2012). These terranes contain granulite-facies metamorphic rocks (2100-2025 171 172 Ma), amphibolite-facies metamorphic rocks and granitoids (1960-1800 Ma) that have undergone 173 dextral strike-slip shearing and granitic plutons (1090-1120 Ma), (Fritz et al., 2013). The Paleoproterozoic Usagaran orogenic belt that extends NE-SW perpendicular to the Ubendian 174 orogenic belt in southern Tanzania, is composed of eclogites (~2000 Ma), volcano-sedimentary 175 cover with some low-grade metamorphism (~1920 Ma), and granitoids and granitoid gneisses 176 177 (1900-1730 Ma) (Fritz et al., 2013). The Usagaran and Ubendian orogenic belts resulted from 178 collision with the Tanzania craton, where the Usagaran orogenic belt was thrust onto the craton and the Ubendian orogenic belt was accreted along the craton's margin because of strike-slip 179 motion (Daly, 1988; Lenoir et al., 1994). The Ubendian Belt was reactivated several times, first 180 181 at ~1860 Ma as a shear zone, then again at ~800 Ma and was subsequently reactivated about every 200 Ma (Lenoir et al., 1994). Mapped shear zones along the Ubendian Belt include the 182 183 ~600 km long and ~30 km-wide Mughese Shear Zone, the Mtose Shear Zone, and the Chisi 184 Shear Zone (Fig. 2; Daly, 1988; Schenk et al., 2006; Delvaux et al., 2012). Recent studies have 185 highlighted the role of the Mughese Shear Zone in fault development and the distribution of seismicity in Northern Malawi Rift Basin (Dawson et al. 2017; Kolawole et al., 2018). 186

2.2. The Rukwa Rift, Northern Malawi Rift, and the Mbozi Block accommodation zone (RNMRS) 188 The RNMRS evolved during the Permo-Triassic episode of rifting that affected southern and 189 eastern Africa, also known as Karoo rifting (Chorowicz, 2005). Outcrops of Karoo sediments 190 have been mapped along the southern end of the Rukwa Rift (Figure 2) and the northern section 191 of the North Malawi Rift Basin (Kilembe and Rosendahl, 1992). These sediments lie 192 193 unconformably over the Precambrian basement and consist mainly of sandstone, shale, and coal and thicken towards the border faults providing evidence for reactivation of synthetic faulting in 194 195 the Permo-Triassic (Morley, 1992; Delvaux et al., 1992).

196 Cenozoic rifting began in the Upper Miocene, characterized by normal faulting and basin subsidence with the diagenesis of Red Sandstones and Lake Bed Sediments (Delvaux and 197 Hanon, 1991). Additional subsidence occurred after the deposition of these packages, and in 198 different directions, evidenced by the drag orientations of sediment packages on the faults 199 (Kilembe and Rosendahl, 1992). The Cenozoic rifting featured the reactivation of older faults as 200 201 seen in seismic profiles of the Rukwa Rift in which the faults are mostly contiguous from Karoo sediments to Red Sandstones to Lake Beds (Kervyn et al., 2006). The present-day tectonic 202 activity in the RNMRS consists of limited volcanic eruptions, minor seismicity in the Mbozi 203 204 Block region, and continued sedimentation in the Rukwa and North Malawi basins (Delvaux and Hanon, 1991). 205

The present-day architecture of the RNMRS consists of the Rukwa Rift to the northwest of the segment, with the Lupa Fault (generally considered the border fault) bounding it to the northeast and the Ufipa Fault to the SW (Fig. 1B). Towards the southeastern end of the Rukwa Rift. It bifurcates around the Mbozi Block forming the Songwe Trough (ST) to the northeast and the Musangano Trough (MT) to the southwest. The Mbozi Block transitions into the North Malawi Rift (also known as the North Basin) which represents the southeastern end of the RNMRS and it consists of a half-graben, bounded to the northeast by the Livingstone Fault (Fig. 1B). The Mbozi Block is referred to as an accommodation zone because it is thought to accommodate and transfer relative strain between the Rukwa and North Malawi Rift Basins (Delvaux and Hanon, 1993)

216 The Mbozi is a mass of Precambrian basement that is composed of Meta-basites and intermediate granulites and quartzites of the Mbozi Terrane (Daly, 1988) and is bounded to the 217 southwestern by the Mughese Shear Zone (Fig. 2B), and overlain on the northeast by the 218 volcanic deposits of the Rungwe Volcanic Province (RVP). The RVP is a ~1500 km² area of 219 volcanic rocks and structures that evolved ca. 9 Ma (e.g., Fontijn et al., 2012), and a strong 220 tectonic control on the localization of volcanic centers have been inferred (e.g., Fontijn et al., 221 2010, 2012). To the northeast of the RVP, a poorly defined NE-trending rift basin occurs, known 222 as the "Usangu Basin", where Permo-Triassic to Recent sedimentary rocks overlie the 223 224 Precambrian basement (Mbede, 2002).

The crustal thickness beneath the Rukwa Rift is ~37.5 km (Kim et al., 2009), but varies 225 between ~33 km and ~39 km along the rift shoulder (Ufipa Plateau) (Hodgson et al., 2017), and 226 227 increases slightly to 41.1–42.1 km in the northwestern-most part of the rift where the rifting is minimal. These suggest that overall, the crustal thinning beneath the rift has been minimal but 228 229 may be slightly more beneath the Songwe Trough (Njinju et al., 2018). Camelbeeck and Iranga 230 (1996) estimated ~42 km crustal thickness beneath the Songwe Trough. Whereas, an average crustal thickness of 39 km has been estimated for the Rungwe Volcanic Province, ~37-39 km for 231 232 the North Malawi Rift, and 38-42 km for the Proterozoic terrains surrounding the North Malawi 233 Rift (Borrego et al., 2016; Njinju et al., 2018).

234 2.3. Kinematics of the RNMRS

The mode of opening of the Rukwa Rift - Northern Malawi Rift segment is controversial. 235 Overall, two models have been proposed. One of the models advocates for orthogonal rifting due 236 to the dominance of NW-trending pre-existing basement fabric in the region, which resulted in 237 the rotation of the E-W directed regional extension into NE-SW, thus producing NW-striking 238 239 normal faults (e.g., Delvaux et al., 1992; Morley, 2010; Delvaux et al., 2012). The other model argues for oblique extension primarily due to the obliqueness of the rift segment to the E-W 240 241 directed extension, thus resulting in the development of NW-trending dextral strike-slip faults (e.g., Chorowicz, 1989; Daly et al., 1989; Wheeler and Karson, 1994; Kervyn et al., 2006; 242 Mortimer et al., 2007). Both models are based on observations from only the Rukwa Rift and 243 North Malawi Rifts, and did not consider the kinematics of brittle structures along the Mbozi 244 Block accommodation zone. 245

246

247 **3.0 MATERIAL AND METHODS**

In this study, we carried out detailed mapping of exposed and buried fault segments within the RNMRS. We utilized Shuttle Radar Topography Mission (SRTM) Digital Elevation Model (DEM) to locate surface expressions of faults; and filtered aeromagnetic data to map the planview trace of basement faults and metamorphic fabrics.

252

253 *3.1. SRTM DEM Data*

We extracted topographical profiles along the length of the rift from the SRTM DEM data to investigate surface morphology of the rift segments which could provide insight into the evolving nature of the rift architecture along the RNMRS.

257 3.2. Aeromagnetic Data

We combined three separate aeromagnetic surveys consisting of data acquired over northeastern 258 259 Zambia, southern Tanzania and Northern Malawi. The Tanzania survey was collected between 1977-1980 with flight height of 200 m and a flight line spacing of 1 km. The Zambia survey was 260 collected between 1973-1976 with a flight height of 150 m and a flight line spacing of 800-1000 261 262 m. The Malawi survey was carried out in 2013 with a flight height of 80 m, a flight line spacing of 250 m. Before merging the three surveys, we first corrected for the skewness of the data by 263 264 reducing each of them to the magnetic pole (RTP). The RTP correction normalizes the magnetic 265 field to the magnetic field at the pole so the anomalies retain their correct strike and shape, allowing the magnetic data to be interpreted as geologic structures (Baranov, 1957; Silva, 1986). 266 Afterwards, we applied upward-continuation (Henderson and Zeitz, 1949) of 120 m to the RTP-267 corrected Malawi data, 50 m to the Zambia data in order to mathematically normalize the three 268 269 datasets to a 200 m observational height. We then merged the three surveys into a single 270 aeromagnetic grid file. Further, we applied the vertical derivative (VDR) filter to the merged data in order to enhance magnetic gradients associated with possible basement faults and basement 271 metamorphic fabrics (Salem et al., 2008). 272

The vertical derivative edge filter has been very effective in the mapping of plan-view trace of buried active faults from aeromagnetic data in different parts of the EARS (Kinabo et al., 2007, 2008; Kolawole et al., 2017, 2018). Excluding the Rungwe Volcanic Province (RVP; Figure 3) where volcanic materials overlie the crystalline basement, there is no information on the presence of basaltic rocks along the fault segments interpreted in this study. Therefore, we assume induced magnetization as the primary source of magnetization, except in the Rungwe Volcanic Province (RVP) where volcanic deposits are present. However, we do not have information on remanent magnetization in the RVP at this time. Due to the higher spatial
resolution of the Malawi aeromagnetic data (62 m grid cell size) compared to those covering
Zambia (225 m grid cell size) and Tanzania (250 m grid cell size), the magnetic anomalies are
most significantly better resolved in the Malawi part of the filtered aeromagnetic maps.

284

285 **4.0 RESULTS**

286 *4.1. Variation in rift morphology from topographic profiles*

We examined fifteen rift-orthogonal topographic profiles (spaced at 40 km) along the RNMRS 287 288 (Fig. 1B) to understand the overall along-strike variation in rift morphology. The investigation of rift dynamics by careful analyses of the topographic structures has provided important 289 290 information on the subsurface architecture of rift systems (e.g., Pik et al., 2008; Wichura et al., 291 2011; Lao-Davila et al., 2015). Our morphological assessments focus on the variation in the scarp-heights (relief above the surface) of exposed normal faults along the RMNRS. This 292 293 provides the minimum estimate of the relative vertical displacements of the faults at the point of assessment, hence the term 'exposed minimum vertical displacement' (EMVD) (Lao-Davila et 294 al., 2015). 295

Profile 1 (Fig. 3), obtained at the northern tip of the Rukwa Rift shows no pronounced fault scarps, and the slight topographic high between Lake Tanganyika and Ufipa Fault represents the northernmost tip of the Ufipa Plateau. In Profile 2, the surface morphology of the rift shows sharp topographic gradients bounding the Rukwa Rift Valley. These topographic gradients correspond to the scarps of the Ufipa Fault (600 m) and the Lupa Fault (750 m). In this northern part of the Rukwa Rift, the Ufipa and Lupa Faults have comparable scarp heights, thus illustrating a typical graben structure. In Profile 3, the rift structure changes into a half-graben surface morphology with the Ufipa Fault having a significantly higher escarpment than the Lupa
Fault (~900 m difference). Profiles 4 to 7 show the same half-graben morphology for the Rukwa
Rift as in Profile 3; however, we observe that the Ufipa Fault scarp is much higher than the
topography of the Ufipa Plateau to its west along Profile 4.

Along Profiles 6 and 7, we observe that the Ufipa Fault scarp is lower than in the 307 308 northern profiles (Profiles 1-5) and that the Lupa Fault scarp is also higher than in the northern profiles. In Profile 7, the Rukwa Rift splits into two basins separated by the Mbozi Block such 309 310 that the west basin (Musangano Trough) is bound by the Ufipa Fault to the southwest, and the 311 east basin (Songwe Trough) is bound by the Lupa Fault to the northeast. Profiles 7 to 9 shows a continuous southeastward decrease in the scarp heights of the Ufipa and Lupa Faults; and 312 although the Ufipa Fault scarp is still visible south of the Mbozi Block along Profile 9, the Lupa 313 Fault scarp is significantly diminished. Profile 9 shows a gentle topographic transition from the 314 Musangano Trough to the Mbozi Block, but to the northeast of the Mbozi Block, the topography 315 316 spikes abruptly, representing the northern limits of the Rungwe Volcanic Province (RVP). In Profile 10, the Ufipa Fault bounds what appears to be the southernmost extent of the Musangano 317 Trough, while the uplifted Mbozi – RVP domain dominates the terrain and drops off into the 318 319 Usangu Trough to the northeast. Profile 11 transects the northernmost tip of the North Malawi Rift, where the RVP (bounded to the northeast by the Livingstone Fault scarp) represents the 320 321 most dominant structure in the terrain and the entire topography of the Mbozi Block and areas to 322 its southwest are relatively lower.

Profiles 12 and 13 illustrate half-graben morphologies for the North Malawi Rift (North Basin) with the Livingstone Fault (northeast bounding fault) dominating the topography. Profile 14 transects the transfer zone between the North and Usisya Basins of the Malawi Rift showing

both the Livingstone border fault to the northeast and the Nyika Plateau to the southwest. Profile
15 which transects the Usisya Basin describes a half-graben surface morphology but in which the
rift bounding fault is located on the southwest.

329

330 *4.2. Aeromagnetic lineaments and basement fabric*

331 The RTP merged (Fig. 4A) and edge-enhanced (Fig. 4B) aeromagnetic maps over the RNMRS provide a continuous plan-view image of the basement structures along the rift segment. 332 333 Although the Malawi part of the merged data has the highest resolution, the moderate resolution 334 of the Tanzania and Zambia parts of the data allows for considerable delineation of the trends of magnetic anomalies. Overall, the areas of basement exposures exhibit high amplitude, high 335 frequency and short wavelength magnetic anomalies that delineate lineaments of interpretable 336 trends (e.g., Kolawole et al., 2018). The high frequency lineaments can be easily observed on the 337 rift shoulders of the Rukwa and North Malawi Rifts (Fig. 4B), and are commonly truncated at the 338 339 rift margins by the rift-bounding faults (black arrows in Fig. 4B).

Within the rift valleys where sedimentary rocks overlie the deeply-buried basement rocks, the detailed magnetic fabric of the basement becomes suppressed such that gradients in the magnetic data could correspond to fault offset within the magnetic source (e.g., Grauch and Hudson, 2007, 2011; Kolawole et al., 2018) or remnants of the suppressed magnetic foliation of the source (Kolawole et al., 2018). In the study area, the magnetic anomalies within the rift basins are dominated by relatively lower amplitude, longer wavelength and lower frequency anomalies.

347

349 4.3. SRTM DEM Fault trends and Aeromagnetic lineaments

We compare the along-axis geometry of the rift-bounding faults (from SRTM DEM) with the 350 metamorphic fabric (in plan view) of the host basement rocks along the rift shoulders (from 351 filtered aeromagnetic data) (Figs. 5-11). Figures 5-9 focus on the southwestern boundary of the 352 RNMRS, consisting of the Ufipa Fault of the Rukwa Rift, the southwestern boundary of the 353 354 Mbozi Block and the southwestern boundary faults of the North Malawi Rift. Whereas, Figures 10 and 11 focus on the northeastern boundary of the RNMRS, consisting of the Lupa Fault of 355 356 Rukwa Rift, the northeastern boundary of the Mbozi Block (i.e. the Rungwe Volcanic Province) 357 and the Livingstone Fault of the North Malawi Rift. We constrain our identification of the Precambrian terranes and strike of their fabrics with previous field studies of the Precambrian 358 basement along the RNMRS (e.g., Daly, 1988; Wheeler and Karson, 1989; Lenoir et al., 1994; 359 Theunissen et al., 1996; Boven et al., 1999; Fernandez-Alonso et al., 2001; Ring et al., 2002; 360 Schenk et al., 2006; Delvaux et al., 2012, Lawley et al., 2013; Kolawole et al., 2018). Overall, 361 362 within the study area, we observe that the basement fabrics exhibit two styles, (1) discrete fabrics which include isolated magnetic lineaments of strong amplitude; and (2) distributed fabrics 363 which encompass fabric sets of multiple medium-to-low amplitude magnetic lineaments as 364 365 distributed fabrics.

366

367 *4.3.1. Southwestern boundary of the RNMRS*

In the northernmost part of SW Rukwa Rift (Chisi area) (Figs. 5A-C), we observe curvilinear fault geometries that follow Precambrian fabric (e.g., Ufipa, Chisi, Kalambo and Kanda Faults). In the Chisi area, the Rukwa Rift border fault consists of the Northern Ufipa Fault segment and the Chisi Fault segment. The tip of the Northern Ufipa Fault segment terminates against the WNW-ESE Chisi Fault at a high angle (Fig. 5A). The Chisi Fault aligns with a strong WNW-ESE magnetic-high lineament (discrete fabric) (Fig. 5B-C) known as the Chisi Shear Zone, which extends eastward into the rift basin (Theunissen et al., 1996; Boven et al., 1999; Schenk et al., 2006; Fig. 2B). Also, the truncated Ufipa Fault segment aligns with the Ufipa Terrane basement fabrics (distributed fabrics). The North Ufipa Fault and Chisi Fault link at a very high angle to form a salient that point basinward (the Chisi Salient).

In the central part of the Ufipa Fault (Figs. 6A-C), the fault segments also exhibit 378 379 curvilinear geometries and the hard linkage of major fault segments occur at high angles 380 (e.g., Kwera relay ramp). The Kwera relay ramp is the largest relay zone along the Ufipa Fault. To the north of the Kwera relay ramp, the fault trends parallel to a magnetic lineament (discrete 381 fabric) that is located to its east, whereas, to the west of this fault segment, the basement is 382 characterized by two cross-cutting sets (NNW-SSE and NW-SE) of distributed fabrics. The 383 NNW-SSE set represent the fabrics of the Ufipa Terrane, but the origin NW-SE is unknown at 384 385 this time. The Ufipa Fault segments appear to follow the NNW-SSE basement fabrics but sidesteps by means of short fault segments that align with the NW-SE fabric set. To the south of the 386 relay ramp, the Ufipa Fault strikes parallel to the Mughese Shear Zone fabric which is colinear 387 388 with the NNW-SSE set.

Towards the southern part of the Ufipa Fault, in Figures 7A-C, we observe that the Ufipa Fault segments exhibit rectilinear geometries such that it is difficult to delineate fault bends that could correspond to breached relay ramps. In addition, we observe a stronger alignment of the Ufipa Fault segments with the Mughese Shear Zone fabric within the area. To the east of the Ufipa Fault, a fault that strikes parallel to the Ufipa Fault separates the Musangano Trough from the Mbozi Block. The Mbozi basement is characterized by

metamorphic fabrics that strike WNW-ESE to NW-SE, oblique to the fault but in which subtlebends in the fault trend align with the basement fabric.

In the southern part of the Ufipa Fault (Figs. 8A-C), the fault is characterized by two 397 segments. One of the segments represents a rectilinear southward continuation of the Ufipa Fault 398 and is bounded to the east by a linear ridge that separates it from the Musangano Trough (see 399 400 "Mughese Fault" segment at Tunduma in Figs. 8A-C). The other segment splays away from the former and delineates a curvilinear geometry that looks like those in the northern and central 401 402 segments of the Ufipa Fault; this curvilinear segment bounds the southernmost part of 403 the Musangano Trough (see "Ufipa Fault" in Figs. 8A-C). Around Kaseye town (see Fig. 8A), the basement is partially buried and more deeply buried around Chitipa to the south. The 404 continuation of the Ufipa Fault is only evident in the aeromagnetic data as a strong magnetic-low 405 lineament that is bounded by bands of magnetic-high lineaments (see magnetic fabrics 406 around Kaseye town in Fig. 8B). Within the Kaseye area, the NW-striking Mughese Shear Zone 407 408 fabrics are truncated by a discrete N-S trending magnetic-high lineament (see area within purple rectangle in Fig 8C). The magnetic-low lineament that projects as a southward continuation of 409 the Ufipa Fault persists along the Mughese Shear Zone fabric into the Karonga area of the North 410 411 Basin of Malawi Rift where the Mughese Shear Zone is abruptly truncated by the Karonga Fault (KF in Fig. 8C). The Mbozi Terrane fabric strike NW-SE, at low angles to the trend of the 412 413 Mughese Shear Zone.

Detailed analyses of the onshore faults along the hinge zone of the Northern Malawi Rift (Karonga area) are well documented in Kolawole et al. (2018). Major onshore hinge zone faults include the Karonga Fault (KF), St. Mary Fault (SMF), Kaporo Fault (KPF), Lupaso Fault (LF), Katesula Fault (KTF) and the Mbiri Fault (Figs. 9A-C). Although the Karonga Fault cuts the

basement fabric, several basement-rooted buried fault segments along the rift margin align with 418 the fabric of the Mughese Shear Zone (Kolawole et al., 2018). It is interesting to note that 419 the Mbiri Fault, the longest fault (and potentially has the largest throw?) along the rift margin is 420 sub-parallel to the strike of the continuation of the Ufipa Fault into the area ("Mughese Fault" in 421 Fig. 9C). Although segments of the Mbiri Fault appear to align with the Mughese Shear 422 423 Zone fabic, it is not clear if the fault reactivated the southwestern boundary of the shear zone or if the fault partially aligns with the fabric of the shear zone. However, we observe that for the 424 most part, the side-steps along the Mbiri Fault align with the basement fabric. 425

426

427 *4.3.2.* Northeastern boundary of the RNMRS

In the northern part of the Lupa Fault, the fault trend defines long, rectilinear segments (Fig. 428 10A) and aligns with the Katuma Terrane, similar to those observed in the southern part of 429 the Ufipa Fault where faults align with the trend of the Ufipa Terrane (Fig. 7). Although, the E-430 431 W trending fabric of the Usagaran Orogenic Belt dominates the aeromagnetic data along the northeastern Rukwa Rift shoulder (Fig. 10B), we also observe that closer to the Lupa Fault scarp, 432 there are some lineaments that align with the fault. To the southwest of the Lupa Fault (within 433 434 the rift valley), a strong magnetic-high lineament which correspond to the Chisi Shear Zone (see onshore continuation and outcrop of the shear zone in Fig. 5), strike sub-parallel to the trend of 435 436 the Lupa Fault, but deviates more significantly southwards (Figs. 4B and 10).

The southern part of the Lupa Fault (between the Katuma Terrane and the Rungwe
Volcanic Province) is characterized by curvilinear fault segments (Fig. 10 and 11). The Lupa
Terrane fabrics are oriented WNW-ESE, oblique to the Lupa Fault trend (Figs. 11A-C).
However, subtle steps along the curvilinear fault segments align with the Lupa Terrane fabrics.

In the Rungwe Volcanic Province (RVP), the magnetic lineaments strike NW-SE (Fig. 11B), similar to those of the Mbozi Terrane (8B and C), and are truncated to the west by a strong NNW-striking magnetic high lineament (white arrows in Fig. 11B). Furthermore, we observe that the volcanic centers align with NNW-striking magnetic gradient superimposed on the NWstriking fabrics (black arrows in Fig. 11B). South of the Rungwe Volcanic Province, segments of the Livingstone Fault system describe rectilinear geometries and align with strong magnetic-high lineaments (shear zone?) in the Upangwa Terrane.

448

449 **5.0 DISCUSSION**

450 *5.1. Rift architecture*

The present morphology of the RNMRS reflects the result of multiple episodes of rifting that 451 have affected this part of eastern Africa i.e. a Permo-Triassic rifting episode (Karoo), a 452 Cretaceous episode and the ongoing Cenozoic rifting episode (e.g., Castaing, 1991; Morley et al., 453 454 1992). The Rukwa Rift has been described as both a graben (e.g., Zhao et al., 1997) and halfgraben (e.g., Kilembe and Rosendahl, 1992) bounded by the oppositely-dipping Ufipa and Lupa 455 normal faults. The Lupa Fault is commonly regarded as the major border fault of the Rukwa Rift 456 457 due to its larger throw of ~7 km (Peirce and Lipkov, 1988) relative to the Ufipa Fault (Fig. 12); however, it has also been shown that the Cretaceous and Cenozoic sediments in the rift thicken 458 459 towards both faults (Fig. 12; Morley et al., 1992; Zhao et al., 1997). In this study, our 460 topographical assessments (Fig. 3, profiles 1-7) show that the scarp height of the Ufipa Fault consistently exceeds that of the Lupa Fault through-out the rift segment, thus suggesting 461 462 significant footwall uplift along the Ufipa Fault.

The significantly lower scarp-height of the Lupa Fault suggests either that it has not been 463 very active in Cenozoic times or that it has been heavily eroded since the cessation of Mesozoic 464 rifting. However, based on these observations, we interpret that in the earlier rifting episodes 465 (especially in the Permo-Triassic Karoo episode), the Lupa Fault played the role of the major 466 border fault such that the basin defines a typical half-graben geometry; but in the present 467 468 Cenozoic phase of rifting, the Ufipa Fault appear to have been preferentially accommodating more strain. Therefore, we suggest that the Rukwa Rift is possibly transitioning into an 469 470 asymmetric-graben geometry. An asymmetric-graben is a graben with EMVD greater on one 471 border fault compared to the other one, such that the basin polarity has shifted to the fault with the greater 'exposed minimum vertical displacement' (EMVD) (Lao-Davila et al., 2015). The 472 implications of the present Rukwa Rift morphology on the Lupa Fault may reflect temporal and 473 474 spatial migration of strain accommodation from a previously dominant border fault into another one that has been previously less-dominant. This could possibly be explained by the Scholz and 475 476 Contreras (1998) suggestion that when a rift-bounding fault attains some limiting offset, motion on the fault will cease, and strain will be transferred to a new fault. 477

478

5.2. The Southwestern Boundary of the RNMRS and relationships with Precambrian Basement
Fabric

In the Chisi area, the Northern Ufipa Fault segment terminates against the Chisi Shear Zone along which the Chisi Fault segment developed. The termination of the Ufipa Fault at its intersection with this shear zone exemplifies one of the roles of pre-existing basement structures as temporal and/or spatial mechanical 'barriers' that arrest and delimit the continuous lateral propagation of a fault. Several studies on fracture propagation have demonstrated that fractures

are principally bifurcated, blunted, and/or arrested when they intersect discontinuities, stress 486 barriers and/or rock layers of significantly-contrasting mechanical properties along their path of 487 488 propagation (e.g., Helgeson and Aydin, 1991; Gudmundsson and Brenner, 2001; Zhang et al., 2007; Zhang and Jeffrey, 2008). Other examples of normal fault termination at long-lived 489 basement shear zones include the case of the Albertine-Rhino Graben terminating at the Aswa 490 491 Shear Zone (Katumwehe et al., 2015) and the Okavango Rift border faults against the Sekaka Shear Zone (Modisi et al., 2000). We suggest that both the reactivation of the Chisi Shear Zone 492 493 into the Chisi Fault and termination of fault segments at the shear zone demonstrate the strong 494 influence of the Chisi Shear Zone on the development of this part of the Rukwa Rift.

Although the northern segments of the Ufipa Fault align with the basement fabrics (Fig. 495 5B-C) and the southern segments show even stronger alignment with the NNW-SSE fabrics of 496 the Ufipa Terrane and/or Mughese Shear Zone (Fig. 7), we find that the central segments of the 497 498 fault show only partial alignment with this basement fabric (Fig. 6A-C). These observations 499 imply that, although the Ufipa Fault is thought to have largely propagated along the Mughese Shear Zone (Fig. 2; Delvaux et al., 2012), there is stronger control of the Mughese Shear Zone 500 and Ufipa Terrane fabrics on the fault development along its northern and southern segments 501 502 than in the central part. We suggest that the partial control of these NNW-SSE fabrics on the central Ufipa Fault segments is due to the occurrence of a NW-SE basement fabric set on the 503 504 Mughese Shear Zone and Ufipa Terrane fabric (Fig. 6). This may also explain the localization of 505 the largest relay zone along the Ufipa Fault at its central segment.

The Tunduma-Kaseye area of Malawi, through the Misuku Mountains (Fig. 8A) constitute the southern boundary of the Mbozi Block. Although, the SRTM DEM shows that the sub-aerial expression of the Ufipa Fault dies out roughly mid-way between Tunduma and

Kaseye, the filtered aeromagnetic data reveals that in the subsurface, the fault continues across 509 the Kaseye-Chitipa area as a distinct magnetic-low lineament that bounds the Mughese Shear 510 511 Zone to the south and runs southeastwards into the Karonga area (Fig. 8B). Upon closer observation of the continuation of this strong magnetic-low lineament in the Kaseye-Chitipa 512 area, we find that it cuts-across and offsets a N-S striking magnetic-high lineament which 513 514 extends 80 km southwards into the Permo-Triassic Luangwa Rift in Zambia. We interpret this N-S lineament as a mafic dike that is possibly related to one of the earlier (Triassic or Cretaceous) 515 episodes of rifting which are known to have been associated with extensive late-stage diking 516 517 events in the Luangwa Rift (e.g., Van de Velde and De Waele, 1998) and Shire Graben in southern Malawi (Castaing, 1991). Sedimentary deposits in the Kaseye-Chitipa area resulted in 518 the burial and lack of sub-aerial exposure of this structure, thus making this study the first 519 520 revelation of its existence in Northwestern Malawi.

Our analyses of the geometry of the interpreted dike structure (Fig. 13A), here in referred 521 522 to as the Chitipa Dike, shows a distinct difference in the geometry of the structure to the north where it is cut by the strong magnetic-low lineament (continuation of the Ufipa Fault) and to the 523 south (farther away from the fault intersection). South of Chitipa (Fig. 13B), we observe that the 524 525 north-trending dike describes a consistent left-stepping geometry which diminishes across the Chitipa town location and continues with a more rectilinear geometry northwards into the 526 527 Mughese Shear Zone area. This side-stepping geometry is typical of vertical sheet intrusions and 528 are related to either magma intrusion into pre-existing stepped joint systems (e.g., Baer, 1991) or 529 near-surface stress rotations during magma intrusion (e.g., Fossen, 2010). In this study, the 530 coincidence and strike of the dike-steps along the NW- to NNW- striking basement fabric may in fact suggest the possible influence of pre-existing basement fabric on the stepping geometries ofdike intrusions during their emplacement in host metamorphic rocks (Fig. 13B).

Further north, where the dike is cut by the continuation of the Ufipa Fault, the filtered 533 aeromagnetic data shows the dike exhibiting consistent right-lateral offsets across NW-SE 534 magnetic gradients (Fig. 13C). This clear distinction in the structural style of the dike south of 535 536 Chitipa and in the north across the continuation of the Ufipa Fault, suggest that the contrasting structural styles are associated with different geological processes. In a summary, we interpret 537 538 that along the southern boundary of the Mbozi Block, the continuation of the Ufipa Fault, which 539 itself aligns with the Mughese Shear Zone fabric (Fig. 8B-C), is a right-lateral strike-slip fault that displaced a N-S trending Mesozoic (?) dike intrusion (Fig. 13C). We further interpret that 540 this strike-slip fault reactivated the Precambrian Mughese Shear Zone at some time post-541 Cretaceous (i.e. related to the present Cenozoic rifting phase), and therefore refer to it as the 542 "Mughese Fault". This interpretation is further supported by the change in the morphological 543 544 expression of the Ufipa Fault from a typical single-scarp style into a narrow linear valley-ridge style in the Tunduma area in the SRTM DEM (see "linear ridge" in Fig. 8A). The observed 545 linear valley-ridge geomorphology is typical of active strike-slip fault zones (e.g., McCalpin et 546 547 al., 2009). In addition, previous field studies in the area (Delvaux et al., 2012) observed strikeslip displacement on rock outcrops at Tunduma and Mbozi Quarry ("Q" in Fig. 8A). Using the 548 549 Chitipa Dike as a strain marker, we observe that the offsets increase northwards across multiple 550 splays of the Mughese Fault and estimate that the displacement is maximum at the major 551 Mughese Fault trace (northernmost extent of the strike-slip fault zone). Since mafic intrusions 552 often produce magnetic anomalies larger than the actual size of the sources, it is practically 553 impossible to estimate the true cumulative strike-slip displacement from the aeromagnetic data.

However, based on the lateral dike separation across the fault on our aeromagnetic data, we estimate a minimum of 500 m strike-slip displacement along the Mughese Fault (Fig. 13C). In Figure 14, we present a conceptual model that summarizes our interpretation of the Chitipa Dike geometry and the interaction of the Mughese Fault with the dike.

In Tunduma area (Fig. 8A), the presence of discrete breaching of the linear ridge by 558 559 stream channels suggest that the strike-slip displacement along the Mughese Fault is most-likely 560 a short-lived event that occurred at some time in the past during the development of the RNMRS. 561 The curvilinear fault scarp adjacent to the Mughese Fault at Tunduma shows single-scarp 562 morphology (not linear-ridge morphology) typical of normal faults as seen on the other segments of the Ufipa Fault. Therefore, we interpret this curvilinear fault scarp as a possible old segment 563 of the Ufipa Fault that was 'pirated' by the Mughese strike-slip fault; thus, suggesting a phase in 564 which the Ufipa Fault accommodated strike-slip displacement. 565

Along the southwest margin of the North Malawi Rift (Karonga area), the Mughese Fault 566 567 diffuses into a zone of wide-spread faulting where the southeast-ward bend of the Mughese Shear Zone controls the development of the normal faults and recent seismicity along the basin 568 hinge margin (Fig. 9A-C) (Kolawole et al., 2018; Dawson et al., 2018). Further south of Karonga 569 570 town, the NNW-striking Mbiri Fault is the dominant fault structure in terms of its length (and displacement?) along this part of the hinge zone of the North Malawi Rift. We do not observe 571 572 any direct spatial connectivity between the Mughese Fault and the Mbiri Fault. However, based 573 on the sub-parallel geometry of both faults and the structural dominance of the Mbiri Fault in the 574 area, we suggest that the Mbiri Fault could possibly represent a continuation of the Mughese 575 Fault into the hinge zone of the Malawi Rift North Basin. It is also important to note that the 576 Mbiri Fault is synthetic to the Livingstone border Fault. Following the observations and

interpretations above, we suggest that there exists a well-developed continuous connectivity of rift-related structures along the southwestern boundary of the RNMRS, facilitated by the extent of the Mughese Shear Zone and the Ufipa Terrane. Interestingly, the linking of the oppositelydipping Ufipa and Mbiri Faults by the Mughese strike-slip fault describes a structure that, overall, is similar to that of the Morley et al. (1990) convergent-approaching normal fault system.

583

5.3. The Northeastern Boundary of the RNMRS and relationships with Precambrian Basement 585 Fabric

The northern segment of the Lupa Fault exhibits clear alignment with the trend of the Katuma Terrane (Fig. 10) and with a few interpretable magnetic lineaments (likely due to low resolution of the aeromagnetic data). We also note that the Lupa Fault is sub-parallel to the Chisi Shear Zone in this area. Farther south of the Lupa Fault (Kapalala-Kanga area; Figs. 10 A-C), the fault segments occur at a high angle to the Usagaran Belt and Lupa Terrane fabrics, thus indicating an apparent lack of control of pre-existing basement fabric on the propagation of the southern Lupa Fault, except in the coincidence of the fault steps with the trend of the basement fabrics.

The southern segment of the Lupa Fault transitions into the Rungwe Volcanic Province (RVP) where surficial cover of volcanic deposits obscures the southward continuation of the Lupa Fault (Fig. 11A). In addition, the presence of mafic volcanic deposits in the RVP (e.g., Fontijn et al., 2012) makes it difficult to make a reliable interpretation of the magnetic fabric of the underlying Precambrian basement (Fig. 11B). However, we find that a distinct magnetic-high lineament aligns with the Mbaka Fault surface trace (white arrows in Figs. 11A and 11B). Also, the distribution of volcanic centers in the RVP show alignment with both the Mbaka Fault trace

and a subtle curvilinear gradient (black arrows in Fig. 11B). Further south, the curvilinear 600 gradient connects with the Livingstone Fault, the northeastern border fault of the North Malawi 601 Rift. This curvilinear gradient coincides with the location and extents of the so-called "Ngozi-602 Rungwe Line" of Fontijn et al. (2010), described as a buried fault system that served as a conduit 603 for magmatic fluids to migrate to the surface volcanic vents. Therefore, although it is possible 604 605 that the magnetic anomalies in this area are affected by remanent magnetization from the volcanic deposits, we interpret that this aeromagnetic gradient provides a possible subsurface 606 607 evidence of the fault system (Ngozi-Rungwe Line) that connects the Lupa Fault and the Livingstone Fault across the RVP. The filtered aeromagnetic data and previous field studies 608 (e.g., Wheeler and Karson, 1989) shows that the Livingstone Fault segments align with and 609 reactivated the fabric of the Upangwa Terrane (Figs. 11B-C). The observations and 610 interpretations above suggest that there exists a well-developed continuous connectivity of rift-611 related structures along the northeastern boundary of the RNMRS. However, the relationship 612 613 between the basement fabric and the buried faults beneath the volcanic deposits remains unclear.

614

615 5.4. Implications for Rift Development

616 5.4.1. Rift Coupling

In the Rukwa Rift, the substantial dominance of the Ufipa Fault rift shoulder over that of the Lupa Fault may imply that the Ufipa Fault is the present-day active border fault of the Rukwa Rift. This proposition may be supported by the hypocentral location of the 1994 Mw5.9 Rukwa earthquake and its aftershoks with epicentral location in the northern part of the rift (Fig. 12; Zhao et al., 1997). The nodal planes of the earthquake focal mechanism solution are broadly consistent with the orientation of both the Lupa and Ufipa faults, and relative position of

aftershocks to the main shock is well determined (Fig. 12; Zhao et al., 1997). Considering the 623 uncertainty range of the earthquakes, the spatial distribution of the aftershocks relative to the 624 625 main shock delineates a sub-horizontal fault zone that most fits the subsurface projection of the Ufipa Fault (Fig. 12). In addition, field investigations of the Kwera relay ramp (see Fig. 6 for 626 location) revealed features that indicate recent activity along the Ufipa Fault (Delvaux et al., 627 628 2012). Camelbeeck and Iranga (1996) observed several lower crustal seismicity in the Rukwa Rift with most of the events clustering beneath the Songwe Trough and the Rungwe Volcanic 629 630 Province (southern parts of the rift; Fig. 1B). The locations of the clusters suggest activity along 631 the southern Lupa Fault and Mbeya Range Fault. However, since the scarp height (and throw?) of the Ufipa Fault decreases southwards (Fig. 3), and the throw on the Lupa Fault increases 632 southwards (and rapidly along the Songwe Trough) (Morley et al., 1992), we infer that the 633 present border fault role of the Ufipa Fault excludes the southermost parts of the Rukwa Rift. 634

It has also been observed that the early stage of continental rifting is typically 635 636 characterized by the development of along-axis alternating polarity of rift segments, rift border faults, uplifted rift flanks (e.g., Bosworth, 1985; Rosendahl, 1987; Hayward and Ebinger, 1996; 637 Lao-Davila et al., 2015). The zones of polarity changes (transfer/accommodation zones) serve to 638 639 transfer extensional strain between the rift segments and link the border faults which often have variable structural styles and geometries (e.g., Morley et al., 1990; Wilson, 1999). Within young 640 641 continental rift settings, interactions between these large border faults lead to the systematic 642 coupling of border faults and rift segments across the transfer zones, and subsequent growth of the rift system (e.g., Corti, 2012). Along the RNMRS, the alternating location of the of rift 643 644 shoulder uplift (SW in Rukwa Rift and NE in North Malawi Rift), typical of coupled rift 645 segments, suggest that the RNMRS can be considered a coupled rift segment. Further, our study

here shows that there is in fact, continuous structural continuation along the northeastern and 646 southwestern margins of the RNMRS, typical of a coupled rift segment. Although, studies in the 647 EARS and illustrations of its rift segments had always assumed this to be true, we hereby 648 provide evidence supporting it, for the first time. In the West Antarctic rift system, the 649 localization of recent volcanism along transverse structures within an accommodation zone (the 650 651 Discovery accommodation zone) suggests active structural interactions between the flanking rift segments (Wilson, 1999). Therefore, we further suggest that the focusing of Neogene volcanism 652 (e.g., Fontijn et al., 2010, 2012) along the northeastern boundary faults of the Mbozi 653 654 accommodation zone (Fig. 15A) may be indicative of the ongoing coupling of the Rukwa and North Malawi Rift's northeastern border faults. 655

656

657 5.4.2. Rift Kinematics

Several studies have suggested that the development of the RNMRS has been dominated by 658 659 dextral strike-slip kinematics (e.g., Chorowicz, 1989; Daly et al., 1989; Wheeler and Karson, 1994; Kervyn et al., 2006; Mortimer et al., 2007). However, analyses of fault architecture, fault-660 kinematics, paleostress and present-day earthquake focal mechanism solution in the Rukwa Rift 661 662 show that the present-architecture of the rift largely developed within a pure extensional setting with extension direction orthogonal to the trend of the RNMRS (Morley, 2010; Delvaux et al., 663 664 2012). Furthermore, Delvaux et al. (2012) observed dextral strike-slip faulting along the fault 665 systems bounding the Rukwa Rift, but concluded that the strike-slip event was transitory and was 666 associated with an early Mesozoic transpressional event that resulted in the inversion of Karoo 667 sediments. In this study, we observe the existence of a well-defined strike-slip fault bounding the 668 SW margin of the Mbozi Block that reactivated the Precambrian Mughese Shear Zone. We also

observe lack of present-day activity along the strike-slip fault, and that this fault displaced aburied mafic dike with at least 500 m of dextral offset.

671 In the absence of chronological data on the mapped dike, we posit that the dike is mostlikely associated with the widespread late-Karoo dike swarms observed in the Luangwa Rift and 672 Shire Graben (southern Malawi) (Castaing, 1991; Van de Velde and De Waele, 1998). We refer 673 674 to this strike-slip fault as the "Mughese Fault", and the buried dike as the "Chitipa Dike". The Chitipa Dike, presented for the first time in this work, may constitute the most excellent record 675 676 of strike-slip kinematics along the RNMRS. Although, our results agree with Delvaux et al. 677 (2012) in that the strike-slip faulting along the RNMRS was short-lived, we suggest that future geochronological analyses of this intrusion may provide the most-reliable constraint on the 678 timing of strike-slip faulting event. It is also interesting to note that if the Mughese strike-slip 679 fault is post-Karoo, its development represents a late reactivation of the Mughese Shear Zone in 680 the evolution of the RNMRS. However, late reactivation of rift-oblique basement shear zones is 681 682 not uncommon in rift basins (e.g., Muirhead and Kattenhorn, 2018).

Following the considerations above, we present cartoons of the RNMRS, illustrating the 683 continuous structural connectivity along the northeast and southwest boundaries guided by the 684 685 basement fabrics (Fig. 15B), and possible subsurface geometries and interactions of the domainbounding structures (Fig. 15B-E). The inferred dominance of the Ufipa Fault in the northern and 686 687 central parts of the Rukwa Rift (Fig. 12) suggest possible truncation of the Lupa Fault at depth, 688 such that the load of the basin hanging wall block is being carried by the Ufipa Fault (Fig. 15B). 689 However, seismic data is needed to confirm this interpretation. We illustrate a possible spatial 690 relationship between the RVP magma pathways and the Mbozi Block bounding faults in Figure 691 15C. In Figure 15D-E, we show a generalized basin geometry and flip in border fault polarity

from the Malawi Rift North Basin to the Usisya Basin. Overall, we posit that, along the northeastern boundary of the Mbozi Block transfer zone strain is accommodated by magmatism utilizing pre-existing fault systems, whereas, along the southwestern boundary, strain is accommodated by dextral strike-slip faulting.

696

697 5.5. Control of basement fabrics on normal fault geometries

Overall, along the border faults of the Rukwa Rift, we find that strongly-curvilinear normal fault 698 699 geometries (in plan-view) occur in three distinct settings. One, in areas where the basement 700 fabrics describe high curvatures (>15°) (e.g., in the Chisi area, northern segment of the Lupa Fault; Fig. 5). Second, in areas of superposition of discordant sets of basement fabrics, in which 701 the overall fault strike is parallel to one of the sets and relay ramp breach-faults follow the other 702 703 fabric set that is oblique to the overall fault strike (e.g., central segment of Ufipa Fault; Fig. 6). 704 Third, in areas where the faults propagate at high-angle to the strike of the basement fabrics (e.g., 705 in the Kapalala-Kanga area, southern segment of the Lupa Fault; Fig. 10). In general, along the RNMRS, we find that in areas where the basement fabrics show low curvatures ($<10^{\circ}$), the fault 706 segments tend to describe long, rectilinear geometries with narrow or almost unidentifiable 707 708 breached-relay zones (e.g., Southern Ufipa Fault, Fig. 7; Mughese Fault, Fig. 8; Livingstone Fault, Fig. 11). We suggest that the control of rectilinear ($<10^{\circ}$ curvature) basement fabrics on 709 710 the propagation of normal faults may result in the development of rectilinear fault segments with 711 greater likelihood of occurrence of narrow relay ramps and tip-to-tip fault linkage.

Curvilinear normal faults have been observed at various scales and at different extensional tectonic settings (Fossen and Rotevatn, 2016). However, the first order curvilinear normal faults are typically characterized by segment boundaries with salients (cusps) that plunge

basin-ward e.g., Salt-lake salient and Transverse Mountain salients of the Wasatch Fault in Utah 715 (Fig. 16A), and the Gullfaks salient in the North Sea (Fig. 16B) (Fossen and Rotevatn, 2016). 716 Also, the reported curvilinear faults show characteristic basin-ward concave geometries. 717 However, the South Oquirrh Mountains normal fault zone, although curvilinear (Wu and Bruhn, 718 719 1994), exhibits striking basin-ward convex geometry in which the cusps point into the footwall 720 of the fault (Fig. 16A). Wu and Bruhn (1994) suggested that convex curvilinear geometry of the 721 South Oquirrh Mountains normal fault zone developed by sequential propagation of the fault into 722 its foot-wall, guided by linkage across smaller en-echelon faults created by the lateral shear 723 components at the tips of the propagating fault. Here, in the Rukwa Rift, we observe both convex- and concave-curvilinear normal fault geometries along the Ufipa and Lupa Faults. The 724 725 central Ufipa Fault (Fig. 6) and southern Lupa Fault (Kapalala-Mwambani area in Fig. 10A-C) exhibit convex-curvilinear normal fault geometries, whereas the northern Ufipa Fault and the 726 Chisi Fault demonstrate concave-curvilinear fault geometries (linked at the Chisi salient) (Fig. 727 728 5). Also, we find striking similarities between the concave- and convex-curvilinear fault geometries of the Rukwa Rift (Fig. 16C) with those in the southern Malawi Rift (Fig, 16D), the 729 Jurassic sedimentary sequence of the northern North Sea rift (Gullfaks area) (Fig. 16B), and the 730 731 Provo-Salt Lake City area (Fig. 16A). As show in Figure 16D, the segments of the Bilila-Mtakataka Fault in southern Malawi Rift present excellent examples of convex-curvilinear 732 733 normal fault geometries (Jackson and Blekinsop, 1997). Recent studies on the relationships between the basement fabrics and the Bilila-Mtakataka Fault segments (Johnson et al., 2018; 734 735 Hodge et al., 2018) show that some of the segments appear to align with the distributed basement 736 fabrics, while others cut across the basement fabrics.

737 Based on the observations above, we present conceptual models for the control of various configurations of pre-existing basement fabrics on the development of curvilinear normal 738 fault plan-view geometries (Fig. 17). We show how discrete and distributed basement fabrics and 739 combinations of the two categories of fabrics can influence the plan-view geometry of normal 740 faults. However, there is need to better understand (1) the influence of the basement fabrics on 741 742 the geometries of curvilinear normal faults in 3-dimensions, (2) the influence of the extension direction on the development of the observed curvilinear normal faults in areas where the 743 744 basement fabric present mechanical anisotropy.

745 Although, Fossen and Rotevatn (2016) provide evidence of subsidiary short-cut faulting across a salient, suggesting an impending evolution of concave-curvilinear faults into rectilinear 746 747 faults, it is not yet clear if the model applies to convex-curvilinear normal faults since the two styles of faults are geometrically different. However, the synthetic Bilila-Mtakataka and the 748 749 Chirobwe-Ncheu Faults (Fig. 16D) in southern Malawi Rift may provide some insight. Since the 750 Chirobwe-Ncheu Fault is older than the Bilila-Mtakataka Fault (Jackson and Blekinsop, 1997), the rectilinear geometry of the Chirobwe-Ncheu Fault suggests that the apices of convex 751 curvilinear segments may likewise eventually get breached to form more-rectilinear fault 752 753 segments. Conversely, we observe the opposite of this model along the Lupa Fault, where the 754 more-rectilinear northern Lupa Fault has accommodated much less strain compared to its 755 curvilinear southern segment which has the most strain within the Rukwa Rift (Morley et al., 756 1992). Therefore, we suggest that although the model of temporal progression from a curvilinear to rectilinear fault geometry may apply to some large normal faults, it may not apply to others. 757

758

The basin scale splaying of the Rukwa Rift around the Mbozi Block into the Musangano 761 and Songwe Troughs (Fig. 1B) obviously represents a smaller-scale of rift bifurcation when 762 compared to the continental scale bifurcation of rift systems around microplates. Examples of 763 such continental-scale rift bifurcation include the branching of the East African Rift around the 764 765 Tanzania microplate into the western and eastern branches (Fig. 1A; e.g., Rosendahl, B.R., 1987; Versfelt and Rosendahl, 1989), the Red Sea Rift around the Sinai microplate into the Gulf of 766 767 Suez Rift and Dead Sea Transform, and the South Atlantic Rift around the Sergipe microplate 768 into the Tucano-Recôncavo Rift and Sergipe-Alagoas Transform (e.g., Szatmari and Milani, 1999) (Figs. 18A-C). Based on scale distinction, we therefore refer to the continental rift-system 769 scale bifurcation as first (1st) order rift bifurcation (Figs. 18A-C) and the rift-basin scale 770 bifurcation as second (2nd) order rift bifurcation (Fig. 18D-F). Similar to the Rukwa Rift, 2nd 771 772 order rift bifurcations are common along the East African Rift System. Examples include the 773 Southern Malawi Rift bifurcation around the Shire Horst, the Shire Graben bifurcation around the Namalambo Horst, and the Albertine Graben bifurcation around the Rwenzori Block (Fig. 774 18B; e.g., Castaing, 1991; Koehn et al., 2008; Lao-Davila et al., 2015; Xue et al., 2017). 775

Regardless of scale, numerical models have showed that inherited structural heterogeneity and lateral strength variations are key controls on rift bifurcation (e.g., Brune and Autin, 2013; Brune et al., 2017). However, it appears that 1st order bifurcations commonly occur at the tip of pre-existing microcratonic blocks along the path of propagation of a continental rift system (e.g., Fig. 18A). Also, 2nd order bifurcations appear to occur at the transfer zones between approaching rift segments, possibly due to a high tendency for the development of interfingering fault blocks in the transfer zones between colinear approaching rift segments (Morley, 1995) and lateral rotation of the trapped blocks in the transfer zones between overlapping approaching riftsegments (Koehn et al., 2008).

It is possible that the bifurcation of the Rukwa Rift around the Mbozi Block is related to 785 the location of the block within the transfer zone of the colinear approaching Rukwa and North 786 Malawi Rift segments. However, we suggest that the basement fabrics of the Ubendian Belt 787 788 around the Mbozi Block transfer zone could be playing a complementary role in facilitating and guiding the intra-rift bifurcation of the Rukwa Rift around the block. Our filtered aeromagnetic 789 790 map (Fig. 4B) shows that the block is dominated by a WNW-ESE and N-S fabrics. According to 791 Daly (1988), the Meta-basites and intermediate granulites and quartiles of the Mbozi Block are characterized by lineations that trend NE-SW. These observations, however, suggest that the 792 793 Mbozi Block fabrics strike at oblique to high-angles to the trend of the colinear fabrics of the basement terranes bounding the Mbozi Block (Katuma-Upangwa Terranes to the northeast, and 794 795 those of the Ufipa Terrane to the southwest) and the main rift-bounding faults (the Lupa, Ufipa, 796 Livingstone and Mughese Faults) (Fig. 15A). Therefore, we suggest that the colinear fabrics of the basement terranes surrounding the Mbozi Block which are already controlling the 797 propagation and linking of the rift-bounding faults may be playing a significant role in guiding 798 799 the bifurcation of the Rukwa Rift around the Mbozi Block (Figs. 4B, 7, 8 and 11).

800

801 **6.0 CONCLUSIONS**

Our topographic analyses of the morphology of the RNMRS and detailed study of the relationships between the pre-existing basement fabric and rift-related faults provide, for the first time, evidence supporting the coupling of the Rukwa and North Malawi Rift. Our topographic analyses in the Rukwa Rift suggest that the Ufipa Fault is the present-day active border fault of

the rift. We find that the Ufipa fault is the dominant topographic feature in the northern part of the RMNRS and diminishes as it encounters the Mbozi block where it becomes a strike slip fault (Mughese Fault), at which point the border fault polarity flips and the Livingstone Fault is the dominant fault in the southern part of the RNMRS.

Further, we demonstrate the continuity structures along the northeastern and 810 811 southwestern margins of the RNMRS. We show that this structural connectivity across the Mbozi Block transfer zone between the rifts is guided by the pre-existing Precambrian terrane 812 813 fabrics and associated shear zones. We show that the coupling of the RNMRS along the 814 northeastern boundary of the Mbozi Block transfer zone is accommodated by magmatism along the linking faults, whereas, coupling along the southwestern boundary is accommodated by 815 strike-slip faulting. Overall, we suggest that the continuation of the boundary faults along the 816 RNMRS, and their alignment with colinear Precambrian basement fabric and shear zones 817 818 indicate the influence of the pre-existing basement structures on the coupling and amalgamation 819 of approaching colinear rift segments. On the basin-scale bifurcation of the Rukwa Rift, we infer that the discordance of the basement fabrics within the Mbozi Block transfer zone to those of the 820 basement terranes bounding it may have facilitated the development of intra-rift bifurcation of 821 822 the rift around the transfer zone.

Furthermore, we show the influence of pre-existing basement fabrics on the development of the RNMRS as evidenced in the geometry, termination and kinematics of the rift-bounding fault segments. Our observations suggest that curvilinear normal fault geometries developed in areas where the basement fabrics are either curvilinear, composed of superposed sets of differently-orientated fabrics, or not favorably oriented to the extensional stress field. Whereas, long, rectilinear fault geometries with narrow or almost unidentifiable breached-relay zones

developed in areas where the pre-existing basement fabrics are roughly rectilinear, suggestingthe greater likelihood of occurrence of tip-to-tip linkage of fault segments.

Finally, we present the existence of a buried Pre-Cenozoic strike-slip-faulted mafic dike, which we suggest is potentially the most excellent record of strike-slip kinematics along the RNMRS. We further suggest that future geochronological analyses of this intrusion may provide the most-reliable constraint on the timing of the controversial strike-slip faulting event along the RNMRS.

836

837 Acknowledgements

This work was partially supported by the National Science Foundation (NSF) grant EAR10-838 09988 (awarded to E.A. Atekwana). Also, we acknowledge the Oklahoma State University 839 (OSU) for the Niblack Scholarship awarded to Erin Heilman. We thank the Geological Survey 840 Department of Malawi for allowing us to purchase the 2013 aeromagnetic data used in this study. 841 We also thank the Zambia Geological Survey for allowing us to purchase the aeromagnetic data 842 used in this study. We thank South African Development Community (SADC) for providing the 843 Tanzania aeromagnetic data used in this study. This is the Oklahoma State University Boone 844 845 Pickens School of Geology contribution no. 2018-.

847 **References**

Baer, G., 1991. Mechanisms of dike propagation in layered rocks and in massi	e, porous
--	-----------

- sedimentary rocks. *Journal of Geophysical Research: Solid Earth*, 96(B7), pp.11911-
- 850 11929.
- Baranov, V., 1957. A new method for interpretation of aeromagnetic maps: pseudo-gravimetric
 anomalies. *Geophysics*, 22(2), pp.359-382.
- 853 Borrego, D.J., 2016. Crustal Structure of the Rungwe Volcanic Province and Region
- 854 Surrounding the Northern Lake Malawi Rift Basin. MSc Thesis, Pennsylvania State855 University.
- Bosworth, W., 1985. Geometry of propagating continental rifts. *Nature*, *316*(6029), p.625.
- Boven, A., Theunissen, K., Sklyarov, E., Klerkx, J., Melnikov, A., Mruma, A. and Punzalan, L.,
- 858 1999. Timing of exhumation of a high-pressure mafic granulite terrane of the
- Paleoproterozoic Ubende belt (West Tanzania). *Precambrian Research*, *93*(1), pp.119137.
- Brune, S. and Autin, J., 2013. The rift to break-up evolution of the Gulf of Aden: Insights from
 3D numerical lithospheric-scale modelling. *Tectonophysics*, 607, pp.65-79.
- Brune, S., Corti, G. and Ranalli, G., 2017. Controls of inherited lithospheric heterogeneity on rift
 linkage: Numerical and analog models of interaction between the Kenyan and Ethiopian
 rifts across the Turkana depression. *Tectonics*, *36*(9), pp.1767-1786.
- 866 Camelbeeck, T. and Iranga, M.D., 1996. Deep crustal earthquakes and active faults along the
- 867 Rukwa trough, eastern Africa. *Geophysical Journal International*, *124*(2), pp.612-630.
- 868 Castaing, C., 1991. Post-Pan-African tectonic evolution of South Malawi in relation to the
- 869 Karroo and recent East African rift systems. *Tectonophysics*, 191(1-2), pp.55-73.

- 870 Chorowicz, J., 1989. Transfer and transform fault zones in continental rifts: examples in the
- 871 Afro-Arabian rift system. Implications of crust breaking. *Journal of African Earth*872 *Sciences (and the Middle East)*, 8(2-4), pp.203-214.
- 873 Chorowicz, J., 2005. The east African rift system. *Journal of African Earth Sciences*, *43*(1),
 874 pp.379-410.
- Collanega, L., Bell, R., Coleman, A.J., Lenhart, A. and Breda, A., 2018. How do intra-basement
 fabrics influence normal fault growth? Insights from the Taranaki Basin, offshore New
 Zealand. EarthArxiv, DOI: 10.31223/osf.io/8rn9u
- 878 Corti, G., 2012. Evolution and characteristics of continental rifting: Analog modeling-inspired
- view and comparison with examples from the East African Rift System. *Tectonophysics*,
 522, pp.1-33.
- Daly, M.C., 1988. Crustal Shear Zones in Central Africa A kinematic approach to Proterozoic
 Tectonics. *Episodes*, 11(1), pp.5-11.
- 883 Daly, M.C., Chorowicz, J. and Fairhead, J.D., 1989. Rift basin evolution in Africa: the influence
- 884 of reactivated steep basement shear zones. *Geological Society, London, Special*885 *Publications*, 44(1), pp.309-334.
- Bawson, S.M., Laó-Dávila, D.A., Atekwana, E.A. and Abdelsalam, M.G., 2018. The influence
- of the Precambrian Mughese Shear Zone structures on strain accommodation in the
 northern Malawi Rift. *Tectonophysics*, 722, pp.53-68.
- 889 Delvaux, D., and Hanon, M., 1991. Neotectonics of the Mbeya area, SW Tanzania. Annual
- 890 report of the Royal Museum of Central Africa, Department of Geology and
- 891 *Mineralogy*, *1992*, pp.87-97.

892	Delvaux, D., Kervyn, F., Macheyeki, A.S. and Temu, E.B., 2012. Geodynamic significance of
893	the TRM segment in the East African Rift (W-Tanzania): Active tectonics and paleostress
894	in the Ufipa plateau and Rukwa basin. Journal of Structural Geology, 37, pp.161-180.
895	Delvaux, D., Levi, K., Kajara, R. and Sarota, J., 1992. Cenozoic paleostress and kinematic
896	evolution of the Rukwa-North Malawi rift valley (East African Rift System). Bulletin des
897	Centres de Recherche Exploration-Production ElfAquitaine, 16, pp.383-406.
898	Fernandez-Alonso, M., Delvaux, D., Klerkx, J. and Theunissen, K., 2001. Structural link
899	between Tanganyika-and Rukwa-rift basins at Karema-Nkamba (Tanzania): basement
900	structural control and recent evolution. Mus. Roy. Afr. Centr., Tervuren (Belgique), Dép.
901	<i>Géol. Min., Rap. Ann</i> , pp.91-100.
902	Fontijn, K., Delvaux, D., Ernst, G.G., Kervyn, M., Mbede, E. and Jacobs, P., 2010. Tectonic
903	control over active volcanism at a range of scales: case of the Rungwe Volcanic
904	Province, SW Tanzania; and hazard implications. Journal of African Earth Sciences,
905	58(5), pp.764-777.
906	Fontijn, K., Williamson, D., Mbede, E. and Ernst, G.G., 2012. The Rungwe Volcanic Province,
907	Tanzania–A volcanological review. Journal of African Earth Sciences, 63, pp.12-31.
908	Fossen, H., 2010. Structural geology. Cambridge University Press.
909	Fossen, H. and Rotevatn, A., 2016. Fault linkage and relay structures in extensional settings—A
910	review. Earth-Science Reviews, 154, pp.14-28.
911	Foster, A., Ebinger, C., Mbede, E. and Rex, D., 1997. Tectonic development of the northern
912	Tanzanian sector of the East African Rift System. Journal of the Geological

Society, *154*(4), pp.689-700.

914	Fritz, H., Abdelsalam, M., Ali, K.A., Bingen, B., Collins, A.S., Fowler, A.R., Ghebreab, W.,
915	Hauzenberger, C.A., Johnson, P.R., Kusky, T.M. and Macey, P., 2013. Orogen styles in
916	the East African Orogen: a review of the Neoproterozoic to Cambrian tectonic
917	evolution. Journal of African Earth Sciences, 86, pp.65-106.
918	Gawthorpe, R.L., Jackson, C.A.L., Young, M.J., Sharp, I.R., Moustafa, A.R. and Leppard, C.W.,
919	2003. Normal fault growth, displacement localisation and the evolution of normal fault
920	populations: the Hammam Faraun fault block, Suez rift, Egypt. Journal of Structural
921	<i>Geology</i> , 25(6), 883-895.
922	Grauch, V.J.S. and Hudson, M.R., 2007. Guides to understanding the aeromagnetic expression of
923	faults in sedimentary basins: Lessons learned from the central Rio Grande rift, New
924	Mexico. <i>Geosphere</i> , <i>3</i> (6), pp.596-623.
925	Grauch, V.J.S. and Hudson, M.R., 2011. Aeromagnetic anomalies over faulted strata. The
926	<i>Leading Edge</i> , <i>30</i> (11), pp.1242-1252.
927	Gudmundsson, A. and Brenner, S.L., 2001. How hydrofractures become arrested. Terra
928	<i>Nova</i> , <i>13</i> (6), pp.456-462.
929	Hayward, N.J. and Ebinger, C.J., 1996. Variations in the along-axis segmentation of the Afar
930	Rift system. Tectonics, 15(2), pp.244-257.
931	Helgeson, D.E. and Aydin, A., 1991. Characteristics of joint propagation across layer interfaces
932	in sedimentary rocks. Journal of Structural Geology, 13(8), pp.897-911.
933	Henderson, R.G. and Zietz, I., 1949. The upward continuation of anomalies in total magnetic

934 intensity fields. *Geophysics*, 14(4), pp. 517-534.

935	Hodge, M., Fagereng, Å., Biggs, J., and Mdala, H., 2018 Controls on early-rift geometry: New
936	perspectives from the Bilila-Mtakataka fault, Malawi. Geophysical Research Letters, 45,
937	3896–3905.
938	Hodgson, I., Illsley-Kemp, F., Gallacher, R.J., Keir, D., Ebinger, C.J. and Mtelela, K., 2017.
939	Crustal structure at a young continental rift: A receiver function study from the
940	Tanganyika Rift. <i>Tectonics</i> , <i>36</i> (12), pp.2806-2822.
941	Jackson, J. and Blenkinsop, T., 1997. The Bilila-Mtakataka fault in Malaŵi: An active, 100-km
942	long, normal fault segment in thick seismogenic crust. Tectonics, 16(1), pp.137-150.
943	Johnson, S., Mendez, K., Beresh, S.C.M., Mynatt, W.G., Elifritz, E.A., Laó-Dávila, D.A.,
944	Atekwana, E.A., Abdelsalam, M.G., Chindandali, P.R.N., Chisenga, C. and Gondwe, S.,
945	2017 The Relationships of Subparallel Synthetic Faults and Pre-existing Structures in
946	the Central Malawi Rift. AGU Fall Meeting poster number T22C-03.
947	Katumwehe, A.B., Abdelsalam, M.G. and Atekwana, E.A., 2015. The role of pre-existing
948	Precambrian structures in rift evolution: The Albertine and Rhino grabens,
949	Uganda. Tectonophysics, 646, pp.117-129.
950	Kervyn, F., Ayub, S., Kajara, R., Kanza, E. and Temu, B., 2006. Evidence of recent faulting in
951	the Rukwa rift (West Tanzania) based on radar interferometric DEMs. Journal of African
952	<i>Earth Sciences</i> , 44(2), pp.151-168.
953	Kilembe, E.A. and Rosendahl, B.R., 1992. Structure and stratigraphy of the Rukwa
954	rift. Tectonophysics, 209(1-4), pp.143-158.
955	Kim, S., Nyblade, A.A. and Baag, C.E., 2009. Crustal velocity structure of the Rukwa Rift in the
956	western branch of the East African Rift system. South African Journal of Geology, 112(3-
957	4), pp.251-260.

958	Kinabo, B.D., Atekwana, E.A., Hogan, J.P., Modisi, M.P., Wheaton, D.D. and Kampunzu, A.B.,
959	2007. Early structural development of the Okavango rift zone, NW Botswana. Journal of
960	African Earth Sciences, 48(2), pp.125-136.
961	Kinabo, B.D., Hogan, J.P., Atekwana, E.A., Abdelsalam, M.G. and Modisi, M.P., 2008. Fault
962	growth and propagation during incipient continental rifting: Insights from a combined
963	aeromagnetic and Shuttle Radar Topography Mission digital elevation model
964	investigation of the Okavango Rift Zone, northwest Botswana. Tectonics, 27(3).
965	Koehn, D., Aanyu, K., Haines, S. and Sachau, T., 2008. Rift nucleation, rift propagation and the
966	creation of basement micro-plates within active rifts. Tectonophysics, 458(1-4), pp.105-
967	116.
968	Kolawole, F., Atekwana, E.A., Laó-Dávila, D.A., Abdelsalam, M.G., Chindandali, P.R., Salima,
969	J. and Kalindekafe, L., 2018. Active deformation of Malawi Rift's North Basin hinge
970	zone modulated by reactivation of pre-existing Precambrian shear zone fabric. Tectonics,
971	<i>37</i> , pp.683–704.
972	Lao-Davila, D.A., Al-Salmi, H.S., Abdelsalam, M.G. and Atekwana, E.A., 2015. Hierarchical
973	segmentation of the Malawi Rift: The influence of inherited lithospheric heterogeneity
974	and kinematics in the evolution of continental rifts. <i>Tectonics</i> , 34(12), pp.2399-2417.
975	Lawley, C.J., Selby, D., Condon, D.J., Horstwood, M., Millar, I., Crowley, Q. and Imber, J.,
976	2013. Lithogeochemistry, geochronology and geodynamic setting of the Lupa Terrane,
977	Tanzania: implications for the extent of the Archean Tanzanian Craton. Precambrian
978	Research, 231, pp.174-193.

979	Lenoir, J.L., Liégeois, J.P., Theunissen, K. and Klerkx, J., 1994. The Palaeoproterozoic
980	Ubendian shear belt in Tanzania: geochronology and structure. Journal of African Earth
981	Sciences, 19(3), pp.169-184.
982	Mbede, E.I., 2002. Interpretation of refelction seismic data from the Usangu Basin, East African
983	Rift System. Tanzania Journal of Science, 28(1), pp.83-97.
984	McCalpin, J.P., Rockwell, T.K. and Weldon II, R.J., 2009. Paleoseismology of Strike-Slip
985	Tectonic Environments. International Geophysics, 95, pp.421-496.
986	Modisi, M.P., Atekwana, E.A., Kampunzu, A.B. and Ngwisanyi, T.H., 2000. Rift kinematics
987	during the incipient stages of continental extension: Evidence from the nascent Okavango
988	rift basin, northwest Botswana. Geology, 28(10), pp.939-942.
989	Morley, C.K., 1995. Developments in the structural geology of rifts over the last decade and their

- 990 impact on hydrocarbon exploration. *Geological Society, London, Special*
- 991 *Publications*, 80(1), pp.1-32.
- Morley, C.K., 2010. Stress re-orientation along zones of weak fabrics in rifts: An explanation
- 993 for pure extension in 'oblique' rift segments?. *Earth and Planetary Science*

994 *Letters*, 297(3), pp.667-673.

- Morley, C.K., Cunningham, S.M., Harper, R.M. and Wescott, W.A., 1992. Geology and
 geophysics of the Rukwa rift, East Africa. *Tectonics*, 11(1), pp.69-81.
- 997 Morley, C.K., Nelson, R.A., Patton, T.L. and Munn, S.G., 1990. Transfer zones in the East
- 998 African rift system and their relevance to hydrocarbon exploration in rifts (1). AAPG
- 999 *Bulletin*, 74(8), pp.1234-1253.

- 1000 Mortimer, E., Paton, D.A., Scholz, C.A., Strecker, M.R. and Blisniuk, P., 2007. Orthogonal to
- oblique rifting: effect of rift basin orientation in the evolution of the North basin, Malawi
 Rift, East Africa. *Basin Research*, *19*(3), pp.393-407.
- Muirhead, J.D. and Kattenhorn, S.A., 2018. Activation of preexisting transverse structures in an
 evolving magmatic rift in East Africa. *Journal of Structural Geology*, *106*, pp.1-18.
- 1005 Njinju, E.A., Atekwana, E.A., Stamps, D.S., Abdelsalam, M.G., Atekwana, E.A., Mickus, K.L.,
- 1006 Kolawole, F. and Nyalugwe, V., 2018. Lithospheric Structure of the Malawi Rift:
- 1007 Implications for Rifting Processes in Magma Poor Rift Systems. *EarthArXiv*, DOI:
- 1008 10.31223/osf.io/83qd9
- Peirce, J.W. and Lipkov, L., 1988. Structural interpretation of the Rukwa rift, Tanzania. *Geophysics*, 53(6), pp.824-836.
- 1011 Phillips, T.B., Jackson, C.A., Bell, R.E., Duffy, O.B. and Fossen, H., 2016. Reactivation of
- 1012 intrabasement structures during rifting: A case study from offshore southern
- 1013 Norway. *Journal of Structural Geology*, *91*, pp.54-73.
- 1014 Pik, R., Marty, B., Carignan, J., Yirgu, G. and Ayalew, T., 2008. Timing of East African Rift
- development in southern Ethiopia: Implication for mantle plume activity and evolution of
 topography. *Geology*, *36*(2), pp.167-170.
- 1017 Ring, U., Kröner, A., Buchwaldt, R., Toulkeridis, T. and Layer, P.W., 2002. Shear-zone patterns
- 1018 and eclogite-facies metamorphism in the Mozambique belt of northern Malawi, east-
- 1019 central Africa: implications for the assembly of Gondwana. *Precambrian*
- **1020** *Research*, *116*(1), pp.19-56.
- 1021 Rosendahl, B.R., 1987. Architecture of continental rifts with special reference to East
- 1022 Africa. Annual Review of Earth and Planetary Sciences, 15(1), pp.445-503.

- 1023 Rotevatn, A., Jackson, C.A.L., Tvedt, A.B.M., Bell, R. and Blækkan, I., 2018. How do normal
 1024 faults grow?. EarthArXiv.
- 1025 Salem, A., Williams, S., Fairhead, J.D., Ravat, D. and Smith, R., 2007. Tilt-depth method: A
- simple depth estimation method using first-order magnetic derivatives. *The Leading Edge*, 26(12), pp.1502-1505.
- Sarafian, E., Evans, R.L., Abdelsalam, M.G., Atekwana, E., Elsenbeck, J., Jones, A.G. and
 Chikambwe, E., 2018. Imaging Precambrian lithospheric structure in Zambia using
 electromagnetic methods. *Gondwana Research*, *54*, pp.38-49.
- 1031 Schenk, V., Boniface, N., Loose, D., Alkmim, F.F. and Noce, C.M., 2006. Paleoproterozoic
- 1032 subduction zones at the margins of the Tanzania and Congo Cratons: evidence from
- 1033 eclogites with MORB-type chemistry in the Usagaran–Ubendian Belts of Tanzania and
- 1034 the Nyong complex of Cameroon. *The Paleoproterozoic Record of the São Francisco*
- 1035 *Craton*, pp.102-103.
- 1036 Scholz, C.H. and Contreras, J.C., 1998. Mechanics of continental rift
- 1037 architecture. *Geology*, *26*(11), pp.967-970.
- Silva, J.B., 1986. Reduction to the pole as an inverse problem and its application to low-latitude
 anomalies. *Geophysics*, 51(2), pp.369-382.
- Siuda, K., Magee, C., Bell, R., Jackson, C.A.L. and Collanega, L., 2018. Pre-existing basement
 thrusts influence rifting in the Taranaki Basin, New Zealand. EarthArXiv.
- 1042 Szatmari, P. and Milani, E.J., 1999. Microplate rotation in northeast Brazil during South Atlantic
- rifting: Analogies with the Sinai microplate. *Geology*, 27(12), pp.1115-1118.

1044	Taylor, B., Weiss, J.R., Goodliffe, A.M., Sachpazi, M., Laigle, M. and Hirn, A., 2011. The
1045	structures, stratigraphy and evolution of the Gulf of Corinth rift, Greece. Geophysical
1046	Journal International, 185(3), pp.1189-1219.

1047 Theunissen, K., Klerkx, J., Melnikov, A. and Mruma, A., 1996. Mechanisms of inheritance of

rift faulting in the western branch of the East African Rift, Tanzania. *Tectonics*, 15(4),
pp.776-790.

- 1050 Van de Velde, P., and De Waele, B., 1998. Geology of the Mupamadzi River area. Explanation
 1051 of degree sheet 1231, SW quarter, Report No. 105, *Geological Survey Department*,
 1052 *Republic of Zambia*.
- 1053 Versfelt, J. and Rosendahl, B.R., 1989. Relationships between pre-rift structure and rift
 1054 architecture in Lakes Tanganyika and Malawi, East Africa. *Nature*, *337*(6205), p.354.
- 1055 Wheeler, W.H. and Karson, J.A., 1989. Structure and kinematics of the Livingstone Mountains
- border fault zone, Nyasa (Malawi) Rift, southwestern Tanzania. *Journal of African Earth Sciences (and the Middle East)*, 8(2-4), pp.393-413.
- 1058 Wheeler, W.H. and Karson, J.A., 1994. Extension and subsidence adjacent to a "weak"
- 1059 continental transform: An example from the Rukwa rift, East Africa. *Geology*, 22(7),
 1060 pp.625-628.
- 1061 Wichura, H., Bousquet, R., Oberhänsli, R., Strecker, M.R. and Trauth, M.H., 2011. The Mid-

1062 Miocene East African Plateau: a pre-rift topographic model inferred from the

- 1063 emplacement of the phonolitic Yatta lava flow, Kenya. *Geological Society, London*,
- 1064 *Special Publications*, *357*(1), pp.285-300.
- Wilson, T.J., 1999. Cenozoic structural segmentation of the Transantarctic Mountains rift flank
 in southern Victoria Land. *Global and Planetary Change*, 23(1-4), pp.105-127.

1067	Wu, D. and Bruhn, R.L., 1994. Geometry and kinematics of active normal faults, South Oquirrh
1068	Mountains, Utah: implication for fault growth. Journal of Structural Geology, 16(8),
1069	pp.1061-1075.
1070	Xue, L., Gani, N.D. and Abdelsalam, M.G., 2017. Geomorphologic proxies for bedrock rivers:
1071	A case study from the Rwenzori Mountains, East African Rift system. Geomorphology,
1072	285, pp.374-398.
1073	Zhang, X. and Jeffrey, R.G., 2008. Reinitiation or termination of fluid-driven fractures at
1074	frictional bedding interfaces. Journal of Geophysical Research: Solid Earth, 113(B8).
1075	Zhang, X., Jeffrey, R.G. and Thiercelin, M., 2007. Deflection and propagation of fluid-driven
1076	fractures at frictional bedding interfaces: a numerical investigation. Journal of Structural
1077	<i>Geology</i> , 29(3), pp.396-410.
1078	Zhao, M., Langston, C.A., Nyblade, A.A. and Owens, T.J., 1997. Lower-crustal rifting in the
1079	Rukwa graben, East Africa. Geophysical Journal International, 129(2), pp.412-420.
1080	
1081	
1082	
1083	
1084	
1085	
1086	
1087	
1088	
1089	
1090	
1091	

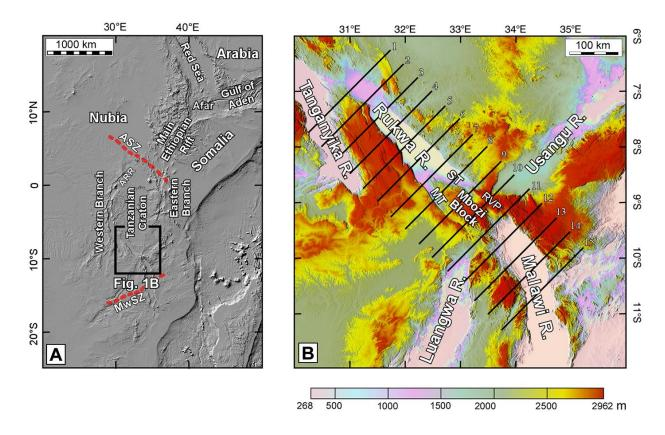
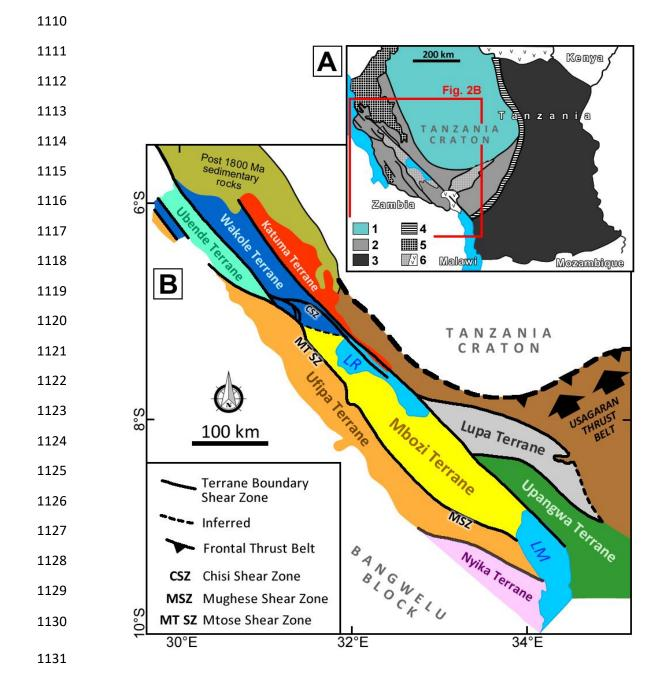
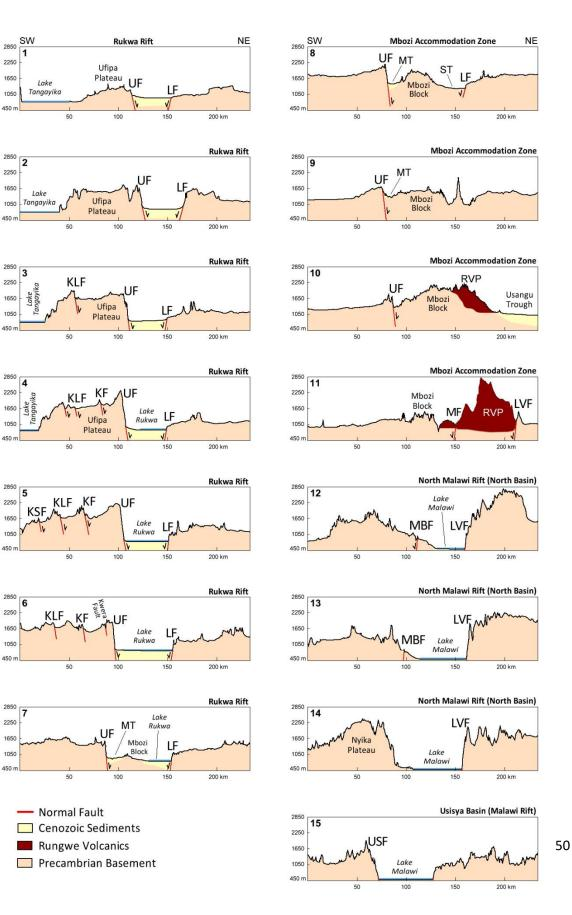


Fig.1. (A) Topographic map of the East African Rift System, showing the segments of the rift
system and the location of the Rukwa-North Malawi Rift Segment (RNMRS) (black square). (B)
Digital Elevation Model (DEM) of the RNMRS showing the different domains. Solid black lines
represent topographic profile lines shown in Figure 3. ARR= Albertine-Rhino Rift, ASZ= Aswa



Shear Zone, MT= Musangano Trough, MwSZ= Mwembeshi Shear Zone, RVP= Rungwe
Volcanic Province, ST= Songwe Trough.

Fig. 2. (A) Precambrian domains around the Tanzanian Craton (modified after Theunissen et al., 1996; Boven et al., 1999; Fernandez-Alonso et al., 2001; Schenk et al., 2006). 1 = Archean craton; 2 = Paleoproterozoic Usagaran and Ubendian orogenic belts; 3 = Mozambique orogenic belt; 4 = western limit of Pan-African influence; 5 = Meso and/or Neoproterozoic sediments (*only for the Ubendian Belt region*); 6 = Phanerozoic volcanics and sedimentary rocks. (B) Regional geological map of southwest Tanzania showing the terrane structure of the Ubendian orogenic belt within which the Rukwa-Malawi Rift Segment (RNMRS) developed.





450 n

450 n

450 n

1142 1143 1144 1145 1146 1147 1148	Fig. 3. Topographic profiles across the Rukwa - North Malawi Rift segment. Profile numbers correspond to the profiles in Figure 1B. $KLF = Kalambo Fault$, $KF = Kanda Fault$, $KSF = Kasanga Fault$, $LF = Lupa Fault$, $LVF = Livingstone Fault$, $MB = Mbozi Block$, $MBF = Mbiri Fault$, $MF = Mbaka Fault$, $MT = Musangano Trough$, $RVP = Rungwe Volcanic Province$, $ST = Songwe Trough$, $UF = Ufipa Fault$, $USF = Usisya Fault$.
1149	
1150	
1151	
1152	
1153	
1154	
1155	
1156	
1157	
1158	
1159	
1160	
1161	
1162	
1163	
1164	
1165	
1166	
1167	

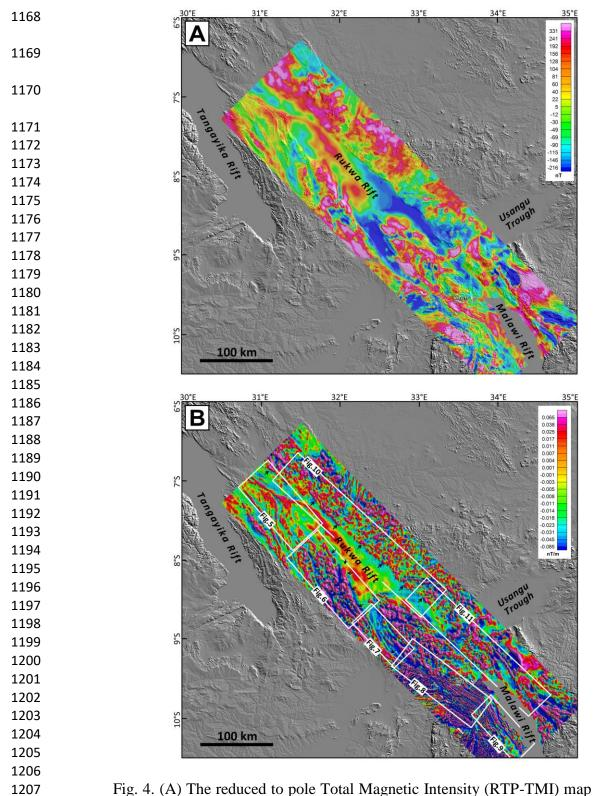


Fig. 4. (A) The reduced to pole Total Magnetic Intensity (RTP-TMI) map of the Rukwa-North Malawi Rift area, draped over the topographic digital elevation model of SW Tanzania. (B) The 1st vertical derivative map of the RTP-TMI map of the Rukwa-North Malawi Rift area draped over the topographic digital elevation model.

1209

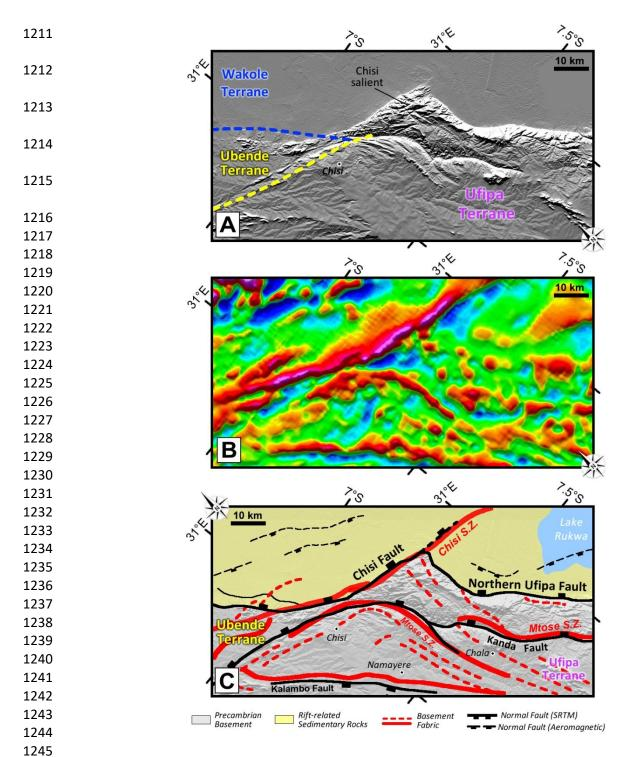


Fig. 5. Northernmost part of the Ufipa Fault, the SW boundary fault of the Rukwa Rift. Topographic digital elevation model in the top panel (A), the vertical derivative of the magnetic data in the middle panel (B), and a structural interpretation in the bottom panel (C).

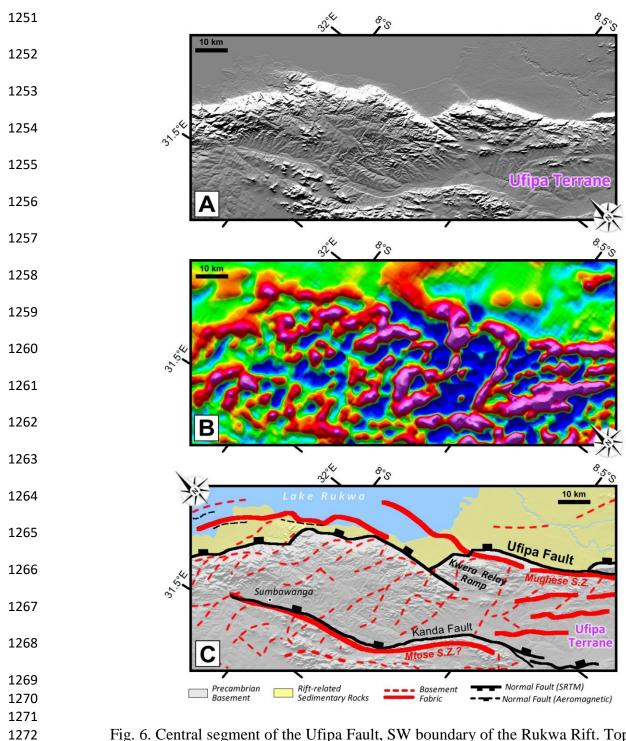


Fig. 6. Central segment of the Ufipa Fault, SW boundary of the Rukwa Rift. Topographic digital elevation model in the top panel (A), the vertical derivative of the magnetic data in the middle panel (B), and a structural interpretation in the bottom panel (C).

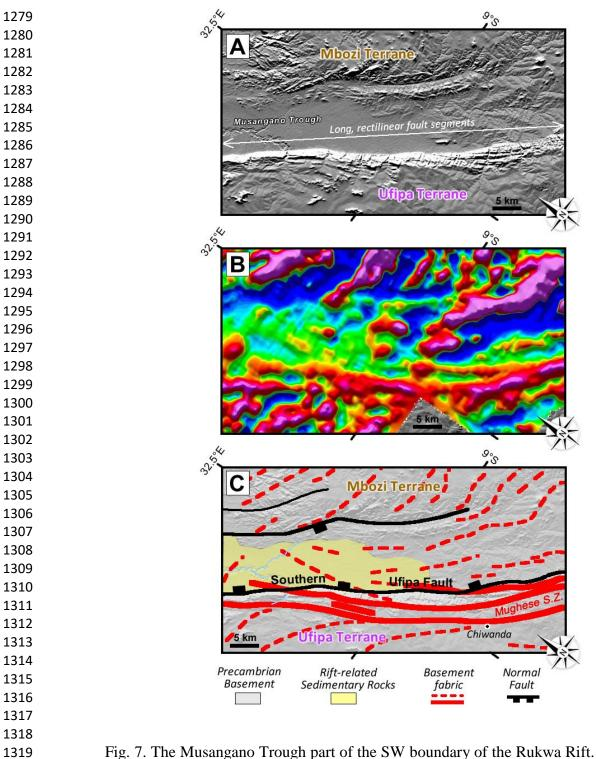


Fig. 7. The Musangano Trough part of the SW boundary of the Rukwa Rift. Topographic digital elevation model in the top panel (A), the vertical derivative of the magnetic data in the middle panel (B), and a structural interpretation in the bottom panel (C).

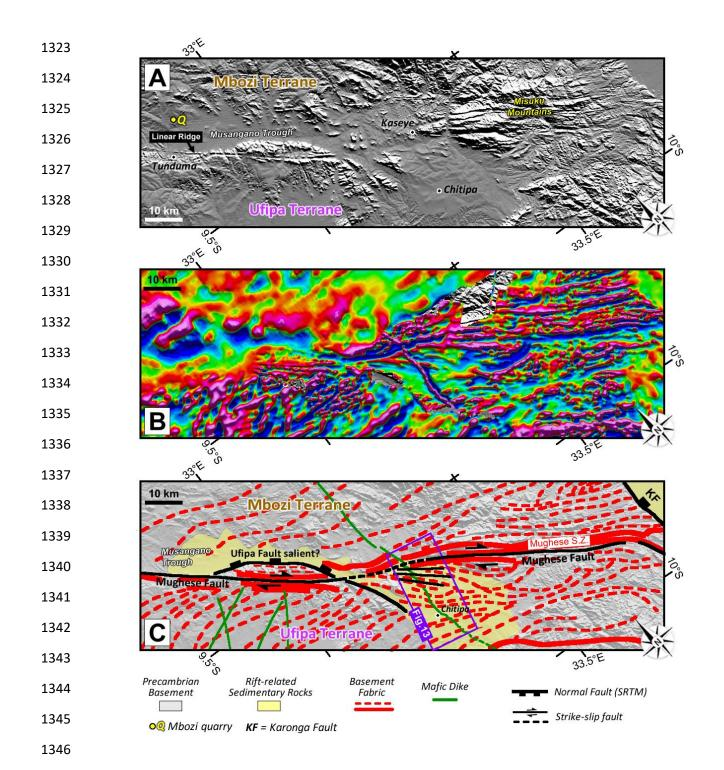


Fig. 8. The SW margin of the Mbozi Block. Topographic digital elevation model in the top panel (A), the vertical derivative of the magnetic data in the middle panel (B), and a structural interpretation in the bottom panel (C).

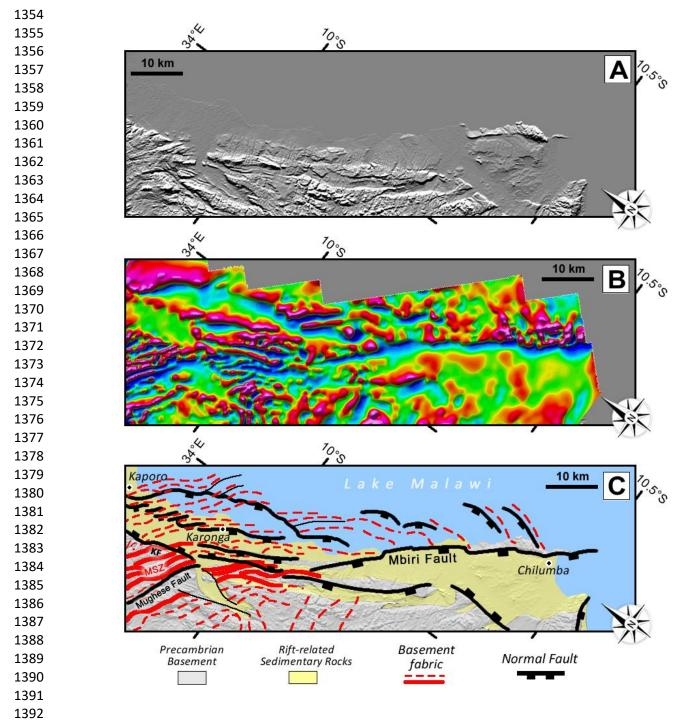


Fig. 9. The SW margin of the North Malawi Rift Basin (Karonga area). Topographic digital elevation model in the top panel (A), the vertical derivative of the magnetic data in the middle panel (B), and a structural interpretation in the bottom panel (C). MSZ = Mughese Shear Zone, KF = Karonga Fault. Fault and basement fabric interpretations from Kolawole et al. (2018).

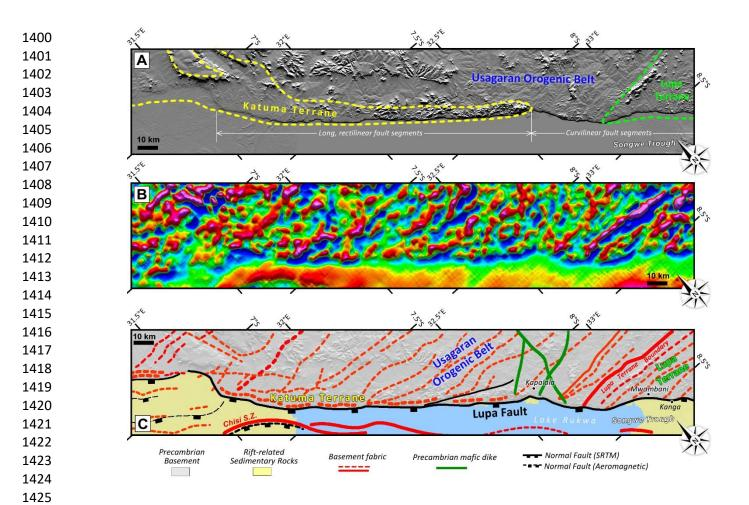


Fig. 10. The northern section of the Lupa Fault, the NE boundary fault of the Rukwa Rift. Topographic digital elevation model in the top panel (A), the vertical derivative of the magnetic data in the middle panel (B), and a structural interpretation in the bottom panel (C).

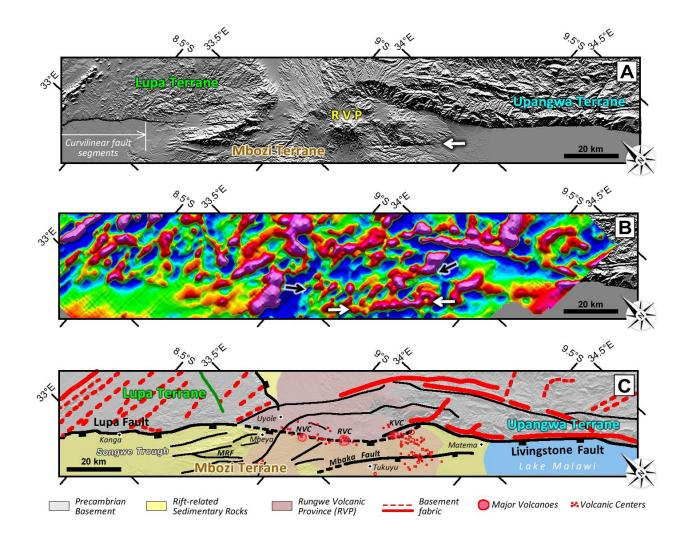


 Fig. 11. The southern section of the Lupa Fault, the NE margin of the Mbozi Block (Rungwe Volcanic Province) and a section of the Livingstone Fault (NE border fault if the North Malawi Rift. Topographic digital elevation model in the top panel (A), the vertical derivative of the magnetic data in the middle panel (B), and a structural interpretation in the bottom panel (C). KVC = Kyejo Volcanic Center; NVC = Ngozi Volcanic Center; RVC = Rungwe Volcanic Center. Volcanic centers from Fontijn et al. (2010, 2012).

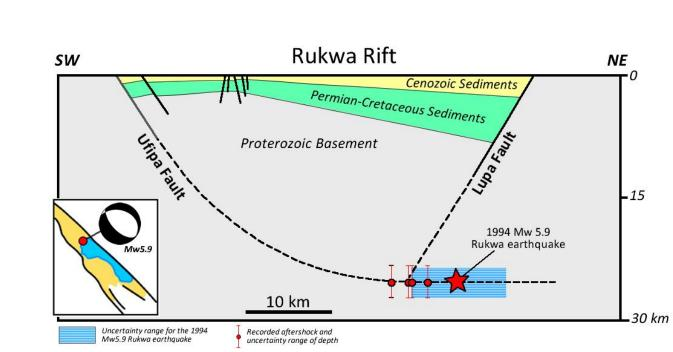


Fig. 12. Generalized geometrical relations of stratigraphic units and normal faults of the Rukwa rift, showing thickening of Cenozoic sediments towards both the Lupa and Ufipa border faults (modified after Zhao et al., 1997).

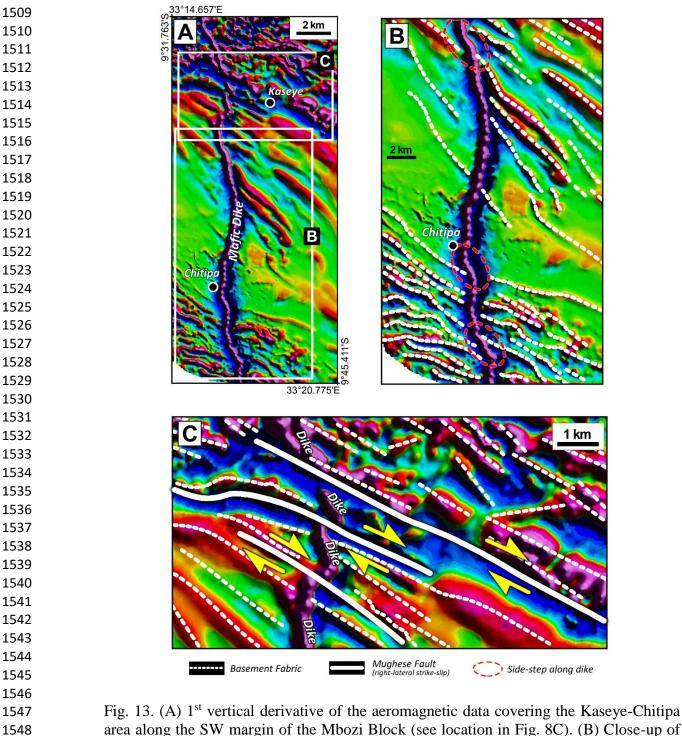


Fig. 13. (A) 1st vertical derivative of the aeromagnetic data covering the Kaseye-Chitipa area along the SW margin of the Mbozi Block (see location in Fig. 8C). (B) Close-up of the central and southern segments of a buried mafic dike (the "Chitipa Dike") showing side-stepping segments that coincide with pre-existing basement fabric. (C) Close-up of the northern segment of the dike showing right-lateral offsets by the continuation of the Ufipa Fault. This strike-slip fault segment is here-in referred to as the Mughese Fault.

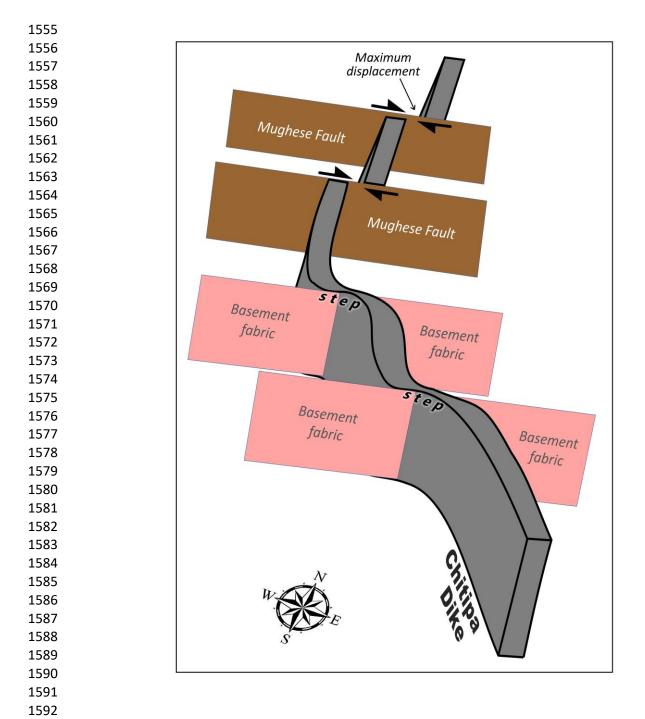


Fig. 14. 3-dimensional (3-D) conceptual model of the geometry of the interpreted dike (the "Chitipa Dike") and its interactions with the pre-existing basement fabric and the post-emplacement Mughese strike-slip fault offset.

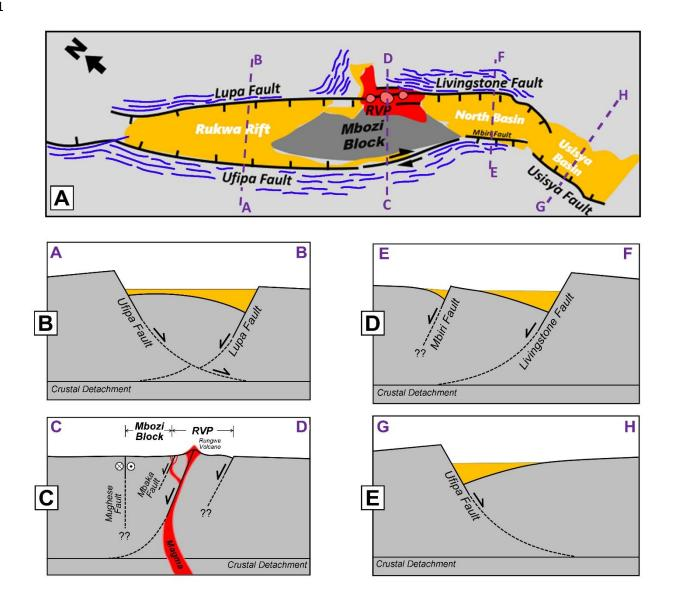


Fig. 15. (A) Generalized cartoon (map view) of the Rukwa-North Malawi Rift Segment (RNMRS) illustrating the continuous structural connectivity along the northeast and southwest boundaries, guided by the basement fabric. Black solid line = fault, blue solid line = basement fabric. RVP = Rungwe Volcanic Province. (B-E) Cross-section cartoons across the segments of the RNMRS, illustrating the possible subsurface geometries and interactions of the domain-bounding structures. LLF = Livingstone-Lupa Fault.

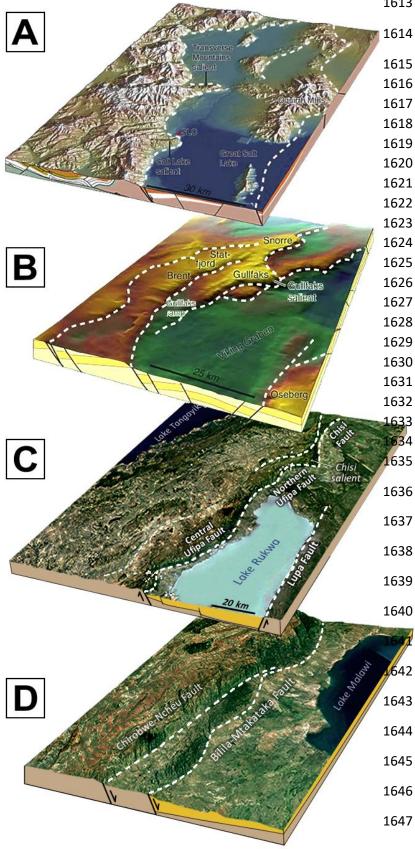


Fig. 16. (A-B) The Wasatch Fault in the Salt Lake area, Utah, and the first-order faults in the northern North Sea (base Cretaceous unconformity) showing fault concave-curvilinear geometries (modified after Fossen and Rotevatn, 2016). (C) Strikingly similar Concave-curvilinear fault geometry occurs in the northern Ufipa Fault and Chisi Fault in the Rukwa Rift. However, the Central Ufipa Fault shows convexcurvilinear fault geometry. (D) The Bilila-Mtakataka Fault also shows excellent convex curvilinear fault geometries.

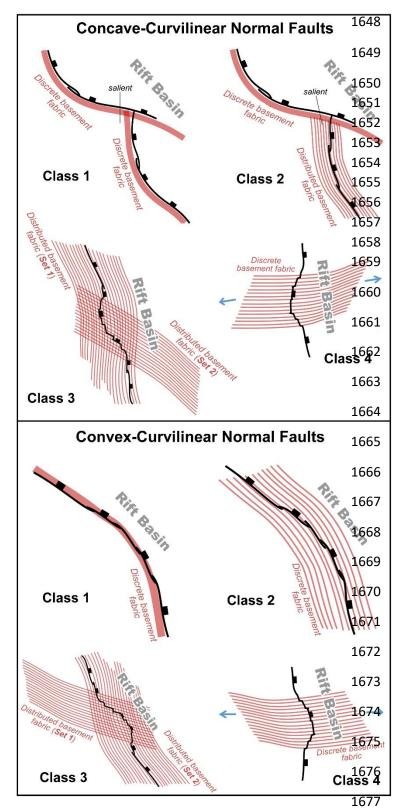


Fig. 17. Models illustrating the control of varying configurations of pre-existing basement fabrics on the development of concaveand convex-curvilinear normal fault plan-view geometries. These models are based on the observations from the Rukwa -North Malawi Rift Segment (this study).

1678

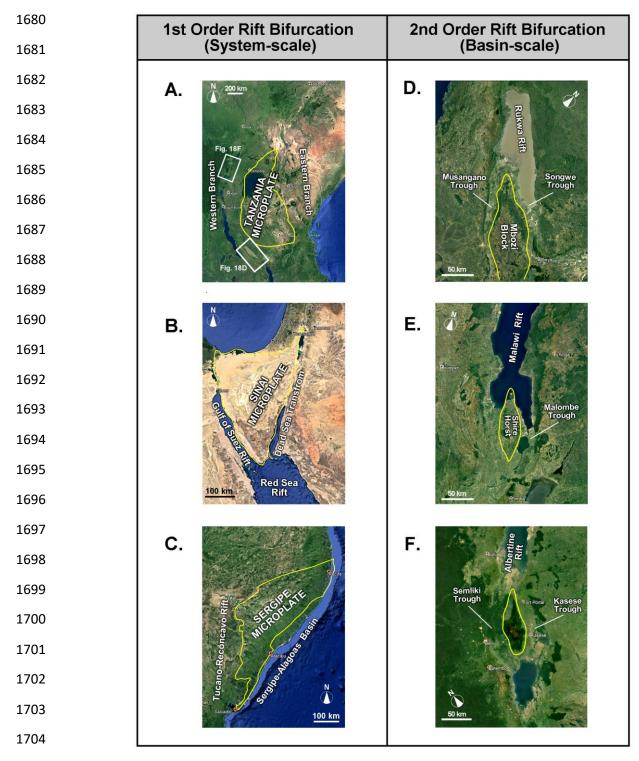


Fig. 18. Examples of system-scale rift bifurcation in the (A) East African Rift System, (B) Red
Sea Rift and (C) South Atlantic Rift; and examples of basin-scale rift bifurcation in the (D)
Rukwa Rift (see Fig. 18A for location), (E) southern Malawi Rift and (F) Albertine Rift (see Fig.
18A for location). These examples show that the 2nd order bifurcations are integral components
of inter-rift transfer zones where the coupling of rift segments take place.