Quantifying Streamflow Depletion from Groundwater Pumping: A Practical Review of Past and Emerging Approaches for Water Management
Authors: Samuel C. Zipper, William H. Farmer, Andrea Brookfield, Hoori Ajami, Howard W.
Reeves, Chloe Wardropper, John C. Hammond, Tom Gleeson, Jillian M. Deines
Affiliations: Kansas Geological Survey (Zipper), University of Kansas, Lawrence, KS, USA;
U.S. Geological Survey (Farmer), Denver, CO, USA; Department of Earth and Environmental
Sciences (Brookfield), University of Waterloo, Waterloo, ON, Canada; Department of
Environmental Sciences (Ajami), University of California, Riverside, CA, USA; U.S. Geological
Survey Upper Midwest Water Science Center (Reeves), Lansing, MI, USA; Department of
Natural Resources and Society (Wardropper), University of Idaho, Moscow, ID, USA; U.S. Geological Survey MD-DE-DC Water Science Center (Hammond), Baltimore, MD, USA;
Department of Civil Engineering (Gleeson), University of Victoria, Victoria, BC, Canada;
Department of Earth Systems Science and Center on Food Security and the Environment
(Deines), Stanford University, Stanford, CA, USA
(Beines), Sumford Om versity, Sumford, Cri, CSri
ORCiD IDs: Zipper (0000-0002-8735-5757), Brookfield (0000-0003-3739-0025), Ajami (0000-
0001-6883-7630), Reeves (0000-0001-8057-2081), Hammond (0000-0002-4935-0736), Gleeson
(0000-0001-9493-7707), Deines (0000-0002-4279-8765), Farmer (0000-0002-2865-2196),
Wardropper (0000-0002-0652-2315)
Keywords: streamflow depletion, stream-aquifer interactions, watershed management, decision
support systems
Research Impact Statement: We categorize common water management questions related to
streamflow depletion and develop a set of criteria to guide managers in selecting an appropriate
streamflow depletion estimation tool.
•
This is a non-peer-reviewed manuscript submitted to EarthArXiv concurrent with the peer review
process. Please see the final, published version of the manuscript in JAWRA: https://doi.org/10.1111/1752-1688.12998 (open-access)
<u>mups.//doi.org/10.1111/1/32-1000.12990</u> (open-access)
Because the manuscript has not yet been approved for publication by the U.S. Geological Survey
(USGS), it does not represent any official USGS finding or policy.

30 **ABSTRACT:** Groundwater pumping can cause reductions in streamflow ('streamflow 31 depletion') that must be quantified for conjunctive management of groundwater and surface water resources. However, streamflow depletion cannot be measured directly and is challenging 32 to estimate because pumping impacts are masked by streamflow variability due to other factors. 33 34 Here, we conduct a management-focused review of analytical, numerical, and statistical models for estimating streamflow depletion and highlight promising emerging approaches. Analytical 35 models are easy to implement, but include many assumptions about the stream and aquifer. 36 Numerical models are widely used for streamflow depletion assessment and can represent many 37 processes affecting streamflow, but have high data, expertise, and computational needs. 38 39 Statistical approaches are a historically underutilized tool due to difficulty in attributing causality, but emerging causal inference techniques merit future research and development. We 40 propose that streamflow depletion-related management questions can be divided into three broad 41 42 categories (attribution, impacts, and mitigation) that influence which methodology is most 43 appropriate. We then develop decision criteria for method selection based on suitability for local 44 conditions and the management goal, actionability with current or obtainable data and resources, transparency with respect to process and uncertainties, and reproducibility. 45 46

Conjunctive water management, which acknowledges the interconnected nature of groundwater and surface water and manages them as a single resource, is critical to sustain both human society and aquatic and terrestrial ecosystems. Groundwater inflow to streams provides a stable supply of water, which sustains human water needs for domestic use, industry, and agriculture (Gleeson, Cuthbert, *et al.*, 2020; Taylor *et al.*, 2013) and supports ecological communities (Larsen and Woelfle-Erskine, 2018). Streamflow depletion, defined as "a reduction in total streamflow caused by groundwater pumping" (Barlow *et al.*, 2018), can occur in both gaining or losing streams (Figure 1). Streamflow depletion occurs when pumping captures groundwater that otherwise would flow from the aquifer to the stream (increased gains in a gaining stream), reverses the direction of flow at the stream-aquifer interface (transition from gaining to losing stream), or increases the rate of infiltration losses through the streambed (increased losses in a losing stream). For further background and details on streamflow depletion please see Barlow and Leake, (2012).

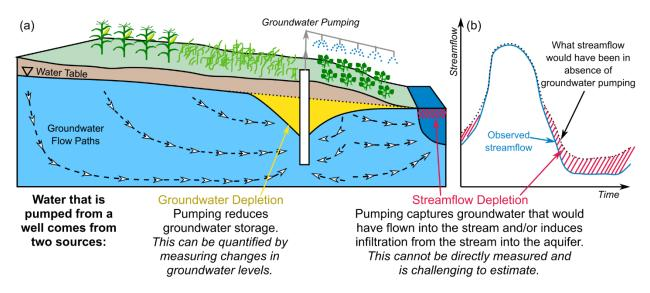


Figure 1. Response of an interconnected stream-aquifer system to pumping. (a) Example stream-aquifer cross-section for a gaining stream. Streamflow depletion occurs when groundwater that would have discharged into the stream is captured by the pumping well. Streamflow depletion can also occurring in losing streams. (b) Streamflow depletion is the reduction in streamflow caused by pumping relative to what it would have been in the absence of pumping. Streamflow depletion cannot be directly measured and is challenging to estimate.

Streamflow depletion is particularly problematic when it causes streamflow to drop below environmental flows, defined as "the quantity, timing, and quality of freshwater flows and levels necessary to sustain aquatic ecosystems which, in turn, support human cultures, economies, sustainable livelihoods, and well-being" (Arthington *et al.*, 2018). Streamflow depletion has already impaired environmental flows around the world (Konikow and Leake, 2014; de Graaf *et al.*, 2019), with diverse local impacts including a transition from perennial to intermittent streams (Zimmer *et al.*, 2020; Zipper, Hammond, *et al.*, 2021), impairment of

surface water right holders (Idaho Water Resource Board, 2019) and collapse of aquatic ecosystems (Perkin *et al.*, 2017). Impairment of environmental flows due to streamflow depletion is anticipated to become more widespread in the future and will be exacerbated by climate change (de Graaf *et al.*, 2019).

Unfortunately, streamflow depletion is challenging to measure directly and, as a result, the extent to which groundwater pumping affects streamflow is unknown or uncertain, even in settings where the hydrology has been previously studied. Quantifying streamflow depletion is hard because significant time lags between pumping and changes in streamflow may exist, and these lags vary as a function of well-stream geometry and aquifer characteristics (Bredehoeft, 2011). Furthermore, the signal of streamflow depletion will be convoluted with all other factors impacting both short-term and long-term streamflow variability (Barlow and Leake, 2012), many of which are difficult to characterize such as surface water diversions, weather variability, reservoir operations, land use change, and climate change. While streamflow depletion can be measured at the scale of an individual stream reach using intensive field measurements (Hunt *et al.*, 2001; Kollet and Zlotnik, 2003; Lee *et al.*, 2017), it is not possible to measure streamflow depletion at the regional scale, nor resolve depletion in individual segments, using observational data alone.

Since regional-scale streamflow depletion cannot be measured, managers must base decisions on streamflow depletion estimates. Three primary approaches for estimating regionalscale streamflow depletion are analytical, numerical, and statistical models. Each approach has strengths and weaknesses for decision support purposes, making the selection of an appropriate method challenging. Analytical models were the first approaches developed for estimating streamflow depletion (Glover and Balmer, 1954; Theis, 1941) and have relatively low data and computational requirements, but contain many simplifying assumptions that reduce their flexibility (Huang et al., 2018; Hunt, 2014). In contrast, numerical models allow for a more realistic representation of groundwater and surface water interactions and are often considered the 'gold standard' for streamflow depletion assessment in that they are expected to be the most accurate, but are complex and require significant time, data, and expertise for their development, and are available only in limited locations (Barlow and Leake, 2012; Fienen, Bradbury, et al., 2018; Fienen et al., 2016; Mehl and Hill, 2010). Finally, statistical models attempt to relate changes in streamflow to potential drivers such as groundwater pumping and climate variability, but are limited in their ability to identify causal relationships (Barlow and Leake, 2012; Karpatne et al., 2019) and to our knowledge have only rarely been used to quantify streamflow depletion. However, use of statistical models in other fields such as climate change attribution suggest that their use may evolve going forward, particularly given recent advances in physics-informed statistical methods (Read et al., 2019).

Quantifying streamflow depletion is important for numerous water management decisions, and water managers must choose among the variety of available approaches by considering their strengths and weaknesses relative to available resources. To serve this process,

our objective is to review and synthesize the advantages, disadvantages, and uncertainties in streamflow depletion estimation methods to provide water managers with a better foundation to select the most appropriate method(s) based on the management question, hydrogeological setting, data, and resources available. We provide examples to illustrate the relative utility and practicality of these approaches, and while we focus primarily on North American examples, the applicability of this work is global, much like the problem of streamflow depletion (Gleeson and Richter, 2018; de Graaf *et al.*, 2019; Rohde *et al.*, 2017).

In this review, we use the title "water manager" to encompass multiple types of publicly and privately employed decision makers, including staff of organizations like state or provincial water planning or regulation offices, irrigation districts, fish and wildlife organizations, watershed associations, and/or other stakeholders working with these agencies such as environmental consultants or non-governmental organizations. We collected literature and policy for review through several approaches including (1) searching databases (i.e., Web of Science, Google Scholar) with relevant terms such as 'streamflow depletion'; (2) studies with which our group of authors were familiar; and (3) forward and backward citation tracing from studies identified in steps (1) or (2). We also had semi-structured conversations with five stakeholders in the water management area, with specific roles spanning water planning and regulation, environmental consulting and decision support, and environmental non-governmental organizations; more details about these conversations are in Appendix 1. The focus on water management applications and inclusion of recent and emerging methods of streamflow depletion estimation distinguishes this work from the foundational contributions of Barlow and Leake (2012).

STREAMFLOW DEPLETION IN A WATER MANAGEMENT CONTEXT

Management and policy of interconnected groundwater and surface water

Water management primarily interfaces with streamflow depletion through questions related to changes in surface water flows to ensure water availability for downstream users and/or maintain environmental flows for aquatic ecosystems. Historically, groundwater resources and surface water resources have often been treated separately (Bredehoft and Young 1983; Gleeson *et al.*, 2012), but in recent decades conjunctive water management frameworks that acknowledge the interconnected nature of surface water and groundwater are being applied in many jurisdictions.

Conjunctive water management frameworks from around the world include significant variation in how (or if) streamflow depletion is addressed. In the USA, California's Sustainable Groundwater Management Act mandates that groundwater pumping have no unreasonable impact on interconnected surface water (Rohde *et al.*, 2018). In Canada, British Columbia's Water Sustainability Act requires that wells do not cause reductions in streamflow beyond environmental limits (Water Sustainability Act, 2014). In the European Union, the European Water Framework Directive requires that pumping not impair environmental flows in surface

water such as streams, though specifics on streamflow depletion estimation are not provided (Gleeson and Richter, 2018; Kallis and Butler, 2001). Australia's National Water Initiative (2004) acknowledged the interconnectivity of groundwater and surface water resources and requires conjunctive management, including explicit consideration of the impacts of impaired flows on groundwater-dependent ecosystems such as communities in groundwater-fed streams (Rohde *et al.*, 2017; Ross, 2018).

Despite these examples, effective conjunctive management of surface water and groundwater is lagging behind scientific understanding in many settings. A review of 54 groundwater management plans in the United States found that only six (11%) had quantitative targets related to streamflow depletion (Gage and Milman, 2020), and there are many regions around the world where streamflow depletion is not addressed by water management. For example, in India groundwater and surface water are typically managed separately (Srinivasan and Kulkarni, 2014; Harsha, 2016), and therefore "groundwater use is not considered to be linked to streamflow and is decoupled from the surface water allocation" by water management groups (Biggs *et al.*, 2007). Even where new regulations and policies are made to address the interconnected nature of groundwater and surface water, there can be legacy effects of a different or unregulated past that adversely impact water resources (Owen *et al.*, 2019).

The wide range of approaches to identifying, quantifying, and managing streamflow depletion around the world, as well as variable regulatory frameworks, demonstrates the need for decision resources water managers can use to select and implement appropriate streamflow depletion estimation approaches.

Streamflow depletion management decisions

We identified a number of common water management questions related to streamflow depletion (Table 1; Figure 2). Broadly, these questions can be categorized into three thematic groups:

- (1) Attribution: Does pumping contribute to decreases in streamflow and, if so, how do pumping impacts compare to other drivers of change?
- *(2) Impacts:* What are the implications of streamflow depletion for water users, ecosystems, and society?
 - (3) Mitigation: How can negative impacts of streamflow depletion be minimized?

Different types of information are needed to answer these questions. For answering attribution questions, it is necessary to quantify the relative importance of different potential drivers (e.g. climate, pumping, land use) on historical streamflow variation. For impact questions, useful information includes the magnitude of change in streamflow (relative to management targets and/or environmental flows) that would occur as a result of pumping from a well or group of wells. Answering mitigation questions requires understanding the impacts of

pumping at different times of year and the magnitude and timescale of a stream's recovery following the cessation of pumping. For all of these questions, estimates are often required at different times of year and for different locations within the stream network. Furthermore, taking management action in response to these questions includes balancing the costs, benefits, and risks of a given management strategy, and therefore depletion estimates that underlie these decisions must include some information about the magnitude and sources of uncertainty (Doherty and Simmons, 2013; White, Foster, *et al.*, 2021).

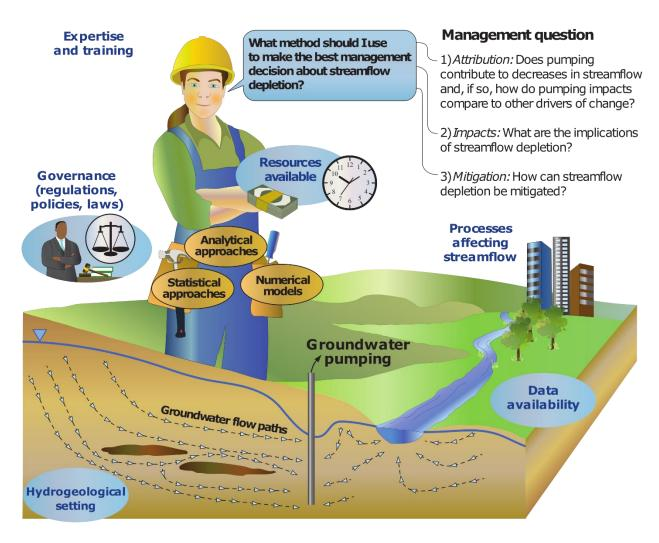


Figure 2. Factors (blue text) that may affect the decision of a streamflow depletion estimation tool, which are shown as options on the tool belt.

Table 1. Management questions relevant to streamflow depletion, including case studies where the example question has been addressed.

Thematic Group	Example Question	Case Studies
Attribution: Does pumping contribute to decreases in streamflow	Are irrigators responsible for the observed reductions in streamflow, or is it some other factor?	Wisconsin Central Sands (Kniffin et al., 2020; Kraft et al., 2012)
and, if so, how do pumping impacts compare to other drivers of change?	Where and when does streamflow respond to different drivers of change (climate, land use, pumping)?	Loess Plateau, China (Zhao et al., 2018; Gao et al., 2016)
Impacts: What are the implications of streamflow depletion (for	What are the impacts of installing a new well on environmental flows?	Michigan Water Withdrawal Assessment Tool (Reeves <i>et al.</i> , 2009)
water users, ecosystems, and society)?	Are there groundwater or surface water quality repercussions associated with streamflow depletion?	Missouri River (Kelly and Rydlund, Jr., 2006)
	Would a new well impact senior water rights, critical habitat, and/or environmental flows?	British Columbia Water Sustainability Act (Water Sustainability Act, 2014)
	How long does it take to detect streamflow depletion and are we seeing the full impacts of pumping now?	Australia (Evans et al., 2006)
Mitigation: How can negative impacts of streamflow depletion be	Would a proposed pumping reduction and streamflow augmentation plan meet in-stream flow requirements?	Quivira National Wildlife Refuge (KDA-DWR, 2019)
minimized?	What management actions are needed to avoid unreasonable impacts of pumping on interconnected surface waters?	California Groundwater Sustainability Agencies (Owen et al., 2019; Rohde et al., 2018)
	Can streamflow depletion impacts be addressed by modifying the timing and/or location of groundwater withdrawals?	Gallatin River, Montana (Kendy and Bredehoeft, 2006)
	Can managed aquifer recharge mitigate against streamflow depletion impacts? In which regions could managed aquifer recharge provide the most benefit?	Nam River, South Korea (Lee et al., 2019); Eastern Snake Plain Aquifer, Idaho (Idaho Water Resource Board, 2019)

202

203

Characteristics of a successful streamflow depletion estimation approach

Many factors contribute to water management decisions (Figure 2). Based on literature review and our experience, we suggest four general characteristics that are essential to providing decision support for streamflow depletion management. The first two characteristics can help guide the selection of an appropriate method:

- (1) Well-suited to local conditions. In order to isolate the signal of pumping, the streamflow depletion estimation method should be able to account for other potential influences on streamflow, and associated uncertainty, within the domain of interest (e.g., Knowling et al., 2020). Depending on the region, these may include weather and climate variability, land use change, surface water withdrawals, reservoir operations, or other ways that humans modify the water cycle (Abbott et al., 2019; Gleeson, Wang-Erlandsson, et al., 2020). Local expert knowledge, in the form of a place-based understanding of processes that are currently and have historically affected local hydrology, is essential to identify the potential influences on streamflow that need to be considered by a streamflow depletion estimation approach, and because depletion management policies are increasingly implemented at local scales (Opdam et al., 2013).
- (2) Actionable. For management purposes, the method must be able to provide an estimate within an acceptable margin of error with input data that either already exist and/or can be obtained, and provide sufficient information about prediction uncertainty so that a water manager can weigh costs, benefits, and risks of their decision options (Doherty and Simmons, 2013; Fienen *et al.*, 2021). Implicit within actionability are numerous practical considerations, including whether there is sufficient in-house expertise to implement the method or whether analysis must be contracted, and the related issue of whether the cost of obtaining streamflow depletion estimates is affordable.

The third and fourth characteristics are good scientific practices to enhance stakeholder trust and engagement regardless of the specific streamflow depletion estimation method used.

(3) Transparent. The logic behind the choice of the method should be communicated to relevant stakeholders who will be affected by the streamflow depletion estimates including the strengths, weaknesses, assumptions, and uncertainties of the chosen approach and any alternatives (Eker et al., 2018). Ideally, the study design would incorporate stakeholders because co-development of methods and scenarios enhances stakeholder understanding of, and trust in, the resulting streamflow depletion estimates (Kniffin et al., 2020), increases the perceived legitimacy of research (Dickert and Sugarman, 2005), and can improve the quality of decisions (Reed, 2008). Further, uncertainty and sensitivity analyses are necessary to evaluate the overall uncertainty in estimates and relative importance of different input parameters, respectively (Pianosi et al., 2016; Saltelli et al., 2019).

(4) Reproducible. Ensuring that the analysis and results can be reproduced is essential to enhancing trust in streamflow depletion estimates and addressing potential legal challenges to official decisions (Munafò et al., 2017). Necessary steps to ensure reproducibility would likely include archiving raw and processed data files, model input files, calibration datasets, and code necessary to run any analyses or models and version used (Lowndes et al., 2017; Wilkinson et al., 2016). While there have been substantial recent improvements in open-source tools to enable reproducible hydrological modeling workflows (Bakker et al., 2016; Fienen et al., 2021; White, Hemmings, et al., 2021), in practice true reproducibility remains rare in hydrological science (Stagge et al., 2019), indicating that significant improvements are needed with regards to reproducibility. However, in some settings, in particular at smaller spatial scales where there are fewer pumping wells, care should be taken to ensure that individual privacy is not compromised during data sharing by anonymizing or aggregating data to coarser scales (Zipper, Carah, et al., 2019; Zipper, Stack Whitney, et al., 2019).

METHODS USED FOR QUANTIFYING STREAMFLOW DEPLETION

In this section, we describe strengths and weaknesses of analytical, numerical, and statistical approaches to estimate streamflow depletion (Table 2), and provide examples of where each method has been used for making water management decisions related to streamflow depletion.

Table 2. Strengths, weaknesses, and considerations with respect to decision criteria.

Method	Strengths	Weaknesses	Considerations with respect to criteria
Analytical models	 Low data, expertise, and computational requirements Can quickly explore different pumping scenarios Useful as a screening tool to prioritize further investigation with other approaches Long history in water management applications 	 Many simplifying assumptions (constant stream water level, homogeneous subsurface, etc.) Limited capability for scenario analysis due to inability to represent many processes (evapotranspiration, unsaturated flow) Derivations are not available for many streamaquifer systems Limited spatial extent (point based predictions) 	 Well-suited: Simplifying assumptions often preclude models that include important site-specific processes. Actionable: Low data and expertise requirements to implement; many spreadsheet tools exist. Transparent: Simplified model form is often easy to explain. Can provide sensitivity analysis, but limited framework for uncertainty analysis. Reproducible: Simplified model forms are often easier to share and reproduce.
Numerical models	Realistic representation of many processes in up to 3 spatial dimensions plus	High data, expertise, time requiredCan be large	Well-suited: Most potentially important processes can be included, and uncertainty

computational costs associated with different time processes and inputs can be Ability to assign/test Challenging to test due to causation and explore common data limitations quantified. different scenarios Actionable: Specialized, model-Predictions outside Provide solutions for both training conditions may specific training is required for development and use. Some storage and flux not be reliable (but maybe models have legal standing, better than other Widely used and making results actionable. perceived as accurate for approaches?) Transparent: Sensitivity and streamflow depletion Mass balance numerical calculations errors can overwhelm uncertainty analyses are possible but computationally Estimating uncertainties pumping signal expensive in parameters and Can appear realistic even Reproducible: Many openpredictions is possible when errors are large source tools facilitate Predictions outside training conditions are reproducibility, though some numerical models are limited by the physics proprietary. represented by the model, which can make the predictions more reliable **Statistical** Flexible framework Challenging to develop Well-suited: Accuracy and models causal attribution adaptable to a wide range ability to represent local of information sources processes are highly dependent May not provide level of on observed data to represent and target metrics detail/resolution in terms similar conditions. Do not require hard-toof space and time needed collect data about to test some hypotheses or Actionable: Flexible approach evaluate management subsurface can leverage diverse data questions. sources depending on local Generally lower availability. computational needs and Often narrow focus; less domain-specific designed around specific **Transparent:** Many model forms expertise is required objectives with challenges are easily understood, though compared to numerical moving outside of that some are considered "black models objective box". Model parameters often Work well for the analysis Predictions outside do not have physical meaning and simulation of long related to field conditions. training conditions may Reproducible: Stochastic records not be reliable models and models relying on Often need large datasets for training underlying randomness can be difficult to reproduce.

Analytical models

260

261

262

263

264

265

Overview. Analytical models were the first tool developed for streamflow depletion estimation, and have been used for almost 80 years in many regulatory and other resource management circumstances (Glover and Balmer, 1954; Hantush, 1965; Jenkins, 1968; Theis, 1941). Analytical models adopt a number of assumptions to simplify stream-aquifer interactions and

estimate streamflow depletion based on governing equations for groundwater flow and the conservation of mass (Barlow and Leake, 2012). They typically provide streamflow depletion estimates caused by a single well in a single stream, though estimates of depletion are often combined additively to account for impacts of multiple wells.

Strengths. The primary strengths of analytical models are their relatively low data requirements and their ease of use (Table 2). For example, the only inputs required by the widely used model of Glover and Balmer (1954) are aquifer transmissivity, storativity, and the distance from the well to the stream. The more complex Hunt (1999) model requires only a single additional term, the streambed conductance, to account for a potential low-permeability streambed layer, though distributed regional-scale estimates of streambed conductance are challenging to measure and rarely available (Christensen, 2000; Abimbola *et al.*, 2020; Korus *et al.*, 2018, 2020). Spreadsheet tools are available online to calculate streamflow depletion with a variety of analytical models (e.g., Environment Canterbury, 2020). Since calculations can be conducted rapidly, they are well-suited for integration into web-based decision support tools and can provide screening estimates to prioritize more detailed study (Huggins *et al.*, 2018). Furthermore, these low computational costs enable rapid and straightforward sensitivity and uncertainty analysis of depletion results, though these assessments are inherently limited by the assumptions required to develop analytical models (see 'Weaknesses' subsection).

Weaknesses. The primary weakness of analytical models is in the required number of simplifying assumptions to derive analytical solutions. Common assumptions include a homogeneous and isotropic subsurface, linear streams, and constant water levels in the stream and aquifer through time. These assumptions limit the ability of analytical models to represent important processes, such as changes phreatophytic evapotranspiration caused by pumping, and the possible scope of uncertainty analysis, since the impact of many uncertain processes and parameters cannot be evaluated due to the limited input requirements and simple model structure of analytical models (Table 2). Analytical models have been derived for many different, though still idealized, hydrogeological settings, including wedge-shaped aquifers at the confluence of two streams (Yeh *et al.*, 2008), streams that intersect impermeable boundaries (Singh, 2009), partially-penetrating streams (Hunt, 2003; Hunt *et al.*, 2001), leaky aquifers (Butler *et al.*, 2007; Zlotnik and Tartakovsky, 2008), variable streambed conductivity (Neupauer *et al.*, 2021), and impacts of land use change (Traylor and Zlotnik, 2016; Zlotnik, 2015). Huang *et al.*, (2018) review the large number of existing analytical models and present a guide for analytical model selection based on aquifer and stream characteristics.

Emerging Approaches. Recently, analytical depletion functions were proposed as an empirical tool to overcome the assumptions of a linear stream by accounting for multiple affected stream reaches and stream sinuosity (Zipper, Dallemagne, *et al.*, 2018; Zipper, Gleeson, *et al.*, 2019, 2021; Li *et al.*, 2020, 2021). Analytical depletion functions combine (1) an analytical model with stream proximity criteria, which is used to identify stream segments that are potentially affected by a well, and (2) a depletion apportionment equation, which then distributes the estimated

streamflow depletion among the stream segments (Zipper, Gleeson, *et al.*, 2019). In inter-model comparisons, the analytical depletion functions had a better agreement with process-based numerical models than standalone analytical models (Zipper, Gleeson, *et al.*, 2019, 2021), potentially indicating improved accuracy of spatially-distributed estimates of streamflow depletion. Despite these improvements, analytical depletion functions are subject to most of the same assumptions as analytical models, and therefore require additional testing before widespread use.

312

313

314

315

316

317

318

319

320

321

322

323

324

325

326

327

328

329

330

331

332

333

334

335

336

337

338

339

340

Example Use in Management. Due to their relatively long history and ease of implementation, analytical models have been used for water management in a number of settings. In Colorado and other jurisdictions in the western United States, the streamflow depletion factor has been used to characterize streamflow depletion and establish regulatory guidelines for streamflow depletion by wells for streams that have senior rights holders (Miller et al., 2007). The streamflow depletion factor (SDF) was defined by Jenkins (1968) from an analytical solution (Glover and Balmer, 1954) as the time required for the streamflow depletion to equal 28 percent of the volume pumped from the well. The SDF is estimated using the distance from the well to the stream and the effective storativity and transmissivity of the aquifer. In some applications the analytical solution itself is reduced to consideration of the SDF to account for the potential time lag between the initiation of pumping and impact on a stream, or, conversely, for the required time lag for the streamflow to recover once pumping is stopped. Use of the SDF is convenient because this factor can be mapped (for example, Jenkins and Taylor, 1972) to support communication and management, and therefore provide a rapid tool for water managers to evaluate the relative magnitude and timing to impact of wells placed in different locations. Furthermore, in settings where response functions such as the SDF have been well-characterized and reliable groundwater withdrawal data are available, water use accounting can provide reasonable estimates of the attribution and impacts of streamflow depletion, as well as evaluate mitigation strategies.

Another example is the State of Michigan's Water Withdrawal Assessment Tool (https://www.egle.state.mi.us/wwat/), which integrates an analytical model with a depletion apportionment equation to estimate potential impacts of groundwater pumping on surface water resources (Reeves *et al.*, 2009). This tool is used to screen high-capacity well registration for the state using risk-based streamflow depletion criteria (Ruswick et al., 2010; Steinman et al., 2011). In the eleven years since use of the tool became part of the registration process, nearly 3,400 registrations were completed by passing the screening criteria. An additional 1,500 registrations did not initially pass the screening and were referred to the state for site specific review where all but 60 were allowed to register after additional analysis (Michigan Water Use Advisory Council, 2020).

Numerical models

Overview. In contrast to analytical models, numerical models typically include a threedimensional representation of the surface and subsurface and solve for storage and flow throughout the domain. Typically, models are developed for a region of interest (such as an aquifer or a watershed), a process that includes considerable data collection, data base management, model construction, history matching, and visualization. Streamflow depletion is estimated by comparing flow in surface water features in simulations with and without pumping in all or a subset of the domain (Ahlfeld et al., 2016; Hill et al., 1992; Neupauer and Griebling, 2012; Zipper, Gleeson, et al., 2021). Most streamflow depletion studies based on numerical models have used groundwater flow models such as MODFLOW, but recent examples have included integrated hydrologic models that couple land surface, vadose zone, and groundwater processes to simulate feedbacks between pumping, groundwater recharge, subsurface storage, and streamflow (Condon and Maxwell, 2014, 2019; Woolfenden and Nishikawa, 2014; Kollet et al., 2017). Numerical models for streamflow depletion estimation can be created at a variety of scales, ranging from an individual watershed or aquifer (Kniffin et al., 2020; Leaf et al., 2015; Tolley et al., 2019), to regions (Rossman and Zlotnik, 2013), to continental or global (Condon and Maxwell, 2019; de Graaf et al., 2019; Liu et al., 2019).

Strengths. Numerical models are typically considered the 'gold standard' of streamflow depletion assessment because they can evaluate the impacts of multiple scenarios caused by simultaneous changes in pumping, climate and land cover, be more readily tested via comparison to field data, and provide a rigorous framework for causation and uncertainty analysis (Hill and Tiedeman, 2007; Barlow and Leake, 2012; Knowling et al., 2019). As a result, numerical models are widely used management tools. As numerical models are based on the physical representation of hydrological processes and simulate both the storage and flux of water throughout the groundwater and interconnected surface water system, they are more flexible than analytical models. Processes such as vadose zone dynamics, phreatophytic evapotranspiration, and surface water management can be directly included within a numerical modeling framework to estimate their separate or combined impact on streamflow (Brookfield and Gnau, 2016; Condon and Maxwell, 2013; Markstrom *et al.*, 2008; Tolley *et al.*, 2019; Zipper *et al.*, 2017), and data associated with each of these processes can be assimilated into the model during the history matching process (Camporese *et al.*, 2010; Naz *et al.*, 2019; Fienen *et al.*, 2021).

Numerical models are typically discretized into grid cells or elements that cover the domain or interest so that each of these hydrological processes can be simulated in three spatial dimensions and through time. This process-based representation allows for explicit testing and evaluation of causal mechanisms because (for example) the effects of a pumping well on groundwater storage, streamflow depletion, evapotranspiration, and recharge can be estimated. In addition, the process-based representation allows users to estimate model uncertainty and identify key parameters and processes that contribute to uncertainty (Knowling *et al.*, 2019, 2020; Ferré, 2017). Since management decisions require evaluating costs, benefits, and risks,

numerical models subjected to thorough uncertainty analysis can allow water managers to discriminate among competing conceptual models, reduce uncertainty through the collection of additional data, and assess the risk of undesirable outcomes (Leaf, 2017; Enemark et al., 2019; Ferré, 2017).

384

385

386

387

388

389

390

391

392

393

394

395

396 397

398

399

400

401

402

403 404

405

406

407

408

409

410 411

412

413

414

415

416

417

418

Weaknesses. Numerical models' complexity relative to the other approaches also introduces several limitations related to the data, computational, and human resources needed to develop numerical models appropriate for streamflow depletion assessment. Numerical models require hydrostratigraphic data at all grid cells or nodes (which can number from thousands to hundreds of thousands or even millions), as well as appropriate parametrization for any other processes included in the simulations such as streambed properties or evapotranspiration. This requires substantial user input and expertise, including the need to make numerous subjective decisions about the processes included and how they are represented, which has been referred to as "the art of environmental simulation" and is developed through training and experience (Doherty and Simmons, 2013). Often, limited field observations mean that these values are estimated from a small number of locations and extrapolated widely across the domain and/or derived from lookup tables, though ever-increasing availability of local, regional, and global-scale hydrometeorological and hydrogeological data is helping to address this challenge. Nonetheless, the high data needs relative to data availability in many settings can mean that stakeholders whose water use is affected by the outputs of the model may be concerned that the numerical model does not accurately reflect their particular context (e.g., Wardropper et al., 2017).

For a numerical model to be confidently used in streamflow depletion assessment, history matching should be performed to ensure that simulated baseflow and hydraulic head agree with observations at numerous points within the domain and for a range of different pumping conditions (Hill, 2006; Hill and Tiedeman, 2006). Given the highly parameterized nature of numerical models and the fact that models can never exactly characterize the hydrologic system, they are typically non-unique, meaning that many different parameter combinations can provide equally good agreement with observations and can lead to uncertainty when testing scenarios outside the model calibration conditions (sometimes referred to as the 'equifinality hypothesis'; Beven, 2006; Hunt et al., 2020; Konikow & Bredehoeft, 1992). This has precipitated a recent shift in the discipline towards ensemble-based model development that seeks to connect uncertainty between model inputs and outputs (e.g., Foster et al., 2021; White, Hemmings, et al., 2021), rather than calibration-focused strategies that seek to identify a single set of "correct" parameter values. However, calibration-focused strategies continue to be widespread and models developed in the past using these strategies continue to be used, and can lead to a false sense of accuracy in contexts with equifinality because the model can match historical data well and appear highly realistic even if processes and parameters are incorrect (Doherty and Moore, 2020). Adopting a 'forecast first' workflow, where scenario forecasting efforts are iteratively integrated with model development and calibration (White, 2017), can be valuable as they allow model creators to determine whether additional model complexity and calibration provide

improved forecasts, thus ensuring that forecasts provide acceptable uncertainty for decision-makers to assess risk of undesirable outcomes relative to costs and benefits of a management action (Doherty and Simmons, 2013).

Furthermore, increasing data availability is enabling calibration methods based on numerous targets such as groundwater head, evapotranspiration, and land surface temperature to provide a more robust approach for streamflow and groundwater head prediction compared to calibration based on head and discharge alone (Stisen et al., 2018). For example, Hunt et al. (2020) found that including both hydraulic head and fluxes in model development substantially improved history matching and forecasting capabilities compared to using hydraulic head alone, and that multi-variate or multi-objective model calibration approaches can reduce overfitting even in highly parameterized models when the practitioner has sufficient deep knowledge and expertise to implement appropriate parameter regularization techniques (see also Moore and Doherty, 2006). The use of multiple evaluation datasets are becoming more prevalent with the widespread use of integrated hydrologic models and the increasing amount of hydrological data (Schreiner-McGraw and Ajami, 2020).

The ability to capture depletion dynamics depends heavily on the temporal and spatial resolution of the model. While a more refined grid provides greater detail on depletion dynamics, it can increase computational demand, potentially making simulations infeasible. Numerical models rely on the convergence of the flow solution to within some user-defined head threshold, which means that regional-scale numerical models are often poorly suited for estimating the impacts of an individual well, particularly in large domains, because they cannot estimate depletion that is less than the model's mass balance error (Leake *et al.*, 2010). This further reinforces the point that decision support models should be specifically designed for the management action under consideration, rather than developing a single model for a region that is then used to answer a variety of different management questions (Doherty and Moore, 2020).

Finally, some numerical modeling platforms (i.e., HydroGeoSphere, FEFLOW, COMSOL) are proprietary, which limits transparency and reproducibility of any analysis done using these platforms by other users. The most widely used numerical modeling platform (MODFLOW) as well as many emerging approaches (i.e., GSFLOW, ParFlow) are open source and are well-suited for streamflow depletion in decision making. There are also many emerging open-source tools for the reproducible creation and analysis of numerical models (Bakker et al., 2016; Fienen *et al.*, 2021; Gardner et al., 2018; Ng et al., 2018; White et al., 2016, 2018, 2021).

Emerging Approaches. Numerical models continue to evolve as computational resources, data, and understanding of hydrologic systems advance. Relevant to managing streamflow depletion, integrated hydrologic models that capture flow and transport dynamics across the hydrologic cycle are increasingly incorporating anthropogenic activities, such as groundwater pumping, surface water diversions, reservoir management, and economic factors (Boyce *et al.*, 2020; Brookfield *et al.*, 2017; Morway *et al.*, 2016; Niswonger *et al.*, 2017; Rouhi

Rad et al., 2020). Some of these models incorporate water operational rules and constraints, thereby integrating water management decision-making into numerical models (Brookfield et al., 2017; Brookfield and Gnau, 2016; Morway et al., 2016). This integration allows the co-evolution of hydrological, ecological, management, and societal conditions, rather than dependence on static boundary conditions and sources/sinks (Konar et al., 2019; O'Keeffe et al., 2018; Srinivasan et al., 2017). Examples include the Agricultural Water Use package for MODFLOW and GSFLOW, which can be used to estimate agricultural water use and resulting streamflow depletion impacts (Niswonger, 2020); the MODFLOW Farm process (Schmid and Hanson, 2009); incorporation of a water allocation module into an integrated hydrologic model, ParFlow-CLM (Condon and Maxwell, 2013); inclusion of surface water operations and surface water and groundwater extraction in HydroGeoSphere (Brookfield et al., 2017; Hwang et al., 2019); Spain's AOUATOOL decision support system which couples water allocation, quantity, quality, and routing (Paredes-Arquiola et al., 2010; Pedro-Monzonis et al., 2016); and coupling of MODFLOW with the reservoir-operations model MODSIM (Morway et al., 2016).

Hydrologic models are also integrating and improving upon vegetation dynamics, allowing the models to better predict water demand and crop yields, which drive irrigation, in future climate and policy scenarios. For example, integration of crop growth and irrigation modules in the Variable Infiltration Capacity model (VIC-CropSyst) improved hydrologic simulations in agricultural watersheds (Malek *et al.*, 2017). HydroGeoSphere recently incorporated on-demand irrigation into their modeling framework, which triggers groundwater extraction during the user-defined growing season when the pressure head at a specified location and depth declines below a prescribed level. Coupling of the widely used Soil Water Assessment tool (SWAT) with MODFLOW and groundwater solute reactive transport model RT3D (SWAT-MODFLOW-RT3D) has increased broader applicability of the model in regions with conjunctive water use or groundwater contamination (Wei *et al.*, 2019).

Since complexity is one of the primary challenges for numerical model development and use, several promising emerging approaches seek to balance the advantages of improved process representation in numerical models while minimizing model complexity and runtime. For example, surrogate models are simplified models focused on the dominant features of a groundwater problem of interest to allow for more robust sensitivity analysis and scenario exploration than numerical models (Asher *et al.*, 2015; Razavi *et al.*, 2012). Hierarchical approaches to surrogate modeling exclude some processes and therefore have a faster model runtime while maintaining a high level of accuracy. For instance, in streamflow depletion studies it may be acceptable to simplify the representation of unsaturated zone processes, which can have substantial computational costs, if pumping is not expected to substantially change groundwater recharge. Data-driven approaches to surrogate modeling, also referred to as "metamodeling", train statistical models on the input and output data from numerical models so the simpler statistical model is used for scenario assessment. Metamodels have recently emerged in the groundwater community and can be incorporated into decision support systems for

- streamflow depletion scenario analysis (Fienen *et al.*, 2015, 2016; Fienen, Nolan, *et al.*, 2018;
 Starn and Belitz, 2018). However, both of these surrogate modeling approaches are still only
 feasible in locations where numerical models already exist for surrogate model training.

 Spreadsheet-based approaches provide a simplified interface for creating and developing finitedifference numerical models with a lower data and expertise requirements while still retaining
 strong process representation that allows for examination of multiple processes simultaneously
 (Robinson, 2020), and therefore provide a promising intermediate-complexity approach between
- 502 (Robinson, 2020), and therefore provide a promising intermediate-complexity approach between numerical and analytical models.
- 504 **Example Use in Management.** Numerical models have been used to estimate streamflow 505 depletion in many settings around the world. One well-known example is the Republican River 506 Compact Administration groundwater model (RRCA, 2003), which is a MODFLOW model used 507 to make water allocation decisions among the states of Colorado, Nebraska, and Kansas. The 508 original 1943 Republican River Compact allocated the distribution of water among subbasins in each of the three states, but did not explicitly address how to account for streamflow depletion 509 510 caused by groundwater pumping. Following a U.S. Supreme Court settlement between Kansas, 511 Nebraska and Colorado, the interstate compact was modified to account for streamflow depletion 512 due to groundwater extraction, which is quantified using the groundwater flow model jointly 513 developed by the three states and federal government (RRCA, 2003; Zipper, Gleeson, et al., 514 2021). Each year, the states submit estimates of water supply and use, jointly evaluate the results 515 of water accounting, update the MODFLOW model to estimate groundwater consumptive use 516 and streamflow depletion across the basin, and assess compliance with the terms of the 517 Republican River compact and legal settlements.

518 Statistical assessments and models

519

520

521

522

523

524

525

526

527

528

529

530

531

532

533

Overview. In contrast to analytical and numerical models, both of which model physical processes using governing equations of water flow, statistical approaches rely on interpolations, extrapolations, and relationships among observed data to characterize hydrologic states and fluxes. These statistical approaches are based on physical hydrological processes through the selection of relevant variables or model structures that have the potential to reflect key processes influencing streamflow. Therefore, adopting a statistical approach does not lead to the exclusion of physical process understanding, but merely means that relationships among variables are not necessarily controlled by governing equations such as Darcy's Law. There are numerous statistical approaches that have been used or are relevant to streamflow depletion assessment, and we adopt a broad definition to include emerging data-driven approaches such as machine learning within our discussion. Here, we distinguish between statistical assessments, which analyze hydrologic variables (e.g., trend analysis), and statistical models, which estimate hydrological variables (e.g., regression analysis).

Statistical assessments of streamflow depletion typically quantify changes or trends in streamflow or baseflow as well as changes or trends in potential drivers such as groundwater

pumping and precipitation, and relate the two. For example, Kustu et al. (2010) observed a spatial match between negative trends in groundwater levels and streamflow across the U.S. High Plains Aquifer and inferred a connection between the two based on the absence of potential explanatory precipitation trends, and Juracek (2015) compared numerous gages in southern Kansas and found significant decreasing streamflow trends in basins with the greatest groundwater level decline and a lack of precipitation trends, which together suggested that streamflow depletion was the cause of observed streamflow trends. In Brazil, Lucas et al. (2021) suggested streamflow depletion was leading to a decline in baseflow due to a spatial agreement between declining baseflow trends, increasing evapotranspiration trends, and irrigated agricultural land. In contrast to statistical assessments, statistical models applied to streamflow depletion estimation typically attempt to quantify some relationship between groundwater pumping and long-term changes in streamflow and/or baseflow, often as one of several predictors. For instance, Holtschlag (2019) included irrigation in linear mixed models of summer water yield for many watersheds in Michigan, allowing them to determine whether it was an important predictor of streamflow; similar approaches have been used elsewhere (Burt et al., 2002; Prudic et al., 2006). Broadly, statistical assessments can identify potential drivers of streamflow depletion, and the links identified through assessment can then be represented and tested using more detailed approaches such as analytical, statistical, or numerical models.

Given the widespread availability of streamflow and meteorological data relative to groundwater data, there are numerous large-scale statistical assessments documenting trends in hydrological signatures that may be relevant to streamflow depletion. For example, Ayers et al. (2019) calculated monthly baseflow trends across the mid-western United States and found significant negative trends in areas with widespread groundwater pumping such as western Kansas and Nebraska. However, in practice, statistical models are rarely used for streamflow depletion management, largely due to an inability to assess causal relationships and responses to management actions. However, the emerging data-driven statistical approaches discussed below are promising potential tools that may improve our ability to quantify, predict and evaluate streamflow depletion.

Strengths. Statistical assessments and models are diverse and have their own, individual strengths and weaknesses. However, we can generalize several common strengths relative to analytical and numerical models. In many other areas of hydrology, statistical approaches are popular for their ease of application and low data requirements (Farmer *et al.*, 2014). While these approaches have not been widely used for the assessment of impacts and mitigation strategies in the field of streamflow depletion, they have some characteristics that may make them well-suited to these tasks. Statistical approaches tend to be adaptable to a wide range of potential data types and availabilities, making them flexible across different domains. Statistical approaches may be particularly useful in settings where subsurface hydrostratigraphic data, which are critical to accurate analytical and numerical model development but are not essential to statistical models, are unavailable. Similarly, statistical approaches are flexible to a wide range of target metrics; for

example, statistical assessment and models can be used on any hydrological signature derived from a hydrograph (McMillan, 2020), and therefore could effectively represent various aspects of the local hydrological response to pumping. This information is particularly valuable where there may be specific flow conditions or metrics with high relevance to either management or ecological outcomes (Yarnell *et al.*, 2020), as the statistical models can be developed to prioritize performance for predictions most relevant to needed management decisions.

Additionally, statistical approaches generally have lower computational requirements than numerical models, though for some data-intensive applications statistical model training can be computationally demanding. This means that they are well-suited for conducting large numbers of simulations necessary for accurate calibration, sensitivity and uncertainty analysis, and to develop probabilistic estimates. Statistical models are capable of quantifying uncertainty in hydrological predictions and the underlying parameters and processes that contribute to uncertainty (Fang *et al.*, 2020; Pathiraja *et al.*, 2018; Piazzi *et al.*, 2021), though this type of analysis has not been done (to our knowledge) in a streamflow depletion context to date.

Weaknesses. Statistical approaches have been widely used to quantify hydrologic states and fluxes, but have rarely been used to quantify streamflow depletion (Barlow and Leake, 2012). This is largely because streamflow depletion is damped and lagged relative to groundwater pumping due to the diffusivity of the groundwater system and distance of a stream from the point of withdrawal, and further obscured by natural hydrometeorological variability and other human activities that affect streamflow (i.e., land use change, reservoir operations), making statistical quantification of the direct causal link between pumping and streamflow change hard to detect. Statistical approaches are particularly challenging in settings where hydrologic data are not available prior to the onset of groundwater pumping, and where long-term groundwater pumping data are not available. To fill these gaps, developing relationships with proxies for groundwater use -- such as crop evapotranspiration derived from remote sensing (Foster et al., 2019) -- may be necessary for the wide application of statistical models to approximate streamflow depletion, though care should be taken to account for potential errors and uncertainty in proxy datasets (Foster et al., 2020). In settings where causal attribution is impossible, statistical assessments can detect locations of potential streamflow depletion and infer potential drivers based on system understanding and available evidence (Prudic et al., 2006; Wahl and Tortorelli, 1997; Penny et al., 2020), but additional methods (such as numerical models) would be needed to explicitly develop causal links between groundwater pumping and changes in baseflow or streamflow that are needed for evaluating attribution, impacts, and mitigation decisions.

While statistical approaches are highly flexible, they are constrained by the available data and the conditions represented by that data. The ability of a statistical model to represent the needed level of detail or at the required resolution of space and time is dependent on the availability of appropriate data to characterize the objectives at the required detail and resolution. Statistical models, also called data-driven models, are often limited in scope because they rely on

available data for a specific objective. The objective may, of course, be far reaching, and the statistical model will require appropriate data to learn from.

611

612

613

614 615

616

617

618

619

620

621

622

623

624

625

626

627

628

629

630

631

632

633

634 635

636

637

638

639

640

641

642

643

644

645

646

647

648

649

Just as numerical and analytical models are calibrated to specific objectives, statistical models are designed around specific objectives. Unlike numerical and analytical models, statistical models often lack the explicit representation of processes that support extrapolations beyond the model's original design. For example, a numerical model may be designed to estimate streamflow depletion at a particular stream gage and calibrated to reproduce this value accurately; in doing so, as a product of its process representation, this model may also produce by-products like estimated groundwater storage. A statistical model with the same calibration target may achieve similar accuracy, but may not produce other targets not specified in the objective function. However, like numerical models, uncertainty analysis of statistical models can be used to quantify uncertainty associated with forecasts outside of training conditions and identify the major contributors to that uncertainty. In many cases, uncertainty-centered workflows developed for numerical models, such as the 'forecast first' workflow to modeling discussed in the 'Numerical Models' section above (White, 2017), could be directly adapted to integrate into statistical modeling workflows.

Emerging Approaches. Determining causality between groundwater pumping and streamflow depletion is challenging with traditional statistical regression models and is a primary reason that they have not been used extensively in streamflow depletion assessments. Randomized controlled experiments used to identify causal relationships are often impractical, if not impossible, in hydrology (Ombadi et al., 2020; Runge et al., 2019). However, the ever-growing amount of observational data from sources such as stream gages, climate datasets, and remote sensing provides an opportunity to adapt existing and emerging econometric methods useful for identifying causal relationships from observational data (e.g., Athey and Imbens, 2017). Although there have been recent applications of causal inference to hydrological questions such as estimating streamflow reductions from deforestation (Levy et al., 2018), linking changes in impervious cover to changes in flood events (Blum et al., 2020), or assessing the impact of groundwater policy on pumping and water levels (Deines et al., 2019), these techniques have not yet been used for streamflow depletion assessments to our knowledge. Causal inference methods that would be well-suited to streamflow depletion include (i) difference-in-differences comparisons with appropriate analogs that can serve as a control, similar to paired-catchment studies (Kim et al., 2017; Reichert et al., 2017); (ii) Granger causality (Granger, 1969), which tests whether including a variable (e.g., pumping) improves predictions of the outcome (e.g., streamflow or baseflow); and (iii) statistical constructions of "counterfactual" scenarios. For the problem of streamflow depletion, these counterfactual methods (e.g., synthetic controls, Abadie et al., 2010 or causal impact, Brodersen et al., 2015) might use pre- and post-pumping relationships among streamflow in the area of interest and streamflow in nearby streams unaffected by pumping, along with covariates such as precipitation, to estimate what streamflow would have been in the absence of pumping as a counterfactual. Differences between observed

streamflow and this counterfactual can then be attributed to streamflow depletion. Counterfactual methods have been used elsewhere to isolate impacts of climate and land use change on streamflow (Gao *et al.*, 2016; Zhang *et al.*, 2016; Zipper, Motew, *et al.*, 2018). More information about causal inference methods is available in several recent reviews (Athey and Imbens, 2017; Ombadi *et al.*, 2020; Runge *et al.*, 2019). Ultimately, an effective use of causal inference requires thoughtful design and interpretation to match appropriate methods for the study system, account for confounding variables, and couch conclusions within the limitations of the method.

Machine learning, including deep learning, is another emerging statistical approach with potential applications for streamflow depletion estimation and causal inference because machine learning methods can control for many potential covariates (Athey and Imbens, 2017). Machine learning models more easily ingest and process large amounts of data compared to other statistical approaches and have the ability to detect unexpected patterns between data points (Nearing et al., 2020). Recent applications have shown the ability of machine learning models to provide better predictions than physically-based hydrological models of daily streamflow in both gaged and ungaged locations (Kratzert, Klotz, Herrnegger, et al., 2019; Kratzert, Klotz, Shalev, et al., 2019). While machine learning methods have been applied separately to estimate groundwater levels (Sahoo et al., 2017), groundwater use (Majumdar et al., 2020), streamflow change (Zipper, Hammond, et al., 2021), and surface water metrics (Worland et al., 2018), to the best our knowledge, they have not been applied to streamflow depletion (though machine learning techniques have been used for metamodeling of streamflow depletion trained on numerical model output, as described in the 'Numerical Models' section). Simple machine learning techniques such as random forests have the advantages of (i) allowing for many predictors with non-linear relationships to the response variable, (ii) not being constrained by our current best understanding of process across scales, (iii) reasonable transparency and interoperability through variable importance analysis, and (iv) strong performance in prediction mode with reproducible uncertainty estimates (Addor et al., 2018).

Despite these strengths, random forests and other machine learning techniques are limited by their inability to extrapolate beyond the range of values in the input data (Beven, 2020), which is problematic when the potential system stresses being analyzed, such as pumping scenarios, exceed what has been experienced in existing monitored conditions. Additionally, a lack of transparency in machine learning models can make them difficult to interpret, they require large input training datasets, and predictions can be highly sensitive to small perturbations in input under certain circumstances (Shen, 2018). For a problem as complex as estimating streamflow depletion, process-guided deep learning in which the model is penalized for violating physical laws (e.g., Read *et al.*, 2019) could prove useful. Machine learning may be especially useful for estimating streamflow depletion due to their ability to identify connections between seemingly unconnected variables, which is valuable given that the groundwater pumping data are rarely monitored or available (Foster *et al.*, 2019).

Example Use in Management. Australia modified its water laws in 2004 to require conjunctive management of interconnected surface water and groundwater (Ross, 2018). To meet this need in Australia's Murray-Darling basin, which covers >1 million square kilometers, a joint approach combining numerical and statistical models was developed through the Murray-Darling Sustainable Yields Program and is described in Rassam et al. (2008). Because of the size and complexity of the Murray-Darling Basin, as well as the presence of existing surface water and groundwater models for parts of the basin, a single basin-wide integrated numerical model was not available or feasible to develop. Instead, to assess impacts of pumping on streamflow the program used existing or developed new numerical groundwater models for high priority subbasins (those with the greatest groundwater extraction and largest likely impacts on streamflow), and for lower priority basins used a statistical model. This mixed numerical-statistical approach was enabled by a substantial amount of long-term data available for the Murray-Darling Basin that was used to parameterize and evaluate both the numerical and statistical models. The statistical model estimates streamflow depletion as a function of the pumping rate, time since pumping began, and an empirical connectivity factor (Rassam et al., 2008). Effectively, the connectivity factor is equal to the proportion of pumping that is expected to be sourced from streamflow depletion over long time scales, where a lower value indicates less streamflow depletion caused by a given pumping volume (Walker et al., 2020a). This statistical model is then used to evaluate whether changes in pumping, for example caused by climate change, may impair rivers beyond sustainable diversion limits that are set at the basin and catchment levels (Walker et al., 2020b).

CHOOSING A STREAMFLOW DEPLETION ESTIMATION APPROACH

Earlier, we identified four general characteristics of a successful streamflow depletion estimation approach: it should be well-suited to local conditions, actionable, transparent, and reproducible. Here, we evaluate analytical, numerical, and statistical models as they relate to these characteristics and with respect to common streamflow depletion management questions (Table 1). Since any well-documented approach can be made both transparent and reproducible (with the exception of proprietary software or tools, as noted above), the primary factors to consider should be the degree to which an approach is well-suited to local conditions and is actionable. In practice, this requires that the approach adequately accounts for the diverse potential drivers of streamflow change (well-suited), and the approach can provide estimates of streamflow depletion and associated uncertainty with the data, expertise, and resources available (actionable).

Suitability and actionability can be balanced by following the parsimony axiom that the approach chosen should be as simple as possible, but no simpler (Figure 3). For streamflow depletion, a well-suited approach should be sufficiently detailed to account for all relevant processes affecting streamflow depletion to avoid errors caused by model inadequacy, while avoiding the inclusion of irrelevant processes to minimize poorly constrained parameters and feedbacks to avoid propagation error (Hill and Teideman, 2007; Saltelli, 2019). To be actionable,

the producer of the depletion estimates should be familiar with the strengths and weaknesses of the approach, and have sufficient skill and resources to provide estimates of uncertainty caused by parameters narrow enough to guide decision-making and assimilate available data to minimize this uncertainty (Doherty and Simmons, 2013). Figure 3 illustrates the principal by showing how increased model complexity decreases inadequacy error (generally associated with improved model fit to data) and eventually increases propagation error (generally associated with inaccurate predictions and tested using data not included in model development).

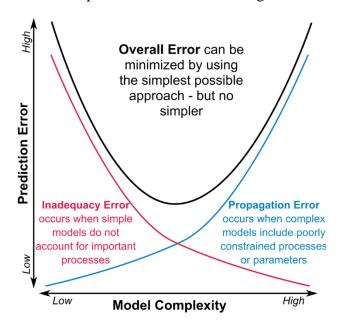


Figure 3. Considerations with respect to the relationship between model complexity and errors caused by inadequacy (red) and propagation (blue). Inspired by Saltelli (2019).

Balancing model simplicity and complexity is challenging and the subject of substantial discussion in the decision support modeling community. Past work has found that oversimplified models can underestimate uncertainty and bias model predictions, which hinders effective decision-making (Knowling *et al.*, 2019), though stochastic statistical approaches can improve the simulated distribution of this bias (Farmer and Vogel, 2016). In practice, finding this balance is tricky and facilitated by experience with the technique being used, regional hydrologic expertise, and rigorous uncertainty analysis that identifies the processes and parameters contributing most to uncertainty (White *et al.*, 2016; Leaf, 2017; Doherty and Moore, 2020).

Suitability primarily relates to the match between the management question being asked, the resources available, and the capabilities of each method (Table 3). For questions related to attribution ('Does pumping contribute to observed decreases in streamflow and, if so, how do pumping impacts compare to other drivers of change?'), numerical and statistical models are generally better-suited than analytical models. Both approaches can be designed to account for other potential drivers of streamflow change (such as land use or climate change). In contrast, analytical models are typically focused on groundwater pumping and do not include any other

processes. Comparing between numerical and statistical models, numerical models can estimate causation more directly due to the direct representation of process-based links between different aspects of the interconnected stream-aquifer system, while statistical models typically provide correlative results (though emerging statistical causal inference methods may be able to overcome this limitation with further research; see, for example, Levy *et al.*, 2018 and Blum *et al.*, 2020).

Table 3. Non-exhaustive list of major pros and cons of streamflow depletion estimation approaches for management questions.

Question	Analytical Models	Numerical Models	Statistical Models
Attribution: Does pumping contribute to decreases in streamflow and, if so, how do pumping impacts compare to other drivers of change?	PRO: can estimate potential contribution of pumping to streamflow change, and see whether it is comparable in magnitude to observed change CON: cannot assess other potential drivers of streamflow change	PRO: can do causal assessment of different potential drivers of streamflow change CON: large user input data requirements and challenging to calibrate/validate	PRO: able to account for many potential drivers of change (land use change, etc.) as covariates in addition to pumping CON: typically provide correlative, rather than causative, results, which limit ability to make attributive claims
Impacts: What are the implications of streamflow depletion for water users, ecosystems, and society?	PRO: simple, straightforward depletion estimate with minimal data input allows for rapid impact assessment CON: does not account for complex feedbacks e.g. associated with changes in recharge due to return flows	PRO: can explore spatially distributed impacts of pumping on streamflow and other parts of the socioenvironmental system (groundwater depletion, phreatophytic evapotranspiration) CON: complex model structures challenging to integrate with other system and/or socio-economic models	PRO: flexible to different input datasets and target metrics, including target metrics that cannot be simulated by other approaches CON: only provide information about target metrics; often do not provide spatiotemporal granularity of other approaches
Mitigation: How can streamflow depletion be mitigated?	PRO: provide transient estimates of changes in streamflow expected for different pumping scenarios CON: cannot provide information about anything except pumping (unable to assess land use change	PRO: allow for exploration of diverse scenarios related to land use, climate change, augmentation, etc., including rigorous uncertainty and risk assessment CON: can appear realistic even when processes are	PRO: low computational costs allow for rapid exploration of many different scenarios and uncertainty CON: challenging to conduct 'what-if' scenario analysis for processes not included in model structure, and lack of

• • •	poorly constrained; high computational cost can limit ability to test scenarios	causality in some approaches can limit mitigation evaluation
	ability to test seenarios	evaluation

The three approaches have similar suitability strengths and weaknesses for questions related to impacts ('What are the implications of streamflow depletion for water users, ecosystems, and society?') and mitigation ('How can streamflow depletion be mitigated?'). Analytical models are best-suited for assessing the impacts of a single well, while numerical and statistical models are better-suited for answering questions about regional-scale impacts of numerous pumping wells. Regardless of the approach used, it is critical that the estimation model is designed to match the management question and decision criteria. For example, regional numerical models are not well-designed for assessing streamflow depletion from a single well because their grid size typically does not allow sufficient spatial refinement to accurately capture fine-scale dynamics, and they can only detect impacts that exceed the mass balance error of the model (Konikow and Bredehoeft, 1992; Mehl and Hill, 2010). For a single well, localized numerical models with fine grids and tight solver criteria can be developed (Feinstein et al., 2016). Numerical models tend to be best-suited to explore spatially- and temporally-distributed impacts of pumping on multiple aspects of the hydrological and broader socio-environmental system because they can include explicit process-based coupling among different processes (i.e., streamflow depletion, phreatophytic evapotranspiration, groundwater depletion) and are increasingly coupled to other models such as agent-based or economic models (Castilla-Rho et al., 2015, 2017; Hu et al., 2017; Rouhi Rad et al., 2020).

Where there is a specific management target, statistical models may be advantageous since they can be developed for that metric and therefore bypass complexity associated with other aspects of the system. For example, if management decisions require understanding how pumping will change 10th percentile annual streamflow, there is no need to simulate impacts on daily or monthly streamflow, significantly reducing statistical model complexity and allowing rigorous uncertainty and sensitivity analysis associated with this hydrologic signature. This is in contrast to numerical models which need to proceed through a more complete representation of the entire hydrological cycle, which means that statistical models can be significantly less complex but may also be more narrowly focused. Additionally, if estimates are needed for different climate conditions (past or future), it is critical that the approach selected acknowledges and, ideally, accounts for hydrologic non-stationarity associated with climate change (Milly *et al.*, 2008; Rissman and Wardropper, 2020).

Actionability, on the other hand, is driven by the availability of data, resources, and expertise. In general, as model complexity increases, so too do the data and resources required for their applications. In general, analytical models have the lowest complexity, statistical models have intermediate complexity, and numerical models can be the most complex, though

there is substantial variability within each of these three broad categories (Figure 4). Interestingly, Addor and Melsen (2019) showed that the choice of hydrological models is strongly influenced by the training and institution of the modeler (Addor and Melsen, 2019), and it is therefore likely that expertise and preferred methods will vary across water management areas based on their region, staff, and history. However, analytical models tend to require less expertise to develop and implement than numerical models, which may make them feasible in resource-limited locations (Zipper, Dallemagne, *et al.*, 2018). Analytical, numerical, and statistical models would all benefit from improved data collection for key streamflow depletion processes, in particular the location, volume, and timing of groundwater withdrawals which is often only available in very well-monitored or studied regions (Foster *et al.*, 2019).

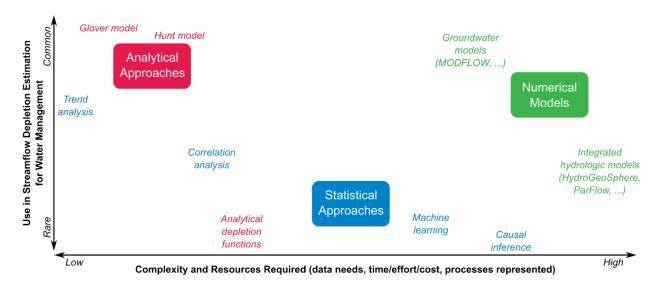


Figure 4. Comparison of analytical, statistical, and numerical approaches with respect to complexity and use for streamflow depletion estimation. Large colored boxes show the general type of approach, and smaller colored text shows specific methods/tools. Locations of approaches in the graph are based on author discussions and informal feedback from colleagues.

Overall, the choice of approach depends on the question at hand and processes represented. When the focus of study is the impacts of a single well on a single stream, then analytical models are likely to be the best tool for the job. For questions regional in scale, statistical or numerical models are likely to be more suitable. Statistical models, which provide an intermediate level of complexity between numerical and analytical approaches, have not been widely used for streamflow depletion estimation due to the lack of causal attribution but may be a promising area for future development. Given the contrasting strengths and weaknesses of the three approaches discussed above, there is likely to be significant value in using multiple approaches to help constrain estimates (Saltelli *et al.*, 2020).

CONCLUSIONS

Reliable estimates of streamflow depletion are essential for effective water management in settings with interconnected groundwater and surface water resources. We categorize common water management questions into three groups based on water management goals: (1) attribution, to understand the potential drivers of changes in observed streamflow; (2) impacts, to understand the hydrological, ecological, or socio-economic ramifications of streamflow depletion; and (3) mitigation, to identify ways that the impacts of streamflow depletion can be reduced or minimized. Making management decisions related to each of these goals requires accurate estimates of streamflow depletion, but quantifying streamflow depletion is challenging because it cannot be directly observed in typical hydrological data (i.e., streamflow hydrographs) and therefore is infeasible to estimate using field techniques at scales larger than a single stream reach. Due to these difficulties, there has historically been a lack of consistent streamflow depletion regulatory frameworks, which has caused local water managers to make decisions on a case-by-case basis.

In this study, we provide an updated review of analytical, numerical, and statistical approaches for regional-scale streamflow depletion estimates. From this effort, we developed criteria that water managers can use to select an appropriate and feasible approach for their needs based on suitability, actionability, transparency, and reproducibility. The approach selected should be well-suited to local conditions, produce actionable information relevant to the water management question under consideration, be transparent to stakeholders such as water users affected by the decision, and be reproducible so it can be evaluated and used by others not involved in the quantification process.

We then used these criteria to evaluate analytical, numerical, and statistical models, finding that the strengths and weaknesses of each approach vary based on the management question being addressed. Analytical models are well-suited for rapid, screening-level assessments of potential impacts and implications of streamflow depletion, but they struggle with questions related to attribution and mitigation since they rarely include other processes that could affect streamflow. Numerical models are particularly well-suited for understanding impacts of pumping and mitigation for streamflow depletion because they can include quantitative links among many different processes and are increasingly coupled to models representing other aspects of the local social and hydrological system. Numerical models are currently the gold standard for streamflow depletion estimation, but can be infeasible in many settings with limited resources. Statistical approaches have not seen wide use for streamflow depletion estimation compared to analytical or numerical approaches because they typically provide correlative, rather than causative, output and therefore struggle with questions related to attribution and impacts. However, emerging statistical methods for causal attribution may become a new tool in the water management toolbox, and with further development could provide a valuable intermediatecomplexity approach for streamflow depletion estimation to fill the gap between simple analytical models and complex numerical models. Additionally, blended approaches (i.e.,

developing statistical metamodels to interpret and extend numerical model output) can leverage the strengths of multiple types of approaches and hold promise for future use.

Regardless of the approach selected, it is critical to calculate and communicate the uncertainty associated with streamflow depletion estimates, particularly when extrapolating any approach beyond the conditions in which it was developed (i.e., scenario assessment). By being transparent about strengths, weaknesses, and uncertainties, stakeholders will better understand the logic behind decisions and can serve as a bridge to participatory approaches to streamflow depletion estimation that can enhance both scientific quality and societal impact.

APPENDIX 1: STAKEHOLDER FEEDBACK

To help guide this manuscript towards relevant, actionable information for water managers, we had conversations with five different stakeholders asking for their feedback on an earlier draft of the manuscript. In these conversations, we shared a draft version of the manuscript and an executive summary of the key points, with the following conversation prompts in advance:

- 1. What types of decisions or recommendations do you make related to streamflow depletion?
- 2. What do you use data, software, equations, or other tools to make those decisions?
 - 3. What barriers have you encountered to using streamflow depletion information for decision-making?
 - 4. Please look at the figure on page 1 [note: this is the current Figure 2]. What about this figure aligns with your own decision process? What is different? What are we missing?
 - 5. What information would make this paper most useful to people like you?
 - 6. Any other thoughts or comments?

These questions provided a basis for the conversation, but we allowed the stakeholders to focus on aspects that were most interesting and relevant to them, so not all questions were directly addressed by all stakeholders.

ACKNOWLEDGMENTS

This work was conducted as a part of the Streamflow Depletion Across the U.S. Working Group supported by the John Wesley Powell Center for Analysis and Synthesis, funded by the U.S. Geological Survey. Thanks to Chris Beightel, Melissa Rohde, Bob Smail, and the rest of the Powell Center working group for feedback. We also appreciate constructive feedback from Paul Barlow, Ryan Bailey, and three anonymous reviewers. Any use of trade, firm, or product names is for descriptive purposes only and does not imply endorsement by the U.S. Government.

LITERATURE CITED

Abadie, A., A. Diamond, and J. Hainmueller, 2010. Synthetic Control Methods for Comparative Case Studies: Estimating the Effect of California's Tobacco Control Program. Journal of the American Statistical Association 105:493–505.

896	Abbott, B.W.	, K. Bishop, J	.P. Zarnetske,	C. Minaudo, F.S.	Chapin, S.	Krause, D.M.	Hannah, L.

- Conner, D. Ellison, S.E. Godsey, S. Plont, J. Marçais, T. Kolbe, A. Huebner, R.J. Frei, T.
- Hampton, S. Gu, M. Buhman, S. Sara Sayedi, O. Ursache, M. Chapin, K.D. Henderson,
- and G. Pinay, 2019. Human Domination of the Global Water Cycle Absent from
- Depictions and Perceptions. Nature Geoscience 12:533–540.
- 901 Abimbola, O.P., A.R. Mittelstet, T.E. Gilmore, and J.T. Korus, 2020. Influence of Watershed
- 902 Characteristics on Streambed Hydraulic Conductivity across Multiple Stream Orders.
- 903 Scientific Reports 10:3696.
- 904 Addor, N. and L.A. Melsen, 2019. Legacy, Rather Than Adequacy, Drives the Selection of
- 905 Hydrological Models. Water Resources Research 55:378–390.
- 906 Addor, N., G. Nearing, C. Prieto, A.J. Newman, N.L. Vine, and M.P. Clark, 2018. A Ranking of
- 907 Hydrological Signatures Based on Their Predictability in Space. Water Resources
- 908 Research 54:8792–8812.
- Ahlfeld, D.P., J.C. Schneider, and C.P. Spalding, 2016. Effects of Nonlinear Model Response on
- Allocation of Streamflow Depletion: Exemplified by the Case of Beaver Creek, USA.
- 911 Hydrogeology Journal 24:1835–1845.
- 912 Arthington, A.H., A. Bhaduri, S.E. Bunn, S.E. Jackson, R.E. Tharme, D. Tickner, B. Young, M.
- Acreman, N. Baker, S. Capon, A.C. Horne, E. Kendy, M.E. McClain, N.L. Poff, B.D.
- Richter, and S. Ward, 2018. The Brisbane Declaration and Global Action Agenda on
- 915 Environmental Flows (2018). Frontiers in Environmental Science 6.
- 916 doi:10.3389/fenvs.2018.00045.
- 917 Asher, M.J., B.F.W. Croke, A.J. Jakeman, and L.J.M. Peeters, 2015. A Review of Surrogate
- 918 Models and Their Application to Groundwater Modeling. Water Resources Research
- 919 51:5957–5973.
- 920 Athey, S. and G.W. Imbens, 2017. The State of Applied Econometrics: Causality and Policy
- 921 Evaluation. Journal of Economic Perspectives 31:3–32.
- 922 Ayers, J.R., G. Villarini, C. Jones, and K. Schilling, 2019. Changes in Monthly Baseflow across
- 923 the U.S. Midwest. Hydrological Processes 33:748–758.
- Bakker, M., V. Post, C.D. Langevin, J.D. Hughes, J.T. White, J.J. Starn, and M.N. Fienen, 2016.
- 925 Scripting MODFLOW Model Development Using Python and FloPy. Groundwater
- 926 54:733–739.
- 927 Barlow, P.M. and S.A. Leake, 2012. Streamflow Depletion by Wells--Understanding and
- 928 Managing the Effects of Groundwater Pumping on Streamflow. U.S. Geological Survey,
- 929 Reston VA. https://pubs.usgs.gov/circ/1376/.

930 931	Barlow, P.M., S.A. Leake, and M.N. Fienen, 2018. Capture Versus Capture Zones: Clarifying Terminology Related to Sources of Water to Wells. Groundwater 56:694–704.
932	Beven, K., 2006. A Manifesto for the Equifinality Thesis. Journal of Hydrology 320:18–36.
933 934	Beven, K., 2020. Deep Learning, Hydrological Processes and the Uniqueness of Place. Hydrological Processes 34:3608–3613.
935 936 937	Biggs, T., A. Gaur, C. Scott, P. Thenkabail, P. Gangadhara Rao, M.K. Gumma, S. Acharya, and H. Turral, 2007. Closing of the Krishna Basin: Irrigation, Streamflow Depletion and Macroscale Hydrology. IWMI.
938 939 940	Blum, A.G., P.J. Ferraro, S.A. Archfield, and K.R. Ryberg, 2020. Causal Effect of Impervious Cover on Annual Flood Magnitude for the United States. Geophysical Research Letters 47:e2019GL086480.
941 942 943 944	Boyce, S.E., R.T. Hanson, I. Ferguson, W. Schmid, W.R. Henson, T. Reimann, S.W. Mehl, and M.M. Earll, 2020. One-Water Hydrologic Flow Model: A MODFLOW Based Conjunctive-Use Simulation Software. USGS Numbered Series, U.S. Geological Survey, Reston, VA.
945 946	Bredehoeft, J.D. and R.A. Young, 1983. Conjunctive Use of Groundwater and Surface Water for Irrigated Agriculture: Risk Aversion. Water Resources Research 19:1111–1121.
947 948	Bredehoeft, J.D., 2011. Monitoring Regional Groundwater Extraction: The Problem. Groundwater 49:808–814.
949 950 951	Brodersen, K.H., F. Gallusser, J. Koehler, N. Remy, and S.L. Scott, 2015. Inferring Causal Impact Using Bayesian Structural Time-Series Models. Annals of Applied Statistics 9:247–274.
952 953 954	Brookfield, A.E. and C. Gnau, 2016. Optimizing Water Management for Irrigation Under Climate Uncertainty: Evaluating Operational and Structural Alternatives in the Lower Republican River Basin, Kansas, USA. Water Resources Management 30:607–622.
955 956 957	Brookfield, A., C. Gnau, and B. Wilson, 2017. Incorporating Surface Water Operations in an Integrated Hydrologic Model: Model Development and Application to the Lower Republican River Basin, United States. Journal of Hydrologic Engineering 22:04016065.
958 959	Burt, O.R., M. Baker, and G.A. Helmers, 2002. Statistical Estimation of Streamflow Depletion from Irrigation Wells. Water Resources Research 38:32-1-32–13.
960 961	Butler, J.J., X. Zhan, and V.A. Zlotnik, 2007. Pumping-Induced Drawdown and Stream Depletion in a Leaky Aguifer System. Ground Water 45:178–186.

962 963 964	Modeling with Path-Based Runoff Routing, Boundary Condition-Based Coupling, and Assimilation of Multisource Observation Data. Water Resources Research 46:W02512.
965 966 967	Castilla-Rho, J.C., G. Mariethoz, R. Rojas, M.S. Andersen, and B.F.J. Kelly, 2015. An Agent-Based Platform for Simulating Complex Human–Aquifer Interactions in Managed Groundwater Systems. Environmental Modelling & Software 73:305–323.
968 969	Castilla-Rho, J.C., R. Rojas, M.S. Andersen, C. Holley, and G. Mariethoz, 2017. Social Tipping Points in Global Groundwater Management. Nature Human Behaviour 1:640.
970 971	Christensen, S., 2000. On the Estimation of Stream Flow Depletion Parameters by Drawdown Analysis. Groundwater 38:726–734.
972 973 974	Condon, L.E. and R.M. Maxwell, 2013. Implementation of a Linear Optimization Water Allocation Algorithm into a Fully Integrated Physical Hydrology Model. Advances in Water Resources 60:135–147.
975 976 977	Condon, L.E. and R.M. Maxwell, 2014. Feedbacks between Managed Irrigation and Water Availability: Diagnosing Temporal and Spatial Patterns Using an Integrated Hydrologic Model. Water Resources Research 50:2600–2616.
978 979	Condon, L.E. and R.M. Maxwell, 2019. Simulating the Sensitivity of Evapotranspiration and Streamflow to Large-Scale Groundwater Depletion. Science Advances 5:eaav4574.
980 981 982	Deines, J.M., A.D. Kendall, J.J. Butler, and D.W. Hyndman, 2019. Quantifying Irrigation Adaptation Strategies in Response to Stakeholder-Driven Groundwater Management in the US High Plains Aquifer. Environmental Research Letters 14:044014.
983 984	Dickert, N. and J. Sugarman, 2005. Ethical Goals of Community Consultation in Research. American Journal of Public Health 95:1123–1127.
985 986	Doherty, J. and C. Moore, 2020. Decision Support Modeling: Data Assimilation, Uncertainty Quantification, and Strategic Abstraction. Groundwater 58:327–337.
987 988	Doherty, J. and C.T. Simmons, 2013. Groundwater Modelling in Decision Support: Reflections on a Unified Conceptual Framework. Hydrogeology Journal 21:1531–1537.
989 990	Eker, S., E. Rovenskaya, M. Obersteiner, and S. Langan, 2018. Practice and Perspectives in the Validation of Resource Management Models. Nature Communications 9:5359.
991 992	Enemark, T., L.J.M. Peeters, D. Mallants, and O. Batelaan, 2019. Hydrogeological Conceptual Model Building and Testing: A Review. Journal of Hydrology 569:310–329.

Environment Canterbury, 2020. Groundwater Tools and Resources. Environment Canterbury.

993

994 995	https://www.ecan.govt.nz/your-region/your-environment/water/tools-and-resources/. Accessed 8 May 2020.
996 997	Evans, R., M. Dudding, and G. Holland, 2006. River-Groundwater Interaction: A Practical Management Approach. Australasian Journal of Water Resources 10:171–178.
998 999 1000	Fang, K., D. Kifer, K. Lawson, and C. Shen, 2020. Evaluating the Potential and Challenges of an Uncertainty Quantification Method for Long Short-Term Memory Models for Soil Moisture Predictions. Water Resources Research 56:e2020WR028095.
1001 1002	Farmer, W.H. and R.M. Vogel, 2016. On the Deterministic and Stochastic Use of Hydrologic Models. Water Resources Research 52:5619–5633.
1003 1004 1005	Farmer, W.H., S.A. Archfield, T.M. Over, L.E. Hay, J.H. LaFontaine, and J.E. Kiang, 2014. A Comparison of Methods to Predict Historical Daily Streamflow Time Series in the Southeastern United States. US Geological Survey.
1006 1007	Ferré, T.P., 2017. Revisiting the Relationship between Data, Models, and Decision-Making. Groundwater 55:604–614.
1008 1009 1010	Feinstein, D.T., M.N. Fienen, H.W. Reeves, and C.D. Langevin, 2016. A Semi-Structured MODFLOW-USG Model to Evaluate Local Water Sources to Wells for Decision Support. Groundwater 54:532–544.
1011 1012 1013	Fienen, M.N., K.R. Bradbury, M. Kniffin, and P.M. Barlow, 2018. Depletion Mapping and Constrained Optimization to Support Managing Groundwater Extraction. Groundwater 56:18–31.
1014 1015 1016	Fienen, M.N., B.T. Nolan, and D.T. Feinstein, 2016. Evaluating the Sources of Water to Wells: Three Techniques for Metamodeling of a Groundwater Flow Model. Environmental Modelling & Software 77:95–107.
1017 1018	Fienen, M.N., B.T. Nolan, D.T. Feinstein, and J.J. Starn, 2015. Metamodels to Bridge the Gap Between Modeling and Decision Support. Groundwater 53:511–512.
1019 1020 1021	Fienen, M.N., B.T. Nolan, L.J. Kauffman, and D.T. Feinstein, 2018. Metamodeling for Groundwater Age Forecasting in the Lake Michigan Basin. Water Resources Research 54:4750–4766.
1022 1023 1024	Fienen, M.N., N.T. Corson-Dosch, J.T. White, A.T. Leaf, and R.J. Hunt, 2021. Risk-Based Wellhead Protection Decision Support: A Repeatable Workflow Approach. Groundwater doi:10.1111/gwat.13129.
1025 1026	Foster, L.K., J.T. White, A.T. Leaf, N.A. Houston, and A. Teague, 2021. Risk-Based Decision-Support Groundwater Modeling for the Lower San Antonio River Basin, Texas, USA.

1027	Groundwater 59:581–596.
1028 1029 1030	Foster, T., I.Z. Gonçalves, I. Campos, C.M.U. Neale, and N. Brozović, 2019. Assessing Landscape Scale Heterogeneity in Irrigation Water Use with Remote Sensing and in Situ Monitoring. Environmental Research Letters 14:024004.
1031 1032 1033	Foster, T., T. Mieno, and N. Brozović, 2020. Satellite-Based Monitoring of Irrigation Water Use: Assessing Measurement Errors and Their Implications for Agricultural Water Management Policy. Water Resources Research 56:e2020WR028378.
1034 1035	Gage, A. and A. Milman, 2020. Groundwater Plans in the United States: Regulatory Frameworks and Management Goals. Groundwater. doi:10.1111/gwat.13050.
1036 1037 1038	Gao, Z., L. Zhang, X. Zhang, L. Cheng, N. Potter, T. Cowan, and W. Cai, 2016. Long-Term Streamflow Trends in the Middle Reaches of the Yellow River Basin: Detecting Drivers of Change. Hydrological Processes 30:1315–1329.
1039 1040 1041	Gardner, M.A., C.G. Morton, J.L. Huntington, R.G. Niswonger, and W.R. Henson, 2018. Input Data Processing Tools for the Integrated Hydrologic Model GSFLOW. Environmental Modelling & Software 109:41–53.
1042 1043 1044	Gleeson, T., W.M. Alley, D.M. Allen, M.A. Sophocleous, Y. Zhou, M. Taniguchi, and J. VanderSteen, 2012. Towards Sustainable Groundwater Use: Setting Long-Term Goals, Backcasting, and Managing Adaptively. Ground Water 50:19–26.
1045 1046 1047	Gleeson, T., M. Cuthbert, G. Ferguson, and D. Perrone, 2020. Global Groundwater Sustainability, Resources, and Systems in the Anthropocene. Annual Review of Earth and Planetary Sciences 48:null.
1048 1049 1050	Gleeson, T. and B. Richter, 2018. How Much Groundwater Can We Pump and Protect Environmental Flows through Time? Presumptive Standards for Conjunctive Management of Aquifers and Rivers. River Research and Applications 34:83–92.
1051 1052 1053 1054 1055 1056	Gleeson, T., L. Wang-Erlandsson, M. Porkka, S.C. Zipper, F. Jaramillo, D. Gerten, I. Fetzer, S.E. Cornell, L. Piemontese, L.J. Gordon, J. Rockström, T. Oki, M. Sivapalan, Y. Wada, K.A. Brauman, M. Flörke, M.F.P. Bierkens, B. Lehner, P. Keys, M. Kummu, T. Wagener, S. Dadson, T.J. Troy, W. Steffen, M. Falkenmark, and J.S. Famiglietti, 2020. Illuminating Water Cycle Modifications and Earth System Resilience in the Anthropocene. Water Resources Research 56:e2019WR024957.
1057 1058	Glover, R.E. and G.G. Balmer, 1954. River Depletion Resulting from Pumping a Well near a River. Eos, Transactions American Geophysical Union 35:468–470.
1059 1060	de Graaf, I.E.M., T. Gleeson, L.P.H. (Rens) van Beek, E.H. Sutanudjaja, and M.F.P. Bierkens, 2019. Environmental Flow Limits to Global Groundwater Pumping. Nature 574:90–94.

- Granger, C.W., 1969. Investigating Causal Relations by Econometric Models and Cross-Spectral Methods. Econometrica: Journal of the Econometric Society:424–438.
- Hantush, M.S., 1965. Wells near Streams with Semipervious Beds. Journal of Geophysical Research 70:2829–2838.
- Harsha, J., 2016. Conjunctive Use of Surface and Ground Water in India: Need to Revisit the Strategy. Geological Society of India 2016 Conference on Integrated and Sustainable Water Management: Science and Technology, pp. 145–153.
- Hill, M.C., 2006. The Practical Use of Simplicity in Developing Ground Water Models.
 Groundwater 44:775–781.
- Hill, M.C. and C.R. Tiedeman, 2006. Effective Groundwater Model Calibration: With Analysis
 of Data, Sensitivities, Predictions, and Uncertainty. John Wiley & Sons.
- Hill, M.C., G.P. Lennon, G.A. Brown, C.S. Hebson, and S.J. Rheaume, 1992. Geohydrology of,
 and Simulation of Ground-Water Flow in, the Valley-Fill Deposits in the Ramapo River
 Valley, New Jersey. U.S. Geological Survey, West Trenton, NJ.
- Holtschlag, D.J., 2019. Basin, Climatic, and Irrigation Factors Associated with Median Summer
 Water Yields for Streams in Southwestern Michigan, 1945-2015. U.S. Geological
 Survey. doi:10.3133/sir20185071.
- Hu, Y., C.J. Quinn, X. Cai, and N.W. Garfinkle, 2017. Combining Human and Machine
 Intelligence to Derive Agents' Behavioral Rules for Groundwater Irrigation. Advances in
 Water Resources 109:29–40.
- Huang, C.-S., T. Yang, and H.-D. Yeh, 2018. Review of Analytical Models to Stream Depletion
 Induced by Pumping: Guide to Model Selection. Journal of Hydrology 561:277–285.
- Huggins, X., T. Gleeson, H. Eckstrand, and B. Kerr, 2018. Streamflow Depletion Modeling:
 Methods for an Adaptable and Conjunctive Water Management Decision Support Tool.
 JAWRA Journal of the American Water Resources Association 54:1024–1038.
- Hunt, B., 1999. Unsteady Stream Depletion from Ground Water Pumping. Ground Water 37:98–
 102.
- Hunt, B., 2003. Unsteady Stream Depletion When Pumping from Semiconfined Aquifer. Journal
 of Hydrologic Engineering 8:12–19.
- Hunt, B., 2014. Review of Stream Depletion Solutions, Behavior, and Calculations. Journal of
 Hydrologic Engineering 19:167–178.
- Hunt, R.J., M.N. Fienen, and J.T. White, 2020. Revisiting "An Exercise in Groundwater Model

1093 1094	Calibration and Prediction" After 30 Years: Insights and New Directions. Groundwater 58:168–182.
1095 1096	Hunt, B., J. Weir, and B. Clausen, 2001. A Stream Depletion Field Experiment. Ground Water 39:283–289.
1097 1098 1099 1100	Hwang, HT., YJ. Park, S.K. Frey, M.V. Callaghan, S.J. Berg, D.R. Lapen, and E.A. Sudicky, 2019. Efficient Numerical Incorporation of Water Management Operations in Integrated Hydrosystem Models: Application to Tile Drainage and Reservoir Operating Systems. Journal of Hydrology 575:1253–1266.
1101 1102 1103	Idaho Water Resource Board, 2019. Restoring the Eastern Snake Plain Aquifer. https://idwr.idaho.gov/files/iwrb/2019/20191210-ESPA-CAMP-Progess-Report-Final.pdf.
1104 1105	Jenkins, C.T., 1968. Techniques for Computing Rate and Volume of Stream Depletion by Wells. Ground Water 6:37–46.
1106 1107 1108	Jenkins, C.T. and O.J. Taylor, 1972. Stream Depletion Factors, Arkansas River Valley, Southeastern Colorado; A Basis for Evaluating Plans for Conjunctive Use of Ground and Surface Water. U.S. Geological Survey.
1109 1110 1111	Juracek, K.E., 2015. Streamflow Characteristics and Trends at Selected Streamgages in Southwest and South-Central Kansas. USGS Numbered Series, U.S. Geological Survey, Reston, VA.
1112 1113	Kallis, G. and D. Butler, 2001. The EU Water Framework Directive: Measures and Implications. Water Policy 3:125–142.
1114 1115 1116	Karpatne, A., I. Ebert-Uphoff, S. Ravela, H.A. Babaie, and V. Kumar, 2019. Machine Learning for the Geosciences: Challenges and Opportunities. IEEE Transactions on Knowledge and Data Engineering 31:1544–1554.
1117 1118 1119 1120	KDA-DWR, 2019. Formal Response to Feb 22, 2019 LEMA Proposal. Kansas Department of Agriculture-Division of Water Resources. https://agriculture.ks.gov/docs/default-source/dwr-water-appropriation-documents/2019-07-30formalresponsetofeb2019lema_request.pdf?sfvrsn=e5d688c1_0.
1121 1122 1123	Kelly, B.P. and P.H. Rydlund, Jr., 2006. Water-Quality Changes Caused by Riverbank Filtration Between the Missouri River and Three Pumping Wells of the Independence, Missouri, Well Field 2003-05. US Geological Survey. https://pubs.usgs.gov/sir/2006/5174/.
1124 1125	Kendy, E. and J.D. Bredehoeft, 2006. Transient Effects of Groundwater Pumping and Surface-Water-Irrigation Returns on Streamflow. Water Resources Research 42:W08415.

1126 1127 1128	Kim, J., T. Hwang, C.L. Schaaf, D.A. Orwig, E. Boose, and J.W. Munger, 2017. Increased Water Yield Due to the Hemlock Woolly Adelgid Infestation in New England. Geophysical Research Letters 44:2016GL072327.
1129 1130 1131	Kniffin, M., K.R. Bradbury, M. Fienen, and K. Genskow, 2020. Groundwater Model Simulations of Stakeholder-Identified Scenarios in a High-Conflict Irrigated Area. Groundwater. doi:10.1111/gwat.12989.
1132 1133 1134 1135	Knowling, M.J., J.T. White, G.W. McDonald, JH. Kim, C.R. Moore, and B. Hemmings, 2020. Disentangling Environmental and Economic Contributions to Hydro-Economic Model Output Uncertainty: An Example in the Context of Land-Use Change Impact Assessment. Environmental Modelling & Software 127:104653.
1136 1137 1138	Knowling, M.J., J.T. White, and C.R. Moore, 2019. Role of Model Parameterization in Risk-Based Decision Support: An Empirical Exploration. Advances in Water Resources 128:59–73.
1139 1140 1141 1142 1143	Kollet, S., M. Sulis, R.M. Maxwell, C. Paniconi, M. Putti, G. Bertoldi, E.T. Coon, E. Cordano, S. Endrizzi, E. Kikinzon, E. Mouche, C. Mügler, YJ. Park, J.C. Refsgaard, S. Stisen, and E. Sudicky, 2017. The Integrated Hydrologic Model Intercomparison Project, IH-MIP2: A Second Set of Benchmark Results to Diagnose Integrated Hydrology and Feedbacks. Water Resources Research 53:867–890.
1144 1145 1146	Kollet, S.J. and V.A. Zlotnik, 2003. Stream Depletion Predictions Using Pumping Test Data from a Heterogeneous Stream–Aquifer System (a Case Study from the Great Plains, USA). Journal of Hydrology 281:96–114.
1147 1148 1149	Konar, M., M. Garcia, M.R. Sanderson, D.J. Yu, and M. Sivapalan, 2019. Expanding the Scope and Foundation of Sociohydrology as the Science of Coupled Human-Water Systems. Water Resources Research 55:874–887.
1150 1151	Konikow, L.F. and J.D. Bredehoeft, 1992. Ground-Water Models Cannot Be Validated. Advances in Water Resources 15:75–83.
1152 1153	Konikow, L.F. and S.A. Leake, 2014. Depletion and Capture: Revisiting "The Source of Water Derived from Wells". Groundwater 52:100–111.
1154 1155 1156	Korus, J.T., W.P. Fraundorfer, T.E. Gilmore, and K. Karnik, 2020. Transient Streambed Hydraulic Conductivity in Channel and Bar Environments, Loup River, Nebraska. Hydrological Processes 34:3061–3077.
1157 1158 1159	Korus, J.T., T.E. Gilmore, M.M. Waszgis, and A.R. Mittelstet, 2018. Unit-Bar Migration and Bar-Trough Deposition: Impacts on Hydraulic Conductivity and Grain Size Heterogeneity in a Sandy Streambed. Hydrogeology Journal 26:553–564.

- 1160 Kraft, G.J., K. Clancy, D.J. Mechenich, and J. Haucke, 2012. Irrigation Effects in the Northern 1161 Lake States: Wisconsin Central Sands Revisited. Groundwater 50:308–318.
- 1162 Kratzert, F., D. Klotz, M. Herrnegger, A.K. Sampson, S. Hochreiter, and G.S. Nearing, 2019.
- Toward Improved Predictions in Ungauged Basins: Exploiting the Power of Machine
- Learning. Water Resources Research 55:11344–11354.
- 1165 Kratzert, F., D. Klotz, G. Shalev, G. Klambauer, S. Hochreiter, and G. Nearing, 2019. Towards
- Learning Universal, Regional, and Local Hydrological Behaviors via Machine Learning
- Applied to Large-Sample Datasets. Hydrology and Earth System Sciences 23:5089–5110.
- Kustu, M.D., Y. Fan, and A. Robock, 2010. Large-Scale Water Cycle Perturbation Due to
- 1169 Irrigation Pumping in the US High Plains: A Synthesis of Observed Streamflow Changes.
- 1170 Journal of Hydrology 390:222–244.
- Larsen, L.G. and C. Woelfle-Erskine, 2018. Groundwater Is Key to Salmonid Persistence and
- 1172 Recruitment in Intermittent Mediterranean-Climate Streams. Water Resources Research
- 1173 54:8909–8930.
- Leaf, A.T., 2017. Using Models to Identify the Best Data: An Example from Northern
- 1175 Wisconsin. Groundwater 55:641–645.
- 1176 Leaf, A.T., M.N. Fienen, R.J. Hunt, and C.A. Buchwald, 2015. Groundwater/Surface-Water
- 1177 Interactions in the Bad River Watershed, Wisconsin. USGS Numbered Series, U.S.
- 1178 Geological Survey, Reston, VA.
- Leake, S.A., H.W. Reeves, and J.E. Dickinson, 2010. A New Capture Fraction Method to Map
- How Pumpage Affects Surface Water Flow. Groundwater 48:690–700.
- 1181 Lee, H., M.-H. Koo, and Y. Kim, 2017. Impacts of Seasonal Pumping on Stream-Aquifer
- 1182 Interactions in Miryang, Korea. Groundwater 55:906–916.
- Lee, H., M.-H. Koo, and S. Oh, 2019. Modeling Stream-Aquifer Interactions Under Seasonal
- Groundwater Pumping and Managed Aquifer Recharge. Groundwater 57:216–225.
- Levy, M.C., A.V. Lopes, A. Cohn, L.G. Larsen, and S.E. Thompson, 2018. Land Use Change
- Increases Streamflow Across the Arc of Deforestation in Brazil. Geophysical Research
- 1187 Letters 45:3520–3530.
- 1188 Li, Q., T. Gleeson, S.C. Zipper, and B. Kerr, 2021. Too Many Streams and Not Enough Time or
- Money? Analytical Depletion Functions for Streamflow Depletion Estimates.
- 1190 Groundwater. doi:10.1111/gwat.13124.
- 1191 Li, Q., S.C. Zipper, and T. Gleeson, 2020. Streamflow Depletion from Groundwater Pumping in
- 1192 Contrasting Hydrogeological Landscapes: Evaluation and Sensitivity of a New

1193	Management Tool. Journal of Hydrology 590:125568.
1194 1195 1196 1197	Liu, X., W. Liu, H. Yang, Q. Tang, M. Flörke, Y. Masaki, H. Müller Schmied, S. Ostberg, Y. Pokhrel, Y. Satoh, and Y. Wada, 2019. Multimodel Assessments of Human and Climate Impacts on Mean Annual Streamflow in China. Hydrology and Earth System Sciences 23:1245–1261.
1198 1199 1200	Lowndes, J.S.S., B.D. Best, C. Scarborough, J.C. Afflerbach, M.R. Frazier, C.C. O'Hara, N. Jiang, and B.S. Halpern, 2017. Our Path to Better Science in Less Time Using Open Data Science Tools. Nature Ecology & Evolution 1:0160.
1201 1202 1203	Lucas, M.C., N. Kublik, D.B.B. Rodrigues, A.A. Meira Neto, A. Almagro, D. de C.D. Melo, S.C. Zipper, and P.T.S. Oliveira, 2021. Significant Baseflow Reduction in the Sao Francisco River Basin. Water 13:2.
1204 1205 1206	Majumdar, S., R. Smith, J.J. Butler, and V. Lakshmi, 2020. Groundwater Withdrawal Prediction Using Integrated Multitemporal Remote Sensing Data Sets and Machine Learning. Water Resources Research 56:e2020WR028059.
1207 1208 1209 1210	Malek, K., C. Stöckle, K. Chinnayakanahalli, R. Nelson, M. Liu, K. Rajagopalan, M. Barik, and J.C. Adam, 2017. VIC–CropSyst-v2: A Regional-Scale Modeling Platform to Simulate the Nexus of Climate, Hydrology, Cropping Systems, and Human Decisions. Geoscientific Model Development 10:3059–3084.
1211 1212 1213 1214 1215	Markstrom, S.L., R.G. Niswonger, R.S. Regan, D.E. Prudic, and P.M. Barlow, 2008. GSFLOW—Coupled Ground-Water and Surface-Water Flow Model Based on the Integration of the Precipitation-Runoff Modeling System (PRMS) and the Modular Ground-Water Flow Model (MODFLOW-2005). US Geological Survey Techniques and Methods 6–D1. Reston VA. https://pubs.usgs.gov/tm/tm6d1/.
1216 1217	McMillan, H., 2020. Linking Hydrologic Signatures to Hydrologic Processes: A Review. Hydrological Processes 34:1393–1409.
1218 1219	Mehl, S. and M.C. Hill, 2010. Grid-Size Dependence of Cauchy Boundary Conditions Used to Simulate Stream–Aquifer Interactions. Advances in Water Resources 33:430–442.
1220 1221	Michigan Water Use Advisory Council, 2020. Michigan Water Use Advisory Council 2020 Report. Michigan Department of Environment, Great Lakes, and Energy, Lansing, MI.
1222 1223	Miller, C.D., D. Durnford, M.R. Halstead, J. Altenhofen, and V. Flory, 2007. Stream Depletion in Alluvial Valleys Using the SDF Semianalytical Model. Groundwater 45:506–514.
1224 1225 1226	Milly, P.C.D., J. Betancourt, M. Falkenmark, R.M. Hirsch, Z.W. Kundzewicz, D.P. Lettenmaier, and R.J. Stouffer, 2008. Stationarity Is Dead: Whither Water Management? Science 319:573–574.

1227 1228	Moore, C. and J. Doherty, 2006. The Cost of Uniqueness in Groundwater Model Calibration. Advances in Water Resources 29:605–623.
1229 1230 1231	Morway, E.D., R.G. Niswonger, and E. Triana, 2016. Toward Improved Simulation of River Operations through Integration with a Hydrologic Model. Environmental Modelling & Software 82:255–274.
1232 1233 1234	Munafò, M.R., B.A. Nosek, D.V.M. Bishop, K.S. Button, C.D. Chambers, N. Percie du Sert, U. Simonsohn, EJ. Wagenmakers, J.J. Ware, and J.P.A. Ioannidis, 2017. A Manifesto for Reproducible Science. Nature Human Behaviour 1:0021.
1235 1236 1237 1238	Naz, B.S., W. Kurtz, C. Montzka, W. Sharples, K. Goergen, J. Keune, H. Gao, A. Springer, HJ. Hendricks Franssen, and S. Kollet, 2019. Improving Soil Moisture and Runoff Simulations at 3km over Europe Using Land Surface Data Assimilation. Hydrology and Earth System Sciences 23:277–301.
1239 1240 1241	Nearing, G.S., F. Kratzert, A.K. Sampson, C.S. Pelissier, D. Klotz, J.M. Frame, C. Prieto, and H.V. Gupta, 2020. What Role Does Hydrological Science Play in the Age of Machine Learning? Water Resources Research:e2020WR028091.
1242 1243	Neupauer, R.M. and S.A. Griebling, 2012. Adjoint Simulation of Stream Depletion Due to Aquifer Pumping. Ground Water 50:746–753.
1244 1245 1246	Neupauer, R.M., G. Lackey, and J. Pitlick, 2021. Exaggerated Stream Depletion in Streams with Spatiotemporally Varying Streambed Conductance. Journal of Hydrologic Engineering 26:04020066.
1247 1248 1249 1250	Ng, GH.C., A.D. Wickert, L.D. Somers, L. Saberi, C. Cronkite-Ratcliff, R.G. Niswonger, and J.M. McKenzie, 2018. GSFLOW–GRASS v1.0.0: GIS-Enabled Hydrologic Modeling of Coupled Groundwater–Surface-Water Systems. Geoscientific Model Development 11:4755–4777.
1251 1252	Niswonger, R.G., 2020. An Agricultural Water Use Package for MODFLOW and GSFLOW. Environmental Modelling & Software 125:104617.
1253 1254 1255	Niswonger, R.G., E.D. Morway, E. Triana, and J.L. Huntington, 2017. Managed Aquifer Recharge through Off-Season Irrigation in Agricultural Regions. Water Resources Research 53:6970–6992.
1256 1257 1258	O'Keeffe, J., S. Moulds, E. Bergin, N. Brozović, A. Mijic, and W. Buytaert, 2018. Including Farmer Irrigation Behavior in a Sociohydrological Modeling Framework With Application in North India. Water Resources Research 54:4849–4866.
1259 1260	Ombadi, M., P. Nguyen, S. Sorooshian, and K. Hsu, 2020. Evaluation of Methods for Causal Discovery in Hydrometeorological Systems. Water Resources Research

1261	56:e2020WR027251.
1262 1263 1264	Opdam, P., J.I. Nassauer, Z. Wang, C. Albert, G. Bentrup, JC. Castella, C. McAlpine, J. Liu, S. Sheppard, and S. Swaffield, 2013. Science for Action at the Local Landscape Scale. Landscape Ecology 28:1439–1445.
1265 1266 1267	Owen, D., A. Cantor, N.G. Nylen, T. Harter, and M. Kiparsky, 2019. California Groundwater Management, Science-Policy Interfaces, and the Legacies of Artificial Legal Distinctions. Environmental Research Letters 14:045016.
1268 1269 1270	Paredes-Arquiola, J., J. Andreu-Álvarez, M. Martín-Monerris, and A. Solera, 2010. Water Quantity and Quality Models Applied to the Jucar River Basin, Spain. Water Resources Management 24:2759–2779.
1271 1272 1273	Pathiraja, S., H. Moradkhani, L. Marshall, A. Sharma, and G. Geenens, 2018. Data-Driven Model Uncertainty Estimation in Hydrologic Data Assimilation. Water Resources Research 54:1252–1280.
1274 1275 1276	Pedro-Monzonís, M., A. Solera, J. Ferrer, J. Andreu, and T. Estrela, 2016. Water Accounting for Stressed River Basins Based on Water Resources Management Models. Science of The Total Environment 565:181–190.
1277 1278 1279	Penny, G., V. Srinivasan, R. Apoorva, K. Jeremiah, J. Peschel, S. Young, and S. Thompson, 2020. A Process-Based Approach to Attribution of Historical Streamflow Decline in a Data-Scarce and Human-Dominated Watershed. Hydrological Processes 34:1981–1995.
1280 1281 1282	Perkin, J.S., K.B. Gido, J.A. Falke, K.D. Fausch, H. Crockett, E.R. Johnson, and J. Sanderson, 2017. Groundwater Declines Are Linked to Changes in Great Plains Stream Fish Assemblages. Proceedings of the National Academy of Sciences 114:7373–7378.
1283 1284 1285	Pianosi, F., K. Beven, J. Freer, J.W. Hall, J. Rougier, D.B. Stephenson, and T. Wagener, 2016. Sensitivity Analysis of Environmental Models: A Systematic Review with Practical Workflow. Environmental Modelling & Software 79:214–232.
1286 1287 1288 1289	Piazzi, G., G. Thirel, C. Perrin, and O. Delaigue, 2021. Sequential Data Assimilation for Streamflow Forecasting: Assessing the Sensitivity to Uncertainties and Updated Variables of a Conceptual Hydrological Model at Basin Scale. Water Resources Research 57. doi:10.1029/2020WR028390.
1290 1291	Prudic, D.E., R.G. Niswonger, and R.W. Plume, 2006. Trends in Streamflow on the Humboldt River between Elko and Imlay, Nevada, 1950–99. U.S. Geological Survey, Reston VA.
1292 1293 1294	Rassam, D., G. Walker, and B. Barnett, 2008. Recommendations for Modelling Surface-Groundwater Interactions Based on Lessons Learnt from the Murray-Darling Basin Sustainable Yields Project. CSIRO: Water for a Healthy Country Flagship.

1295	https://doi.org/10.4225/08/585ac69315dba. Accessed 18 Nov 2020.
1296 1297	Razavi, S., B.A. Tolson, and D.H. Burn, 2012. Review of Surrogate Modeling in Water Resources. Water Resources Research 48. doi:10.1029/2011WR011527.
1298 1299 1300 1301	Read, J.S., X. Jia, J. Willard, A.P. Appling, J.A. Zwart, S.K. Oliver, A. Karpatne, G.J.A. Hansen, P.C. Hanson, W. Watkins, M. Steinbach, and V. Kumar, 2019. Process-Guided Deep Learning Predictions of Lake Water Temperature. Water Resources Research 55:9173–9190.
1302 1303	Reed, M.S., 2008. Stakeholder Participation for Environmental Management: A Literature Review. Biological Conservation 141:2417–2431.
1304 1305 1306	Reeves, H.W., D.A. Hamilton, P.W. Seelbach, and A.J. Asher, 2009. Ground-Water-Withdrawal Component of the Michigan Water-Withdrawal Screening Tool. U.S. Geological Survey, Reston VA.
1307 1308 1309	Reichert, J.M., M.F. Rodrigues, J.J.Z. Peláez, R. Lanza, J.P.G. Minella, J.G. Arnold, and R.B.L. Cavalcante, 2017. Water Balance in Paired Watersheds with Eucalyptus and Degraded Grassland in Pampa Biome. Agricultural and Forest Meteorology 237–238:282–295.
1310 1311	Rissman, A.R. and C.B. Wardropper, 2020. Adapting Conservation Policy and Administration to Nonstationary Conditions. Society & Natural Resources 0:1–14.
1312 1313 1314	Robinson, S.C., 2020. Well-Induced Stream Depletion and Groundwater Return Flow: Estimating Impact Schedules with a Finite-Difference Spreadsheet. Journal of Water Resources Planning and Management 146:06020009.
1315 1316 1317	Rohde, M.M., R. Froend, and J. Howard, 2017. A Global Synthesis of Managing Groundwater Dependent Ecosystems Under Sustainable Groundwater Policy. Groundwater 55:293–301.
1318 1319 1320 1321	Rohde, M.M., S. Matsumoto, J. Howard, S. Liu, L. Riege, and E.J. Remson, 2018. Groundwater Dependent Ecosystems under the Sustainable Groundwater Management Act: Guidance for Preparing Groundwater Sustainability Plans. The Nature Conservancy, San Francisco CA.
1322 1323	Ross, A., 2018. Speeding the Transition towards Integrated Groundwater and Surface Water Management in Australia. Journal of Hydrology 567:e1–e10.
1324 1325 1326	Rossman, N.R. and V.A. Zlotnik, 2013. Review: Regional Groundwater Flow Modeling in Heavily Irrigated Basins of Selected States in the Western United States. Hydrogeology Journal 21:1173–1192.
1327	Rouhi Rad, M., E.M.K. Haacker, V. Sharda, S. Nozari, Z. Xiang, A. Araya, V. Uddameri, J.F.

1328 1329 1330	Suter, and P. Gowda, 2020. MOD\$\$AT: A Hydro-Economic Modeling Framework for Aquifer Management in Irrigated Agricultural Regions. Agricultural Water Management 238:106194.
1331 1332	RRCA, 2003. Republican River Compact Administration Ground Water Model. http://www.republicanrivercompact.org/.
1333 1334 1335 1336 1337	Runge, J., S. Bathiany, E. Bollt, G. Camps-Valls, D. Coumou, E. Deyle, C. Glymour, M. Kretschmer, M.D. Mahecha, J. Muñoz-Marí, E.H. van Nes, J. Peters, R. Quax, M. Reichstein, M. Scheffer, B. Schölkopf, P. Spirtes, G. Sugihara, J. Sun, K. Zhang, and J. Zscheischler, 2019. Inferring Causation from Time Series in Earth System Sciences. Nature Communications 10:2553.
1338 1339 1340	Ruswick, F., J. Allan, D. Hamilton, and P. Seelbach, 2010. The Michigan Water Withdrawal Assessment Process: Science and Collaboration in Sustaining Renewable Natural Resources. Renewable Resources Journal 26:13–18.
1341 1342 1343	Sahoo, S., T.A. Russo, J. Elliott, and I. Foster, 2017. Machine Learning Algorithms for Modeling Groundwater Level Changes in Agricultural Regions of the U.S. Water Resources Research 53:3878–3895.
1344 1345	Saltelli, A., 2019. A Short Comment on Statistical versus Mathematical Modelling. Nature Communications 10:3870.
1346 1347 1348	Saltelli, A., K. Aleksankina, W. Becker, P. Fennell, F. Ferretti, N. Holst, S. Li, and Q. Wu, 2019. Why so Many Published Sensitivity Analyses Are False: A Systematic Review of Sensitivity Analysis Practices. Environmental Modelling & Software 114:29–39.
1349 1350 1351 1352	Saltelli, A., L. Benini, S. Funtowicz, M. Giampietro, M. Kaiser, E. Reinert, and J.P. van der Sluijs, 2020. The Technique Is Never Neutral. How Methodological Choices Condition the Generation of Narratives for Sustainability. Environmental Science & Policy 106:87–98.
1353 1354	Schmid, W. and R.T. Hanson, 2009. The Farm Process Version 2 (FMP2) for MODFLOW-2005— Modifications and Upgrades to FMP1. U.S. Geological Survey, Reston VA.
1355 1356 1357	Schreiner-McGraw, A.P. and H. Ajami, 2020. Impact of Uncertainty in Precipitation Forcing Datasets on the Hydrologic Budget of an Integrated Hydrologic Model in Mountainous Terrain. Water Resources Research:e2020WR027639.
1358 1359	Shen, C., 2018. A Transdisciplinary Review of Deep Learning Research and Its Relevance for Water Resources Scientists. Water Resources Research 54:8558–8593.
1360 1361	Singh, S.K., 2009. Flow Depletion Induced by Pumping Well from Stream Perpendicularly Intersecting Impermeable/Recharge Boundary, Journal of Irrigation and Drainage

1362	Engineering 135:499–504.
1363 1364	Srinivasan, V. and S. Kulkarni, 2014. Examining the Emerging Role of Groundwater in Water Inequity in India. Water International 39:172–186.
1365 1366	Srinivasan, V., M. Sanderson, M. Garcia, M. Konar, G. Blöschl, and M. Sivapalan, 2017. Prediction in a Socio-Hydrological World. Hydrological Sciences Journal 62:338–345.
1367 1368 1369	Stagge, J.H., D.E. Rosenberg, A.M. Abdallah, H. Akbar, N.A. Attallah, and R. James, 2019. Assessing Data Availability and Research Reproducibility in Hydrology and Water Resources. Scientific Data 6:190030.
1370 1371	Starn, J.J. and K. Belitz, 2018. Regionalization of Groundwater Residence Time Using Metamodeling. Water Resources Research. doi:10.1029/2017WR021531.
1372 1373 1374	Steinman, A.D., J.R. Nicholas, P.W. Seelbach, J.W. Allan, and F. Ruswick, 2011. Science as a Fundamental Framework for Shaping Policy Discussions Regarding the Use of Groundwater in the State of Michigan: A Case Study. Water Policy 13:69–86.
1375 1376 1377	Stisen, S., J. Koch, T.O. Sonnenborg, J.C. Refsgaard, S. Bircher, R. Ringgaard, and K.H. Jensen 2018. Moving beyond Run-off Calibration—Multivariable Optimization of a Surface—Subsurface—Atmosphere Model. Hydrological Processes 32:2654–2668.
1378 1379 1380 1381 1382	 Taylor, R.G., B. Scanlon, P. Döll, M. Rodell, R. van Beek, Y. Wada, L. Longuevergne, M. Leblanc, J.S. Famiglietti, M. Edmunds, L. Konikow, T.R. Green, J. Chen, M. Taniguchi, M.F.P. Bierkens, A. MacDonald, Y. Fan, R.M. Maxwell, Y. Yechieli, J.J. Gurdak, D.M. Allen, M. Shamsudduha, K. Hiscock, P.JF. Yeh, I. Holman, and H. Treidel, 2013. Ground Water and Climate Change. Nature Climate Change 3:322–329.
1383 1384	Theis, C.V., 1941. The Effect of a Well on the Flow of a Nearby Stream. Eos, Transactions American Geophysical Union 22:734–738.
1385 1386 1387	Tolley, D., L. Foglia, and T. Harter, 2019. Sensitivity Analysis and Calibration of an Integrated Hydrologic Model in an Irrigated Agricultural Basin with a Groundwater-Dependent Ecosystem. Water Resources Research. doi:10.1029/2018WR024209.
1388 1389	Traylor, J.P. and V.A. Zlotnik, 2016. Analytical Modeling of Irrigation and Land Use Effects on Streamflow in Semi-Arid Conditions. Journal of Hydrology 533:591–602.
1390 1391 1392	Wahl, K.L. and R.L. Tortorelli, 1997. Changes in Flow in the Beaver-North Canadian River Basin Upstream from Canton Lake, Western Oklahoma. US Department of the Interior. U.S. Geological Survey. https://pubs.usgs.gov/wri/wri964304/.
1393 1394	Walker, G., Q.J. Wang, A.C. Horne, R. Evans, and S. Richardson, 2020a. Estimating Groundwater-River Connectivity Factor for Quantifying Changes in Irrigation Return

1395	Flows in the Murray–Darling Basin. Australasian Journal of Water Resources:1–18.
1396 1397 1398	Walker, G.R., Q.J. Wang, A. Horne, R. Evans, and S. Richardson, 2020b. Potential Cumulative Impacts on River Flow Volume from Increased Groundwater Extraction under the Murray-Darling Basin Plan. Australasian Journal of Water Resources 0:1–16.
1399 1400	Wardropper, C.B., S. Gillon, and A.R. Rissman, 2017. Uncertain Monitoring and Modeling in a Watershed Nonpoint Pollution Program. Land Use Policy 67:690–701.
1401	Water Sustainability Act, 2014. SBC 2014 c 15. https://canlii.ca/t/54qx7. Accessed 17 Jan 2021.
1402 1403 1404 1405	Wei, X., R.T. Bailey, R.M. Records, T.C. Wible, and M. Arabi, 2019. Comprehensive Simulation of Nitrate Transport in Coupled Surface-Subsurface Hydrologic Systems Using the Linked SWAT-MODFLOW-RT3D Model. Environmental Modelling & Software 122:104242.
1406 1407	White, J.T., 2017. Forecast First: An Argument for Groundwater Modeling in Reverse. Groundwater 55:660–664.
1408 1409 1410	White, J.T., L.K. Foster, and M.N. Fienen, 2021. Extending the Capture Map Concept to Estimate Discrete and Risk-Based Streamflow Depletion Potential. Groundwater 59:571–580.
1411 1412 1413 1414	White, J.T., B. Hemmings, M.N. Fienen, and M.J. Knowling, 2021. Towards Improved Environmental Modeling Outcomes: Enabling Low-Cost Access to High-Dimensional, Geostatistical-Based Decision-Support Analyses. Environmental Modelling & Software 139:105022.
1415 1416 1417	White, J.T., M.N. Fienen, P.M. Barlow, and D.E. Welter, 2018. A Tool for Efficient, Model-Independent Management Optimization under Uncertainty. Environmental Modelling & Software 100:213–221.
1418 1419	White, J.T., M.N. Fienen, and J.E. Doherty, 2016. A Python Framework for Environmental Model Uncertainty Analysis. Environmental Modelling & Software 85:217–228.
1420 1421 1422 1423 1424 1425	Wilkinson, M.D., M. Dumontier, Ij.J. Aalbersberg, G. Appleton, M. Axton, A. Baak, N. Blomberg, JW. Boiten, L.B. da S. Santos, P.E. Bourne, J. Bouwman, A.J. Brookes, T. Clark, M. Crosas, I. Dillo, O. Dumon, S. Edmunds, C.T. Evelo, R. Finkers, A. Gonzalez-Beltran, A.J.G. Gray, P. Groth, C. Goble, J.S. Grethe, J. Heringa, P.A.C. 't Hoen, R. Hooft, T. Kuhn, R. Kok, J. Kok, S.J. Lusher, M.E. Martone, A. Mons, A.L. Packer, B. Persson, P. Rocca-Serra, M. Roos, R. van Schaik, SA. Sansone, E. Schultes, T.
1426 1427 1428	Sengstag, T. Slater, G. Strawn, M.A. Swertz, M. Thompson, J. van der Lei, E. van Mulligen, J. Velterop, A. Waagmeester, P. Wittenburg, K. Wolstencroft, J. Zhao, and B. Mons, 2016. The FAIR Guiding Principles for Scientific Data Management and

1429	Stewardship. Scientific Data 3:160018.
1430 1431 1432	Woolfenden, L.R. and T. Nishikawa, 2014. Simulation of Groundwater and Surface-Water Resources of the Santa Rosa Plain Watershed, Sonoma County, California. US Geological Survey Scientific Investigations Report 2014–5052.
1433 1434 1435	Worland, S.C., W.H. Farmer, and J.E. Kiang, 2018. Improving Predictions of Hydrological Low Flow Indices in Ungaged Basins Using Machine Learning. Environmental Modelling & Software 101:169–182.
1436 1437 1438 1439	Yarnell, S.M., E.D. Stein, J.A. Webb, T. Grantham, R.A. Lusardi, J. Zimmerman, R.A. Peek, B.A. Lane, J. Howard, and S. Sandoval-Solis, 2020. A Functional Flows Approach to Selecting Ecologically Relevant Flow Metrics for Environmental Flow Applications. River Research and Applications 36:318–324.
1440 1441	Yeh, HD., YC. Chang, and V.A. Zlotnik, 2008. Stream Depletion Rate and Volume from Groundwater Pumping in Wedge-Shape Aquifers. Journal of Hydrology 349:501–511.
1442 1443 1444	Zhang, Q., J. Liu, V.P. Singh, X. Gu, and X. Chen, 2016. Evaluation of Impacts of Climate Change and Human Activities on Streamflow in the Poyang Lake Basin, China. Hydrological Processes 30:2562–2576.
1445 1446 1447	Zhao, J., S. Huang, Q. Huang, H. Wang, and G. Leng, 2018. Detecting the Dominant Cause of Streamflow Decline in the Loess Plateau of China Based Onthe Latest Budyko Equation Water 10:1277.
1448 1449 1450 1451 1452 1453	Zimmer, M.A., K.E. Kaiser, J.R. Blaszczak, S.C. Zipper, J.C. Hammond, K.M. Fritz, K.H. Costigan, J. Hosen, S.E. Godsey, G.H. Allen, S. Kampf, R.M. Burrows, C.A. Krabbenhoft, W. Dodds, R. Hale, J.D. Olden, M. Shanafield, A.G. DelVecchia, A.S. Ward, M.C. Mims, T. Datry, M.T. Bogan, K.S. Boersma, M.H. Busch, C.N. Jones, A.J. Burgin, and D.C. Allen, 2020. Zero or Not? Causes and Consequences of Zero-Flow Stream Gage Readings. WIREs Water:e1436.
1454 1455 1456 1457	Zipper, S.C., J.K. Carah, C. Dillis, T. Gleeson, B. Kerr, M.M. Rohde, J.K. Howard, and J.K.H. Zimmerman, 2019. Cannabis and Residential Groundwater Pumping Impacts on Streamflow and Ecosystems in Northern California. Environmental Research Communications 1:125005.
1458 1459 1460	Zipper, S.C., T. Dallemagne, T. Gleeson, T.C. Boerman, and A. Hartmann, 2018. Groundwater Pumping Impacts on Real Stream Networks: Testing the Performance of Simple Management Tools. Water Resources Research 54:5471–5486.
1461 1462	Zipper, S.C., T. Gleeson, B. Kerr, J.K. Howard, M.M. Rohde, J. Carah, and J. Zimmerman, 2019. Rapid and Accurate Estimates of Streamflow Depletion Caused by Groundwater

1463	Pumping Using Analytical Depletion Functions. Water Resources Research 55:5807–
1464	5829.
1465	Zipper, S.C., T. Gleeson, Q. Li, and B. Kerr, 2021. Comparing Streamflow Depletion Estimation
1466	Approaches in a Heavily-Stressed, Conjunctively-Managed Aquifer. Water Resources
1467	Research:e2020WR027591.
1468	Zipper, S.C., J.C. Hammond, M. Shanafield, M. Zimmer, T. Datry, C.N. Jones, K.E. Kaiser, S.E.
1469	Godsey, R.M. Burrows, J.R. Blaszczak, M.H. Busch, A.N. Price, K.S. Boersma, A.S.
1470	Ward, K. Costigan, G.H. Allen, C.A. Krabbenhoft, W.K. Dodds, M.C. Mims, J.D. Olden,
1471	S.K. Kampf, A.J. Burgin, and D.C. Allen, 2021. Pervasive Changes in Stream
1472	Intermittency across the United States. Environmental Research Letters 16:084033.
1473	Zipper, S.C., M. Motew, E.G. Booth, X. Chen, J. Qiu, C.J. Kucharik, S.R. Carpenter, and S.P.
1474	Loheide II, 2018. Continuous Separation of Land Use and Climate Effects on the Past
1475	and Future Water Balance. Journal of Hydrology 565:106–122.
1476	Zipper, S.C., M.E. Soylu, C.J. Kucharik, and S.P. Loheide II, 2017. Quantifying Indirect
1477	Groundwater-Mediated Effects of Urbanization on Agroecosystem Productivity Using
1478	MODFLOW-AgroIBIS (MAGI), a Complete Critical Zone Model. Ecological Modelling
1479	359:201–219.
1480	Zipper, S.C., K. Stack Whitney, J.M. Deines, K.M. Befus, U. Bhatia, S.J. Albers, J. Beecher, C.
1481	Brelsford, M. Garcia, T. Gleeson, F. O'Donnell, D. Resnik, and E. Schlager, 2019.
1482	Balancing Open Science and Data Privacy in the Water Sciences. Water Resources
1483	Research 55:5202–5211.
1484	Zlotnik, V.A., 2015. Analytical Methods for Assessment of Land-Use Change Effects on Stream
1485	Runoff. Journal of Hydrologic Engineering 20:06014009.
1486	Zlotnik, V.A. and D.M. Tartakovsky, 2008. Stream Depletion by Groundwater Pumping in
1487	Leaky Aquifers. Journal of Hydrologic Engineering 13:43–50.