Preprint published at EarthArxiv:
https://doi.org/10.31223/X54M0V
Indian Plate paleogeography, subduction, and horizontal
underthrusting below Tibet: paradoxes, controvercies,
and opportunities
DOUWE J.J. VAN HINSBERGEN
Department of Earth Sciences, Utrecht University, Princetonlaan 8A, 3584 CB
Utrecht, the Netherlands. d.j.j.vanhinsbergen@uu.nl
This is a non-peer reviewed preprint. This manuscript is submitted for publication in
NATIONAL SCIENCE REVIEW. Subsequent version of this manuscript may differ
slightly in content. Once accepted, the published version will be available through the
'peer-reviewed publication doi' on this website. Feel free to contact me with comments.
This is a second version, February 11, 2022. A first version (Feb 5) contained an
error in the plate circuit, and consequent estimates of convergence, which has been
corrected in version 2, including in Figures 1, 3, and 4.

25

Keywords

26 Collision, orogenesis, subduction, reconstruction, Himalaya, Tibet

27

28 Abstract

29 The India-Asia collision zone is the archetype to calibrate geological responses of 30 continent-continent collision, but hosts a paradox: there is no orogen-wide geological 31 record of oceanic subduction after initial collision around 60-55 Ma, yet thousands of 32 kilometers of post-collisional subduction occurred before arrival of unsubductable 33 continental lithosphere that currently horizontally underlies Tibet. I show that 34 kinematically restoring incipient horizontal underthrusting accurately predicts geologically 35 estimated diachronous slab break-off, unlocking the Miocene of Himalaya-Tibet as natural 36 laboratory for unsubductable lithosphere convergence. Additionally, three end-member 37 paleogeographic scenarios exist with different predictions for the nature of post-collisional 38 subducting lithosphere but each is defended and challenged based on similar data types. 39 Here, I attempt at breaking through this impasse by identifying how the three 40 paleogeographic scenario each challenge paradigms in geodynamics, orogenesis, 41 magmatism, or paleogeographic reconstruction and identify opportunities for 42 methodological advances in paleomagnetism, sediment provenance analysis, and 43 seismology to conclusively constrain Greater Indian paleogeography.

44

45 Introduction

With major continents being too buoyant to subduct – the reason why they can become billions of years old (1) – colliding continents are associated with subduction arrest, plate reorganization, and orogenesis (2), seaway closure, mountain building, and atmospheric barrier formation (3), and exchange and diversification of terrestrial biota (4). The orogen at the India-Asia continental collision zone is the archetype to calibrate the relationships between collision, orogenic architecture, history, and dynamics, resulting magmatism and mineralization, as well as climatic and biological responses (3, 53 5-8). But long-standing paradoxes and controversies in tectonic history have led to an
54 impasse, making using the full potential of the archetype difficult.

55 Geophysical imaging has revealed that Indian continental lithosphere has 56 horizontally underthrust the Tibetan upper plate (9-14). This is consistent with the 57 paradigm of unsubductability of thick continental lithosphere (2) and offers opportunities 58 to study the dynamics of and response to convergence between buoyant lithospheres (15). 59 But Indian lithosphere only reaches ~400-800 km north of the Himalayan front (9-14) 60 and according to kinematic reconstructions of Indian plate consumption (11, 13, 16), and 61 geological estimates of the last slab break-off in the Himalaya (17), accounts for only the 62 last 25-13 Ma (diachronous along-strike) of India-Asia convergence (11, 16). 63 Paradoxically, the youngest unequivocal geological records of plate-boundary-wide 64 oceanic subduction between India and Asia are older than 60 Ma (18, 19), after which 65 more than 4000 km of India-Asia plate convergence occurred (20, 21). So between the 66 geologically recorded collision and the onset of horizontal underthrusting of Indian 67 lithosphere, thousands of kilometers of post-collisional subduction occurred.

68 This paradox is not readily explained by dynamic models of continental collision. 69 These rather portray a process of ~10 Ma, during which a few hundred kilometers of one 70 continental margin is dragged down below another, causing deformation of both margins, 71 after which convergence stops, the slab detaches, and the deformed belt rebounds and 72 uplifts (22). Long-standing controvercy in the geological debate on the India-Asia 73 collision history comes from different solutions to explain this paradox. End-member 74 solutions fall into three classes that fundamentally differ in post-collisional 75 paleogeography of the Indian plate. The first end-member predicts that all post-collisional 76 subduction consumed continental lithosphere (19, 23, 24), and the second and third infer 77 that after initial collision, oceanic lithosphere remained to the north (8, 25-28), or to the 78 south (11, 29) of the initial collision zone, which subsequently subducted 'post-collision'. 79 The former option challenges the paradigm of continental unsubductability and if true, is 80 key to advance understanding of mantle dynamics (24). The latter options challenge 81 paradigms of orogenic architecture and evolution ensuing from oceanic subduction (23, 82 30) and if true, holds key lessons for reconstructing paleogeography from orogenic

archives (31). In all cases, the records of magmatism, deformation, and topographic rise
in Tibet and the Himalaya between the onset of collision and the onset of horizontal
underthrusting occurred in context of, and contain key information on a-typical
subduction, either in terms of the nature of the downgoing plate, or in terms of the
orogenic and magmatic response.

88 In the last decade, the controvercy on India's paleogeography has reached an 89 impasse: each of the end-member scenarios is argued for and against based on the same 90 types of data, notably sediment provenance constraining upper plate sediments arriving 91 on lower plate continental margins (8, 11, 19, 27, 32, 33), paleomagnetic data 92 constraining paleolatitudes of continental margins and arcs (27, 29, 34-37), and seismic 93 tomographic images revealing locations of past subduction zones (13, 16, 38, 39). Even 94 though the volume of these databases has rapidly increased in recent years, they have 95 mostly led to repetition of these views on Indian paleogeography, and somewhat 96 distracted from using the unique opportunities of the archetype to challenge and develop 97 paradigms of geodynamics, orogenesis, and environmental response.

98 The aims of this paper are three-fold: (i) I first attempt at formulating the paradox 99 and explaining the controvercy and the key predictions of each proposed class of 100 explanations; (ii) I then review geological constraints on Indian plate subduction 101 provided by the Himalayan mountains that consist of offscraped and thrusted upper 102 crustal rocks derived from Indian plate lithosphere and on coeval upper plate geological 103 evolution of the Tibetan Plateau; (iii) I will use these constraints to identify which 104 tectonic and magmatic reorganizations coincide with horizontal Indian underthrusting, 105 and aim to identify the natural laboratory to analyze the dynamics of non-sudbuctable 106 lithosphere convergence; (iv) Finally, I will discuss ways forward to reconcile existing 107 datasets and find novel ones to break through the impasse in Greater India 108 paleogeography reconstruction and show the opportunities that each of the three end-109 member scenarios would provide in using the India-Asia archetype to constrain the 110 geological and dynamic consequences of its a-typical post-collisional subduction.

112 Review

113 The paradox: underthrust versus subducted Indian plate lithosphere

114 A key question in the analysis of the India-Asia collision history and dynamics is 115 where and how post-collisional convergence has been accommodated. Kinematic 116 reconstructions have shown that approximately 1000-1200 km of Cenozoic convergence 117 was accommodated by shortening and extrusion in the overriding plate of Tibet (11, 40, 118 41). Reconstructing this convergence in the mantle reference frame aligns the southern 119 Eurasian margin with underlying slabs imaged by seismic tomography, and in the 120 paleomagnetic reference frame satisfies first-order vertical axis rotations and south 121 Tibetan paleolatitudes for the Cretaceous and Paleogene (11). This reconstructed 122 shortening of Tibet is by far the largest amount of intra-plate shortening recorded in post-123 Paleozoic orogens (31). Shortening records of the Indian-plate-derived thin-skinned 124 Himalaya fold-thrust belt give somewhat smaller numbers, between 600-900 km (42). It 125 is puzzling that post-collisional convergence far exceeds these numbers: the earliest 126 estimates for post-collisional convergence assumed a 45 Ma collision and predicted a 127 shortening deficit of ~1000 km (43), but stratigraphic ages of the oldest foreland basin 128 clastics in the northernmost continental rocks of the Himalaya, as well as ages of (U)HP 129 metamorphism in continent-derived rocks in the northern Himalaya has pushed the 130 estimated initial collision age backward, to ~60-55 Ma (18, 44, 45). India-Asia plate 131 circuits constrained by magnetic anomalies predict 3500 and 4500 km of post-60 Ma 132 convergence at the longitude of the western and eastern Himalayan syntaxis, respectively 133 and (20)(21) (Fig. 1). Much of the post-collisional subduction has thus not left an 134 accreted rock record, either because of whole-sale subuction, or of (subduction-) erosion 135 of previously accreted records.

Seismological research in the last two decades has painted a detailed image of the mantle below India and Tibet that helps identifying where lost lithosphere may now reside. First, lithosphere below Tibet is up to 260 km thick, which was at first surprising (46): major lithospheric thickening associated with intraplate shortening is predicted to lead to convective instability of lithosphere, that will then delaminate (47). However, since then the thick lithosphere below Tibet has become interpreted as horizontally underthrust Indian crust and continental mantle lithosphere (9-14). Tibetan lithosphere

143 has indeed delimanated: Indian continental crust appears to directly underlie Tibetan 144 crust, not intervened by a thick lithospheric mantle (14). In addition, seismic tomographic 145 evidence for bodies of high-velocity material that may represent delaminated Tibetan 146 lithosphere have been identified in the upper mantle below the horizontally underthrust 147 Indian lithosphere, suggesting delamination prior to underthrusting (48). Moreover, 148 recent seismological analysis has shown that delamination is not restricted to Tibet, but 149 also affected the Yunnan region to the southeast of the eastern Himalayan syntaxis, where 150 a conspicous, circular shaped hole in the continental lithosphere is underlain by a body of 151 high-velocity material at the base of the upper mantle (49).

152 The first detailed seismological section that detected horizontally underthrust 153 lithosphere revealed that the Indian continent protrudes ~400 km north of the southern 154 Himalayan front (14). Since then, multiple seismic tomography models have reproduced 155 this finding, but showed that the shape of the northern Indian margin is irregular, 156 protruding ~800 km northward at the longitude of the eastern Himalayan syntaxis, 157 abruptly stepping southward to the north of Bhutan, and then increasing to ~700 km 158 again towards the longitude of the western syntaxis (Fig. 2) (9-13). An onset of horizontal 159 underthrusting can be calculated when assuming that the body of lithosphere below Tibet 160 is a rigid part of the Indian plate, reconstructing India-Asia convergence, and corrected 161 for Tibetan shortening. This predicts that the onset of horizontal underthrusting started 162 around the Himalayan syntaxes around 28 Ma, and becomes gradually younger to ~ 15 163 Ma at the longitude of Bhutan (11, 16) (Fig. 3). Geological reconstructions of uplift, 164 heating, and resulting leucogranite intrusion in the Himalayan mountain range interpreted 165 to reflect lateral propagation of slab detachment a few Ma after the underthrusting of the 166 modern Indian crust below Tibet, predicted 25 Ma for the eastern- and westernmost 167 Himalaya, gradually younging towards 13 Ma in Bhutan (17). This match suggests that 168 the thick body of lithosphere below Tibet is indeed horizontally underthrust Indian 169 lithosphere.

All Indian plate lithosphere that was consumed before Miocene horizontal
underthrusting must thus have subducted into the mantle. There is broad consensus that
the majority of this subducted lithosphere resides in the lower mantle below India, with a

smaller and younger slab that was the last to detach, overturned in the mantle to the north
of the main India slab (Fig. 2) (11, 13, 38, 39, 50). An additional anomaly in the lower
mantle below the equatorial Indian ocean has also long been interpreted as Neotethyan
(29, 38, 39), but may instead be a relict of Mesozoic subduction between Tibetan blocks
(16) (Fig. 2).

178 In summary, the paradox of the India-Asia collision is the following: there is no 179 geological record of oceanic subduction along the width of the orogen after initial 180 collision around 60 Ma, and the system is therefore widely believed to have been fully 181 continental since this time (13, 23, 24); yet thousands of kilometers of Indian plate 182 lithosphere was consumed without leaving an accretionary record, and subducted deeply 183 into the mantle, which are both typically associated with oceanic subduction and not 184 previously demonstrated for continents (31). Only in the early to middle Miocene, 185 unsubductable Indian Plate lithosphere arrived in the collision zone, and horizontally 186 underthrusted the upper plate.

187

188 The controvercy: scenarios for Indian plate paleogeography and subduction189 history

190 The above paradox has led to paleogeographic reconstructions for post-collisional 191 Greater India that fall into three classes (Fig. 4). The first and most commonly portrayed 192 scenario (Model C, for Continental) assumes that all post-collisional convergence 193 consumed continental lithosphere (19, 23, 24, 40). This scenario provides a 194 straightforward explanation for the absence of accretion of OPS after 60 Ma in the 195 Himalayan orogen, but requires thousands of kilometers of continental subduction, and 196 this subduction must have been accommodated along a thrust in the Himalayas (24). The 197 width of continental Greater India portrayed on published paleogeographic maps differs 198 as function of collision age, plate circuit, and assumed Tibetan shortening, but predicts 199 Gondwana reconstructions in which Greater India was conjugate to the entire western 200 Indian margin (24) up to or beyond the Argo Abyssal Plain (Fig. 4). This Argo Abyssal 201 Plain is of importance because it recorded Jurassic continental break-up, around 155 Ma,

202 well before the separation of India from Australia around 130 Ma, and was thus

203 conjugate to a different continent and plate than India: Argoland (51).

204 The second scenario (model A, for Arc) points out that between the Himalaya and 205 continental southern Eurasia, there are ophiolites and intra-oceanic arc rocks, and invokes 206 that the 60 Ma collision recorded arrival of the north Indian continental margin in an 207 intra-oceanic subduction zone, followed by obduction of ophiolites and arc rocks onto the 208 continental margin (8, 25-28, 52). Following this collision, oceanic lithosphere remained 209 between the initial collision zone and Eurasia, which was consumed until arrival of the obducted Indian continental margin at the Tibetan trench. Because there is no 210 211 accretionary record of post-60 Ma oceanic subduction, the age of this arrival is based on 212 interpretations of changes in magmatism in Tibet, or an a (contested) youngest age of 213 marine sedimentation in the Himalaya, at 40±5 Ma (8, 26, 28). To explain how Tibet-214 derived sediments arrived at the north-Indian margin around 60 Ma, a recent modification 215 of this model suggested that the north Himalayan ophiolites originated at the south 216 Tibetan margin in the early Cretaceous, but migrated southward, together with overlying 217 Tibet-derived sediments, due to opening of a back-arc basin (8). The intra-oceanic arc 218 scenario thus predicts that part of the post-collisional subduction history consumed 219 oceanic lithosphere that must have subducted along a trench between the Himalayan 220 ophiolites and the south Tibetan margin. Additionally, the assumed 40±5 Ma collision 221 age of the obducted Indian margin and Tibet would still require large amounts (up to 222 1000 km at the longitude of Bhutan) of continental subduction prior to horizontal 223 underthrusting (Fig. 4). The reconstructed width of continental Greater India depends on 224 the assumed collision age with Tibet, but would bring the north Greater Indian margin 225 adjacent to most of the west Australian margin up to the Cape Range Fracture Zone (Fig. 226 4).

The third scenario (model M, for Microcontinent) invokes that the 60 Ma collision in the north Himalaya involves a Tibetan Himalayan microcontinent that rifted and drifted away from Greater India in Cretaceous times, opening a conceptual Greater India Basin (GIB) ocean in its wake (29). Assuming that the horizontally underthrust portion of India below Tibet represents the southern paleo-passive margin of this basin leads to a reconstruction whereby Greater India in Gondwana times did not extend 233 beyond the Wallaby Fracture Zone of the southwest Australian margin (11), far south of 234 the Argo Abyssal Plain, but consistent with west Australian margin reconstructions that 235 interpreted that Jurassic break-up of Argoland to continue to the Wallaby Fracture Zone 236 (51). This model thus invokes that continental subduction was restricted to only the lower 237 crustal and mantle underpinnings of the Tibetan Himalayan microcontinent. However, 238 this model also requires that an oceanic basin was consumed along a thrust within the 239 Himalayan mountain range without leaving a modern geological record anywhere in the 240 Himalaya. Finally, this scenario does not require, but also does not exclude the intra-241 oceanic arc scenario of Model A – this would merely change the width of the GIB.

242 Each of these scenarios explains some first-order observations from the Greater 243 Indian paradox, and satisfies some long-held paradigms in subduction behavior or 244 orogenesis, but challenges others. And each of these models has been defended as well as 245 contested based on paleomagnetic, structural geological, stratigraphic, and seismic 246 tomographic data. Below, I will briefly review the geological architecture of the 247 Himalaya and Tibet that is relevant to identify future research targets to advance the 248 discussion, and to identify the main geological and geodynamic phenomena that occurred 249 in the time window of horizontal Indian underthrusting.

- 250
- 251

The constraints: architecture and evolution of the Tibetan-Himalayan orogen

252 Elements of the Himalayan and Tibetan orogen that play a key role in the 253 interpretations of its tectonic history since 60 Ma are (i) the accretionary fold-thrust belt 254 of the Himalaya that was offscraped from now-underthrust/subducted Indian plate 255 lithosphere; (ii) a belt of overlying ophiolites, and in the west of the collision zone, 256 Cretaceous-Eocene intra-oceanic arc rocks that represent the upper plate of an overriding 257 oceanic lithosphere above a subduction zone; and (iii) continental crust of the Tibetan 258 plateau that consists of pre-Cenozoic accreted terranes and intervening sutures, intruded 259 by a Mesozoic-Cenozoic magmatic arc that also shows it was in an upper plate position 260 above a subduction zone (Fig. 5). Below, I summarize these constraints and briefly 261 indicate how they play a role in the three scenarios for Indian paleogeography 262 summarized above.

263

264 Himalaya

265 The accretionary fold-thrust belt of the Himalaya consists continent-derived 266 nappes that underlie of ocean-derived accreted units. These accreted rock units play a key 267 role in reconstructing subducted plate paleogeography. Conceptually, accreted rock units 268 fall into two broad types: ocean-derived units consist of Ocean Plate Stratigraphy (OPS), 269 comprising pillow lavas (MORB, OIB, IAT), pelagic oceanic sediments, and foreland 270 basin clastics (53). Continent-derived units consist of Continental Plate Stratigraphy 271 (CPS) that in its simplest form comprises slivers of a basement from an earlier orogenic 272 cycle, an unconformable cover of syn-rift clastic sediments and volcanics, shallow- to 273 deep-marine platform to pelagic passive margin carbonates and occasional clastic series, 274 and foreland basin clastics, although a more complex stratigraphic architecture may form 275 due to climatic or relative sea level variation or a more complex rifting history of the 276 continental margin (31). Key for analyzing the collision and accretion history are the 277 foreland basin clastics: these not only date arrival of the accreted units at a trench, but 278 also allow fingerprinting the nature of the overriding plate through sediment provenance 279 analysis. The moment of accretion of thrust slices is bracketed between the youngest 280 flysch deposits giving a maximum age and, if burial was deep enough, the age of 281 metamorphism (in subduction setting normally of HP-LT type, except during subduction 282 infancy, when HT-HP metamorphic soles may form (54)) of the accreted units, which 283 gives a minimum age (31). Finally, in fold-thrust belts with continuous foreland-284 propagating thrusting in which almost all subducted lithosphere left its upper crust in the 285 orogen, the youngest age of foreland basin clastics in the higher nappe tends to be similar 286 to the oldest age of foreland basin clastics in the next-lower nappe (as for instance in the 287 Apennines and Hellenides of the Mediterranean region (55)). Conversely, extended 288 periods of non-accretion and wholesale subduction, or subduction erosion removing 289 previously accreted rocks, are revealed by age gaps between foreland basin clastics in 290 adjacent nappes (e.g., in the Japan accretionary prism (53)).

The Himalayan fold-thrust belt is commonly divided into four main units, three of
which follow the logic outlined above. The highest units, located below the IndusYarlung ophiolites is a mélange that consists of deformed and in places metamorphosed

294 OPS. These include pillow basalts, cherts that are not older than Triassic in age reflecting 295 the age of opening of the Neotethys ocean (56), and foreland basin clastics in which the 296 youngest recognized ages are \sim 80 Ma (57). The first-accreted units are dismembered 297 metamorphic sole rocks with \sim 130 Ma ⁴⁰Ar/³⁹Ar cooling ages that provide a minimum 298 age for subduction initiation (58). HP-LT metamorphic OPS units found in the mélange 299 below the ophiolites interpreted to have formed during oceanic subduction have ages of 300 100-80 Ma (45).

301 This OPS-derived mélange overlies the Tibetan Himalayan nappe. This nappe 302 consists of Paleozoic basement, upper Paleozoic syn-rift clastics and volcanics, a 303 carbonate-dominated passive margin sequence that continues into the Cenozoic (59), and 304 Paleocene to lower Eocene foreland basin clastics whose age estimates range from ~61-305 54 Ma (18, 19, 60). Metamorphic ages of (U)HP-metamorphic, deeply underthrust 306 equivalents of the Tibetan Himalaya reveal ages suggesting that burial was underway by 307 57 Ma (45). These records provide evidence that continental lithosphere on the Indian 308 plate arrived in a subduction zone by ~60 Ma or shortly thereafter.

309 The Tibetan Himalayan nappes overlie crystalline rocks of the Greater Himalaya. 310 These Greater Himalayan rocks are atypical for accretionary fold-thrust belts in their 311 metamorphic grade as well as their stratigraphy. They consist of Paleozoic pre-312 Himalayan cystalline basement and sediments that were metamorphosed in Cenozoic 313 times under high-grade metamorphic conditions, up to partial melting, and intruded by 314 leucogranites (8, 61-63). These rocks underwent prograde metamorphism from ~50 Ma 315 onward showing they have been part of the orogen since at least early Eocene time (61, 316 64). The Greater Himalayan sequence is separated from the overlying Tethyan 317 Himalayan sequence by the South Tibetan Detachment (STD), a normal fault that has 318 been active in latest Oligocene to middle Miocene time (61) and that represents a tectonic 319 omission (62) (Fig. 6). No Mesozoic stratigraphy or Cenozoic foreland basin clastic 320 sequences are known from the Greater Himalaya (8, 63). These may either have been cut 321 out by the South Tibetan detachment, which would make the Greater Himalaya a separate 322 nappe derived from crust that was paleogeographically to the south of the Tibetan 323 Himalaya and that underthrust below the Tethyan Himalaya in the early Eocene, or it

formed the original stratigraphic underpinnings of the Tethyan Himalaya making thempart of the same nappe.

326 The base of the Greater Himalaya is the Main Central Thrust (MCT) a ductile 327 shearzone with a downward decreasing metamorphic grade, signalling syn-exhumation 328 activity, that reveals ages of latest Oligocene to middle Miocene (~26-13 Ma) activity 329 coeval with the South Tibetan Detachment (61, 62). The coeval activity of the MCT and 330 STD is commonly interpreted to reflect extrusion of a mid-crustal part of the orogen (65) 331 that slowly heated up following burial since the Eocene (61). During Miocene extrusion, 332 the Greater Himalayan crystalline rocks were emplaced onto the Lesser Himalayan 333 sequence that contain Lower Miocene foreland basin clastics (see below) and were 334 accreted to the orogen afterwards. There is no geological record of fault zones of Eocene 335 to Miocene age between the Greater and Lesser Himalaya, and the MCT does not appear 336 to reactivate an such a structure (23).

337 The Lesser Himalaya consists of a Palezoic and older, low-grade 338 metasedimentary, and discontinuous Cretaceous to Paleocene clastic sedimentary rocks, 339 in places overlain by Eocene and Miocene foreland basin clastics (60). Upper Cretaceous 340 to Eocene clastic sedimentary rocks become more prominent towards the west, in 341 Pakistan, where Eocene and younger foreland basin clastics are also found on the 342 undeformed Indian continent (33, 66, 67). The provenance of Upper Cretaceous and 343 Eocene foreland basin clastics in the Lesser Himalyas and on the NW Indian continent 344 reveal erosion of Indian margin rocks and ophiolites that signal Eocene or older 345 obduction, and is commonly interpreted to reflect collision recorded in the Tethyan 346 Himalaya to the north (33, 60, 66, 67). However, the western margin of India was also 347 the locus of orogenesis due to ophiolite emplacement, in a Late Cretaceous and an Eccene phase, but this obduction was governed by convergence between the Indian and 348 349 Arabian plates and the collision of the Kabul microcontinent with west India (68, 69). So 350 far, the sediment provenance studies have not identified whether the west and north 351 Indian margin have distinctly different signatures presenting an unresolved challenge in 352 interpreting sediment provenance (11). Duplexing of the Lesser Himalayan rocks

occurred in the last ~15-13 Ma and accounted for hundreds of kilometers of shortening
that is similar to contemporaneous Indian plate consumption (42, 70).

355 The structure of the Himalaya summarized above show an overall foreland 356 propagating fold-thrust belt, but with a clear omission of accretion between the Eocene 357 (Tibetan and Greater Himalaya) and Miocene (Lesser Himalaya). There are two endmember interpretations of this hiatus in accretionary record. Before their Miocene 358 359 emplacement onto the Lesser Himalaya, the rocks exposed in the Greater Himalaya must 360 have been overlying rocks that have now been transported farther below the orogen and the nature of these rocks is unknown. On the one hand, these rocks may have been the 361 362 original underlying Indian basement (23, 70) (Fig. 7). In that case, there has been no net 363 convergence between the Greater and Lesser Himalaya between Eocene burial of the 364 former and Miocene burial of the latter. The Eocene-Miocene India-Asia plate boundary 365 must then have been located north of the Himalaya. Of the three models for Indian 366 paleogeography (Fig. 4), only Model A (intra-oceanic arc) could allow for this scenario: 367 in that case, early Eocene burial of the Greater Himalaya follows upon obduction, and 368 activation of the MCT would reflect final collision of the obducted margin with Tibet -369 but this would require a diachronous Miocene collision age, instead of the proposed 40 ± 5 370 Ma collision ages. All other scenarios require that a subduction plate boundary (intra-371 continental, or ocean-below continent) existed within the Himalaya. In that case, the 372 Greater Himalayan sequence must have decoupled from its Indian basement sometime 373 after its early Eocene arrival in the orogen, and subsequently formed part of a slowly 374 thickening and heating orogen. In that case, the activation of the MCT displaced the 375 modern Greater Himalayan from a deeper part of the orogen and emplaced it onto the 376 Lesser Himalayan foreland. Such a scenario is typically implied in numerical simulations 377 of Himalayan extrusion and channel flow (71) and interprets the MCT as an out-of-378 sequence thrust. Importantly any Eo-Oligocene accretionary record and associated thrusts 379 that formed below the Greater Himalayan sequence were then removed from the orogen 380 through subduction erosion upon activation of the MCT (Fig. 7). In Model C and A, this 381 removed part of the orogen consisted of accreted CPS, in Model M (microcontinent), it 382 may also have included OPS.

383

384 Indus-Yarlung ophiolites and Kohistan-Ladakh arc

385 Overlying the accretionary orogen of the Himalaya are a series of ophiolites 386 concentrated in a narrow belt along the northern Himalaya (8) (Figs. 5 and 6). These 387 'Indus-Yarlung' ophiolites are predominantly Early Cretaceous in age (~130-120 Ma), 388 during which time they formed by extension in the forearc above a (presumably 389 incipient) subduction zone (8, 58). In some places also older, Jurassic oceanic crust is 390 found in ophiolites, which may reflect the ocean floor trapped above the subduction zone 391 in which the Cretaceous ophiolites formed (8). In addition, in the western Himalaya, a 392 long-lived intra-oceanic arc sequence (150-50 Ma) that is located between the ophiolites 393 and the continental units of southern Eurasia is known as the Kohistan-Ladakh arc (72). 394 These sequences showed that the accretion of the Himalayan rocks occurred below a 395 forearc that consisted of oceanic lithosphere, which plays a central role in the controvercy 396 about Greater Indian paleogeography.

397 The Kohistan-Ladakh arc is overlain by a Cretaceous to Eocene sedimentary 398 sequence and is separated from Tibetan continental rocks by the Shyok Suture (Fig. 5). 399 Convergence across this suture zone has been proposed to be either significant and 400 continuing to Eocene time (27, 28) or minor and pre-dating the late Cretaceous (32), but 401 in any case testifies to the existence of a paleo-subduction zone between the Kohistan-402 Ladakh arc and Eurasia. The Indus-Yarlung ophiolites are overlain by sediments of the 403 Xigaze forearc basin that form a major syncline with 4-5 km of sediments along 550 km 404 of the subduction zone (73, 74). The oldest sediments are ~ 130 Ma old and 405 unconformably overlie exhumed oceanic core complexes of the ophiolites and elsewhere 406 interfinger with the ophiolites' pelagic sedimentary cover (75), and the youngest part of 407 the continuous section is ~50 Ma (73, 74). Low-temperature thermochronology revealed 408 that the succession may have been almost twice as thick and suggested that sedimentation 409 and burial may have continued until ~35 Ma (73). The Xigaze forearc has been shortened 410 along the north-dipping Gangdese Thrust, which brought Tibetan rocks over the forearc 411 between ~ 27 and 23 Ma (76), and the Great Counter thrust that backthrusted the Xigaze 412 forearc over the south Tibetan margin between ~ 25 and 17 Ma (8) (Fig. 6). Sediment

413 provenance studies of the Xigaze forearc sequence typicaly depict southern Tibet and its

414 overlying magmatic arc as source (73-75), although others prefer an intra-oceanic arc

415 derivation (26, 27) and there is no known accretionary record of OPS or melange along

the strike of the Xigaze forearc basin that may reflect the location of a post-60 Ma

417 paleosubduction zone.

The Indus-Yarlung ophiolites have been interpreted as the forearc of the Eurasian 418 419 plate, whereby they formed by (hyper)-extension of the Tibetan continental lithosphere, 420 occasionally trapping ocean floor that existed before subduction initiation next to the 421 south Tibetan passive margin (77, 78). In this case, the Kohistan-Ladakh arc forms an 422 along-strike, offshore continuation of a contemporaneous arc in Tibet (the Gangdese arc, 423 Fig. 6) and the Shyok suture accommodated only minor convergence that eastwards was 424 accommodated within the Tibetan Plateau (11, 32). This scenario is required by Model C 425 (fully-continental Greater India), and preferred by model M (microcontinent). On the 426 other hand, Model A predicts that the Kohistan-Ladakh arc and Indus-Yarlung ophiolites 427 formed at (or migrated to (8)) equatorial latitudes, far south of the south Tibetan margin, 428 at a separate subduction zone (26-28) from the south Tibetan active margin. This model 429 predicts major convergence across the Shyok Suture, but requires that a long-lived 430 subduction zone is hidden between the Xigaze Basin and the adjacent south Tibetan 431 margin.

432

433 Tibetan Plateau

434 The Tibetan Plateau consists of a series of Gondwana-derived continental fragments and 435 intervening suture zones that amalgamated in Mesozoic time (8, 79). The southernmost of 436 these fragments is the Lhasa Block that accreted to the Tibetan Plateau in early 437 Cretaceous time (8, 79), around the same time as the formation of the south Tibetan 438 ophiolites above a nascent subduction zone to the south of Lhasa (58). Shortening of the 439 Tibetan upper plate above this subduction zone already started in late Cretaceous time, 440 and amounted perhaps already 400 km before initial collision (41, 80, 81) in addition to 441 the 1000-1200 km of post-60 Ma shortening (11, 41). Detailed stratigraphic records 442 reveal that shortening in the plateau may have been pulsed, but there is no evidence of a

shortening pulse associated with initial collision around 60 Ma; the recorded pulses may

- 444 rather reflect changes in Indian subduction rate (21, 81). In Eocene-Oligocene time,
- 445 shortening was concentrated in the central Tibetan Plateau. Sometime in late Eocene or
- 446 Oligocene time (~30±7 Ma), Tibetan shortening started to affect the southern margin of
- the rigid Tarim block to the north of the modern Plateau. To the west of this block,
- 448 Eurasian lithosphere started to subduct southward, accommodated along the Kashgar-
- 449 Yecheng transform fault, whereas to the southeast of Tarim, Tibetan crust started to move
- 450 NE-ward along the Altyn Tagh fault (82). In late Oligocene time, ~25 Ma, shortening
- 451 propagated beyond the Tarim block into the Tien Shan, intensifying at ~13-10 Ma (83).

452 Throughout this history, also NE Tibet underwent outward growth by foreland-

453 propagating thrusting (8, 84).

454 Paradoxically, even though the Tibetan Plateau and Tien Shan underwent ongoing 455 shortening in Oligocene to Early Miocene time, south-central Tibet experienced dynamic 456 subsidence, or even extension. On the southern margin of the Lhasa block, close to the 457 suture zone, formed the 1300 km long Kailas Basin, which forms a southward thickening 458 wedge of >3 km of sediments whose architecture and sedimentology suggests it formed 459 in the hanging wall of a north-dipping normal fault, even though the fault itself is not 460 exposed, perhaps cut out by the Great Counter Thrust (85, 86) (Fig. 6). The stratigraphy 461 in any section of the basin accumulated within only 2-3 Ma, but the timing of basin 462 formation propagates diachronously along-strike, between 26 and 24 Ma in the west, and 463 becoming as young as 18 Ma in the east (86).

464 Upper plate deformation also involved lateral extrusion (40). In the east of the plateau, 465 crust was extruded eastwards already in the Eocene, first accommodated by rotations and 466 thickening in northwest Indochina and later, sometime between ~ 30 and 15 Ma also by 467 motion of entire Indochina along the Red River Fault (87) (Fig. 5). In western Tibet, a 468 similar process may have played a role, although the lack of detailed knowledge of the 469 geology of Afghanistan limits constraints (25). A recent reconstruction of Central Iran 470 (88) pointed out major late Cretaceous to Eocene mobility and E-W convergence across 471 the east Iranian Sistan suture requires that continental fragments of Afghanistan may have 472 undergone major westward displacement (Fig. 5). Restoring such displacement would

bring the Aghanistan fragments north of the Kohistan-Ladakh arc and is thus relevant in
interpreting its paleolatitudinal history in terms of Greater Indian paleogeography, but
awaits future detailed constraints.

476 Around 15-10 Ma, a prominent change in deformation of the Tibetan Plateau occurred, 477 which most famously marks the onset of regional E-W extension in the plateau interior 478 (89, 90) (Fig. 6). Towards the west, this extension is bounded by the Karakoram Fault 479 that accommodated ongoing convergence in the Pamir region (41) (Figs. 5 and 6) and to 480 the east, it is accommodated by E-W shortening in the Longmenshan range, and by a 481 deflection of motion towards the Yunnan region in the southeast, accommodated along 482 major strike-slip faults (3, 90). This motion is prominent today as reflected by GPS 483 measurements. Eastward surface motion components increase from near-zero at the 484 Karakoram Fault eastward to a maximum of ~ 2 cm/yr on the central plateau (91). 485 Eastward motion components then decrease further to the east due to an increasing 486 southward velocity component in eastern Tibet, as well as E-W shortening in the 487 Longmenshan (90, 91). The extension of the plateau interior and the motion of crust 488 towards the southeast is widely interpreted as driven by excess gravitational potential 489 energy resulting from plateau uplift (3, 47), facilitated by a partially molten middle crust 490 (92). The trigger of extension is thought to reflect middle Miocene uplift of Tibet due to 491 lithospheric delamination (3, 47, 90), or due to Indian continental underthrusting (15).

492 Finally, the Lhasa terrane contains the prominent Gangdese batholith that 493 represents a long-lived volcanic arc (8) (Fig. 6). Arc magmatism in the Lhasa terrane 494 related to Neotethys closure has been active since at least early Cretaceous time and 495 perhaps longer (8). Magmatism of the Gangdese arc since early Cretaceous time 496 contained flareups and periods of reduced activity, but was mostly active until ~45-40 497 Ma, after which there was a lull until 25 Ma (5, 8). During this lull, potassic and 498 ultrapotassic magmatism was active in the Qiangtang terrane, hundreds of kilometers to 499 the north of the Gangdese batholith, after which magmatism resumed in the Lhasa 500 terrane, ultrapotassic or shoshonitic/adakitic in composition (5, 8), associated with 501 economic porphyry copper deposits (6). Since 20 Ma such magmatism also resumed in 502 the Qiangtang and adjacent Songpan Garzi zones of the Tibetan Plateau (5). Interestingly,

- 503 this Miocene magmatism in the Lhasa terrane migrated eastward, 25-20 Ma in western
- 504 Tibet but 15-10 Ma in the east, towards the longitude of Bhutan (7). The chemistry of
- 505 these magmatic rocks is interpreted to be mostly derived from a previously subduction-
- 506 enriched asthenospheric source that became stirred by the underthrusting continental
- 507 Indian lithosphere (5-7).
- 508

509 Discussion

510 Opportunities, 1: Natural laboratory of converging unsubductable lithospheres

511 The kinematic reconstruction constraining of horizontal continental underthrusting of the

512 Indian continent below Tibet identifies (only) the Miocene and younger history of the

513 Tibetan-Himalayan geological history as natural laboratory for the convergence of

514 unsubductable lithospheres. While and extensive analysis of the dynamics of this system

515 is beyond the scope of this paper, several first-order temporal and spatial relationships

- 516 between horizontal underthrusting and geological evolution are clear and may be used as
- 517 basis to discern between existing hypotheses, or develop new.

518 Most importantly, the irregular shape of the seismically imaged northern Indian 519 continental margin shows that initial horizontal underthrusting must have been 520 diachronous: the coinciding age estimates from the kinematic restoration of this margin 521 (16) (Fig. 3) and geological estimates of the youngest phase of slab break-off from the 522 Himalaya (17) of ~25 Ma at the Himalayan syntaxes, decreasing to ~13 Ma in at the 523 longitude of Bhutan, may provide means to discern between the effects of horizontal 524 underthrusting and unrelated events. For instance, the re-initiation of magmatism between 525 25 and 8 Ma in the Lhasa terrane follows the same age progression, lending independent 526 support to the interpretation that magmatism resulted from incipient Indian continental 527 lithosphere plowing through and stirring of a previously subduction-enriched 528 asthenosphere (5-7, 93). On the other hand, Miocene magmatism farther north in the 529 Tibetan plateau that started around 20 Ma is located far away from the horizontally 530 underthrusting northern Indian continental margin, and does not show a lateral age 531 progression, making a direct link unlikely.

532 The formation and deposition of the Kailas basin follows the same diachronous trend, but precedes the reconstructed slab break-off by a few Ma (86). The recognition of 533 534 diachronous initial horizontal underthrusting allows explaining this trend, as well as the 535 apparent paradox of N-S extension in the Kailas Basin of southern Tibet (85, 86) and the 536 coeval ongoing upper plate shortening in the Pamir, along the Altyn Tagh fault, and in 537 NE Tibet (82, 84). The subsidence of the Kailas basin is well explained as the result of 538 negative dynamic topography, or even upper plate extension, caused by the Himalavan 539 slab resisting slab advance, just prior to its detachment (16, 86, 94) (Fig. 8). This 540 resistance only occurs where the slab is still attached, explaining the diachroneity in 541 Kalias Basin formation and its subsequent uplift. But where slab detachment has already 542 occurred, i.e. at the longitude of the Himalayan syntaxes, the Pamir and eastern Tibet, 543 horizontal Indian underthrusting may already have caused enhanced friction to drive the 544 apparently paradoxical simultaneous upper plate shortening and extension (Fig. 8).

545 The reconstructed horizontal Indian underthrusting also sheds light on the long-standing 546 debate on the trigger of E-W extension in Tibet. There is widespread consensus that this 547 extension reflects the gravitational collapse of the Tibetan Plateau (3, 15, 47, 90), 548 whereby as final trigger, lithosphere delamination of south-central Tibet (3, 47, 90) or 549 uplift due to horizontal Indian underthrusting (15) have been suggested. Horizontally 550 underthrust Indian continental lithosphere directly underlies Tibetan crust, and its 551 lithospheric mantle must thus have delaminated prior to the 25 Ma onset of horizontal 552 underthrusting in western and eastern Tibet. In addition, not only the source area below 553 the Tibetan Plateau, but also the 'sink' of Middle Miocene and younger crustal motion in 554 the Yunnan region has undergone lithospheric delamination (49). This suggests that the 555 15-10 Ma onset of E-W extension was likely not triggered by delamination. More likely, 556 collapse was driven by the final onset of horizontal underthrusting below the entire 557 plateau following final slab break-off (15). If horizontal underthrusting indeed caused 558 uplift, the easternmost part of the Indian continental promontory north of the eastern 559 syntaxis may have first formed a barrier against plateau collapse, which was only 560 overcome after the entire Tibetan Plateau became horizontally underthrust by India since 561 middle Miocene time.

562 Also middle Miocene changes in the Himalaya may be studied in context of the transition 563 from subduction to horizontal underthrusting. Webb et al. (17) already interpred syntaxis 564 formation and Himalayan oroclinal bending as result of the change to horizontal 565 underthrusting. Also the transition from extrusion of the Greater Himalayan crystalline 566 rocks along the STD and MCT, to duplexing of the Lesser Himalayan nappes appears to 567 coincide with the transition to horizontal underthrusting, but future analyses may test 568 whether there was diachroneity in these processes. The coincidence of intraplate 569 deformation events, e.g. in the Tien Shan with the onset of horizontal underthrusting in 570 western Tibet around 25, and along the entire Tibetan margin around 13 Ma, may suggest 571 a causal relationship linking convergence between unsubductable lithosphere to intraplate 572 deformation. On the other hand, the shortening in the Tien Shan may also be a natural 573 northward progression of intraplate deformation that had long been ongoing in the 574 Tibetan plateau. Future numerical experiments may test such dynamic hypotheses built 575 on the Miocene Tibetan-Himalayan natural laboratory for the convergence of 576 unsubductable lithosphere.

577

578 Opportunities, 2: Improving methodology to unlock the post-collisional

579 subduction laboratory

580 The ongoing controversy of Greater Indian paleogeography currently hampers using the 581 interval between initial collision, around 60 Ma, and the 25-13 Ma of horizontal Indian 582 underthrusting as a conclusive natural laboratory for post-collisional subduction. 583 Regardless of which of scenarios of Model C, A, or M will turn out to be correct, if any, 584 this natural laboratory holds great promise. Models C and A so far offer no explanation 585 for why there was a transition from subduction to horizontal underthrusting, or what 586 caused the diachroneity of that transition, but if these scenarios are correct, that 587 explanation must provide a unique constraint on the subductability of continental 588 lithosphere. Moreover, Models C and A predict that continental subduction is also 589 possible without preservation of upper crustal units, or with large-scale subsequent 590 removal of accreted continental crust through subduction erosion. If these models are 591 correct, it is thus possible that paleogeographic reconstructions strongly underestimate

- the paleogeographic area occupied by continental lithosphere. In fact, if large portions of
- 593 continental lithosphere can subduct without leaving a geological record, accreted
- 594 geological records such as in the Tibetan Himalaya cannot provide conclusive constraints
- on initial collision, but only give a minimum age (31). Finally, model C (since 60 Ma)
- and model A (since 40±5 Ma) would provide the opportunity to calibrate magmatic
- 597 responses to continental subduction.
- 598 The subduction history of model M is entirely on par with current geodynamic
- 599 paradigms, with a short-lived, late Paleocene to early Eocene phase of microcontinental
- 600 lower crust and mantle lithosphere subduction combined with upper crustal accretion that
- 601 is well-documented elsewhere (55) and found plausible in numerical experiments (95). In
- model M, upper crustal nappes of all subducted or horizontally underthrust continental
- 603 lithosphere still remain in the Himalayan orogen (11). The transition from subduction to
- 604 horizontal underthrusting in model M is simply caused by the change from oceanic to
- 605 continental subduction. But model M invokes that the anomalous magmatic history of
 606 Tibet between 45 and the 25 Ma onset of horizontal underthrusting occurred during
- 607 oceanic (perhaps flat slab (11, 86)) subduction and would thus allow calibrating possible
- 608 magmatic arc expressions of anomalous oceanic subduction.
- 609 The three models provide strongly different boundary conditions and have far-reaching
- 610 consequences for the analysis of the dynamic drivers of upper and intraplate deformation,
- 611 the causes of rapid plate motion changes of India, or the causes and paleogeographic
- 612 context of terrestrial biota exchange and radiation. It is therefore important to attempt at
- 613 breaking through the impasse in Greater Indian paleogeography reconstruction. I will
- 614 attempt at briefly identifying where opportunities may lie to achieve this.
- The only quantitative constraint on paleogeographic position comes from paleomagnetic data providing paleolatitudinal control. Paleomagnetic analyses on rocks derived from Greater India such as the Tibetan Himalayan sequence, of ophiolites and intra-oceanic arcs and their cover, and of the Lhasa terrane of southern Tibet in principle allows discerning between Model C, A, and M. But each of these models has been defended and and challenged based on paleomagnetic data (27, 29, 34-37). So are paleomagnetic data inconclusive? Rowley (34) recently pointed out that the widely used method to compare

622 paleomagnetic study means ('paleopoles') with apparent polar wander paths that provide 623 the global reference against which these data are compared and that are based on 624 averages of study means, is indeed barely conclusive. The paleopoles underlying APWPs 625 are scattered by $\sim 20^{\circ}$ around the mean, and Rowley (34) argued that individual 626 paleopoles cannot constrain paleolatitude at a higher resolution. Vaes et al. (96), 627 however, recently analyzed the source of this scatter, and showed that alongside common 628 paleomagnetic artifacts such as undersampling of paleosecular variation, and inclination 629 shallowing in sediments, scatter is mostly caused by the degree to which paleosecular 630 variation is averaged: scatter is a function of the number of paleomagnetic datapoints 631 used to determine a paleopole. And because this number is arbitrary, the statistical 632 properties of APWPs calculated from paleopoles are arbitrary. Vaes et al. (96) provided a 633 way forward in which paleopoles are compared to a reference curve that is also calculated 634 from paleomagnetic readings rather than paleopoles, and developed a comparison metric 635 that demonstrates a paleolatitudinal difference or vertical axis rotation with 95% 636 confidence. This would provide a means to compare datasets of unequal magnitude and 637 propagate uncertainties, and may provide a more conclusive, quantitative, and robust 638 paleomagnetic analysis that may discern between the Greater Indian paleogeography 639 models.

640 Models C, A, and M each invoke that a plate boundary must have existed south of the

641 Tibetan Plateau between the Paleocene to Early Eocene accretion of the Tibetan and

642 Greater Himalayan units in the orogen, and the accretion of the Miocene Lesser

643 Himalayan units. If this plate boundary was located in the Himalayas during all or some

of the period between 60 and 25/13 Ma, as currently required by all three scenarios, there

645 may be no record due to out-of-sequence thrusting along the MCT removing the pre-

646 Miocene underpinnings (Fig. 7). But this refocuses the attention on the process of

647 extrusion and channel flow, this time not to explain the presence of the Greater

648 Himalayan rocks in the orogen, but to explain the absence of its pre-Miocene

649 underpinnings. In addition, Models C and A require that a subduction plate boundary was

650 present between the Xigaze forearc and underlying ophiolites, and the Lhasa terrane (8).

651 Detailed mapping, or identifying structures that could explain the lack of a record such as

I argue for the MCT (Fig. 7), may establish whether, when, and where such a subductionzone may have existed.

654 Also sediment provenance studies have been used to argue for and against Models C, A, 655 and M. Part of this may underlie the qualitative nature of comparing e.g. detrital 656 geochronology peaks between the sedimentary record of a sink and a suspected source 657 area, and recently developed quantitative approaches that identify the likelyhood of the 658 contribution of a given source area to a sediment may advance the discussion (97). In this 659 analysis, the range of possible source areas for sediments, particularly for Eocene 660 stratigraphic records in the NW Lesser Himalaya and the Pakistani foreland should 661 include not only the Himalaya-Kohistan-Ladakh-Tibetan orogen at the India-Asia plate 662 boundary, but also the Sulaiman-Kabul Block orogen and associated ophiolites that 663 formed independently at the India-Arabia plate boundary (68, 69) (Fig. 4).

664 Seismic tomographic records of subducted slabs are useful in identifying regions of 665 paleo-subduction (38, 39), although global correlations suggest that the lower mantle 666 hosts slabs of the last ~250 Ma (50). Analysis of mantle structure should hence be done 667 in context of Mesozoic and Cenozoic subduction history and uncertainties therein (16) 668 (Fig. 2). Nonetheless, a recent seismological study of a slab below Kamchatka was able 669 to identify thick crust, on the order of 20 km, in a lower mantle slab (98). Once a slab can 670 be firmly tied to lithosphere that subducted after initial collision, such as the overturned 671 Himalayan slab that straddles the transition zone (13, 38), such seismological analyses 672 may provide novel constraints on their composition and crustal nature.

673 In summary, on the one hand, the current controvercy on Indian paleogeography 674 stemming from the inability of geological and geophysical techniques to conclusively 675 identify between vastly different paleogeographic scenarios, stands in the way of using 676 the India-Asia collision zone to calibrate the geological and dynamic responses to post-677 collisional subduction. On the other hand, this controvercy provides the opportunity (and 678 requires) to question and improve geological methodology to constrain paleogeography, 679 including orogen structure, sediment provenance analysis, and paleomagnetism. Solving 680 those issues have impact far beyond the analysis of the India-Asia collision history.

682 Conclusions

683 Seismological images reveal that 400-800 km of Indian continental lithosphere is 684 currently horizontally underthrust below Tibet. Using plate reconstructions that 685 incorporate Tibetan shortening predict that the onset of horizontal underthrusting started 686 around 25 Ma around the Himalayan syntaxes, gradually younging to 13 Ma at the 687 longitude of Bhutan. This reconstruction coincides with independent estimates of 688 diachronous slab break-off in the Himalaya, and identifies the Miocene history of Tibet 689 as a natural laboratory for convergence of unsubductable lithospheres. This time period 690 was marked by major changes in accretionary style in the Himalayas, including the 691 extrusion of the Greater Himalayan crystalline rocks and the transition to Lesser 692 Himalayan duplexing, but also by the onset of E-W extension and collapse of the Tibetan 693 Plateau, and upper plate shortening reaching as far north as the Tien Shan. Also marked 694 changes in magmatism in southern Tibet, and associated economic mineralizations 695 spatially and temporally correlate with the reconstructed inception horizontal 696 underthrusting. These processes may provide key ingredients of the natural laboratory for 697 convergence of unsubductable lithosphere. Importantly, lithospheric delamination of 698 Tibet, often cited as potential trigger for Miocene Tibetan uplift and collapse, must 699 instead have occurred prior to horizontal Indian underthrusting, hence before the 700 Miocene.

701 Between initial collision recorded in the Himalaya at 60 Ma and the onset of horizontal 702 Indian underthrusting, thousands of kilometers of subduction consumed Indian plate 703 lithosphere. I discuss three end-member scenarios that invoke that all or part of this 704 lithosphere was continental, challenging geodynamic and paleogeographic reconstruction 705 paradigms, or that most of this lithosphere was oceanic, challenging magmatic and 706 orogenic architecture paradigms. But an impasse is reached because each of these 707 reconstructions is argued for and against based on the same datatypes. I identify 708 opportunities for methodological advances in fields including paleomagnetism, sediment 709 provenance analysis, and seismology to overcome this impasse, unlocking the 60-25/13710 Ma interval of Tibetan and Himalayan evolution as natural laboratory for typical

711 geological responses for a-typical post-collisional subduction, or for a	-typical geological
--	---------------------

- 712 responses to typical oceanic subduction.
- 713

714 Acknowledgements

- 715 I thank my friends and collaborators Wim Spakman, Pete Lippert, Carl Guilmette,
- 716 Wentao Huang, Shihu Li, Zhenyu Li, Guillaume Dupont-Nivet, Abdul Qayyum, Paul
- 717 Kapp, Thomas Schouten, Licheng Cao, and Eldert Advokaat for the many discussions
- that inspired me to write this paper.
- 719

720 Funding

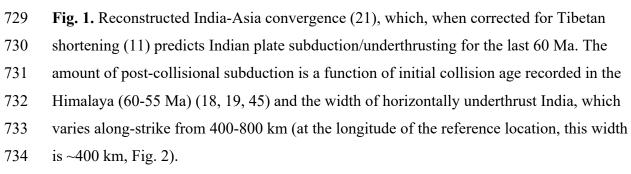
- This work was supported by Netherlands Organization for Scientific Research Vici grant865.17.001.
- 723

724 Author contributions

725 DJJvH is the sole author of this paper, performed analyses, and drafted figures.

727 Figure captions

728



735

736 Fig. 2. Seismic tomographic images taken from the UU-P07 tomography model (50, 99). 737 A) Vertical section from the Indian Ocean to Central Asia (drawn using the Hades 738 Underworld Explorer, www.atlas-of-the-underworld.org). Deep, flat-lying slabs relate to 739 Mesozoic Paleotethys and Mesotethys subduction during the amalgamation of Tibetan 740 terranes (16). The India slab contains the bulk of Neotethys lithosphere that subducted 741 northward below the Lhasa terrane, whereas the northward subducted but overturned 742 Himalaya slab contains subducted Greater Indian lithosphere (11, 13, 16, 38, 39). 743 Horizontally underthrust Indian continental lithosphere protrudes northward from the 744 Main Frontal Thrust over a distance of 400-800 km, varying along-strike (9-12, 16). B). 745 Horizontal cross-section at 110 km depth through the UU-P07 tomography model, 746 overlain by outlines of modern geology and geography. The yellow dotted line depicts 747 the outline of the northern margin of horizontally underthrust Indian continent below 748 Tibet, protruding ~800 km northward north of the Himalayan syntaxes, decreasing to 749 $\sim 400 \text{ km towards} \sim 90^{\circ}\text{E} (9, 11, 12)$

750

751 Fig. 3. Reconstructions of the diachronous onset of horizontal Indian underthrusting at

- 752 (A) 28 Ma; (B) 15 Ma, and (C) the Present Day, using the outline of horizontally
- vnderthrust continental lithosphere of India shown in Figure tomography, using the

kinematic reconstruction of Tibet and the Himalaya of reference (11), and India-Asiaconvergence following reference (21).

756

757 Fig. 4. Paleogeographic maps at the time of initial collision (~ 60 Ma (18, 19, 45)) and in 758 Gondwana fits at 155, corresponding to the timing of continental breakup in the Argo 759 Abyssal Plain between Northwest Australia and the conceptual Argoland continent (51), 760 for three end-member models discussed in the text. Models are placed in the 761 paleomagnetic reference frame of reference (100). A) Model C, with a fully continental 762 Greater India (19, 23, 24, 40); **B**) Model A, in which initial collision occurred with an 763 intra-oceanic subduction zone around the equator. The size of continental Greater India is 764 here constructed with a 40 Ma closure age of the remaining oceanic lithosphere (8, 25-28, 765 52); Model C), in which 60 Ma collision occurs between a microcontinent that broke off Northern India in the Cretaceous, opening a Greater India Basin in its wake (11, 29). 766 767 AAP = Argo Abyssal Plain; CRFZ = Cape Range Fracture Zone; KLA = Kohistan-768 Ladakh Arc; PAO = Pakistan Ophiolites; TH = Tibetan Himalaya; WBB = West Burma 769 Block; WFZ = Wallaby Fracture Zone; XFB = Xigaze Forearc Basin.

770

Fig. 5. Tectonic map of the India-Asia collision zone, modified after reference (11). Mct
Main Central Thrust; mft = Main Frontal Thrust; RRF = Red River Fault; std = South
Tibetan Detachment.

774

Fig. 6. A) Tectonic map of the Himalaya and Tibet, simplified after references (58, 85,

86). **B**) Schematic cross section through the Himalayas and southern Tibet, modified

from reference (8). ATF = Altyn Tagh Fault; GCT = Great Counter Thrust; GT =

778 Gangdese Thrust; IYSZ = Indus-Yarlung Suture Zone; KF = Karakoram Fault; MCT =

779 Main Central Thrust; MFT = Main Frontal Thrust; MHT = Main Himalayan Thrust; STD

780 = South Tibetan Detachment.

782 Fig. 7. Conceptual evolution of Himalayan architecture if A) all Eocene-early Miocene 783 India-Asia convergence is accommodated to the north of the Himalaya. In this case, the 784 MCT can have formed when the GH rocks decoupled from their original Indian lower 785 crustal and lithospheric underpinnings, or **B**), all or part of the Eocene-early Miocene 786 India-Asia convergence is accommodated within the Himalaya. In this case, the MCT is 787 an out-of-sequence thrust that formed within the early Miocene Himalayan fold-thrust 788 belt and Eocene-Miocene units that may have accreted below the Greater Himalaya have 789 been removed by subduction erosion.

790

- 791 Fig. 8. Cartoon illustrating geometrical relationships between diachronous slab
- detachment and onset of horizontal Indian continental lithospheric underthrusting below
- Tibet between 25 and 13 Ma, and geological expressions in the Tibetan Plateau.

References

191	
798	1. Vlaar, N, Wortel, M. Lithospheric aging, instability and subduction.
799	<i>Tectonophysics</i> . 1976; 32 (3-4): 331-51.
800	2. Cloos, M. Lithospheric buoyancy and collisional orogenesis: Subduction of
801	oceanic plateaus, continental margins, island arcs, spreading ridges, and seamounts.
802	Geological Society of America Bulletin. 1993; 105(6): 715-37.
803	3. Molnar, P, England, P, Martinod, J. Mantle dynamics, uplift of the Tibetan
804	Plateau, and the Indian monsoon. Reviews of Geophysics. 1993; 31(4): 357-96.
805	4. Su, T, Spicer, RA, Li, S-H, <i>et al.</i> Uplift, climate and biotic changes at the
806	Eocene–Oligocene transition in south-eastern Tibet. <i>National Science Review</i> . 2019; 6 (3):
807	495-504.
808	5. Xia, L, Li, X, Ma, Z, <i>et al.</i> Cenozoic volcanism and tectonic evolution of the
809	Tibetan plateau. Gondwana Research. 2011; 19(4): 850-66.
810	6. Sun, X, Lu, Y, Li, Q, et al. A downgoing Indian lithosphere control on along-
811	strike variability of porphyry mineralization in the Gangdese belt of southern Tibet.
812	<i>Economic Geology</i> . 2021; 116 (1): 29-46.
813	7. Nomade, S, Renne, PR, Mo, X, et al. Miocene volcanism in the Lhasa block,
814	Tibet: spatial trends and geodynamic implications. Earth and Planetary Science Letters.
815	2004; 221 (1-4): 227-43.
816	8. Kapp, P, DeCelles, PG. Mesozoic–Cenozoic geological evolution of the
817	Himalayan-Tibetan orogen and working tectonic hypotheses. American Journal of
818	Science. 2019; 319 (3): 159-254.
819	9. Li, J, Song, X. Tearing of Indian mantle lithosphere from high-resolution seismic
820	images and its implications for lithosphere coupling in southern Tibet. Proceedings of the
821	<i>National Academy of Sciences</i> . 2018; 115 (33): 8296-300.
822	10. Chen, M, Niu, F, Tromp, J, et al. Lithospheric foundering and underthrusting
823	imaged beneath Tibet. Nature communications. 2017; 8(1): 1-10.
824	11. van Hinsbergen, DJJ, Lippert, PC, Li, S, et al. Reconstructing Greater India:
825	Paleogeographic, kinematic, and geodynamic perspectives. <i>Tectonophysics</i> . 2019; 760:
826	69-94.
827	12. Agius, MR, Lebedev, S. Tibetan and Indian lithospheres in the upper mantle
828	beneath Tibet: Evidence from broadband surface-wave dispersion. Geochemistry,
829	Geophysics, Geosystems. 2013; 14(10): 4260-81.
830	13. Replumaz, A, Negredo, AM, Villaseñor, A, et al. Indian continental subduction
831	and slab break-off during Tertiary collision. Terra Nova. 2010; 22: 290-6.
832	14. Nabelek, J, Hetenyi, G, Vergne, J, et al. Underplating in the Himalaya-Tibet
833	collision zone revealed by the Hi-CLIMB experiment. Science. 2009; 325(5946): 1371-4.
834	15. Styron, R, Taylor, M, Sundell, K. Accelerated extension of Tibet linked to the
835	northward underthrusting of Indian crust. Nature Geoscience. 2015; 8(2): 131-4.
836	16. Qayyum, A, Lom, N, Advokaat, EL, et al. Subduction and slab detachment under
837	moving trenches during ongoing India- Asia convergence. Earth and Space Science Open
838	Archive. 2022: 45.

839 17. Webb, AAG, Guo, H, Clift, PD, et al. The Himalaya in 3D: Slab dynamics 840 controlled mountain building and monsoon intensification. Lithosphere. 2017. 841 An, W, Hu, X, Garzanti, E, et al. New precise dating of the India-Asia collision in 18. 842 the Tibetan Himalaya at 61 Ma. *Geophysical Research Letters*. 2021; **48**(3): 843 e2020GL090641. 844 19. Hu, X, Garzanti, E, Wang, J, et al. The timing of India-Asia collision onset -845 Facts, theories, controversies. Earth-Science Reviews. 2016; 160: 264-99. 846 20. van Hinsbergen, DJJ, Steinberger, B, Doubrovine, PV, et al. Acceleration and 847 deceleration of India-Asia convergence since the Cretaceous: Roles of mantle plumes and 848 continental collision. Journal of Geophysical Research. 2011; 116(B6). 849 DeMets, C, Merkouriev, S. Detailed reconstructions of India-Somalia Plate 21. 850 motion, 60 Ma to present: implications for Somalia Plate absolute motion and India-851 Eurasia Plate motion. Geophysical Journal International. 2021; 227(3): 1730-67. 852 22. van Hunen, J, Allen, MB. Continental collision and slab break-off: A comparison 853 of 3-D numerical models with observations. *Earth and Planetary Science Letters*. 2011; 854 302(1-2): 27-37. 855 23. Searle, MP. Timing of subduction initiation, arc formation, ophiolite obduction 856 and India-Asia collision in the Himalaya. Geological Society, London, Special 857 Publications. 2018; 483: SP483. 8. 858 24. Ingalls, M, Rowley, DB, Currie, B, et al. Large-scale subduction of continental 859 crust implied by India-Asia mass-balance calculation. *Nature Geoscience*. 2016; 9(11): 860 848-53. 861 25. Tapponnier, P, Mattauer, M, Proust, F, et al. Mesozoic ophiolites, sutures, and arge-scale tectonic movements in Afghanistan. Earth and Planetary Science Letters. 862 863 1981; 52(2): 355-71. 864 26. Aitchison, JC, Ali, JR, Davis, AM. When and where did India and Asia collide? 865 Journal of Geophysical Research. 2007; 112(B5). 866 Martin, CR, Jagoutz, O, Upadhyay, R, et al. Paleocene latitude of the Kohistan-27. 867 Ladakh arc indicates multistage India-Eurasia collision. Proceedings of the National 868 Academy of Sciences. 2020; 117(47): 29487-94. 869 28. Jagoutz, O, Royden, L, Holt, AF, et al. Anomalously fast convergence of India 870 and Eurasia caused by double subduction. Nature Geoscience. 2015; 8(6): 475-8. 871 29. van Hinsbergen, DJJ, Lippert, PC, Dupont-Nivet, G, et al. Greater India Basin 872 hypothesis and a two-stage Cenozoic collision between India and Asia. Proc Natl Acad 873 Sci USA. 2012; 109(20): 7659-64. 874 Cawood, PA, Kröner, A, Collins, WJ, et al. Accretionary orogens through Earth 30. 875 history. Geological Society, London, Special Publications. 2009; 318(1): 1-36. 876 van Hinsbergen, DJJ, Schouten, TLA. Deciphering paleogeography from orogenic 31. 877 architecture: constructing orogens in a future supercontinent as thought experiment. 878 American Journal of Science. 2021; 321: 955-1031. 879 Borneman, NL, Hodges, KV, Van Soest, MC, et al. Age and structure of the 32. 880 Shyok suture in the Ladakh region of northwestern India: implications for slip on the 881 Karakoram fault system. *Tectonics*. 2015; 34(10): 2011-33. 882 Ding, L, Qasim, M, Jadoon, IAK, et al. The India-Asia collision in north 33. 883 Pakistan: Insight from the U-Pb detrital zircon provenance of Cenozoic foreland basin. 884 Earth and Planetary Science Letters. 2016; 455: 49-61.

885	34. Rowley, DB. Comparing Paleomagnetic Study Means with Apparent Wander
886	Paths: A Case Study and Paleomagnetic Test of the Greater India versus Greater Indian
887	Basin Hypotheses. Tectonics. 2019; 38: 722-40.
888	35. Yuan, J, Yang, Z, Deng, C, et al. Rapid drift of the Tethyan Himalaya terrane
889	before two-stage India-Asia collision. National Science Review. 2021; 8(7): nwaa173.
890	36. Jadoon, UF, Huang, B, Shah, SA, et al. Multi-stage India-Asia collision:
891	Paleomagnetic constraints from Hazara-Kashmir syntaxis in the western Himalaya. GSA
892	Bulletin. 2021.
893	37. Yang, T, Jin, J, Bian, W, et al. Precollisional latitude of the Northern Tethyan
894	Himalaya from the Paleocene redbeds and its implication for greater India and the India-
895	Asia collision. Journal of Geophysical Research: Solid Earth. 2019; 124(11): 10777-98.
896	38. Parsons, AJ, Hosseini, K, Palin, R, et al. Geological, geophysical and plate
897	kinematic constraints for models of the India-Asia collision and the post-Triassic central
898	Tethys oceans. Earth-Science Reviews. 2020: 103084.
899	39. Van der Voo, R, Spakman, W, Bijwaard, H. Tethyan subducted slabs under India.
900	Earth and Planetary Science Letters. 1999; 171(1): 7-20.
901	40. Replumaz, A, Tapponnier, P. Reconstruction of the deformed collision zone
902	Between India and Asia by backward motion of lithospheric blocks. Journal of
903	Geophysical Research: Solid Earth. 2003; 108(B6).
904	41. van Hinsbergen, DJJ, Kapp, P, Dupont-Nivet, G, et al. Restoration of Cenozoic
905	deformation in Asia and the size of Greater India. <i>Tectonics</i> . 2011; 30 (5): n/a-n/a.
906	42. Long, S, McQuarrie, N, Tobgay, T, et al. Geometry and crustal shortening of the
907	Himalayan fold-thrust belt, eastern and central Bhutan. Geological Society of America
908	Bulletin. 2011; 123 (7-8): 1427-47.
909	43. Patriat, P, Achache, J. India-Eurasia collision chronology has implications for
910	crustal shortening and driving mechanism of plates. <i>Nature</i> . 1984; 311 : 615-21.
911	44. Hu, X, Garzanti, E, Moore, T, <i>et al.</i> Direct stratigraphic dating of India-Asia
912	collision onset at the Selandian (middle Paleocene, 59 ± 1 Ma). <i>Geology</i> . 2015; 43 (10):
913	859-62.
914	45. Guillot, S, Mahéo, G, de Sigoyer, J, et al. Tethyan and Indian subduction viewed
915	from the Himalayan high- to ultrahigh-pressure metamorphic rocks. <i>Tectonophysics</i> .
916	2008; 451 (1-4): 225-41.
917	46. McKenzie, D, Priestley, K. The influence of lithospheric thickness variations on
918	continental evolution. <i>Lithos</i> . 2008; 102 (1-2): 1-11.
919	47. England, P, Houseman, G. Extension during continental convergence, with
920	application to the Tibetan Plateau. Journal of Geophysical Research: Solid Earth. 1989;
921	94 (B12): 17561-79.
922	48. Replumaz, A, Guillot, S, Villaseñor, A, et al. Amount of Asian lithospheric
923	mantle subducted during the India/Asia collision. Gondwana Research. 2013; 24(3-4):
924	936-45.
925	49. Feng, J, Yao, H, Chen, L, et al. Massive lithospheric delamination in southeastern
926	Tibet facilitating continental extrusion. <i>National Science Review</i> . 2021.
927	50. van der Meer, DG, van Hinsbergen, DJJ, Spakman, W. Atlas of the underworld:
928	Slab remnants in the mantle, their sinking history, and a new outlook on lower mantle
929	viscosity. Tectonophysics. 2018; 723: 309-448.

930 51. Gibbons, AD, Barckhausen, U, van den Bogaard, P, et al. Constraining the 931 Jurassic extent of Greater India: Tectonic evolution of the West Australian margin. 932 Geochemistry Geophysics Geosystems. 2012; 13. 933 52. Westerweel, J, Roperch, P, Licht, A, et al. Burma Terrane part of the Trans-934 Tethyan arc during collision with India according to palaeomagnetic data. *Nature* 935 Geoscience. 2019; 12(10): 863-8. 936 53. Isozaki, Y, Maruyama, S, Furuoka, F. Accreted oceanic materials in Japan. 937 Tectonophysics. 1990; 181(1-4): 179-205. 938 54. Agard, P, Yamato, P, Soret, M, et al. Plate interface rheological switches during 939 subduction infancy: Control on slab penetration and metamorphic sole formation. Earth 940 and Planetary Science Letters. 2016; 451: 208-20. 941 van Hinsbergen, DJJ, Torsvik, T, Schmid, SM, et al. Orogenic architecture of the 55. 942 Mediterranean region and kinematic reconstruction of its tectonic evolution since the 943 Triassic. Gondwana Research. 2020; 81: 79-229. 944 Ziabrev, SV, Aitchison, JC, Abrajevitch, AV, et al. Bainang Terrane, Yarlung-56. 945 Tsangpo suture, southern Tibet (Xizang, China): a record of intra-Neotethyan 946 subduction-accretion processes preserved on the roof of the world. Journal of the 947 Geological Society. 2004; 161(3): 523-39. 948 An, W, Hu, X, Garzanti, E. Discovery of Upper Cretaceous Neo-Tethyan trench 57. 949 deposits in south Tibet (Luogangcuo Formation). Lithosphere. 2018; 10(3): 446-59. 950 Guilmette, C, Hébert, R, Wang, C, et al. Geochemistry and geochronology of the 58. 951 metamorphic sole underlying the Xigaze Ophiolite, Yarlung Zangbo Suture Zone, South 952 Tibet. Lithos. 2009; 112(1-2): 149-62. 953 Garzanti, E. Stratigraphy and sedimentary history of the Nepal Tethys Himalaya 59. 954 passive margin. Journal of Asian Earth Sciences. 1999; 17(5-6): 805-27. 955 60. DeCelles, PG, Kapp, P, Gehrels, GE, et al. Paleocene-Eocene foreland basin 956 evolution in the Himalaya of southern Tibet and Nepal: Implications for the age of initial 957 India-Asia collision. Tectonics. 2014; 33(5): 824-49. 958 Carosi, R, Montomoli, C, Iaccarino, S. 20 years of geological mapping of the 61. 959 metamorphic core across Central and Eastern Himalayas. Earth-Science Reviews. 2018; 960 177: 124-38. 961 62. Hodges, KV. Tectonics of the Himalaya and southern Tibet from two 962 perspectives. Geological Society of America Bulletin. 2000; 112(3): 324-50. 963 Yin, A. Cenozoic tectonic evolution of the Himalayan orogen as constrained by 63. 964 along-strike variation of structural geometry, exhumation history, and foreland sedimentation. Earth-Science Reviews. 2006; 76(1-2): 1-131. 965 966 64. Smit, MA, Hacker, BR, Lee, J. Tibetan garnet records early Eocene initiation of 967 thickening in the Himalaya. Geology. 2014; 42(7): 591-4. 968 Grujic, D, Casey, M, Davidson, C, et al. Ductile extrusion of the Higher 65. 969 Himalayan Crystalline in Bhutan: evidence from quartz microfabrics. *Tectonophysics*. 970 1996; **260**(1-3): 21-43. 971 66. Khan, I, Clyde, W. Lower Paleogene Tectonostratigraphy of Balochistan: 972 Evidence for Time-Transgressive Late Paleocene-Early Eocene Uplift. Geosciences. 973 2013; **3**(4): 466-501.

974 67. Qasim, M, Ahmad, J, Ding, L, et al. Integrated provenance and tectonic 975 implications of the Cretaceous-Palaeocene clastic sequence, Changla Gali, Lesser 976 Himalaya, Pakistan. Geological Journal. 2021; 56(9): 4747-59. 977 68. Gaina, C, van Hinsbergen, DJJ, Spakman, W. Tectonic interactions between India 978 and Arabia since the Jurassic reconstructed from marine geophysics, ophiolite geology, 979 and seismic tomography. Tectonics. 2015; 34(5): 875-906. 980 69. Gnos, E, Khan, M, Mahmood, K, et al. Bela oceanic lithosphere assemblage and 981 its relation to the Reunion hotspot. Terra Nova. 1998; 10(2): 90-5. 982 Robinson, DM, DeCelles, PG, Copeland, P. Tectonic evolution of the Himalayan 70. 983 thrust belt in western Nepal: Implications for channel flow models. Geological Society of 984 America Bulletin. 2006; 118(7-8): 865-85. 985 Beaumont, C, Jamieson, RA, Nguyen, M, et al. Himalayan tectonics explained by 71. 986 extrusion of a low-viscosity crustal channel coupled to focused surface denudation. 987 Nature. 2001; 414(6865): 738-42. 988 Jagoutz, O, Bouilhol, P, Schaltegger, U, et al. The isotopic evolution of the 72. 989 Kohistan Ladakh arc from subduction initiation to continent arc collision. Geological 990 Society, London, Special Publications. 2019; 483(1): 165-82. 991 Orme, DA. Burial and exhumation history of the Xigaze forearc basin, Yarlung 73. 992 suture zone, Tibet. Geoscience Frontiers. 2019; 10(3): 895-908. 993 74. Einsele, G, Liu, B, Dürr, S, et al. The Xigaze forearc basin: evolution and facies 994 architecture (Cretaceous, Tibet). Sedimentary Geology. 1994; 90(1-2): 1-32. 995 Huang, W, van Hinsbergen, DJJ, Maffione, M, et al. Lower Cretaceous Xigaze 75. 996 ophiolites formed in the Gangdese forearc: Evidence from paleomagnetism, sediment 997 provenance, and stratigraphy. Earth and Planetary Science Letters. 2015; 415: 142-53. 998 Yin, A, Harrison, TM, Ryerson, F, et al. Tertiary structural evolution of the 76. 999 Gangdese thrust system, southeastern Tibet. Journal of Geophysical Research: Solid 1000 Earth. 1994; 99(B9): 18175-201. 1001 77. Maffione, M, van Hinsbergen, DJJ, Koornneef, LMT, et al. Forearc 1002 hyperextension dismembered the south Tibetan ophiolites. *Geology*. 2015; **43**(6): 475-8. 1003 Li, Y, Li, R, Robinson, P, et al. Detachment faulting in the Xigaze ophiolite 78. 1004 southern Tibet: New constraints on its origin and implications. Gondwana Research. 1005 2021; 94: 44-55. 1006 79. Yin, A, Harrison, TM. Geologic evolution of the Himalayan-Tibetan orogen. 1007 Annual Review of Earth and Planetary Sciences. 2000; 28(1): 211-80. 1008 Murphy, MA, Yin, A, Harrison, TM, et al. Did the Indo-Asian collision alone 80. 1009 create the Tibetan plateau? Geology. 1997; 25(8). 1010 Li, S, van Hinsbergen, DJ, Najman, Y, et al. Does pulsed Tibetan deformation 81. 1011 correlate with Indian plate motion changes? Earth and Planetary Science Letters. 2020; 1012 **536**: 116144. 1013 82. Cowgill, E. Cenozoic right-slip faulting along the eastern margin of the Pamir 1014 salient, northwestern China. Geological Society of America Bulletin. 2010; 122(1-2): 1015 145-61. 1016 Bullen, M, Burbank, D, Garver, J. Building the northern Tien Shan: Integrated 83. 1017 thermal, structural, and topographic constraints. The Journal of Geology. 2003; 111(2):

1018 149-65.

Xiao, G, Guo, Z, Dupont-Nivet, G, et al. Evidence for northeastern Tibetan 1019 84. 1020 Plateau uplift between 25 and 20 Ma in the sedimentary archive of the Xining Basin, 1021 Northwestern China. Earth and Planetary Science Letters. 2012; 317: 185-95. 1022 85. DeCelles, PG, Kapp, P, Quade, J, et al. Oligocene-Miocene Kailas basin, southwestern Tibet: Record of postcollisional upper-plate extension in the Indus-Yarlung 1023 1024 suture zone. Geological Society of America Bulletin. 2011; 123(7-8): 1337-62. 1025 Leary, R, Orme, DA, Laskowski, AK, et al. Along-strike diachroneity in 86. 1026 deposition of the Kailas Formation in central southern Tibet: Implications for Indian slab 1027 dynamics. Geosphere. 2016; 12(4): 1198-223. 1028 87. Li, S, Advokaat, EL, van Hinsbergen, DJJ, et al. Paleomagnetic constraints on the 1029 Mesozoic-Cenozoic paleolatitudinal and rotational history of Indochina and South China: 1030 Review and updated kinematic reconstruction. Earth-Science Reviews. 2017; 171: 58-77. 1031 Bagheri, S, Gol, SD. The Eastern Iranian Orocline. Earth-Science Reviews. 2020: 88. 1032 103322. 1033 89. Coleman, M, Hodges, K. Evidence for Tibetan plateau uplift before 14 Myr ago 1034 from a new minimum age for east-west extension. Nature. 1995; 374(6517): 49-52. 1035 90. Gan, W, Molnar, P, Zhang, P, et al. Initiation of clockwise rotation and eastward 1036 transport of southeastern Tibet inferred from deflected fault traces and GPS observations. 1037 GSA Bulletin. 2021. 1038 Taylor, M, Yin, A. Active structures of the Himalayan-Tibetan orogen and their 91. 1039 relationships to earthquake distribution, contemporary strain field, and Cenozoic 1040 volcanism. Geosphere. 2009; 5(3): 199-214. 1041 92. Clark, MK, Royden, LH. Topographic ooze: Building the eastern margin of Tibet 1042 by lower crustal flow. Geology. 2000; 28(8). 1043 van Hinsbergen, DJJ, Spakman, W, de Boorder, H, et al. Arc-type magmatism 93. 1044 due to continental-edge plowing through ancient subduction-enriched mantle. 1045 Geophysical Research Letters. 2020; 47(9): e2020GL087484. 1046 Shen, T, Wang, G, Replumaz, A, et al. Miocene subsidence and surface uplift of 94. 1047 southernmost Tibet induced by Indian subduction dynamics. Geochemistry, Geophysics, 1048 Geosystems. 2020; 21(10): e2020GC009078. 1049 Capitanio, FA, Morra, G, Goes, S, et al. India-Asia convergence driven by the 95. 1050 subduction of the Greater Indian continent. Nature Geoscience. 2010; 3(2): 136-9. 1051 Vaes, B, Gallo, LC, van Hinsbergen, DJ. On pole position: causes of dispersion of 96. 1052 the paleomagnetic poles behind apparent polar wander paths. Earth and Space Science 1053 Open Archive. 2022; preprint. 1054 Saylor, JE, Sundell, KE. Quantifying comparison of large detrital geochronology 97. 1055 data sets. Geosphere. 2016; 12(1): 203-20. 1056 Wei, SS, Shearer, PM, Lithgow-Bertelloni, C, et al. Oceanic plateau of the 98. Hawaiian mantle plume head subducted to the uppermost lower mantle. Science. 2020; 1057 1058 **370**(6519): 983-7. 1059 99. Amaru, M. Global travel time tomography with 3-D reference models: Utrecht 1060 University; 2007. 1061 100. Torsvik, TH, Van der Voo, R, Preeden, U, et al. Phanerozoic polar wander, 1062 palaeogeography and dynamics. Earth-Science Reviews. 2012; 114(3-4): 325-68.

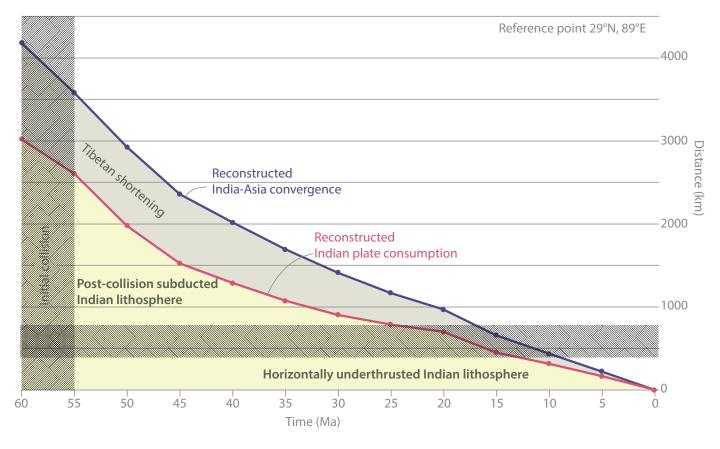
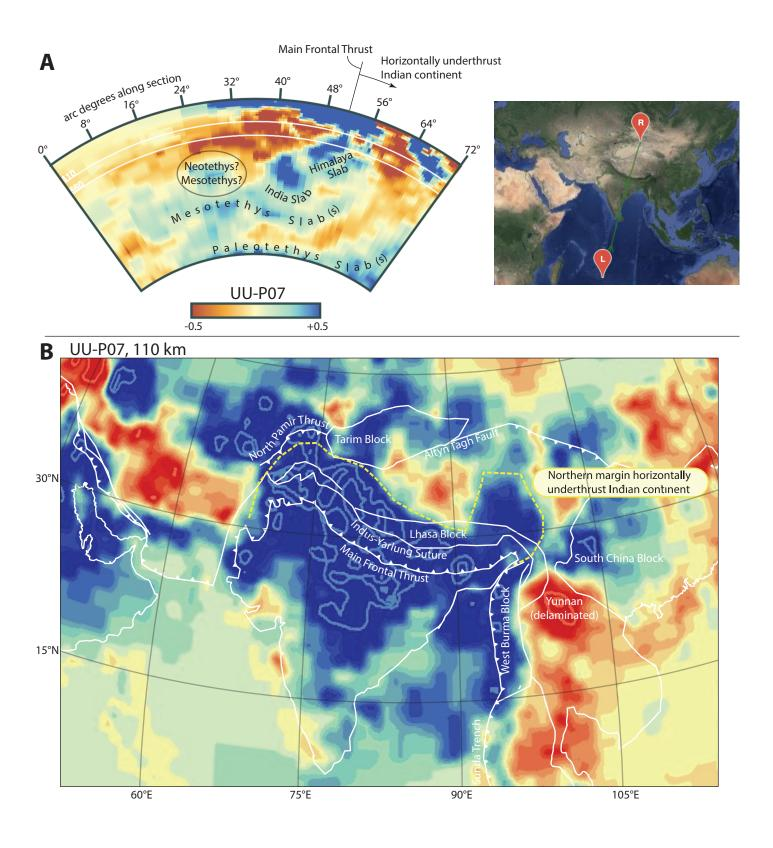


Figure 1





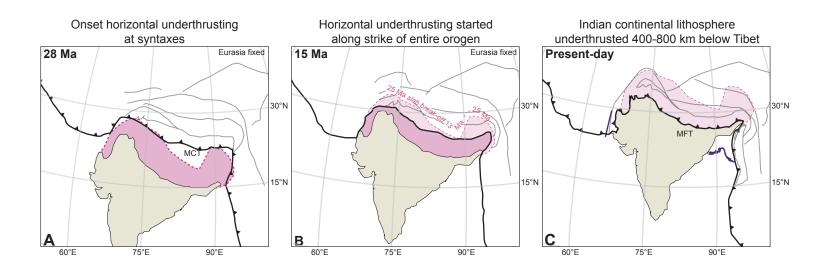


Figure 3

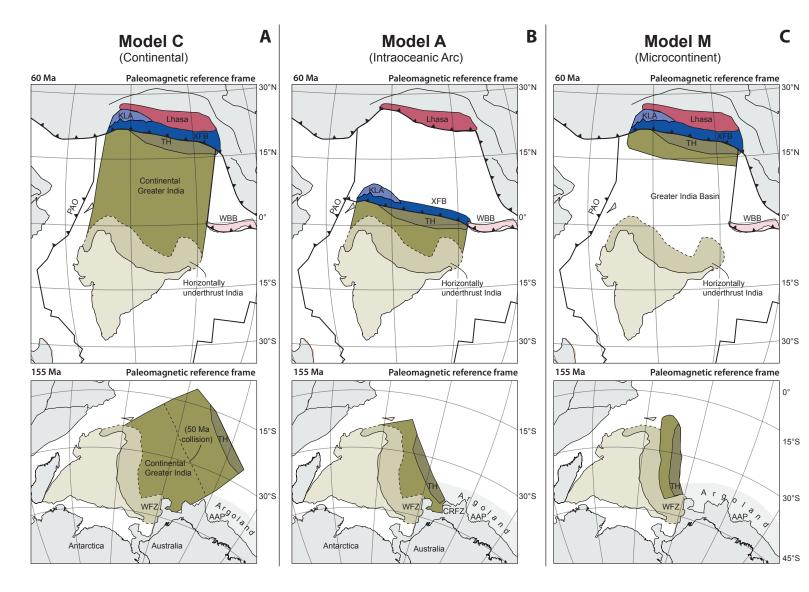


Figure 4

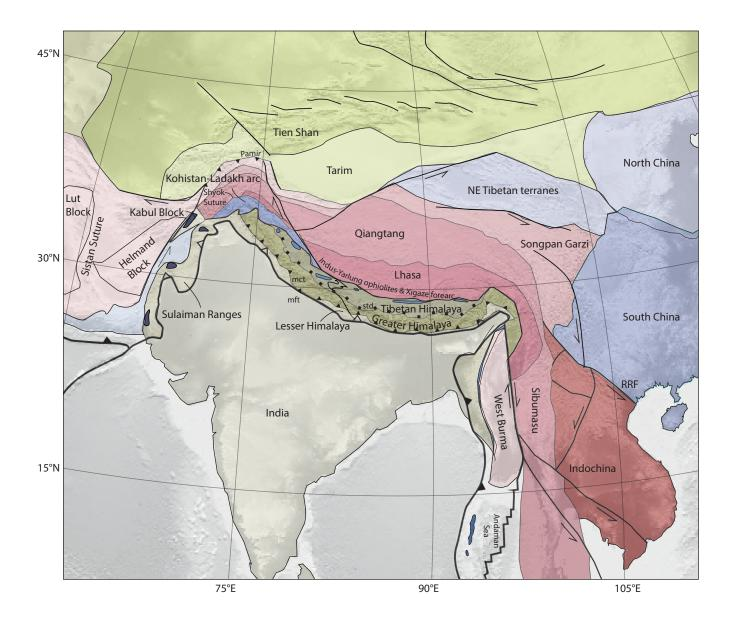
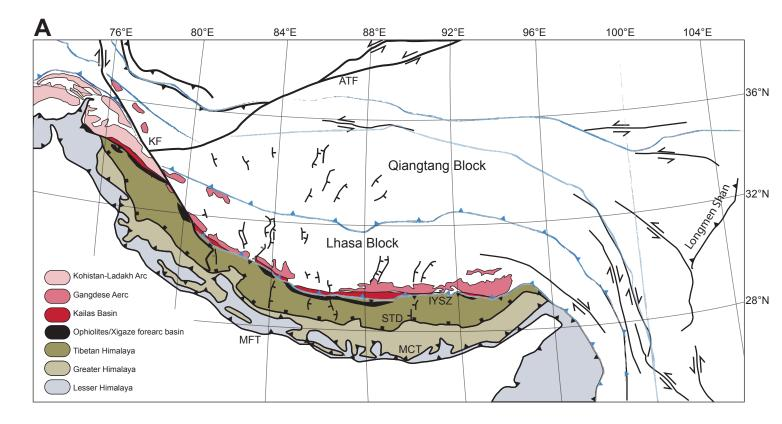


Figure 5



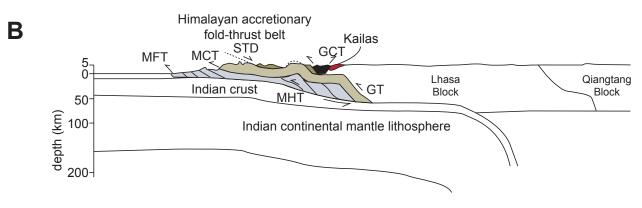
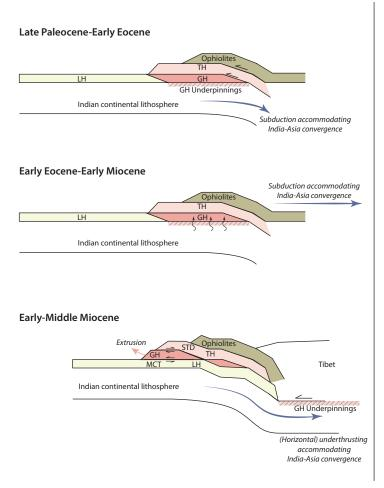


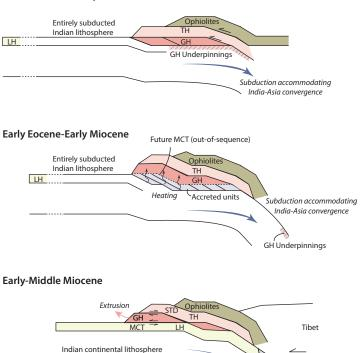
Figure 6

A. Eocene-Miocene India-Asia convergence accommodated to the north of the Himalaya



B. Eocene-Miocene India-Asia convergence (partly) accommodated within the Himalaya

Late Paleocene-Early Eocene



accommodating India-Asia convergence

(Horizontal) underthrusting

Figure 7

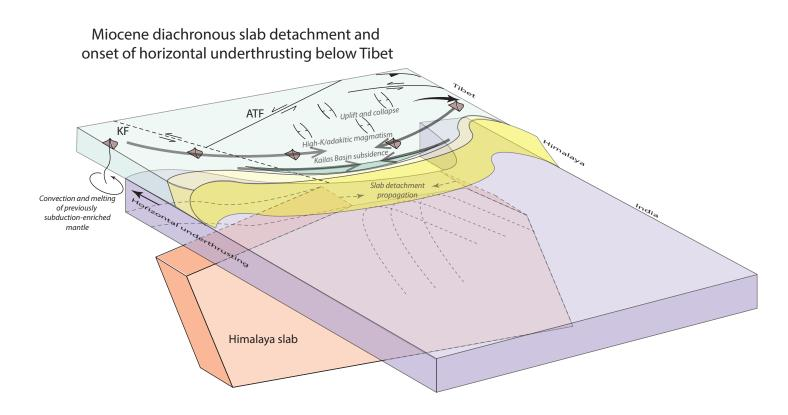


Figure 8