This manuscript is a EarthArXiv preprint and has been submitted for publication in the Journal of the Geological Society. Please note that the manuscript is under review and it has not yet been formally accepted for publication. Subsequent versions of this manuscript may, thus, have slightly different content. If accepted, the final version of this manuscript will be available via the 'Peer-reviewed Publication DOI' link on the right-hand side of this webpage. Please feel free to contact any of the authors; we welcome feedback.

# The enigma of the Albian Gap: spatial variability and the competition between salt expulsion and extension

Leonardo M. Pichel\* and Christopher A-L. Jackson

Basins Research Group (BRG), Department of Earth Science and Engineering, Imperial College London, South Kensington Campus, SW7 2BP, United Kingdom

#### Abstract

The Albian Gap is a uniquely large (up to 65 km wide and >450 km long), enigmatic salt-related structure in the Santos Basin, offshore Brazil. It is located near the basin margin and trends NE (i.e. sub-parallel to the Brazilian coastline). The gap is characterized by a near-complete absence of Albian strata above depleted Aptian salt. Its most remarkable feature is an equivalently large, equally as enigmatic, seawarddipping, supra-salt rollover that contains a post-Albian sedimentary succession that is up to 9 km thick. Due to its unique geometry, size, and counter-regional aspect, the origin and evolution of the Albian Gap has been the centre of debate for >25 years. This debate revolves around two competing models; i.e. did it form due to thin-skinned (i.e. supra-salt) extension, or progradational loading and salt expulsion? The extension-driven model states that the Albian Gap (and overlying rollover) formed due to post-Albian gravity-driven extension accommodated by slip on a large, counterregional, listric normal fault (the Cabo Frio Fault). Conversely, the expulsion-driven hypothesis states that the Albian Gap was established earlier, during the Albian, and that post-Albian deformation was controlled by differential loading, vertical subsidence, and basinward salt expulsion in the absence of significant lateral extension. This study utilizes a large (c. 76,000 km<sup>3</sup>), dense (4-8 km line spacing), depth-migrated, 2D seismic dataset that fully covers and which thus permits, for the first time, a detailed, quasi-3D structural analysis of the entire Albian Gap. In this study we focus on: i) the evolution of base-salt relief and the original salt thickness variations; and ii) the geometry of the post-Albian rollover, and its related faults and salt structures. To constrain the kinematics of the Albian Gap, and how this relates to the evolution of the base-salt relief, we also apply novel structural restoration workflows that incorporate flexural isostasy, in addition to a detailed, sequential reconstruction of the intra-gap rollover sequences. Our results show that the geometry and kinematics of the Albian Gap vary along-strike, and that both post-Albian extension and expulsion

play a significant role in its evolution. Seaward-dipping growth wedges, salt rollers, and listric normal faults record extension, whereas sigmoidal wedges, halokinetic sequences, and upturned near-diapir flaps, the latter two associated with large diapirs bounding the downdip edge of the gap, record basinward salt expulsion and inflation. Where the Albian gap is relatively wide (>50 km), these processes alternate and operate at approximately equal proportions. Our results are consistent with the amount of basinward translation inferred from the analysis of ramp-syncline basins located downdip on the São Paulo Plateau. Our results seemingly reconcile one of the longest-running debates in salt tectonics, as well as having more general implications for understanding the regional kinematics and dynamics of salt-related structures in other salt basins, in particular the controls on the development of large, counter-regional faults.

#### 1 **1. Introduction**

2 Salt-bearing passive margins are typified by kinematically-linked domains of updip extension, midslope translation, and downdip contraction and/or salt advance (e.g. 3 Rowan et al., 2004; Peel 2014; Jackson et al., 2015; Jackson and Hudec, 2017). Each 4 5 of these domains are associated with a complex and variable suite of salt structures. 6 Updip areas of extension are characterized by reactive diapirs, salt rollers, and saltdetached, listric normal faults, whereas downdip areas of contraction are dominated 7 by salt-cored (buckle) folds, thrusts, and actively rising, squeezed diapirs. Intermediate 8 translational domains can have both styles of deformation when developed above 9 variable base-salt relief (Brun and Fort, 2011; Jackson et al., 2015; Dooley et al., 2016; 10 2018; Pichel et al., 2019b,c). One of the largest and perhaps the most controversial 11 salt structures is the Albian Gap in the Santos Basin, Brazil. It trends NE, is up to 65 12 km wide in its south-central part, and extends sub-parallel to the Brazilian margin for 13 nearly the entire length of the Santos Basin (c. 450 km long). The gap is located at the 14 boundary between the extensional and translational domains, and is characterized by 15 the near-complete absence of Albian strata and an equally large, up to 55 km wide, 16 Late Cretaceous-Paleogene counter-regional (i.e. basinward-dipping) rollover that 17 overlies depleted Aptian salt (Fig. 1) (Demercian et al., 1993; Mohriak et al., 1995; 18 Davison et al., 2012; Guerra and Underhill., 2012; Fiduk and Rowan, 2012; Quirk et 19 al., 2012; Jackson et al., 2015). 20

Due to its unique size, geometry and counter-regional aspect, the Albian Gap has been the centre of debate for >25 years (Fig. 2). This debate revolves primarily around its origin and evolution, which have been variably described by either an *extension*-(Fig. 2a) and *expulsion-driven model* (Fig. 2b). Many authors propose an extensiondriven origin in which the rollover and the gap itself formed due to post-Albian gravity-

driven extension associated with slip on a large, counter-regional, salt-detached 26 normal fault, the Cabo Frio Fault (CFF, fig. 1), which accommodates 30-55 km of 27 lateral displacement (i.e. heave; Fig. 2a) (Cobbold and Szatmari, 1991; Demercian et 28 al., 1993; Mohriak et al., 1995; Davison et al., 2012; Guerra and Underhill., 2012; 29 Rowan and Ratcliff, 2012; Quirk et al., 2012). Others suggest an expulsion-driven 30 origin in which the gap was established earlier, during the Albian and post-Albian, with 31 deformation driven by differential loading, vertical subsidence, and basinward 32 expulsion of salt generating a post-Albian expulsion rollover. This model does not 33 34 require or invoke significant lateral extension or overburden translation (Szatmari et al., 1996; Ge et al., 1997; Gemmer et al., 2005; Krezcek et al 2007; Adam and 35 Krézsek, 2010; Jackson et al., 2015). Cross-section based restorations of the Albian 36 Gap have not yet resolved this debate, as the gap can be reasonably restored either 37 by post-Albian extension (Fig. 2a), or basinward salt expulsion following Albian 38 diapirism (Fig. 2b) (Rowan and Ratliff, 2012; Jackson et al., 2015). In the former model 39 (Fig. 2a), the post-Albian rollover is equivalent to the hanging wall of a counter-regional, 40 salt-detached normal fault, with diapirs and minibasins in its footwall translating 41 basinward for a distance equal to the fault heave. In the latter model (Fig. 2b), the 42 rollover is restored by basinward salt expulsion from a diapir that decreases in width 43 through time, and in which there is no lateral movement of basinward minibasins and 44 associated salt structures. 45

These two competing hypotheses are intrinsically related to another long-lived controversy, the general salt tectonics and structural evolution of the São Paulo Plateau, a large, basement-cored structural high located immediately downdip of the Albian Gap (Fig. 2b). In the extension-driven model, post-Albian extension within the Albian Gap is kinematically balanced by the lateral movement of salt and overburden

contraction on the São Paulo Plateau (Guerra and Underhill, 2012; Fiduk and Rowan,
2012; Quirk et al., 2012; Rowan and Ratliff, 2012). Conversely, in the expulsion-driven
model, post-Albian deformation is characterized by salt inflation and intense, intra-salt
deformation, but *not* significant overburden translation and contraction (Ge et al.,
1997; Gemmer et al., 2004; Jackson et al., 2015a,b).

Solving these debates is crucial to our understanding of the regional kinematics and 56 dynamics of salt-bearing passive margins and, thus, their geodynamic evolution (cf. 57 Jackson et al., 2015). Selecting the appropriate kinematic model will help us 58 geometrically balance basin-scale deformation, and constrain the timing, style, and 59 magnitude of salt movement, deformation, and sub-horizontal translation, the latter 60 typically being problematic due to cryptic diapir shortening and extension (Hossack et 61 al., 1995; Rowan and Ratliff., 2012; Jackson et al., 2015a). Understanding when and 62 how salt and its overburden deforms has important implications for hydrocarbon 63 exploration along salt-bearing margins, given it can help us constrain the location and 64 timing of hydrocarbon migration and trap formation, and the timing of deposition of key 65 petroleum system elements (e.g. source, reservoir, and seal rocks; Jackson et al., 66 2015; Allen et al., 2016; Pichel et al., 2018). 67

We present, for the first time, a detailed geometric and kinematic analysis of the Albian 68 Gap. Whereas most previous studies focused on only 1 or 2, dip-orientated (i.e. NW-69 trending) cross sections through the centre of the gap where it is widest (Demercian 70 et al., 1993; Mohriak et al., 1995; Ge et al., 1997; Fiduk and Rowan, 2012; Guerra and 71 72 Underhill, 2012; Jackson et al., 2015), we analyse several dip- and strike-oriented sections to understand its true 3D geometrical and possibly kinematic variability. We 73 74 use an extensive and modern, 2D depth-migrated seismic dataset. Small 2D line spacing (4-8 km) provides a dense, quasi-3D grid with which to analyse lateral and 75

vertical variations in base-salt relief, salt and growth strata geometries, and overburden faulting within the Albian Gap. In addition, we restore three cross-sections from different parts of the Albian Gap, focusing on the overlying post-Albian rollover, bounding salt structures, and detachment geometry. By doing this, we are able to constrain the contribution of different mechanisms (i.e. extension and expulsion) to the formation of the gap and, we hope, solve one of the longest-lived controversies in salt tectonics.

#### 83 2. Geological Setting

The Santos Basin covers c. 3.5x10<sup>5</sup> km<sup>2</sup> and is bound by the Cabo Frio High to the 84 northeast and by the Florianopolis Platform to the southwest (Mohriak et al., 1995; 85 Garcia et al., 2012). The basin originated as a rift during the Early Cretaceous in 86 response to the opening of the South Atlantic (e.g., Meisling et al., 2001; Modica and 87 Brush, 2004; Karner and Gambôa, 2007; Mohriak et al., 2008). Grabens and half-88 grabens were oriented predominantly NNE-NE due to ESE-SE directed extension and 89 were filled by largely Barremian, fluvial-lacustrine deposits that are overlain by an 90 early-to-middle Aptian, carbonate-dominated succession (Meisling et al., 2001; 91 Davison et al., 2012). The number of active faults and their rate of slip decreased 92 during the Aptian and, by the Late-Aptian, a c. 2.5-4 km thick salt succession was 93 deposited (De Freitas, 2006; Davison et al., 2012; Garcia et al., 2012). Salt deposition 94 was controlled by an inherited rift topography, resulting in marked spatial variations in 95 original salt thickness (Davison et al., 2012; Garcia et al., 2012; Rodriguez et al. 2018). 96 97 In sub-salt lows such as the Merluza Graben (Fig. 1b) (cf. Mohriak et al., 2010), salt was up to c. 4 km thick (Garcia et al., 2012; Lebit et al., 2019). Conversely, on sub-98 salt highs such as the Outer High (Fig. 1b), salt was only c. 1.5-2 km thick (Garcia et 99 al., 2012; Rodriguez et al., 2018). 100

During the early Albian, the Santos Basin experienced fully marine conditions due to 101 thermally induced, post-rift subsidence and a rise in eustatic sea-level. This resulted 102 in widespread deposition of a carbonate-dominated succession that was up to c. 1 km 103 thick updip and which thinned basinward to c. 200 m on the São Paulo Plateau (Fig. 104 1b) (Modica & Brush, 2004). During the late Albian, the basin tilted south-eastward, 105 inducing gravity gliding of the salt and its overburden. Salt-related deformation 106 produced numerous thin-skinned, predominantly basinward-dipping, salt-detached 107 normal faults that dismembered the Albian carbonate platform into rafts in the updip 108 extensional domain (zone of extension, fig. 1) (Demercian et al., 1993; Cobbold et al., 109 1995; Guerra and Underhill, 2012; Quirk et al., 2012). The Albian Gap, the focus of 110 our study, is located at the basinward (i.e. south-eastern) edge of the extensional 111 domain (Fig. 1). 112

Post-Albian sedimentation was characterized by margin-scale clastic progradation, 113 with sediments derived from the uplifting of the Serra do Mar mountain range (Fig. 1a) 114 115 (Modica & Brush, 2004). Most late Albian faults in the updip extension domain became 116 inactive by the end of the Albian and deformation migrated downdip into the Albian Gap and onto the São Paulo Plateau (SPP) (Fig. 1) (Quirk et al., 2012; Jackson et al. 117 2015a). Post-Albian salt tectonics was characterized by basinward salt evacuation 118 from the Albian Gap, local salt welding (Davison et al., 2012; Jackson et al., 2014; 119 2015a), and up to c. 30 km of overburden translation further downdip in the São Paulo 120 Plateau (Pichel et al., 2018; 2019c). The base-salt relief and salt thickness variations 121 associated with the inherited rift topography impacted salt tectonics on the São Paulo 122 Plateau, generating flow partition with localized contraction, extension and passive 123 diapirism (Garcia et al., 2012; Pichel et al., 2018; 2019c). 124

#### 125 **3.1 Dataset and Methods**

126

# 3.1. Seismic Data and Interpretation

127 We use a vast (c. 76,000 km<sup>2</sup> areal coverage), zero-phased processed, Kirchoff prestack depth-migrated 2D seismic dataset covering nearly the entire length of the 128 Santos Basin and the Albian Gap (Fig. 1). The 2D survey comprises NW- and NE-129 trending profiles that are oriented sub-parallel to the dip- and strike-direction of the 130 basin (and Albian Gap), respectively (Fig. 1c). Given the size of the Albian Gap, the 131 seismic dataset has a relatively small line spacing (c. 4 km and 8 km between dip- and 132 strike-orientated profiles, respectively), giving it a quasi-3D character. Seismic profiles 133 have a total record length of 16 km and we display images following the Society of 134 Economic Geologists (SEG) normal polarity convention, whereby a downward 135 increase in acoustic impedance is represented by a positive reflection event (white on 136 greyscale seismic sections) and a decrease in acoustic impedance by a negative 137 event (black on greyscale seismic section) (Brown, 2011). The seismic data almost 138 fully images the updip extensional domain and partly images the intermediate 139 translational and minibasin province (cf. Pichel et al., 2018; 2019; Lebit et al 2019), 140 intersecting the updip portion of the 3D seismic dataset used by Jackson et al. (2015b) 141 and Pichel et al. (2018; 2019) (Fig. 1). 142

We mapped base- and top-salt based on their distinct seismic expression and overburden geometries (Fig. 3). As we did not have direct access to borehole data, mapping of key post-salt horizons were based on their tectono- and seismicstratigraphic significance, with age-calibration provided by a number of recently published, borehole-constrained cross-sections (Garcia et al., 2012; Guerra and Underhill., 2012; Quirk et al., 2012; Hadler-Jacobsen et al., 2014; Jackson et al., 2015a; Rodriguez et al., 2018). We mapped an Top Albian unconformity (blue) to outline the geometry and extent of the Albian Gap (Fig. 4), and a prominent Paleogene
regional unconformity (yellow) that marks the end of bulk salt deformation across most
of the basin (cf. Fiduk and Rowan, 2012; Garcia et al., 2012; Guerra and Underhill,
2012; Jackson et al., 2015b). We also mapped key post-Albian (Upper CretaceousPaleocene) horizons within the Albian Gap rollover to constrain its present structural
style and to infer its evolution via isopach (thickness map) analysis.

156

# 3.2. Restorations

To restore geometries imaged on seismic reflection profiles we combine decompaction 157 and unfolding by simple vertical shear, and move-on-fault algorithms, following 158 established restoration workflows for salt-related deformation (cf. Rowan and Ratliff 159 2012). Instead of restoring only a single profile (Ge et al., 1997; Rowan and Ratliff, 160 2012; Guerra and Underhill, 2012; Jackson et al., 2015), we perform 2D structural 161 restorations of three of the most representative profiles from the Albian Gap. We 162 restore these profiles to a gently-dipping, clinoform-like seabed that is characteristic 163 of many prograding clastic slopes (cf. Hadler-Jacobsen et al. 2014); by doing this, we 164 incorporate geologically more realistic geometries not applied in previous restorations 165 of the Albian Gap. Although commonly gentle (c. 1°), the foresets of margin-scale 166 prograding clinoforms can reach up to 16° (Patruno et al., 2015), dipping 0.5-2° and 167 being c. 50-300m tall in the study-area (see present-day seabed, figs. 6-10). Thus, 168 previous workflows that restored post-Albian rollover horizons to a flat top (cf. Rowan 169 and Ratliff, 2012; Jackson et al., 2015) have likely distorted their original geometries, 170 171 as well as the gap itself. We reconstruct the approximate paleo-seabed through time using the present seabed as template and local erosional unconformities and toplaps 172 as additional constraints. Although estimating the paleobathymetry over time involves 173 some uncertainty, clear stratal terminations in and around the Albian Gap afford 174

confidence in our workflow and, we argue, allows a more accurate representation ofgrowth strata geometries than previous achieved.

We also incorporate flexural isostatic compensation in our restorations; we apply this 177 immediately after sequential decompaction of the stratigraphic succession. This allows 178 us to quantify and remove the effects of differential loading and basin subsidence, and 179 to provide more accurate estimates of the base-salt geometry, regional dip, and 180 related salt thickness through time. This ultimately permits us to establish the key 181 boundary conditions governing the evolution of the Albian Gap. The decompaction is 182 performed using the Sclater and Christie (1980) function and assumes a carbonate 183 184 (Albian) and siliciclastic (post-Albian) overburden; this is in agreement with boreholeconstrained studies in the area (Guerra and Underhill, 2012; Hadler-Jacobsen, 2014). 185 For the flexural isostasy, we use a crustal density of 2.78 g/cm<sup>3</sup> and lithospheric elastic 186 thickness (T<sub>e</sub>) of 5 km. We also test T<sub>e</sub> values of 1.5, 10 and 15 km but choose T<sub>e</sub> = 5 187 km as we (and others; Scotchman et al., 2006; 2010) argue this is a more valid 188 approximation for highly-stretched continental crust; the same value has been applied 189 by other studies focused on the geodynamic evolution of the Santos Basin (Garcia et 190 al., 2012; Rodriguez et al., 2019). We perform a detailed sequential restoration of the 191 central and most representative section within the Albian Gap involving 12 steps from 192 Aptian (top-salt) to present. We then restore additional sections back to the Albian and 193 Aptian; this allows us to constrain spatial variations in the original dimension of the 194 Albian Gap and the original Aptian salt thickness, and the overall basin geometry and 195 depth. 196

197 4. Albian Gap Structural Framework

198 The Albian Gap is c. 450 km long. It varies in width from 10-15 km in the northeast 199 (North Santos Basin) to 30-50 km in its central portion, widening to 65 km in its central-

200 south portion, before narrowing again to 15 km to the southwest (Figs. 4, 6-12). The gap is widest (c. 50-65 km) updip of the Sugar-Loaf and Tupi Sub-Highs (cf. Rodriguez 201 et al., 2018; Pichel et al. 2019), and where it is intersected by a large NNE-SSW-202 striking basement-involved fault (i.e. the Merluza Fault, Mohriak et al., 2011) in the 203 southwest (Figs. 3 and 4). The gap is associated with a post-Albian, basinward-dipping 204 rollover that is of equivalent length, 6-10 km thick, and up to 55 km wide. This rollover 205 206 overlies salt that is strongly depleted or apparently welded salt (Figs. 5a and 6-12). The salt layer ranges from nearly welded in places (<50 m thick) to an average of 100 207 208 m thick and up to 500 m thick salt rollers (Figs 5b and 6-8).

209

# 4.1. Salt and Fault Geometries

Counter to that previously described, the Albian Gap is not defined on its basinward 210 edge by a single, through-going (i.e. c. 450 km long), landward-dipping listric fault 211 (Cabo Frio Fault, cf. Mohriak et al., 1995; Guerra and Underhill, 2012; Fiduk and 212 Rowan, 2012; Quirk et al., 2012). It is instead bound by a series of smaller (4-12 km 213 long) fault segments and associated salt rollers (Figs. 6-11). Salt rollers occur within 214 or defining the outboard margin of the Albian Gap (R in figs. 6-11). The ones within 215 the gap are relatively small (200-500 m tall on average) (Figs. 6-8), although some are 216 up to 1.2 km tall (Fig. 12). Rollers bounding the seaward side of the gap are larger (1-217 1.5 km tall) than those within the gap but occur only in the northern and southern 218 sectors of the structure (Figs. 10-11). These rollers are broadly asymmetric and 219 triangular in shape, and are commonly defined on their landward sides by landward-220 221 dipping listric normal faults (Figs. 6-9), although basinward-dipping faults also occur in the north (Fig. 10) and south of the gap (Fig. 11). In some cases, both sides of the salt 222 rollers are flanked by different-age packages of wedge-shaped strata that towards 223 them. Such geometries have been described by Quirk and Pilcher (2012), who argue 224

they document a temporal switch in fault polarity from one diapir flank to the other
(Figs. 10-11) (so-called "flip-flop salt tectonics"; Quirk and Pilcher., 2012).

The dominant landward-dipping faults contain 0.4-1 km thick, basinward-thickening wedges in their hangingwall. Equivalent-age strata are thin or absent on their footwalls (Figs 6-7). Where strata are missing, we estimate fault heaves of c. 2-6 km using the width of their hangingwall growth wedges. Salt rollers and faults generally become younger, larger, and display greater displacement basinward as indicated by their progressively younger growth strata and their shallower tip heights (Figs. 6-9). This indicates that extension migrated basinward.

The basinward limit of the Albian Gap is, therefore, commonly defined by a partially-234 to-fully fault-bounded diapir (Figs. 6-7). Where the gap is relatively narrow (<30 km), 235 the diapir is asymmetric and triangular in cross-section, a geometry characteristic of 236 reactive (i.e. extensional) diapirs and/or salt rollers (cf. Vendeville and Jackson, 1992; 237 Jackson and Hudec, 2017) (Figs. 9-10). However, in the central portion of the gap, 238 where it is relatively wide (>30 km) (Fig. 6-8 and 11), the geometry and size of the 239 bounding diapir are markedly different and *cannot* be entirely explained by post-Albian 240 extension. In this location the diapirs are irregular and semi-circular in plan-view, 241 rather than linear like those seen to the north and south where extension dominates 242 (Figs. 3 and 5). The diapirs are 8-12 km wide, up to 4 km tall, and are *partially* defined 243 by a landward-dipping listric fault on their landward margins (Figs. 6-7). Locally 244 upturned and thinned strata are also observed near the tops of the diapirs on their 245 246 landward margins. In contrast, their basinward margins are *always* flanked by locally upturned and thinned strata (Figs. 6-7). In other cases, the diapirs are narrower (2-4 247 km wide), taller (>4.5 km) and have upturned and thinned strata on both of its flanks 248 with no evidence of extension (Fig. 8). This upturned strata can vary from km-scale, 249

so-called composite halokinetic sequences (i.e. CHSs) (cf. Giles and Rowan 2012; 250 Pichel and Jackson 2020) or multi-km upturned flaps (cf. 'megaflaps' of Rowan et al. 251 2016). Larger flaps are more common on the basinward flanks of the gap-bounding 252 diapirs, whereas CHSs typically occur on their landward sides, within the Albian Gap. 253 Both cases indicate that the diapirs bounding the central and widest portion of the 254 Albian Gap were largely influenced (Figs. 6-7) and, in places (Fig. 8), driven by a 255 256 combination of passive and active salt rise after an initial phase of reactive rise. Active and especially active rise are load-driven processes and, thus, can occur in the 257 258 absence of extension (Rowan et al., 2003; Jackson and Hudec, 2017). This suggests that both post-Albian differential loading and extension occurred within the Albian 259 Gap. 260

261

# 4.2. Rollover Geometries

In addition to the intra- and gap-bounding diapirs, the post-Albian rollover geometries also vary in terms of their geometry and origin (Figs. 6-8). They can be characterized by i) basinward-thickening wedges that expand towards landward-dipping, saltdetached (listric) normal faults (Figs. 6-9); or ii) sigmoidal wedges that are thicker in their centre, but which thin and downlap basinward towards the salt, onto 'stranded', intra-gap Albian blocks or the footwalls of salt rollers (Figs. 6-8).

Whereas the first geometry is readily linked to regional gravity-driven extension (Fig. 13a) (cf. Brun and Mauduit, 1997; Rowan et al., 1999; Jackson and Hudec, 2017), the second cannot be explained by the same process. Besides, similar sigmoidal, basinward-dipping and -thinning wedges occur landward of the Albian Gap where they clearly downlap the Albian interval (Fig. 7); this geometry cannot be readily explained by slip on a normal fault or, therefore, record extension. We interpret that these sigmoidal geometries are associated with prograding clinoforms that were later rotated by the deflation and basinward expulsion of salt (Fig. 13b) (cf. Ge et al., 1997; Jackson
and Hudec, 2017). They occur predominantly in the central-south portion of the Albian
gap where it is widest (>35 km, figs. 6-8). We make the key observations that the wider
the gap, the more abundant are the sigmoidal wedges, and the larger is the seawardbounding diapir (Figs. 6-7).

280 The Albian Gap lies downdip of the Serra do Mar mountain range (Fig. 1), which formed during the Late Cretaceous-Eocene, coeval with the formation of the Albian 281 Gap rollover (Mohriak et al., 1995; Guerra and Underhill, 2012). Continental uplift 282 resulted in erosion and basinward progradation clastic sediments into the Albian Gap 283 (Modica and Brush, 2004; Guerra and Underhill., 2012). Where the gap is wider and 284 prograding sigmoidal geometries abound, the post-Albian margin prograded further 285 seaward (Fig. 14). Where the gap is relatively narrow (<35 km), basinward-thickening 286 wedges dominate, indicating that, in these areas, the gap appeared to have formed 287 primarily in response to extension (Figs. 9-10). In summary, we show a positive 288 relationship between the amount of post-Albian shelf-margin progradation, the amount 289 of salt expulsion and thinning, and overall gap width. 290

291

## 4.3. Base-salt Structure and Polarity

292 Throughout most of the Albian Gap, the base of the salt presently dips gently (<1.5°) landward and salt-detached extension is controlled by landward-dipping normal faults 293 that are antithetic to the overall basinward direction of gravity-driven transport (Figs. 294 6-9). At its south and north portions, however, this changes. In its northern portion 295 where it narrows abruptly to <14 km, the gap is bound by a flip-flop roller and a 296 297 basinward-dipping normal fault (Fig. 10). In its southernmost portion, basinward of a major pre-salt rift structure, the Merluza Graben, the Albian Gap is bound on its 298 seaward side by basinward-dipping, salt-detached normal faults (Fig. 11). The Merluza 299

Fault has a throw of 3.5 km at the base-salt and is associated with the largest diapir (c. 8.5 km tall and 10 km wide) within the study-area (and possibly the entire basin, Fig. 3b). This suggests that the graben was a major structural low prior to and during (and possibly after) salt deposition, resulting in initially locally thickened salt (c. 2.5-4 km thick). Other small, landward-dipping, basement-involved sub-salt faults produced 0.5-1 km of structural relief at the base-salt and, thus, contribute to a regionally rugose base-salt beneath the Albian Gap (Figs. 3a and 6-9).

The thicker succession of Aptian salt within the Merluza Graben resulted in: i) partition 307 of salt flow with increased diapiric rise updip of the Albian Gap and, ii) a locally steeper, 308 basinward-dipping base-salt within the Albian Gap due to tilting of the footwall of the 309 Merluza Fault. The large (c. 10 km wide) diapir near the south-eastern edge of the 310 Merluza Graben produced an additional c. 10 km of separation of the Albian interval 311 given the diapir was growing *during* the Albian (i.e. Albian strata were not deposited 312 above it). Further basinward, the steeper basinward-dipping base-salt influenced the 313 style of salt-detached faulting here, which is predominantly synthetic (i.e. basinward-314 dipping) and in marked contrast to other areas of the Albian Gap. 315

#### 316 **5. Restoration**

#### 317

# 5.1. Kinematics on a salt-detached slope

Previous structural restorations of the Albian Gap were ambiguous, meaning that the Albian Gap could be restored by purely salt expulsion and vertical subsidence (expulsion-model), *or* regional extension (extension-model) (Rowan and Ratliff, 2012; Jackson et al. 2015). This ambiguity is at least partly due to the fact these restorations: i) have not incorporated the variable rollover stratal geometries (i.e. sigmoidal clinoforms associated with margin progradation vs. basinward-thickening wedges

associated with fault slip), ii) incrementally restored the rollover succession to a flat-324 top, distorting the original (i.e. syn-depositional) stratal geometries, iii) have not 325 included the effects of flexural isostasy, keeping the base-salt static through time, iv) 326 did not incorporate kinematic constraints provided by structural geometries seen 327 immediately downdip on the São Paulo Plateau. Here we present for the first time, a 328 detailed sequential restoration of the Albian Gap incorporating these aspects (Fig. 15). 329 In the main restored section (Fig. 7), the Albian Gap is presently c. 50 km wide. The 330 cumulative heave on faults flanked by basinward-thickening, fault slip-related wedges 331 documents c. 26 km of post-Albian extension (Fig. 15a-I). This is equivalent to c. 50% 332 of the current width of the gap, demonstrating that by Albian times the gap was already 333 there in the form of a c. 24 km wide, c. 2.8 km tall, and 90-100 km long reactive/passive 334 diapir (Fig. 15m). Early post-Albian sequences (g, h, j and l) were primarily associated 335 with basinward progradation of the basin margin by clinoform accretion (Figs. 6-8), 336 and vertical subsidence due to salt thinning and lateral expulsion. Overlying 337 sequences were predominantly affected by sub-horizontal extension of the 338 overburden (a-f and i; Fig. 15). Additional restored sections in the central portion of the 339 Albian Gap show that post-Albian extension varied from 26-28 km (+ 2 km) (Figs. 15 340 and 16). All restorations show that where it is presently widest, the gap was already 341 partly formed during the Albian in the form of a 24-30 km wide passive diapir (Figs. 14 342 and 15); this reactive diapir was initially narrower (<2 km) where the gap is presently 343 344 narrower (<30 km, fig. 16). Our restorations show that the variable present width of the Albian Gap was primarily controlled by the *original width* of the gap during the 345 Albian (i.e. Albian diapir). They also show that post-Albian extension in the central 346 portion of the Albian Gap (figs. 6-9) showed little along-strike variability (24-28 km, 347 348 according to our restorations; Figs 15-17). Extension nonetheless varied laterally

throughout the full length of the Albian Gap, being as little as 10-12 km in the northernmost portion where the gap is presently narrower (Fig. 10).

The measurements of extension have a small margin of error (5-10%), but nonetheless agree with estimates of 28-32 km of post-Albian translation of salt and overburden obtained from the analysis of ramp-syncline basins downdip on the São Paulo Plateau (Pichel et al., 2018). We argue that area was kinematically linked to the Albian Gap, being equivalent to its (mega)footwall.

356

#### 5.2. Loading and Flexural Isostasy

Flexural isostasy is associated with the long-wavelength effects driven by the isostatic 357 response of the crust to sediment loading (e.g. Roberts et al., 1998; Scotchman et al., 358 2008; Garcia et al., 2012). Flexural isostasy assumes that any load on the lithosphere 359 is supported by flexural bending stresses within the immediate area surrounding the 360 load. Applying flexural isostasy to structural restorations has been shown to yield the 361 most geologically realistic results in backstripping workflows (Roberts et al., 1998; 362 Scotchman et al., 2008). In the Santos Basin, the base-salt beneath and near the 363 Albian Gap presently dips 0.5-1.5° landward for at least 150 km in the dip direction 364 (Figs. 6-10), with the exception being the more strongly basinward-dipping footwall of 365 the Merluza Fault in the south (section 4.3, fig. 11). This is anomalous when compared 366 to the majority of passive margin salt basins such as in Campos and Espirito Santo 367 basins, offshore Brazil (Mohriak et al., 2012; Davison et al., 2012; Dooley et al. 2016), 368 West and Northwest Africa (Marton et al., 2000; Tari et al., 2003; 2012; Hudec and 369 Jackson, 2004; Peel 2014; Pichel et al., 2019), and the Gulf of Mexico (Rowan et al., 370 2004; Hudec et al., 2018), where the detachment presently dips regionally basinward. 371

Our restorations show that this somewhat unusual, landward-dipping attitude of the 372 salt detachment in the Santos Basin relates to the presence of the equally enigmatic 373 and large (450 km long, up to 55 km wide and 10 km thick), post-Albian rollover 374 associated with the Albian Gap (fig. 6). The restorations also demonstrate that the 375 base-salt originally dipped basinward 1.2-1.5° (on average) and that it switched 376 polarity progressively through time due to proximal loading by the thick, post-Albian 377 378 sequence now overlying and filling the Albian Gap (Figs. 14-16). The landward dip of the base-salt was, nonetheless, established relatively early, during deposition of the 379 380 two lowermost post-Albian sequences (Fig. 14). Deposition and thus isostatic loading were focused within the Albian Gap as salt was being expelled from underneath it. Salt 381 expulsion and diapir growth basinward of the gap generated a barrier that hindered 382 the basinward transport of sediment (cf. Modica and Brush, 2004; Hadler-Jacobsen, 383 2014). 384

Our restorations also show that the original salt thickness was 0.8-1.2 km over pre-385 salt highs, 1-2 km in the Albian Gap, and 1.4-2.8 km further downdip and over pre-salt 386 lows (Figs. 14-16). Although involving a degree of uncertainty due to, for example, the 387 out-of-plane movement of salt (cf. Rowan and Ratliff, 2012), our top-salt restorations 388 are based on, we argue, valid assumptions that the salt was in depositional connection 389 across pre-salt highs and that unfolding to a gently (<0.5°) basinward-dipping regional 390 datum is permissible (see Hudec and Norton, 2019; Hudec et al., 2019). Our measured 391 depositional salt thicknesses are consistent with the estimates of Davison et al. (2012), 392 Garcia et al. (2012), and Rodriguez et al. (2018). 393

- 394 6. Discussion
- 395
- 6.1. Albian Gap kinematics: expulsion vs. extension

#### 396

#### 6.1.1. Evidence of Extension

In this study we identified three geometries evidence for gravity-driven, salt-detached,
post-Albian extension within the Albian Gap. These are: i) salt rollers, ii) listric normal
faults; iii) basinward-thickening wedges. Moreover, ramp-syncline basins that indicate
28-32 km of salt-detached basinward translation on the São Paulo Plateau downdip
of the Albian Gap (cf. Pichel et al., 2018) are another diagnostic of equivalent gravitydriven extension within the Albian Gap as seen from the restorations (Figs. 15-17).

403

#### 6.1.2. Evidence of Expulsion

Despite the aforementioned evidence for extension, the sum of observed heaves (<30 404 km) on individual salt-detached normal faults and stratal separations associated with 405 related diapirs (i.e. rollers) cannot account for the entire separation of the Albian 406 interval where the gap is >30 km wide (Figs. 6-8). Moreover, contrasting diapir and 407 related growth strata geometries suggest an additional control on its evolution. Three 408 additional observations suggest that post-Albian basinward salt expulsion also played 409 410 a role in the formation of the Albian Gap: i) basinward-thinning sigmoidal wedges that downlap onto deflated salt and/or remnant (i.e. intra-gap) Albian blocks; ii) bounding 411 active diapirism; and iii) halokinetic sequences or upturned flaps. These are all driven 412 by vertical subsidence and differential loading, completely independent of extension. 413 Moreover, previous quantitative analysis of the Albian Gap rollover (cf. Ge et al., 1997; 414 Jackson et al., 2015a) shows an asymmetric dip-depth relationship for growth strata 415 bounding the gap-bounding diapirs, also arguing against a purely extensional origin. 416

417

#### 6.2. Albian Gap Model

We have argued that the Albian Gap was formed by a combination of thin-skinned extension and salt expulsion (i.e. differential loading), with these processes operating

in approximately equal proportions where the gap is widest (c. 50-60 km). This is
equivalent to c. 25-30 km of post-Albian extension in its central portion, which balances
the amount of post-Albian translation recorded in ramp-syncline basins further
basinward on the São Paulo Plateau (28-32 km of translation; Pichel et al., 2018). We
therefore propose a revised, hybrid model for the Albian Gap in which we combine
both processes (Fig. 18).

In our model, the gap was formed by: i) post-Albian salt expulsion due to progradation 426 and differential loading of an Albian salt wall and ii) broadly coeval extension due to 427 basinward translation above an initially basinward-dipping salt detachment (Fig. 18). 428 Post-Albian basinward translation of salt and overburden occurred downdip (footwall) 429 of the Albian Gap, whereas within the gap (hangingwall) only the salt translated 430 basinward. The blocks further landward of the Albian Gap did not move laterally as, 431 by that time, Aptian salt was locally welded and the base-salt had flipped to dip 432 landward due to isostatic loading by post-Albian clastic sediments (Fig. 18). This 433 model explains why the gap is wider in its south-central portion as a result of greater 434 post-Albian salt mobilization basinward, a process ultimately driven by: 1) greater local 435 salt supply related to the presence of an initially volumetrically larger, Albian salt wall, 436 and 2) greater basinward progradation of post-Albian clastic sediments. 437

Our model is analogous to the 'heel-keel model' (cf. Krézsek et al., 2007; Jackson and Hudec, 2017) where there is a switch from early basinward-dipping faulting to later landward-dipping fault. In our case, during the Albian, extension was accommodated primarily by basinward-dipping listric faults (Fig. 18b). Continuous sedimentary loading in their hangingwalls drove salt withdrawal, increasing basal drag and ultimately stopping the associated thin-skinned deformation (cf. Krezsek et al., 2007). Salt expulsion from their hangingwalls resulted in salt inflation and, consequently, a large

diapir formed further downdip; this diapir acted as topographic high above which no
Albian sediments were deposited (Fig. 18b). This area was, consequently, able to
move faster than the updip depleted salt segment. This resulted in additional 24-30
km of separation of the Albian interval due to post-Albian progradation above the
thicker, more mobile salt and development of counter-regional faults (Fig. 18c-d).

450 These counter-regional faults have thin, tabular successions in their footwalls; in some cases, strata age-equivalent to that observed in their hangingwalls are locally absent, 451 meaning that their footwall is mostly formed by younger hangingwall growth strata of 452 a basinward fault (Figs. 6-8). This suggests that these faults formed over inflated salt 453 lacking pre-extension Albian sediments and that their footwall was primarily composed 454 of salt expelled from beneath their adjacent hangingwalls (Fig.18b-c). In other words, 455 the Albian was not deposited uniformly within the study-area and that, by the beginning 456 of the Late Cretaceous, the Albian Gap was already partially present in the form of a 457 20-30 km wide passive diapir (Fig. 18; see also restorations in Fig. 15-17). This initial 458 diapiric gap could be explained by a combination of reactive and passive salt rise 459 during the Albian (see Jackson et al., 2015). The additional 25-30 km of separation of 460 the Albian interval was subsequently accommodated by post-Albian extension. This 461 resulted in the basinward expulsion of salt from within this Albian diapir onto the São 462 Paulo Plateau, where salt inflation and 28-32 km of translation are observed (Figs. 15-463 18) (c.f. Jackson et al., 2015; Pichel et al., 2019c). 464

465

## 6.3. Why the predominance of counter-regional faults?

In gravity-driven systems, downdip salt flow over a basinward-dipping detachment
typically results in the extension being preferentially accommodated by synthetic (i.e.
basinward-dipping) normal faults (Brun and Fort, 2011; Quirk et al., 2012; Jackson
and Hudec, 2017). Why was post-Albian extension along most of the extensional

domain in the Santos Basin largely accommodated on counter-regional, landward-dipping normal faults? Three possible hypotheses may explain this:

472 1) Progressive dip reversal of the salt detachment driven by flexural isostasy

473 2) Inherited base-salt relief associated with pre-salt rift faults

3) Rapid margin-scale progradation above thick salt and salt expulsion basinward 474 The anomalous counter-regional dip of the salt detachment within the Albian Gap likely 475 influenced the style and polarity of overburden faulting, locally favouring antithetic 476 basal-shear and counter-regional faulting (cf. Brun and Mauduit 2009). However, as 477 seen from our restorations, which explicitly account for flexural isostasy, the 478 detachment originally dipped basinward so that the early development of counter-479 regional faults and basinward-dipping rollover was not controlled by the detachment 480 dip. The flip in base-salt polarity may, nonetheless, have favoured the development of 481 larger counter-regional faults later in the history of the Albian Gap, after a significantly 482 thick overburden succession was deposited within it (Figs. 6-9). 483

The several, predominantly landward-dipping base-salt steps associated with earlier-484 formed rift normal faults produced a rugose base-salt that likely influenced the location 485 486 and style of supra-salt faulting, as well as local salt rise in the Albian Gap. The nucleation of salt and supra-salt structures by rift-related base-salt topography is 487 demonstrated in several studies (Ge et al., 1997; Adam and Krézsek, 2010; Dooley et 488 489 al., 2016; 2018; Pichel et a., 2019a,b,c). The base-salt steps within the Albian Gap may have disturbed net-basinward salt flow, favouring the development of listric 490 normal faults and salt rollers with the same polarity to the underlying, base-salt relief 491 492 that is dominated by landward-dipping steps (Figs. 6-8). However, given that counter-

regional faults also appear above areas with a locally flat base-salt (Figs. 7 and 9), thiseffect appears to be secondary.

Physical models of salt-detached rollovers have shown that high-sedimentation rates 495 favour the development of counter-regional (i.e. landward-dipping) faults (Krescek et 496 al., 2007). Prograding margins, such as the Santos Basin, have typically high rates of 497 accommodation generation and sediment input (Modica and Brush, 2004; Hadler-498 Jacobsen et al., 2014). In the Albian Gap, an anomalously thick (> 9 km) overburden 499 was deposited directly above thick (1.5-2 km) salt during the Late Cretaceous-500 Paleogene; this was associated with rapid progradation and hinterland uplift in the 501 502 Serra do Mar (Fig. 1).

We propose that the three mechanisms outlined above jointly influenced the geometry and kinematics of the Albian Gap. However, we suspect that the main control on the development of basinward-dipping rollovers and counter-regional faults and, therefore, the key driver for extension within the Albian Gap was differential loading associated with progradation above thick, inflated salt (Figs. 18). This resulted in salt being expelled basinward from beneath prograding clinoforms and from the earlierformed diapir, up onto the footwall of counter-regional faults (Figs. 15 and 18).

# 510 Conclusions

511 Our study provides the first ever quantification of the contribution between the two 512 competing processes generating the Albian Gap, expulsion vs extension. This is 513 based on systematic analysis of the post-Albian rollover spatial variability and 514 contrasting growth strata geometries, basinward-thickening strata vs sigmoidal 515 clinoform wedges. We identify evidence for post-Albian salt-detached extension as 516 well as evidence for salt expulsion driven by differential loading within the Albian Gap.

This shows that neither pure post-Albian salt expulsion or extension can fully account 517 for the entire separation of the Albian interval, nor the observed rollover and diapir 518 geometries within the Albian Gap. We also provide detailed structural restorations of 519 key sections that, for the first time, combine decompaction, flexural isostasy and 520 unfolding of margin-scale rollover geometries to a gently-dipping seafloor. Moreover, 521 we incorporate the contrasting Albian Gap rollover geometries and measurements of 522 523 overburden translation from the adjacent São Paulo Plateau as kinematic constraints. We then propose a new model based on the seismic observations and structural 524 525 restorations that demonstrates that the Albian Gap was formed by a combination of post-Albian extension and salt expulsion at approximately equal proportions where the 526 gap is wider (>50 km). In this model, the gap was already partially established during 527 the Albian as a 20-30 wide salt wall. Additional 25-30 km of extension occurred during 528 the post-Albian driven by margin-scale progradation of sediments over an inflated salt 529 wall, promoting differential loading and salt expulsion basinward onto the São Paulo 530 Plateau. The extension was therefore controlled by differential loading and expulsion 531 of salt basinward, which, coupled with the gradual base-salt dip reversal and presence 532 of base-salt steps favoured the development of counter-regional faults. 533

#### 534 Acknowledgements

First, we thank TGS and Western Geco as well as individuals in these companies for granting
permission to use seismic data. We also thank Schlumberger for academic licenses of Petrel
and Petex for Move. We are also very grateful for discussions with Frank Peel, Olly Duffy,
Gillian Apps which significantly helped developing the concepts behind this paper.

#### 539 **References**

- Allen, H., Jackson, C. A. L., Fraser, A. J. (2016). Gravity-driven deformation of a
  youthful saline giant: the interplay between gliding and spreading in the Messinian
  basins of the Eastern Mediterranean. Petroleum Geoscience, 22(4), 340-356.
- 543 Brown, A. R. (2011). Interpretation of three-dimensional seismic data. Society of 544 Exploration Geophysicists and American Association of Petroleum Geologists.
- Brun, J. P., Fort, X. (2011). Salt tectonics at passive margins: Geology versus models.
  Marine and Petroleum Geology, 28(6), 1123-1145
- Cobbold, P. R., Szatmari, P., Demercian, L. S., Coelho, D., Rossello, E. A. (1995).
  Seismic and experimental evidence for thin-skinned horizontal shortening by
  convergent radial gliding on evaporites, deep-water Santos Basin, Brazil, *in*: Jackson,
  M. P. A., Roberts, D. G., Snelson, S. (eds) Salt tectonics: a global perspective. AAPG
  Memoir 65, 305-321.
- Demercian, S., Szatmari, P., Cobbold, P. R. (1993). Style and pattern of salt diapirs
  due to thin-skinned gravitational gliding, Campos and Santos basins, offshore Brazil.
  Tectonophysics, 228(3-4), 393-433.
- Davison, I., Anderson, L., Nuttall, P. (2012). Salt deposition, loading and gravity
  drainage in the Campos and Santos salt basins. Geological Society of London Special
  Publications, 363(1), 159-174.
- Dooley, T. P., Hudec, M. R., Carruthers, D., Jackson, M. P., Luo, G. (2016). The effects
  of base-salt relief on salt flow and suprasalt deformation patterns—Part 1: Flow across
  simple steps in the base of salt. Interpretation, 5(1), SD1-SD23.
- 561 Dooley, T. P., Hudec, M. R. (2016). The effects of base-salt relief on salt flow and 562 suprasalt deformation patterns—Part 2: Application to the eastern Gulf of Mexico. 563 Interpretation, 5(1), SD25-SD38.
- Dooley, T. P., Hudec, M. R., Pichel, L. M., Jackson, M. P. (2018). The impact of basesalt relief on salt flow and suprasalt deformation patterns at the autochthonous,
  paraautochthonous and allochthonous level: insights from physical models.
  Geological Society, London, Special Publications, 476, SP476-13.

- Fiduk, J. C., Rowan, M. G. (2012). Analysis of folding and deformation within layered
  evaporites in Blocks BM-S-8 &-9, Santos Basin, Brazil. Geological Society, London,
  Special Publications, 363(1), 471-487.
- Garcia, S. F., Letouzey, J., Rudkiewicz, J. L., Danderfer Filho, A., & de Lamotte, D. F.
  (2012). Structural modeling based on sequential restoration of gravitational salt
  deformation in the Santos Basin (Brazil). Marine and Petroleum Geology, 35(1), 337353.
- 575 Ge, H., Jackson, M. P., Vendeville, B. C. (1997). Kinematics and dynamics of salt 576 tectonics driven by progradation. AAPG bulletin, 81(3), 398-423.
- 577 Gemmer, L., Ings, S.J., Medvedev, S. Beaumont, C. (2004). Salt tectonics driven by
- differential sediment loading: stability analysis and finite-element experiments. BasinResearch, 16(2), 199-218.
- Giles, K. A., & Rowan, M. G. (2012). Concepts in halokinetic-sequence deformation
  and stratigraphy. Geological Society, London, Special Publications, 363(1), 7-31.
- Guerra, M. C., Underhill, J. R. (2012). Role of halokinesis in controlling structural styles
  and sediment dispersal in the Santos Basin, offshore Brazil. Geological Society,
  London, Special Publications, 363(1), 175-206.
- Hadler-Jacobsen, F., Groth, A., Hearn, R.E., and Liestøl, F.M. (2010), Controls on and
  expressions of submarine fan genesis within a high accommodation margin setting,
- Santos Basin, Brazil—A high-resolution seismic stratigraphic and geomorphic case
  study, in Wood, L.J., Simo, T.T., and Rosen, N.C., eds., Seismic Imaging of
  Depositional and Geomorphic Systems: Gulf Coast Section Society for Sedimentary
  Geology Foundation Annual Bob F. Perkins Research Conference Proceedings, v. 30,
  p. 572–615.
- Hossack, J. (1995). Geometric rules of section balancing for salt structures.

Hudec, M. R., Jackson, M. P. A. (2004). Regional restoration across the Kwanza
Basin, Angola: Salt tectonics triggered by repeated uplift of a metastable passive
margin. AAPG bulletin, 88(7), 971-990.

- Hudec, M. R., & Norton, I. O. (2019). Upper Jurassic structure and evolution of the
  Yucatán and Campeche subbasins, southern Gulf of Mexico. AAPG Bulletin, 103(5),
  1133-1151.
- Hudec, M. R., Dooley, T. P., Peel, F. J., & Soto, J. I. (2019). Controls on the evolution
  of passive-margin salt basins: Structure and evolution of the Salina del Bravo region,
  northeastern Mexico. Geological Society of America Bulletin.
- Jackson, M.P., Hudec, M.R. (2017). Salt Tectonics: Principles and Practice.
  Cambridge University Press.
- Jackson, C. A. L., Jackson, M. P., Hudec, M. R. (2015a). Understanding the kinematics of salt-bearing passive margins: A critical test of competing hypotheses for the origin of the Albian Gap, Santos Basin, offshore Brazil. Geological Society of America Bulletin, 127(11-12), 1730-1751.
- Jackson, C. A. L., Jackson, M. P., Hudec, M. R., Rodriguez, C. R. (2015b). Enigmatic
  structures within salt walls of the Santos Basin—Part 1: Geometry and kinematics from
  3D seismic reflection and well data. Journal of Structural Geology, 75, 135-162.
- Karner, G. D., Gambôa, L. A. P. (2007). Timing and origin of the South Atlantic presalt sag basins and their capping evaporites. Geological Society, London, Special
  Publications, 285(1), 15-35.
- Krézsek, C., Adam, J. and Grujic, D (2007). Mechanics of fault and expulsion rollover
  systems developed on passive margins detached on salt: insights from analogue
  modelling and optical strain monitoring. Geological Society, London, Special
  Publications, 292(1), pp.103-121.
- Lebit, H., Arasanipalai S., Tilton, J. & Ollagnon, P. (2019) Santos Vision: Innovative
  Seismic Data Processing in a Super Giant Oil Basin. GeoExPro, May, 2019.
- Marton, G., Tari, G. Lehmann, C (1998). Evolution of salt-related structures and their
- 621 impact on the post-salt petroleum systems of the Lower Congo Basin, offshore Angola.
- 622 In: American Association of Petroleum Geologists International Conference and
- Exhibition, Rio de Janeiro. Extended Abstracts Volume, 834–834.

- Meisling, K. E., Cobbold, P. R., Mount, V. S. (2001). Segmentation of an obliquely
  rifted margin, Campos and Santos basins, southeastern Brazil. AAPG bulletin, 85(11),
  1903-1924.
- Modica, C. J., Brush, E. R., 2004. Postrift sequence stratigraphy, paleogeography, and
  fill history of the deep-water Santos Basin, offshore southeast Brazil. AAPG bulletin,
  88(7), 923-945.
- Mohriak, W.U., Macedo, J.M., Castellani, R.T., Rangel, H.D., Barros, A.Z.N., Latgé,
  M.A.L., Mizusaki, A.M.P., Szatmari, P., Demercian, L.S., Rizzo, J.G. Aires, J.R.
  (1995). Salt tectonics and structural styles in the deep-water province of the Cabo Frio
  region, Rio de Janeiro, Brazil, *in*: Jackson, M. P. A., Roberts, D. G., Snelson, S. (eds)
  Salt tectonics: a global perspective. AAPG Memoir 65, 273-304.
- Mohriak, W., Nemčok, M., Enciso, G. (2008). South Atlantic divergent margin
  evolution: rift-border uplift and salt tectonics in the basins of SE Brazil. Geological
  Society, London, Special Publications, 294(1), 365-398.
- Mohriak, W. U., Nóbrega, M., Odegard, M. E., Gomes, B. S., & Dickson, W. G. (2010).
  Geological and geophysical interpretation of the Rio Grande Rise, south-eastern
  Brazilian margin: extensional tectonics and rifting of continental and oceanic crusts.
- Mohriak, W. U., Szatmari, P., Anjos, S. (2012). Salt: geology and tectonics of selected
  Brazilian basins in their global context. Geological Society, London, Special
  Publications, 363(1), 131-158.
- Patruno, S., Hampson, G. J., & Jackson, C. A. (2015). Quantitative characterisation of
  deltaic and subaqueous clinoforms. Earth-Science Reviews, 142, 79-119.
- Peel, F. J. (2014). The engines of gravity-driven movement on passive margins:
  Quantifying the relative contribution of spreading vs. gravity sliding mechanisms.
  Tectonophysics, 633, 126-142.
- Pichel, L. M., Peel, F., Jackson, C.A.-L., Huuse, M., 2018, Geometry and kinematics
  of salt-detached ramp syncline basins, Journal of Structural Geology, 115, 208-230.
  in press, doi: 10.1016/j.jsg.2018.07.016.

- Pichel, L. M., Huuse, M., Redfern, J., & Finch, E. (2019a). The influence of base-salt
  relief, rift topography and regional events on salt tectonics offshore Morocco. Marine
  and Petroleum Geology, 103, 87-113.
- Pichel, L. M., Finch, E., & Gawthorpe, R. L. (2019b). The Impact of Pre-Salt Rift
  Topography on Salt Tectonics: A Discrete-Element Modeling Approach. Tectonics,
  38(4), 1466-1488.
- Pichel, L. M., Jackson, C. A. L., Peel, F., & Dooley, T. P. (2019c). Base-salt relief
  controls salt-tectonic structural style, São Paulo Plateau, Santos Basin, Brazil. Basin
  Research.
- Pichel, L. M., & Jackson, C. A-L., (2020) Four-dimensional Variability of Composite
  Halokinetic Sequences. Basin Research.
- Quirk, D. G., Schødt, N., Lassen, B., Ings, S. J., Hsu, D., Hirsch, K. K., Von Nicolai, C.
- (2012). Salt tectonics on passive margins: examples from Santos, Campos and
  Kwanza basins. Geological Society, London, Special Publications, 363(1), 207-244.
- Quirk, D. G., & Pilcher, R. S. (2012). Flip-flop salt tectonics. Geological Society,
  London, Special Publications, 363(1), 245-264.
- Roberts, A. M., Kusznir, N. J., Yielding, G., & Styles, P. (1998). 2D flexural
  backstripping of extensional basins; the need for a sideways glance. Petroleum
  Geoscience, 4(4), 327-338.
- Rodriguez, C. R., Jackson, C. L., Rotevatn, A., Bell, R. E., Francis, M. (2019). Dual
  tectonic-climatic controls on salt giant deposition in the Santos Basin, offshore Brazil.
  Geosphere, 14(1), 215-242.
- Rowan, M. G., Lawton, T. F., Giles, K. A., & Ratliff, R. A. (2003). Near-salt deformation
  in La Popa basin, Mexico, and the northern Gulf of Mexico: A general model for
  passive diapirism. AAPG bulletin, 87(5), 733-756.
- Rowan, M. G., Peel, F. J., & Vendeville, B. C. (2004). Gravity-driven fold-belts onpassive margins.
- Rowan, M. G., & Ratliff, R. A. (2012). Cross-section restoration of salt-related
  deformation: Best practices and potential pitfalls. Journal of Structural Geology, 41,
  24-37.

- Rowan, M. G., Giles, K. A., Hearon IV, T. E., Fiduk, J. C. (2016). Megaflaps adjacent
  to salt diapirs. AAPG Bulletin, 100(11), 1723-1747.
- Sclater, J. G., & Christie, P. A. (1980). Continental stretching: An explanation of the
  post-mid-Cretaceous subsidence of the central North Sea basin. Journal of
  Geophysical Research: Solid Earth, 85(B7), 3711-3739.
- Scotchman, I. C., Marais-Gilchrist, G., Souza, F., Chaves, F. F., Atterton, L. A.,
  Roberts, A., & Kusznir, N. J. (2006). A failed sea-floor spreading centre, Santos Basin,
  Brasil. In Rio Oil & Gas Expo and Conference. Rio de Janeiro, Brazil, Brazilian
  Petroleum, Gas and Biofuels Institute.
- 691 Scotchman, I. C., Gilchrist, G., Kusznir, N. J., Roberts, A. M., & Fletcher, R. (2010).
- The breakup of the South Atlantic Ocean: formation of failed spreading axes and
- blocks of thinned continental crust in the Santos Basin, Brazil and its consequences
- 694 for petroleum system development. In Geological Society, London, Petroleum
- 695 Geology Conference series (Vol. 7, No. 1, pp. 855-866). Geological Society of London.
- Szatmari, P. M. C. M., Guerra, M. C. M., & Pequeno, M. A. (1996). Genesis of large
  counter-regional normal fault by flow of Cretaceous salt in the South Atlantic Santos
  Basin, Brazil. Geological Society, London, Special Publications, 100(1), 259-264.
- Vendeville, B. C., Jackson, M. P. A. (1992). The rise of diapirs during thin-skinned
  extension. Marine and Petroleum Geology, 9(4), 331-354.



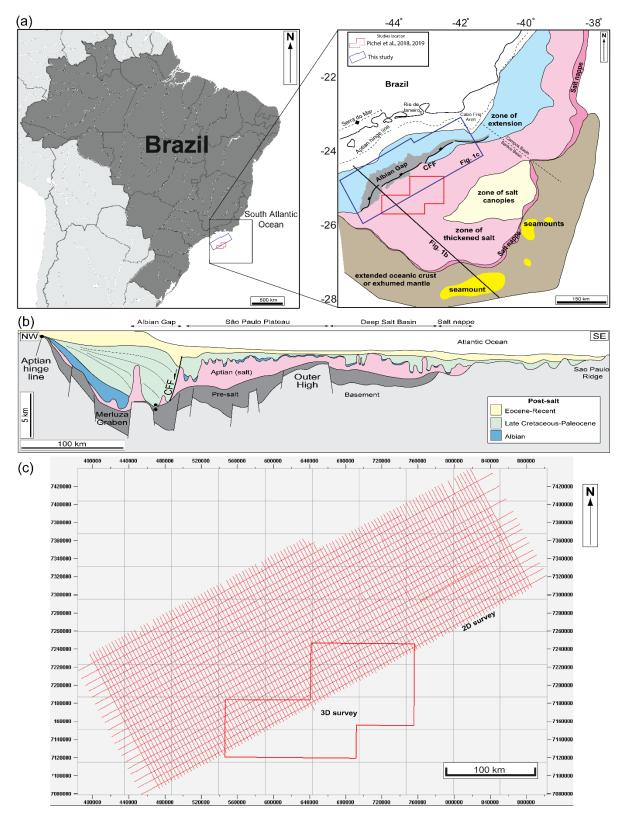
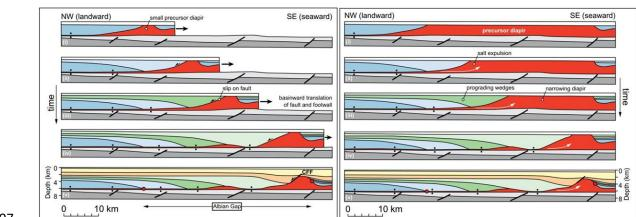


Fig. 1: (a) Map and (b) regional geoseismic cross-section showing the main regional salt related structural domains offshore the Santos Basin and location of the study-area and

seismic survey used in the study (adapted from Davison et al., 2012). (c) 2D and 3D seismic

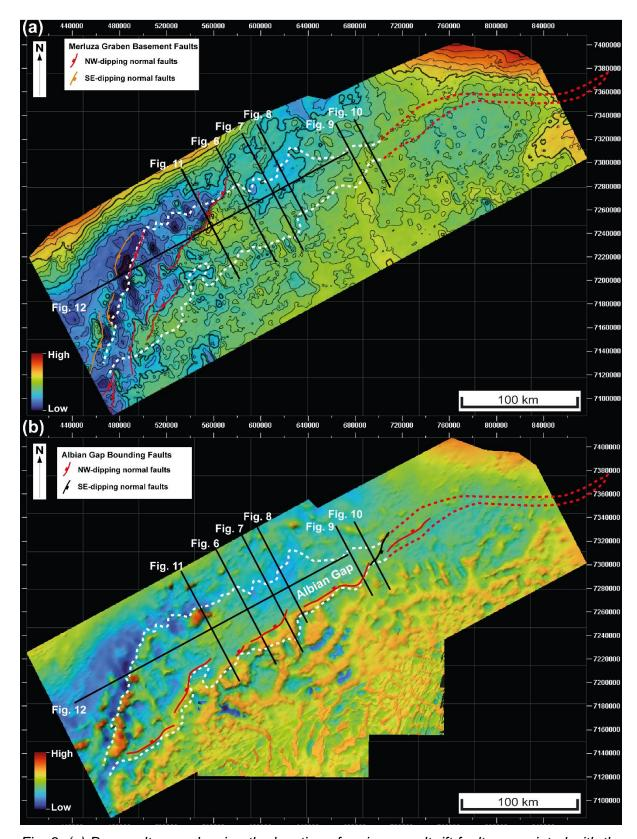


# survey used in the study.



Fig. 2: Competing end-member models of the origin and evolution of the Albian Gap: (a) post-

- Albian extension; (b) post-Albian salt expulsion and basinward inflation (adapted from Rowan
- and Ratliff, 2012, no vertical exaggeration). Note flat datum during each restoration step.



711

Fig. 3: (a) Base-salt map showing the location of main pre-salt rift faults associated with the
 Merluza Graben. (b) Top-Salt map showing the distribution of main salt-detached thin-skinned

normal faults within the Albian Gap. Outline of the Albian Gap in dashed lines and seismic

715 sections presented in the study in black.

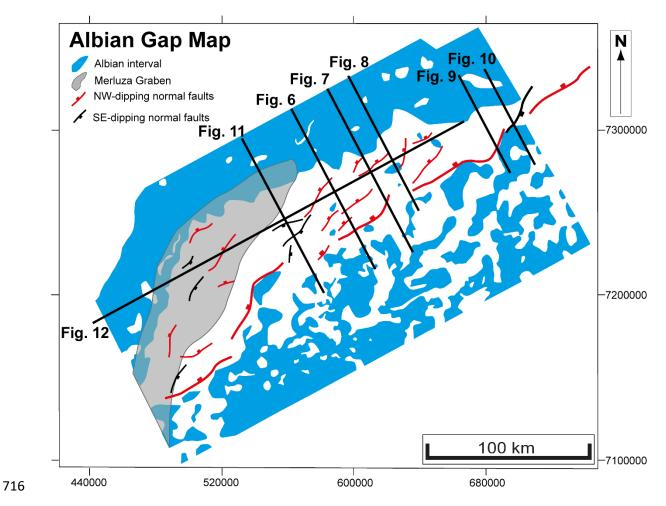


Figure 4: Map showing the distribution of the Albian interval and outline of the Albian Gap in
the study-area. The pre-salt Merluza Graben and the main salt-detached normal faults
associated with the Albian Gap rollover are also indicated.




Fig. 5: (a) Overburden thickness map and (b) salt thickness map. The maximum overburden
thickness (9-10 km) and thinner (>200m) salt occur in the proximal domain within the Albian
Gap. Albian Gap outline in yellow dashed line.

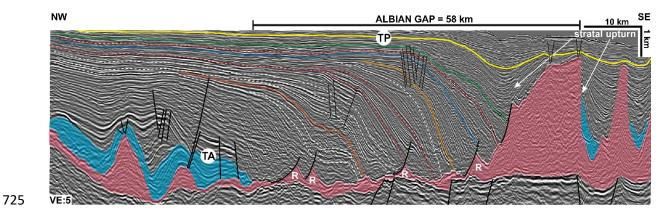
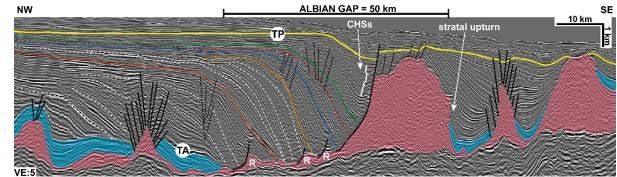


Figure 6: South-central dip-oriented section from the Albian Gap. Salt in pink, Albian in blue 726 and normal faults in black. An intra-Paleogene regional unconformity in yellow. The gap is 58 727 km wide being composed by a 50 km wide basinward-dipping rollover and an 8 km wide salt 728 729 wall with strata upturn on both its flanks. The post-Albian rollover presents contrasting growth 730 wedges: basinward-thinning sigmoidal wedges (white) and basinward-thickening wedges (red). The gap is also associated with small landward-dipping listric normal faults that become 731 732 progressively younger basinward. For correlation purposes, key stratigraphic horizons are 733 indicated in orange, yellow, blue and green; see the following figures. Small salt rollers 734 indicated by (R). Seismic data courtesy of TGS and WesternGeco.



735

Figure 7: Central dip-oriented section from the Albian Gap. Salt in pink, Albian in blue and normal faults in black. An intra-Paleogene regional unconformity in yellow. The gap is 50 km wide being composed of a 40 km wide basinward-dipping rollover and a 10 km wide salt wall with strata upturn and halokinetic sequences (thick white lines) on its flanks and a large landward-dipping normal fault on its landward side. The post-Albian rollover presents contrasting growth wedges: basinward-thinning sigmoidal wedges (white) and basinwardthickening wedges (red). The gap is also associated with small landward-dipping listric normal
faults that become progressively younger basinward. For correlation purposes, key
stratigraphic horizons are indicated in orange, yellow, blue and green; see following figures.
Small salt rollers indicated by (*R*). Seismic data courtesy of TGS and WesternGeco.

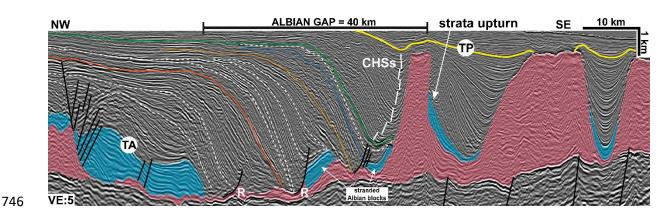
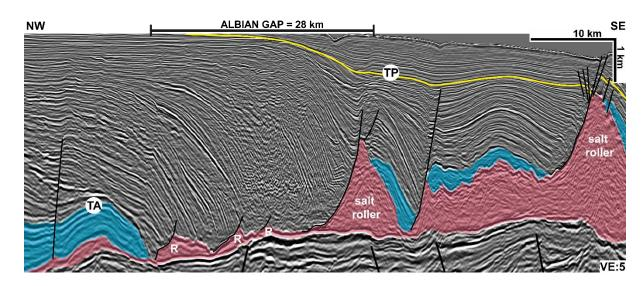


Figure 8: Central-north dip-oriented section from the Albian Gap. Salt in pink, Albian in blue 747 and normal faults in black. An intra-Paleogene regional unconformity in yellow. The gap is 40 748 km wide being composed of a 37 km wide basinward-dipping rollover and 3 km wide salt wall 749 750 with strata upturn and halokinetic sequences (thick white lines) on its flanks. The post-Albian rollover presents contrasting growth wedges: basinward-thinning sigmoidal wedges (white) 751 and basinward-thickening wedges (red). The gap is also associated with small landward-752 753 dipping listric normal faults that become progressively younger basinward and occasionally 754 downlap remnant Albian blocks. For correlation purposes, key stratigraphic horizons are indicated in orange, yellow, blue and green; see the following figures. Small salt rollers 755 indicated by (R). Seismic data courtesy of TGS and WesternGeco. 756



757

Figure 9: North dip-oriented section from the Albian Gap. Salt in pink, Albian in blue and normal faults in black. An intra-Paleogene regional unconformity in yellow. The gap is 28 km wide being composed of a 27 km wide basinward-dipping rollover and c.1 km wide reactive (extensional) salt wall/roller defined by a large landward-dipping normal fault. The post-Albian rollover presents dominant basinward-thickening wedges associated with small landwarddipping listric normal faults that become progressively younger basinward. Small salt rollers indicated by (R). Seismic data courtesy of TGS and WesternGeco.

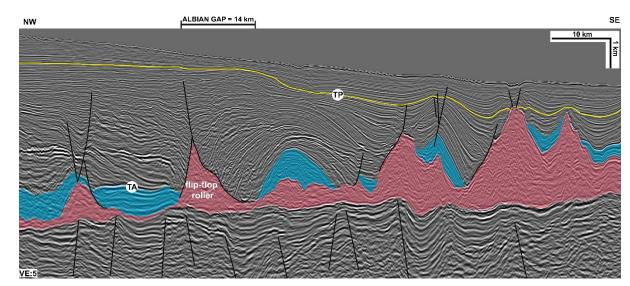


Figure 10: Northernmost section illustrating the switch in fault polarity associated with a flipflop salt reactive diapir bounding the Albian Gap. The gap is significantly narrower (14 km) and associated with a wide 35 km wide extensional turtle anticline further downdip. Seismic data courtesy of TGS and WesternGeco.

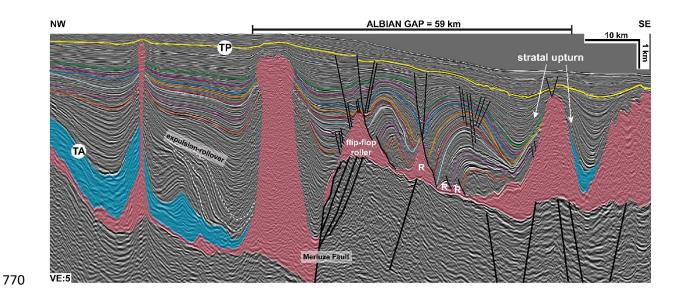


Figure 11: Central dip-oriented section from the Albian Gap. Salt in pink, Albian in blue and 771 normal faults in black. An intra-Paleogene regional unconformity in yellow. The gap is 58 km 772 wide. It comprises the downdip edge of the Merluza Graben and the related 8 km, 8.5 km tall 773 salt stock at its hangingwall. Further downdip the Albian Gap is defined by two large salt rollers, 774 the updip one with a flip-flop geometry and basinward-dipping listric normal faults 775 predominate. The gap is bounded downdip by a diapir that shows significant strata upturn on 776 777 its both flanks. Key stratigraphic horizons are indicated coloured for correlation purposes, see previous sections. Small salt rollers indicated by (R). Seismic data courtesy of TGS and 778 WesternGeco. 779

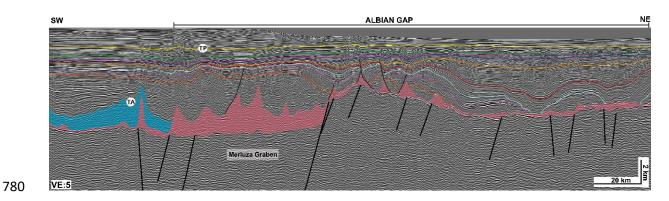
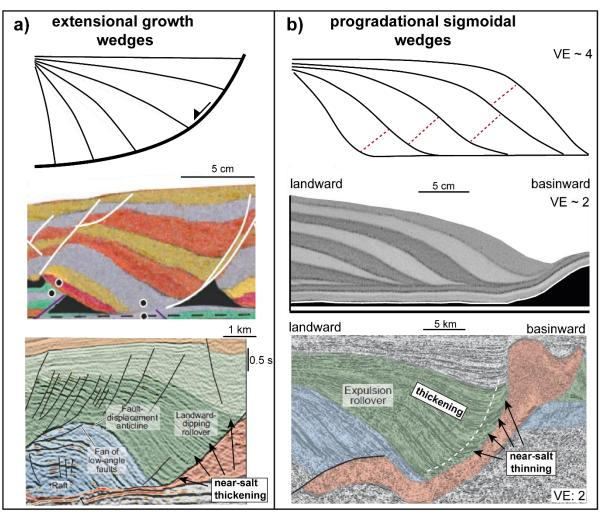


Figure 12: Strike-section illustrating the thickness variations with the Albian Gap and its relationship with the Merluza Graben to the south. Salt in pink, Albian in blue and normal faults in black. An intra-Paleogene regional unconformity in yellow. The overburden is 9-10 km to the south, with the post-Albian rollover being up to 9 km thick; whereas to the north it is on
average 6-7 km thick. Seismic data courtesy of TGS and WesternGeco.



786

Figure 13: Different styles of rollover growth wedges: a) basinward-thickening extensional wedges with a physical model example in the second row (adapted from Jackson and Hudec, 2017) and a seismic example from the Kwanza Basin, Angola in the third-row (after Chimney and Kluk, 2002 and Jackson and Hudec, 2017), and b) basinward-thinning clinoform sigmoidal growth wedges with a physical model example in the second row (adapted from Ge et al., 1997) and a seismic example from the Gulf of Mexico (adapted from Jackson and Hudec, 2017).

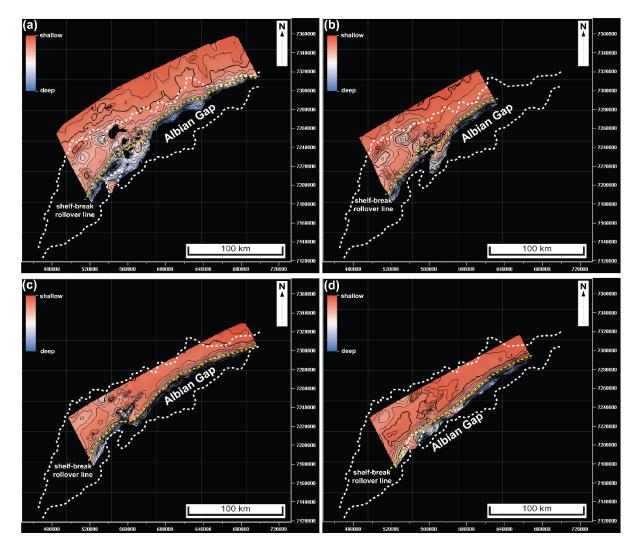
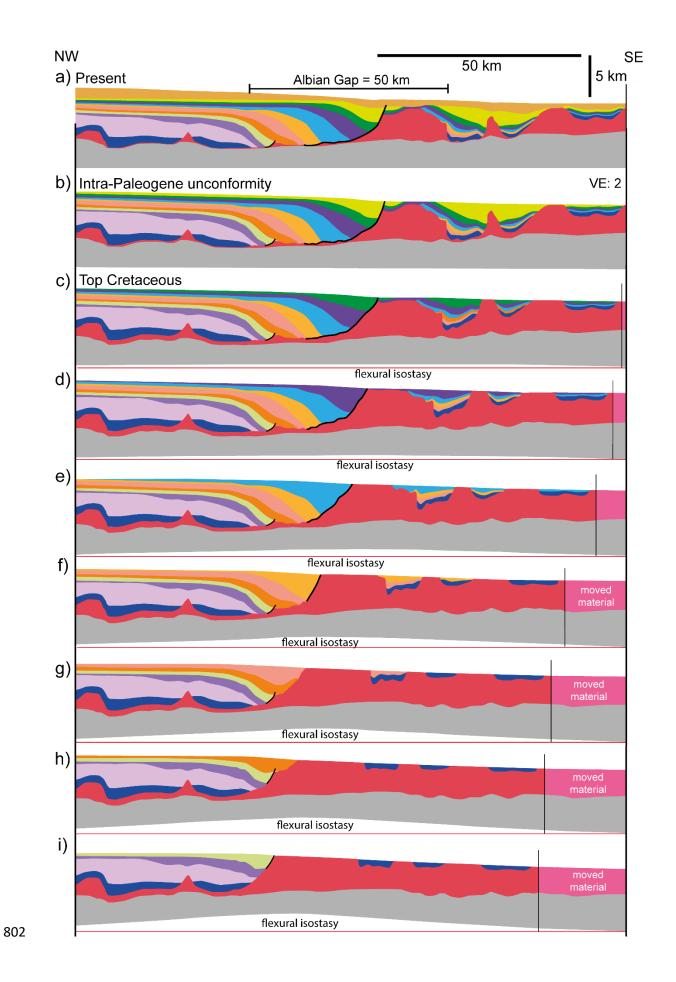
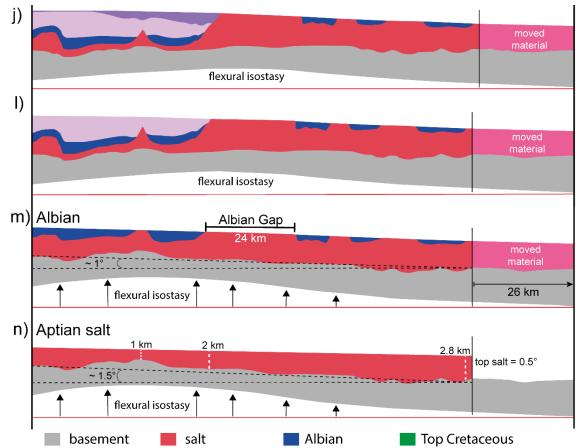


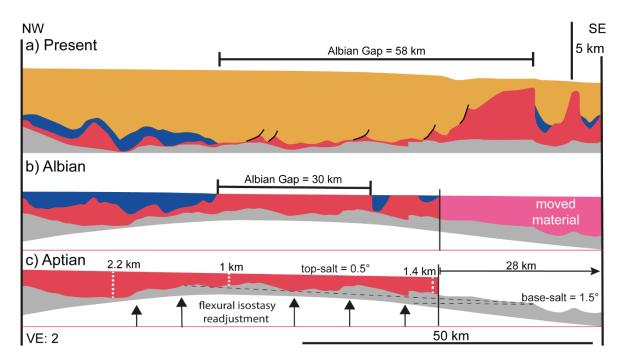
Figure 14: Structural maps of key stratigraphic intervals within the post-Albian rollover in the Albian Gap: (a) orange, (b) yellow, (c) blue and (d) green from cross-sections (figs. 6-8). The maps demonstrate that in the central-south portion where the Albian gap is wider, the shelfbreak rollover point was located further basinward, indicating greater progradation of sediments.

801






803 Figure 15: Detailed sequential restoration of the central and most representative section 804 from the Albian Gap involving decompaction, unfolding, move on fault and flexural isostasy. 805 806 (a) The Albian Gap is at present 50 km wide. Decompaction and unfolding of post-Albian sequences (b-I) demonstrates that during that time, the Albian Gap accommodated 26 km of 807 extension and that the Albian Gap was partially formed as a 24 km (+ 2) wide passive salt 808 809 wall during the Albian. During the Aptian (n) and Albian (m), the base-salt dipped regionally > 1<sup>o</sup> basinward but flipped gradually through time during the deposition of the anomalously 810 thick post-Albian rollover within the Albian Gap. 811



- Figure 16: Restoration of a section over the southern portion of the Albian Gap (Fig. 6)
- showing dip reversal of the base-salt by flexural isostasy due to the deposition of a c. 6-7 km
- thick post-Abian rollover (fig. 9). The Albian Gap is at present 58 km, resulting from a
- combination from post-Albian extension (28 km) and salt expulsion from a 30 km wide Albian
  salt wall.

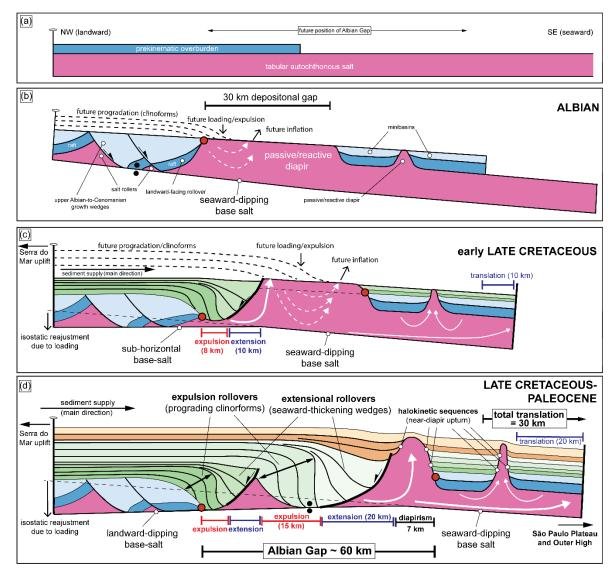


818
819 Figure 17: Restoration of section over the northern portion of the Albian Gap showing dip

reversal of the base-salt by flexural isostasy due to the deposition of a c. 5 km thick post-

Albian rollover (fig. 9). The Albian Gap is at present 28 km, resulting primarily of post-Albian

822 *extension (26 km).* 



823

Figure 18: New kinematic model explaining the origin and evolution of the Albian Gap. (a-b) 824 During the Albian, salt deformation was controlled by salt detached extension with 825 basinward-dipping normal faults and development of a 30 km wide reactive/passive diapir 826 downdip. (c) During the early Late Cretaceous, margin-scale progradation of sediments over 827 828 the earlier-formed passive salt wall resulted in develop of small landward-dipping normal 829 faults (extension) and salt expulsion (differential loading) from the diapir onto the São Paulo Plateau further downdip. (d) Continuous progradation resulted in further extension with 830 development of larger landward-dipping faults due to progressive landward-rotation of the 831 base-salt caused by isostatic readjustment of the base-salt, and salt expulsion within the 832 833 Albian Gap, salt inflation, active diapirism and translation further downdip.