1 This is a non-peer reviewed preprint submitted to EarthArXiv. The manuscript is submitted for review in Hydrogeology Journal.

2

5

6 7 8

9

10

11 12

13

14

15 16

Applying a science-forward approach to groundwater regulatory design

Deborah Curran^{1*}, Tom Gleeson² and Xander Huggins³

- Faculty of Law and School of Environmental Studies, University of Victoria, Victoria, Canada. ORCID: 000-0002-6014-0553 dlc@uvic.ca
 Department of Civil Engineering and School of Earth and Ocean Sciences, University
 - 2. Department of Civil Engineering and School of Earth and Ocean Sciences, University of Victoria, Victoria, Canada. ORCID: 0000-0001-9493-7707
- Department of Civil Engineering, University of Victoria, Canada; and Global Institute for Water Security, University of Saskatchewan, Saskatoon, Canada. ORCID: 000-0002-6313-8299
- Corresponding author
 - Keywords: Groundwater protection, Regulatory design, Indigenous authority, Canada, British Columbia
- 17 18

19 Abstract

20 Groundwater sustainability is challenged by the difference between legal and scientific

21 understanding of groundwater as well as the lack of focused attention to regulatory design in the

22 literature on groundwater institutions, governance and management. The purpose of this paper is

- to use groundwater science to direct the necessary elements of regulatory design for the unique
- 24 characteristics of groundwater. Using plain and interdisciplinary language that could be applied
- 25 in any jurisdiction or region, the article describes seven groundwater characteristics as processes,
- 26 functions, qualities, physical sustainability, scale, information and data, and physical state. Using
- 27 the characteristics of groundwater embeds the scientific understanding of groundwater into
- regulatory design and enables the expression of new values, such as Indigenous rights to water.Applying these characteristics to a case study of new groundwater regulation in a sub-national
- 30 jurisdiction in the global north British Columbia, Canada highlights the failure of regulatory
- 31 design even in a well-resourced jurisdiction where environmental regulation is the norm.
- 32 Groundwater in British Columbia is extremely heterogeneous in quality and function with low
- 33 observation density and undefined sustainability goals where regulations are applied on
- 34 uniformly. Looking forward, three recommendations can be drawn using the characteristics of
- 35 groundwater to improve regulatory design in British Columbia: defining sustainability goals and
- 36 ecological thresholds; regionalizing and prioritizing; and long-term planning. This science-
- 37 forward and interdisciplinary approach has implications for legally pluralistic states with
- 38 customary water entitlements. It also provides practitioners with an interdisciplinary language
- 39 that can be useful for assessing current and future regulatory design.

40

1. Introduction: regulatory design as a missing ingredient in groundwater sustainability

- 41 42
- Oversimplification of our design options is dangerous since it hides more of the
- 43
- working parts needed to design effective, sustainable institutions than it reveals. And, 44 it reduces our awareness of the need to monitor outcomes and improve them over
- 45 time through better processes of learning and adaptation (Ostrom, 2005, 256).
- 46

47 Since the 2000's the conversation about the sustainability of groundwater has increasingly turned 48 to issues of governance. Noting the disproportionate research focus on groundwater science and technology that ignores the people involved (Mukherji & Shaw 2005, 329), water scholars and 49 experts ascribe the crisis in water to a failure in governance (Global Water Partnership, 2000). 50 51 More generally, environmental governance, which includes regulatory design (defined in Box 1) for groundwater, is not simply a technical endeavour but involves complex socio-ecological 52 53 processes both within and beyond the state (Harris 2017; Taylor 2015). Groundwater 54 management and regulation is equally about social change where hydrosocial processes also 55 shape waterscapes (Robertson 2015; Nygren 2021). Therefore, scholars are calling for a shift in 56 the focus of groundwater management as a purely technical science or legal endeavour to a 57 governance that accounts for multiple scales, actors and approaches needed (Mukherji & Shaw 58 2005).

59

60 Placing more emphasis on governance and the social aspects of groundwater through water

61 resources policy, administration and law necessitates an interdisciplinary approach (Caponera &

Nanni 2019, 4). Groundwater regulation is a key tool for policy implementation and structuring 62

63 governance arrangements (Mechlem 2016; DeStefano and Lopez-Gunn 2012), as well as for

adapting uses and protecting water from the impacts from climate change (Nanni 2012; Cullet 64

65 2017). While regulatory design is challenged by uncertainty (Jones 2007; Muchamore 2016), it is

66 important to take an integrated approach that values groundwater science, social relations and 67 institutional structures (Mukherji & Shaw 2005, 343).

68

69 This evolving context for the complexity of groundwater governance reveals at least two

70 challenges for advancing groundwater sustainability. The first is that legal views about

71 groundwater often differ fundamentally from scientific understanding of the scope and qualities

- 72 of groundwater such that legal distinctions "bear no resemblance to geological reality" (Nelson &
- 73 Quevauviller 2016, 175). Groundwater regulatory design as part of water resources regulation
- 74 continues to be preoccupied with allocating use entitlements and property rights in water
- 75 (Dellapena and Gupta 2021; De Stefano & Lopez-Gunn 2012, 150). The second challenge is that
- the significant literature on groundwater institutions, governance and management lack focused 76
- 77 attention to regulatory design. Articles dealing with regulatory design in general do not define the
- 78 term (Muchamore 2021; Jones 2007), and scholars tend to focus on the features of policy and
- 79 regulatory design such as flexibility, predictability and incentives (Pettersson and Söderholm
- 80 2014) and their failure (Koski 2007). Authors have examined how dependent structures, such as

- 81 institutions, should have an impact on regulatory design (Araral 2014). In the case of water,
- 82 regulatory design is not just about creating a permit system for water users but includes how the
- 83 law enables the features of the entire regime for water protection and management from planning
- 84 to who makes decisions through diverse institutions.
- 85

86 Groundwater regulation literature includes technical, case study, and interdisciplinary synthesis 87 approaches. Technical research includes examining the relationship between well drilling, 88 abstraction and regulation (November 2021; Naber and Molle 2017), as well as modeling or 89 testing how different regulations will affect a stated issue (Liao et al 2016; Guo et al 2015; 90 Missimer et al 2014; Rinaudo et al 2014). Case studies of special status or place-specific 91 groundwater regulation abound (Knorr et al 2021; Turco & Petrov 2015; Cullet 2014; Apaydin 2011) and include optimal regulation to achieve a specific outcome (Aamoudse et al 2017; Ling 92 et al 2020; Li 2018), and compliance (Holley et al 2020). Interdisciplinary syntheses have 93 94 evaluated the social, political and economic factors that influence the success or failure of 95 groundwater regimes and noted trends, challenges, or established practice (Mukherji & Shaw 96 2005; Theesfeld 2010; FAO 2016; Mechlem 2016; Nelson & Quevauviller 2016; Molle & Closas 97 2020a). Noting that most quantitative groundwater regulation regimes fail, Molle and Closas 98 (2020b) identified strengths and weaknesses in political will, the extent of quantification of the 99 resource, institutional capacity, and social norms, including how the attributes of aquifers affect 100 policy implementation through institutions. While few examples exist of regulation that achieves 101 quantitative groundwater sustainability, authors note that the relative successes demonstrate 102 aquifer-specificity (rather than national or regional approaches), wells that are easily defined (either small in number or managed by a defined user group), users that can be identified by their 103 104 physical plant (such as farms), social homogeneity among the primary users (i.e. farmers) or 105 equality of access to licensing, and the state can effectively exercise authority to identify wells, 106 control drilling and take enforcement action (Molle & Closas 2020a). Most recently groundwater 107 governance scholars are calling for a return to Ostrom's principles of institutional design for 108 common pool resources (2005), to examine its ongoing utility for informing groundwater 109 governance (Seward & Xu, 2019).

110

111 Returning to the challenge of legal intention failing to reflect hydrological processes, there is a 112 contemporary research gap in considering how the characteristics of the thing being regulated -113 in this case groundwater - impact regulatory design. Scholars have noted the importance of 114 building from the characteristics of groundwater and aquifers (Theesfeld 2010; Caponera & 115 Nanni 2019, 170), however, studies do not examine whether a regulatory regime meets this 116 precondition that regulatory design must reflect the unique qualities of groundwater. Posing this 117 fundamental question continues the important inquiry into the connection between regulatory 118 design and groundwater sustainability, and also begins to formulate a new interdisciplinary 119 language through which natural and social scientists can explore the complexity of groundwater 120 governance. In addition, this approach permits new or unrecognized socio-ecological elements -121 such as the rights of Indigenous peoples in legally pluralistic jurisdictions that may also hold

122 legal entitlements under state law or Indigenous or customary legal orders and have their own

- 123 knowledge traditions to gain expression within the research (Curran 2019).
- 124

125 The purpose of this paper is to use groundwater science to direct the necessary elements of 126 regulatory design for the unique characteristics of groundwater behaviour, use, and users. It is 127 important to note that evaluating how groundwater should inform regulatory design does not 128 address many of the weaknesses of groundwater management and governance, namely equal 129 access, justice, community stability and economic sustainability. However, an underlying 130 condition for the success of regulatory design such that other policy, funding and management 131 levers can address those values is regulation that is grounded in the characteristics of 132 groundwater. In orienting the regulatory analysis around the nature of groundwater itself, this 133 inquiry is opportune for two reasons. First, the sustainability of groundwater relies equally on 134 natural and social sciences. Though interdisciplinary groundwater science is increasingly being 135 conducted (Barthel and Seidl 2017), disciplines and their different approaches to knowledge do 136 not yet have a common language through which to examine whether groundwater governance is 137 appropriately designed or succeeding. Using the characteristics of groundwater embeds the 138 scientific understanding of groundwater into the regulatory design structure. Second, 139 international norms such as the United Nations Declaration on the Rights of Indigenous Peoples 140 (UNDRIP 1993) and national and sub-national legal orders are directing meaningful attention to 141 Indigenous peoples as an unaccounted user (or governing bodies) in state water regimes 142 (Province of BC 2020). While many state water law regimes, including in BC, do not 143 acknowledge Indigenous rights to water, expression of those rights by Indigenous governments

- reinforces the characteristics of groundwater and the need to sharply correct state regulatory
- 145 design for groundwater.
- 146

147 Using these characteristics of groundwater, the paper is an examination of whether new148 groundwater regulatory design in British Columbia (BC), Canada reflects these characteristics,

- and thus orients the regulatory infrastructure to long-term groundwater sustainability. The case
- 150 study of BC offers a contemporary example of entirely new groundwater regulatory design in a
- relatively homogenous state legal context: no groundwater licences, institutions or governance
- 152 for existed, the common law of groundwater applied to existing uses, and there were no formal
- 153 legal conflicts between users.[1] The state government had consolidated ownership and control
- 154 over water in 1909, as is typical of modern state groundwater regimes (Nelson & Quevauviller,
- 155 2016), however had not explicitly included groundwater in that statement in law until the 1995
- 156 (Water Protection Act 1995). Underlying that assertion of ownership and thus regulatory
- 157 authority over groundwater are state-recognized aboriginal rights and title (Constitution Act
- 158 1982, section 35), with many pre-existing Indigenous legal orders establishing responsibility for
- 159 land and water relations through Indigenous territories throughout the province (Napoleon 2009).
- 160 Legislated drilling parameters for wells have been in place since 2004 but registration of new
- wells was not mandatory. Finally, like many state jurisdictions, the hydrogeology of BC andgroundwater's interaction with surface water and the broader environment is complex, and some

- 163 of the motivation for licensing groundwater uses stems from concern about maintaining adequate
- 164 flows for aquatic species, especially fish (Province of BC 2010cite policy docs in WAM process).
- 165 While not in extreme groundwater crisis, a conservative estimate places 20 percent of aquifers in
- 166 BC under stress from water extraction (Forstner et al 2018). The new licensing process for
- 167 groundwater, commenced in 2016, is displaying many of the weaknesses or failures of other
- 168 groundwater regimes across the globe but in a context where the main structural determinants of 169 good environmental regulation - green advocacy and governance capacity - are strong (Blohmke
- et al 2016). Rather than examining BC's groundwater regulation as a regulatory design exercise
- 171 that is embedded within a history of natural resource rights allocation (Scott 2008) being the
- 172 legal approach that continues to fail groundwater regulation the paper focuses on what
- 173 characteristics of groundwater itself require specific types of regulatory responses.
- 174
- 175 Using both natural and social sciences perspectives, Part 2 of the paper explores common
- 176 characteristics of groundwater and its regulation to identify some common language for
- 177 groundwater governance. The discussion in Part 3 applies this interdisciplinary categorization to
- 178 the new experience of groundwater regulation in BC to assess whether it meets the precondition
- 179 of responding to the attributes of groundwater. Concluding that this new regulatory design does
- 180 not respond to the qualities of groundwater, Part 4 reflects on the synergies between
- 181 hydrogeological processes, best practices in groundwater governance, and how these
- 182 characteristics begin to formulate an interdisciplinary language for groundwater scholars,
- 183 particularly when new interests and information, such as the rights of Indigenous peoples, are
- 184 introduced into the socio-hydrological system.
- 185

186 Box 1: Key terminology

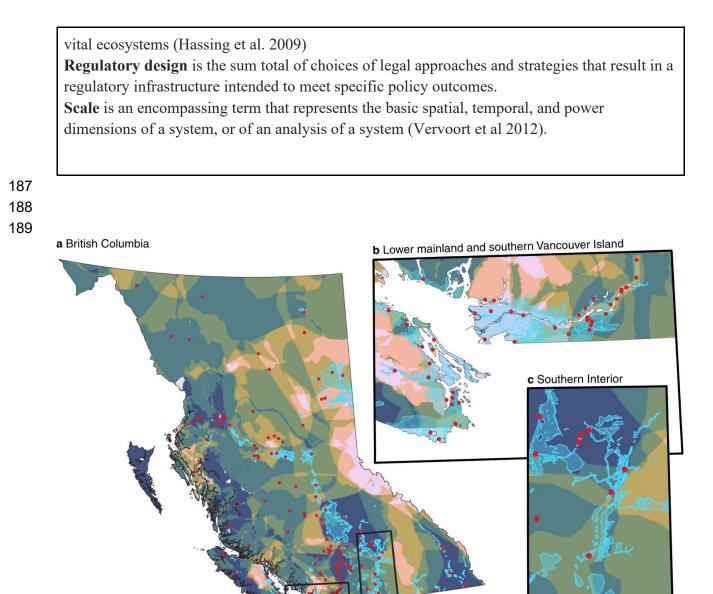
First Nations are the political organisations of Indigenous communities that interact with the state in Canada. Note also the Métis and Inuit political Indigenous communities in Canada. **Governance** is how decisions are made (who makes decisions, how, and at what scale). In policy science, governance has moved beyond the state into many institutions and processes that include civil society, markets, transnational bodies and local organisations as well as state governments (Chandhoke 2003, 2957)

Groundwater sustainability is maintaining dynamically stable groundwater levels, flows, and quality using equitable, effective, and long-term governance and management to sustain water, food, and energy security, environmental flows, and groundwater-dependent ecosystems, infrastructure, social well-being, and local economies for current and future generations

(Gleeson et al. 2020). The focus is on how the physical components of sustainability (maintaining levels, flows and quality) relate to regulatory design (Figure 2).

Indigenous communities are self-identified groups of Indigenous peoples.

Integrated water resources management (IWRM) is a process that promotes the co-ordinated development and management of water, land and related resources to maximise the resultant economic and social welfare in an equitable manner without compromising the sustainability of



- 190
- 191
- Figure 1. Mapped aquifers and First Nations communities, and Indigenous territories in
 British Columbia, Canada. The number of Indigenous territories denotes the claimed

Indigenous territories

2

see c

3

6≤

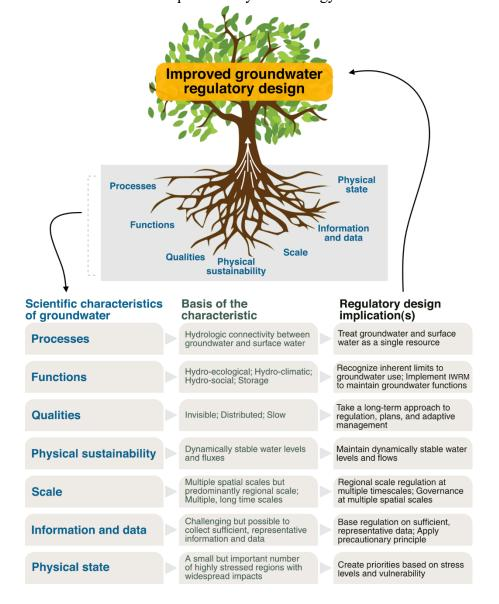
- British Columbia, Canada. The number of Indigenous territories denotes the claimed
 territory of different nations, highlighting that much of BC is shared territory between
- 195 multiple First Nations. Figure 1 data sources: Mapped aquifers: BC gov, First Nations
- 196 communities: ISC, traditional Indigenous territories: <u>https://native-land.ca/</u>

Mapped aquifers

First Nations communities

- 197
- 198
- 199

200 2. Groundwater Science and Regulation: Finding a Common Language 201 As a collaboration of natural and social scientists, finding a common language is important but 202 challenging - a frequent observation in interdisciplinary research (Bracken & Oughton 2006; 203 Freeth & Caniglia 2020) accentuated across multiple knowledge systems. For the author's 204 experience, the interdisciplinary conversations were fruitful and led to a shared understanding 205 that will be useful to other interdisciplinary collaborations. Some of this language or description 206 of concepts may be simple or obvious to people within a discipline (such as hydrogeology), but 207 the authors have found it important to be as clear as possible in order for interdisciplinary 208 conversations to leverage new ways of thinking and move towards solutions. The authors argue 209 that the scientific characteristics of groundwater have regulatory design implications and thus are 210 essential to improved groundwater regulatory design (Figure 2). Therefore, first these scientific 211 characteristics are set out and then their regulatory implications using this shared interdisciplinary language of 'characteristics' and also provide key terminology in Box 1. 212



213

Figure 2. Visualization of an improved approach to regulatory design. The roots are the hydrogeologic characteristics of groundwater which each have regulatory design

216 implications.

- 217
- 218 219

2.1 Key scientific characteristics of groundwater as a resource

220 Groundwater is a dynamic component of the hydrological cycle whose processes and functions 221 play important roles in supporting ecosystems, ecosystem services, Earth system dynamics, and 222 society. The processes are the fundamental physical hydrology of the connections between 223 groundwater and other parts of the water cycle. For instance, groundwater and surface water 224 systems are often hydraulically connected (Winter et al. 1998), though the distribution of 225 groundwater and the configuration of its flow systems are invariably a product of local and regional 226 geology, topography, climate, and increasingly human activity (Margat and van der Gun 2013, 227 Abbott et al. 2019). Functions of groundwater can be summarized using the broad categories of: 228 hydro-ecological regulation, hydro-climatic regulation, hydro-social services and storage (Gleeson 229 et al. 2020). Hydro-ecologically, groundwater discharge to surface watercourses provides critical 230 baseflow which sustains wetlands and streamflow during low-flow months, necessary for the health 231 of aquatic and riparian ecosystems (Barlow and Leake 2012). Groundwater also supports 232 groundwater-dependent ecosystems, which depend on groundwater variously through 233 groundwater-surface water interactions, ecologically accessible groundwater, or as ecosystems 234 which exist within groundwater bodies themselves. Hydro-climatically, water table depth serves 235 as an important control on the land-atmosphere energy balance and dictates whether groundwater-236 climate interactions are unidirectional or bidirectional (Kollet and Maxwell 2008; Cuthbert et al. 237 2019). Hydro-socially, groundwater provides freshwater for a wide array of human activities from 238 drinking to agricultural irrigation to supporting recreational activities and is in many regions a resource of cultural significance (Griebler and Avramov 2015, Gleeson et al. 2020a, Gleeson et al. 239 240 2020b, Kreamer et al. 2015, Moggridge 2020). Lastly, groundwater represents the largest store of liquid freshwater (Shiklomanov 2000, Gleeson et al. 2016, Ferguson et al. 2021). Fluctuations and 241 242 trends in this storage have important implications on sea-level rise, riparian forest loss, land 243 subsidence, flooding, and soil salinization.

244

245 Groundwater has been characterized as a unique natural resource due to its set of distributed, slow, 246 and invisible qualities (Villholth and Conti 2017). Ubiquitously distributed, the water table is 247 located anywhere from intersecting with to hundreds of meters below the ground surface depending 248 on the regional setting (Fan et al. 2020). The combined distributed and slow nature of groundwater 249 necessitates that many spatial (well to global) and temporal (seasons to centuries) scales are 250 relevant when developing sustainability strategies (Aeschbach-Hertig and Gleeson 2012, Gleeson 251 et al. 2020a). The most common scales of consideration are regional watersheds or aquifers and 252 multiannual (i.e. 1-20 year) timescales (Gleeson et al. 2010). The invisible quality of groundwater 253 may be its most difficult characteristic in part since its subsurface existence challenges 254 information and data collection. Data sparsity in groundwater research has been identified as an example of 'science lagging behind policy' (Elshall et al. 2020). Although recent decades have
witnessed the emergence of remote sensing applications in tracking regional scale groundwater
storage trends, and improvements in the ability to model groundwater across continental to global
scales (e.g. Reinecke et al. 2019, de Graaf et al. 2017), coarse-scale global data are often
insufficient for the needs of watershed management (Taylor et al. 2013; Gleeson et al. 2020a) in
the absence of aquifer-scale numerical models or dedicated monitoring well networks which are
underdeveloped or underutilized in most regions of the world (IGRAC 2020).

262

263 While many have asserted the state of groundwater resources constitutes a global crisis (Famiglietti 264 2014), there is significant regional variation in groundwater dependence and rates of depletion 265 (Wada et al. 2010). Yet, over half of the major aquifer systems of the world are being depleted 266 (Richey et al. 2015). Groundwater sustainability is dependent on physical sustainability (Box 1). Groundwater dependence and depletion rates are greatest in agricultural regions and arid to sub-267 268 humid climates, though pressures on groundwater resources are increasing globally as hydrological 269 extremes intensify and surface water availability becomes more variable and less reliable under 270 climate change (Taylor et al. 2013). Existing groundwater use has led to environmental flow 271 thresholds being already transgressed in $\sim 20\%$ of basins where groundwater pumping exists, which 272 could grow to >50% by 2050 (de Graaf et al. 2019). This serves as one example to suggest that not 273 only are groundwater resources in stressed states around the world, but that this state is already 274 leading to a cascade of impacts through social, ecological, economic, and Earth systems.

275 276

277

2.2 Implications for groundwater regulatory design

Mapping the trends and best practices of groundwater regulation onto the scientific
(hydrogeological) characteristics of groundwater demonstrates how the unique qualities of
groundwater create regulatory preconditions for its sustainability. Here, the authors translate each
of the seven groundwater characteristics discussed in Section 2.1 into their implications for
regulatory design. The authors then use this list of implications as a criteria by which they
evaluate the current groundwater regulatory environment in BC in Section 3 - a process which
can be repeated for other jurisdictions around the world.

285

286 The hydrological **processes** that underpin hydrological connectivity between groundwater and 287 surface water resources require that regulation treats ground and surface water as one resource 288 (Villholth 2021, Theesfeld 2010, 135). These hydrological processes are also central to the 289 hydro-ecological, hydro-climatic, hydro-social, and storage functions of groundwater. These 290 functions are characterized by non-linear behaviour with inherent (natural), system-specific 291 thresholds such as environmental flow requirements, maximum water table depths at which root 292 water uptake can occur, or the preserving of functions of cultural significance (Anderson et al. 293 2019). These thresholds should be reflected in the regulatory environment such as through 294 environmental flow regulations or restrictions on yield that prioritize sensitive, critical, or 295 inherently valued areas (Davies, Wilson & Ridges 2021). Treating groundwater and surface water 296 as one resource and managing groundwater to protect its core functions calls on regulatory 297 implementation of the integrated water resources management (IWRM) paradigm (Hassing et al. 298 2009). Implementing IWRM links groundwater and surface water regulatory design 299 considerations with other activities affecting the water cycle such as sanitation, land use, 300 agriculture, energy, and other subsurface uses (Van der Gun, Aureli & Merla 2016). 301 Groundwater's distributed and slow qualities impart a number of considerations for regulatory 302 design. Its distributed nature is accompanied by significant physical and functional heterogeneity 303 which necessitates place-specific solutions (Mukherji & Shah 2005, 336) such as special 304 management zones where groundwater abstraction is restricted or prohibited (Caponera & Nanni, 305 201; Mechlem 2016, 6). Attention to what uses of groundwater are valued and permitted also 306 would be more specific, for example an "industrial" use would be categorized in multiple subcategories according to impact (Molle & Closas 2020a, 1966). Groundwater's slow behaviour 307 308 also must be reflected in regulatory design. This can be achieved through implementing long-309 term management plans which also require adaptive management elements. Adaptive 310 management enables regulatory approaches to be changed over time depending on evolving 311 aquifer conditions (Caponera & Nanni 2019, 204), which is increasingly necessary as 312 groundwater systems are under increasing pressures from human use and climate change. 313 Sustainability and the precautionary principle are the foundational goals and policies, 314 respectively, informing groundwater regulation (Mechlem 2016, 7). To achieve physical 315 sustainability in groundwater systems, allocation decisions must take into account recharge rates 316 and discharge to surface water (i.e. groundwater-surface water fluxes) (Mechlem 2016, 8) such 317 that groundwater levels, fluxes, and quality remain dynamically stable. These outcomes, 318 however, are not possible by constraining management approaches to allocation decisions alone 319 and must be incorporated into larger integrated management plans. 320

321 Temporal and physical scales for regulation and governance crucial to consider. Aquifer- or 322 basin-scale data, planning and agencies support state government planning and protection 323 mandates (Council of Canadian Academies, 2009 193). As success (i.e. 80%) in achieving 324 licensing can take 20 years (Molle & Closas 2020a 1970), groundwater regulation must have 325 appropriately phased and sequential implementation commitments that target resources to basins 326 in order of priority to optimize the use of human resources for user registration and planning 327 (Mukherji & Shaw 2005, 337). Linking a diversity of water resources institutions at different 328 scales through IWRM enables integrated planning and the ability to respond locally to new 329 problems and emergencies (Caponera & Nanni 2019, 11; Mechlem, 9; Theesfeld 2010, 139; 330 Mukherji & Shah 2004; 339). The scale of governance through time must also align the physical, 331 jurisdictional and social boundaries: "This involves an appreciation of three effective levels of 332 integration, integration within the hydrological cycle (the physical processes), integration across 333 river basins and aquifers (spatial integration) and integration across the overall social and economic fabric at national and regional levels" (Burke, Sauveplane & Moench 1999, 308). Such 334 335 a conjunctive use approach is best embedded within an overall planning framework at the aquifer, 336 watershed or basin scale (Mechlem 2016, 9; Theesfeld 2010, 135) that is separate from special

337 protected areas that respond to an identified need (Caponera & Nanni , 172, 202).

338

339 There is wide consensus that reliable groundwater information and data are precursors to 340 effective groundwater governance. This prerequisite applies both to understanding the state of the 341 resource itself (Mukherji & Shah 2005, 339; Van der Gun 2007) and to creating a common 342 understanding about groundwater processes so that the public, groundwater users, Indigenous 343 communities and state governments can act based on collaborative learning and groundwater 344 protection (Theesfeld 2010, 139). High quality data, which is challenging to obtain, requires state 345 support for groundwater and Indigenous organizations to develop, coordinate, and integrate 346 community-based and participatory efforts with state run and public research initiatives that 347 employ a diversity of methods to collect and analyze hydro-geological and related data. This 348 data collection should include the monitoring of groundwater use and groundwater system states 349 (Mechlem 2016, 9) but could also include the monitoring of indicators of the role of groundwater 350 in supporting its core hydro-climatic, hydro-ecological, and hydro-social functions. 351

352 Therefore, the state of groundwater requires regulation that is place-specific, adaptive and 353 imposes limits on abstraction to maintain the functions of groundwater. Typically expressed first 354 in management plans, different terms denote restrictions on groundwater use and include 355 "sustainable diversion limits" (Australia), "good groundwater status" (European Union) and "safe 356 yield" (western United States) (Nelson & Quevauviller 2016, 178). Such limits must not just 357 apply to individual licences (volumetric) but must consider aquifer-wide, cumulative impacts 358 (Molle & Closas 2020a, 1967; Mechlem 2016; Nelson & Quevauviller 2016, 181). While state 359 governments often set these overall governance policies, a network of groundwater-dependent 360 actors, including aquifer management organizations, have a role in creating policies and plans, as 361 well as ongoing implementation and data collection leading to "more effective and legitimate 362 forms of groundwater governance" (Theesfeld 2010, 139; Lopez-Gunn 2009, 157; Caponera & Nanni 2019, 208; Mechlem 2016, 11). This includes recognizing the unique status of customary 363 364 or Indigenous water rights in the hydro-social regime (Caponera & Nanni 2019 181). Given that 365 groundwater systems exist across a range of states of stress and vulnerability, the implementation 366 of regulations should be sequenced based on a prioritization scheme that reflects the intra-367 jurisdictional gradient to experience impacts from existing and projected stress.

- 368
- 369
- 370

3. New Opportunities in Groundwater Regulation: The Case of British Columbia, Canada

371

The Province of BC set out its modern policy framework for water in 2009 (Province of BC 2009). The *Living Water Smart* document included a commitment to protect the connection
between ground and surface water by regulating "groundwater use in priority areas and large groundwater water withdrawals" by 2012, which followed on the heels of the Groundwater
Protection Regulation aimed at protecting groundwater quality and quantity by creating well drilling and construction standards (49). The Province of BC then put into motion a *Water Act*

modernization process that included a Discussion Paper (2010a), Policy Proposal (2010b) and

- 379Legislative Proposal (2013). All these documents signaled groundwater sustainability as a key
- 380 concern and motivating policy objective. For example, the Discussion Paper identified BC's
- 381 water law as having a "key role in ensuring the sustainability of BC's water resources" (1) and
- 382 the Policy Proposal noted aquifer sustainability as one of the motivations for the policy directive
- to regulate groundwater use (10). These specific policy outcomes are important to evaluating the
 regulatory design for groundwater in BC (Section 4), as is done below after setting the stage with
- the state of scientific knowledge about groundwater (Section 3.1) and describing the *Water*
- 386 *Sustainability Act* and groundwater regulation (Section 3.2).
- 387

389

388 *3.1 State of knowledge about groundwater in British Columbia*

British Columbia's highly variable environment, climate, and geology yields a complex set of
hydrogeological systems across the province, with regional variation in aquifer types,
groundwater functions, and system states. Figure 3, maps core groundwater and groundwater-

related variables across the province based on the seven characteristics of the resource listed in

- Figure 2 and Section 2.1. Where feasible, the authors also compare the distribution of thesevariables within BC to other sub-national jurisdictions around the world or across North America
- to situate BC in a broader context.
- 397

398 A key groundwater **process** is the well recognized connection between groundwater and surface

- 399 water (Winter et al 1998). These connections are highly variable as shown through a
- 400 quantification of the groundwater contribution to environmental flow across the province (Figure
- 401 3a). Major contributions are visible on Vancouver Island, the Haida Gwaii archipelago, and in the
- 402 Coastal Mountains yet are low throughout much of the province's interior. These environmental
- 403 flow contributions also highlight the hydro-ecological **function** of groundwater.
- 404 There is also significant spatial variability in the hydroclimatic functions of groundwater. British
- 405 Columbia has a significant regional variability in climate (Figure 3b) with eight Köppen Climate
- 406 Zones within the province. This makes BC one of the most climatically diverse sub-national
- jurisdictions in the world, and contributes to the four major hydro-climatic regimes within theprovince: pluvial, nival, hybrid, and glacierized (Allen et al., 2014; Eaton and Moore, 2010). BC
- province: pluvial, nival, hybrid, and glacierized (Allen et al., 2014; Eaton and Moore, 2010). BC
 is not only hydro-climatically diverse but this variation can occur over short distances: hot semi-
- 410 arid climates in the province's southern interior are located just ~400km from coastal temperate
- 411 climates.
- 412

413 Significant geological heterogeneity, diverse landforms, and climate variability all contribute to

- 414 highly variable groundwater **qualities**. For example, water table depths vary across the province
- from anywhere between <1 m to >500 m below the ground surface (Figure 3c). Similar to its
- 416 climate, this variability in depth to the water table is an outlier among other sub-national
- 417 jurisdictions globally. This variation in water table depth has important implications for
- 418 groundwater-climate and groundwater-surface water interactions. Another example of BC's

- 419 groundwater heterogeneity is the range of groundwater response times (Figure 3d). Groundwater
- 420 response times, or the time required for the groundwater system to re-equilibrate to a change in
- 421 boundary conditions, ranges from less than 10 years to over 10,000 years within the province.
- 422 This range of >10,000 years (max-min) in groundwater response times is also among the largest
- 423 within a single sub-national jurisdiction globally. This slow quality of groundwater, coupled with
- 424 its extreme variability, highlights the challenges of managing groundwater in BC as groundwater
- 425 systems function in fundamentally different ways and over radically different time scales
- 426 depending on the location within the province.
- 427

428 The physical **sustainability** of groundwater can be examined using water level data although this 429 is a major challenge based on the information available as described below. In 2019, the province conducted a trend analysis of water levels in 121 observation wells that have been 430 431 monitored for over ten years. Of these wells, 85% were found to have stable or increasing water 432 levels while 15% are experiencing moderate to large rates of decline (Province of BC 2019a). 433 These changes in water levels reflect changes in groundwater storage in BC's aquifers, and this 434 subsurface storage of freshwater is one of groundwater's core functions (Gleeson et al. 2020). 435 The information and data on groundwater within BC is summarised in Figure 3e. Over 1,100 436 aquifers have been mapped in the province, with a surface area coverage of over 30,000 km² 437 (Province of BC no date-c). Groundwater provides water for a variety of user groups including 438 private domestic (~30% of British Columbians rely on groundwater for their drinking water), 439 industrial, irrigated agriculture, and finfish aquaculture (Forstner and Gleeson, 2019; Government 440 of British Columbia, 2020). Public hydrogeologic data is based on a groundwater observation 441 well network of just 220 wells (Province of BC no date-b). Unlike its physiographic variability, 442 where BC is a global outlier, the province has among the least dense observation well networks 443 when compared to other sub-national jurisdictions within North America (i.e. the 48 contiguous 444 United States and the other nine Canadian provinces).

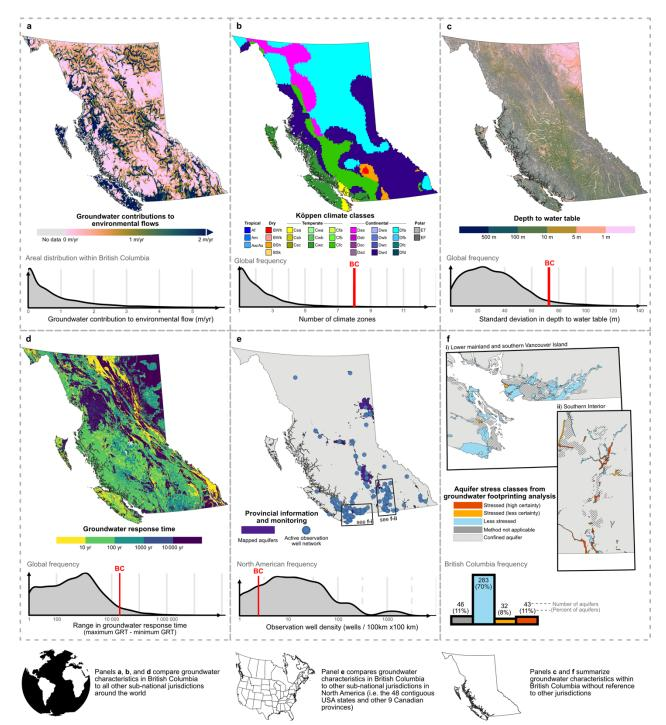
445

The physical state of groundwater is characterized by a number of 'hot spots' within the province where aquifers are stressed and groundwater levels are dropping. Seventy five (~20%) of the mapped aquifers of the province have been identified as in stressed conditions (Figure 3f). These estimates are based on available data, and the existing limitations on hydrogeological data within BC constrain the ability to measure groundwater use and quantify aquifer stress with greater specificity (Forstner et al 2018). The stressed aquifers of the province concentrate throughout the dry interior, but are also found in the more populated regions of lower Mainland, within the limits

- 453 of Metro Vancouver, and on Vancouver Island's east coast.
- 454

455 In sum, groundwater in BC can be understood as extremely heterogeneous in its characteristics

- and functions, poorly monitored due to a low observation well density, and in conditions of stress
- 457 in a number of 'hot spots' which are predominantly located in populated and arid regions.
- 458 Together, this reality emphasises the importance and challenge of robust groundwater
- 459 management in the province.





- 461 Figure 3. Characteristics of groundwater within British Columbia, and in comparison to
- 462 other state, provincial, or equivalent (sub-national) jurisdictions. a) Groundwater's
- 463 contribution to environmental flows, and the distribution of this contribution across British
- 464 Columbia. b) Köppen climate zones within BC, and the distribution of the number of
- 465 climate zones across sub-national jurisdictions globally. c) Depth below the ground surface
- 466 to the water table, and the distribution of standard deviation of depth to the water table in
- 467 all sub-national jurisdictions globally. d) Groundwater response time, and the range

- 468 (maximum minimum) in response times within all sub-national jurisdictions globally. e)
- 469 Mapped aquifers and observation wells, and the density of observation wells in all sub-
- 470 national jurisdictions in the contiguous United States and Canadian provinces. f) Aquifer
- 471 stress classification, and the distribution of stress classes across applicable unconfined
- 472 aquifers in British Columbia. Figure 3 data sources: a) Mohan et al. *in prep*, b) Peel et al.
- 473 <u>2007</u>, c) Fan et al. <u>2013</u>, d) Cuthbert et al. <u>2019</u>, e) Aquifers: Province of British Columbia
- 474 <u>n.d.</u>, Observation wells: Province of British Columbia <u>n.d.</u>, f) Forstner et al. <u>2018</u>
- 475

477

476 3.2 *Water Sustainability Act* and groundwater regulation 2016-2020

478 Into its hydrologic and hydrogeologic diversity, the Province of BC significantly modernized the 479 century-old water law in 2016. It is an understatement to say that BC followed the "laissez faire 480 mode" of groundwater management (Kemper 2007): a key feature of the new law was to regulate 481 groundwater for the first time. The Water Sustainability Act mandated groundwater licences for 482 all non-domestic users across the entire jurisdiction (sections 6 and 140, Water Sustainability 483 Regulation section 55), some 20,000 anticipated licences (Province of BC no date-a), with the 484 possibility of including domestic users in all or parts of the province in the future (section 136). 485 The government gave existing groundwater users three years to apply for a licence and included 486 two incentives: That applications would be at no cost and the Province of BC would recognize 487 valid applications during this period within the 'first in time, first in right' priority system 488 (Province of BC 2016a and no date-a). This means that groundwater licences for existing uses 489 would receive priority of use within the current surface water licence regime as of the proven 490 date of first use of groundwater. Attempting to integrate surface and groundwater regulation, any 491 existing groundwater users who did not apply within the three-year period would be required to 492 pay an application fee and would lose their priority of use and be treated as applications for new 493 groundwater abstraction. Groundwater licensees would also pay the same water rental rates of 494 surface water users, the rate for which the Province of BC doubled to $2.25/1000m^3$ for 495 commercial and industrial uses as part of the new law (Province of BC 2016b; Water 496 Sustainability Fees, Rentals and Charges Tariff Regulation 2016)

497

497 498 Other features of the *Water Sustainability Act* provide additional context to this new regulatory

design for groundwater. Also for the first time, any decisions about new entitlements such aslicences must consider environmental flows in streams, including in relation to "an aquifer the

- 501 decision maker consider is reasonably likely to be hydraulically connected to that stream"
- 502 (section 15). However, applications for existing non-domestic groundwater uses are exempt from
- 503 an environmental flow needs analysis (Water Sustainability Regulation section 55), and the
- 504 province-wide environmental flow needs policy does not elaborate methodologies for assisting
- 505 decision makers to evaluate aquifer impacts (Province of BC 2016c). The new law requires
- 506 decision makers to consider applications for licensing existing groundwater uses even where
- 507 regulations designate an aquifer as having insufficient water (section 135).
- 508 The new law expanded on a water planning mechanism to permit regional or watershed-specific

509 water sustainability plans, the implementation of which can address conflicts about water use

- 510 (section 65), bind identified statutory decision makers in other sectors such as forestry (section
- 511 76) and change existing use entitlements (section 79). Plan implementation can also restrict or
- 512 prohibit the use of land and resources (section 78), well construction and groundwater use
- 513 (section 83). There are ongoing discussions with several First Nations about water sustainability
- 514 planning processes (Curran 2019; Province of BC 2020), and the Province of BC has just
- 515 committed to one in partnership with Cowichan Tribes for the Koksilah watershed (Province of 516 BC 2022).
- 517

518 Finally, the new groundwater regulations do not consider the impact of aboriginal and treaty 519 rights on existing and new licenses, as well as the entire water balance in a watershed. While the 520 Provincial government has a duty to consult First Nations on licensing decisions (Curran 2017) 521 the new groundwater regime's automatic insertion of existing groundwater uses into the priority 522 system alongside surface water uses absent sufficient data ignores cumulative impacts to 523 Indigenous interests and prevents meaningful assessment of aquifer sustainability (Curran 2019;

- 524 *Yahey v BC* 2021).
- 525

526 This regulatory design - a three-year window for applications for non-domestic uses for 527 groundwater across the entire province – resulted in less than 10 percent of non-domestic 528 groundwater users had applied for a licence by the three-year application deadline in February 529 2019 (Parfitt 2021). The Province of BC's response was to extend the period of eligibility for 530 applications for another three years to 2022 (Province of BC 2019b; Water Sustainability 531 Regulation 2016 section 55). However, despite a last-minute rush in applications, about 60 per cent of existing users missed the March 1, 2022 deadline and risk losing their access to water 532 533 (MacLeod 2022). Now the majority of non-domestic groundwater are out of compliance and achieving meaningful groundwater regulation is challenging. The Province of BC's choice to 534 535 "enforce" the new law by extending the deadline for applications replicates the experience of other jurisdictions, such as Spain (Fornes, 2005) decades ago, which underscores the need for 536 537 regulatory design that mandates basin- or aquifer-specific approaches that include local 538 governance mechanisms such as water or aquifer management councils (Wester et al, 2011).

- 539
- 540

4. Implications for Future Regulatory Design and Recommendations

542

541 4.1 Assessing the current regulatory design in British Columbia

543

544 The authors begin by applying the characteristics of groundwater regulatory design to the case study of BC to assess whether the new groundwater regulations were designed according to the 545 546 lessons learned internationally, and consistent with the characteristics of groundwater itself 547 (Table 1). The Water Sustainability Act regulates both streams and aquifers so current regulations 548 are consistent with groundwater **processes**. The current regulatory design is partially consistent 549 with the groundwater **functions** in that an environmental flow policy suggests risk-based

- 550 processes to assess hydroecological functions but importantly, the current policy does not
- explicitly consider groundwater or apply to existing users. While the new *Water Sustainability*
- 552 *Act* requires decision makers to consider environmental flows where aquifers are hydrologically
- 553 connected, the law exempts licence applications for existing groundwater uses from that analysis.
- 554 In practice the new regime locks in existing unregulated use of groundwater without any
- overarching ecosystem standards or adaptive management mechanisms.
- 556

557 Similarly, groundwater qualities are partially consistent; licensing without end dates are certainly 558 long-term but this same permanence makes adaptive management challenging. The new 559 regulatory design applied to all non-domestic users and their use entitlement status automatically 560 fit into the existing surface water regime for priority of use. No basin or aquifer analysis 561 assessing recharge or sustainable withdrawal informed this priority scheme, and regulators did 562 not undertake a cumulative effects assessment to determine whether any specific aquifer could 563 sustain current use. Regulators fell prey to what Molle and Closas (2020, 1970) term the 564 "licensing policy dilemma" where licensing without justification and licensing once over 565 abstraction has occurred will result in regulatory failure.

566

567 Although 'sustainability' is in the name of and an inherent motivation for the *Water* 568 Sustainability Act, sustainability is not clearly defined and no sustainable goals or targets have 569 been explicitly developed. For example, there are no current regulations or plans based on 570 maintaining groundwater levels, flows or quantity. The Province of BC operationalized 571 groundwater licensing for non-domestic uses at the scale of the whole province irrespective of 572 intensity of use or vulnerability of the aquifer. The temporal and institutional scales were 573 similarly monochrome. The Province of BC extended the unrealistically short three-year 574 timeframe for applications for existing users to six years when it became evident that a very small 575 number of users subject to the new regulation would apply. Institutionally, all regulation and 576 governance remained at the broad sub-national provincial scale. This acontextual blanketing of 577 provincial jurisdiction occurred without the direction of basin, watershed or aquifer plans that 578 reflect the challenges of and objectives for a hydrological region. There is no obvious or stated 579 connection between available information and data and regulations. For example, regulations 580 are the same regardless of where monitoring data, which is sparse and may not be representative 581 of all aquifers, is available. While there is sufficient information to justify groundwater regulation 582 for several threatened aquifers or where they are hydrologically connected to vulnerable fish-583 bearing watercourses (Halstead 2018), this information has not been publicly integrated into the 584 regulatory design. Finally, the state of **regulations** were applied over the whole province without 585 considering highly stressed regions

586

587 Two additional priorities of the Province of BC that operate alongside the new groundwater

- regulatory regime underscore the need to rescale to local governance for ground and surface
- 589 water. First, in 2019 the Province of BC enacted the *Declaration on the Rights of Indigenous*
- 590 *Peoples Act* (2019c), through which that government commits to ensuring consistency between

591 provincial law and UNDRIP. While it is beyond the scope of this paper to assess what UNDRIP

will mean for groundwater regulation, the principle of free, prior and informed consent is of

593 central importance to First Nations (White 2019). Consent requires more than consultation

594 (Moore, von der Porten, Castleden 2017) and watershed- or territory-based water governance is

expected. Second, the Province of BC has entered into several memoranda of understanding withIndigenous governments to pursue Water Sustainability Plans. Acknowledging longstanding low

596 Indigenous governments to pursue Water Sustainability Plans. Acknowledging longstanding low597 flow issues, the state government is showing willingness to develop watershed-specific plans and

598 governance structure to address conflicts in water use (Province of BC 2020; Curran 2019).

599 While regulatory design for groundwater formally remains at a provincial scale, more fine

600 grained planning and governance processes are proceeding by agreement.

601

602 Overall, the evidence from applying the characteristics of groundwater indicate that the Province 603 of BC largely failed to design its new groundwater regime according to the lessons learned 604 internationally, and pursuant to regulatory design that attends to the characteristics of 605 groundwater itself (Table 1). In the context of BC where the state demonstrated its ability and 606 willingness to implement groundwater regulation by creating a new regime from the aquifer up, 607 the regulatory design approach of province-wide application to broad user categories was a 608 mismatch to groundwater's requirement for more nuanced watershed-specific attention that 609 meaningfully links surface and groundwater regulation. The short time and broad geographic 610 scales means that the financial resourcing for this project was spread thinly across the entire 611 province instead of concentrated first in the areas of greatest groundwater stress. Finally, by 612 inserting existing groundwater users into the existing 'first in time, first in right' priority system 613 in BC, the provincial government missed an opportunity to assess the sustainability of both 614 surface and groundwater use in each watershed and establish local watershed governance 615 mechanisms that could be a venue for also addressing outstanding aboriginal rights and title.

616

617 4.2 Implications for regulatory design in British Columbia

618 These critiques and considerations point to how the characteristics of groundwater could 619 potentially be used to improve regulatory design (Table 1), which then lead to recommendations 620 below. In the future even more social-ecological processes could be included for example by 621 considering that water could have value beyond extraction as a resource. For example, the Syilx 622 Okanagan Nation water declaration positions water as a relation towards which Syilx people have 623 responsibilities (2014). Given the hydrogeologic and hydroclimatic variability across the province (Figure 3), the **functions** of groundwater could be more robustly included in regulations 624 625 at a regional scale to maintain hydro-ecologic, hydro-climatic and storage functions, as well as 626 limits to use based on responsibility to land/water in Territory, potentially through Water 627 Sustainability Plans (which could operationalize Integrated Water Resource Management). The 628 qualities of groundwater suggest the importance of long-term, ecosystem-based Water 629 Sustainability Plans with built in adaptive cycles, collaborative governance with Indigenous 630 communities, and licensing that is adaptive to changing conditions (Curran and Brandes 2019). 631 Physical sustainability could be enhanced through regional Water Sustainability Plans that

- 632 implement regulations that mandate water levels, flows and quality. These could be strengthened
- 633 by triggers for protection and emergency orders located with both Indigenous governing bodies
- and state governments as well as assessments of cumulative effects across territory and with
- 635 watersheds. The importance of scale to future groundwater licensing points to place-based
- 636 widespread licencing in targeted regions (phased implementation) ideally using ecological and/or
- 637 Indigenous territory as the relevant scales. Regulatory processes need to be more directly
- 638 connected to information and data such as representative monitoring data and collaborative data
- 639 generation with Indigenous and non-Indigenous communities accounting for ownership, control,
- access and possession of data (OCAP or data sovereignty First Nations Information Data
- 641 Centre, no date) is crucial. Finally, it is important to emphasise the importance of prioritizing642 highly stressed regions where the **physical state** of groundwater is most at risk.
- 642 643

Regulatory design implication	Current use in BC regulations	Potential use in BC regulations
Processes: Water as a single resource	Yes; streams and aquifers both regulated under <i>Water</i> <i>Sustainability Act</i>	Water has value beyond extraction as a resource (for example, Syilx Okanagan Nation declaration 2014); Apply environmental flow policy consistently
Functions: Inherent limits to groundwater use; and Integrated Water Resource Management to maintain functions	Partially; environmental flow policy suggests risk- based process to assess hydroecological functions; current policy does not explicitly consider groundwater or apply to existing users	Regulations at a regional scale to maintain hydro-ecologic, hydro- climatic and storage functions and include groundwater; Limits to use based on responsibility to land/water in Territory; Mandatory environmental flows based on Indigenous knowledge and western science; Integrated Water Resource through Water Sustainability Plan mechanism
Qualities: Importance of long-term regulatory approach, plans and adaptive management	Partially; licenses are long term but permanent licensing makes adaptive management challenging	Long-term, ecosystem-based Water Sustainability Plans with built in adaptive cycles; Collaborative governance with Indigenous communities; Licensing that is adaptive to changing

Table 1. Evaluating current and potential use of regulatory design implications in BritishColumbia

		conditions
Physical Sustainability: Regulation based on maintaining water levels, flows and quality	No; no current regulations based on maintaining levels, flows or quantity	Regional Water Sustainability Plans and implementing regulations mandating water levels, flows and quality; Triggers for protection and emergency orders located with both Indigenous governing bodies and state governments; Cumulative effects across territory and within watersheds monitored and drive adaptation.
Scale: Regulation and governance at multiple spatial (watershed/region) and temporal scales	No; regulations applied over whole province with short licensing application period	Place-based widespread planning, data generation and licencing in targeted regions (phased implementation); Ecological and Indigenous boundary scales
Information and data: Regulatory design based on sufficient, representative and accessible data; Application of precautionary principle when dealing with sparse or limited data	No; unclear connection between regulations and monitoring data which is sparse and not representative of all aquifers	Directly connect regulatory processes and more representative monitoring data; Collaborative data generation with Indigenous and non-Indigenous communities accounting for OCAP.
State: Regional prioritization schemes based on stress levels	No; regulations applied over whole province without considering highly stressed regions	Prioritize highly stressed regions or regions with unique hydrological cultural values

646

647 4.3 Recommendations for regulatory design

648

649 Groundwater regulations are still relatively new to BC and there is still time to course correct.

650 The authors identify three overarching yet integrated and concrete recommendations based on the

651 common themes described above of how the characteristics of groundwater could be used to

652 improve regulatory design: 1) Defining sustainability goals and ecological thresholds; 2)

653 Regionalizing and prioritising; 3) Planning for the long term and adaptively. Defining

- 654 sustainability and ecological thresholds depends on scaling up groundwater data collection and
- use of that data in priority watersheds with the involvement and knowledge of local authority
- 656 holders (Indigenous communities) and stakeholders. Water Sustainability Plans can explain the
- adaptive mechanisms for those goals and thresholds, as well as distributed governance and
- 658 priorities for water management and use, that rely on ongoing review mechanisms, such as every
- 659 five years. Regulations under the *Water Sustainability Act* can implement the mandatory aspects
- of the watershed agreement expressed through Water Sustainability Plans.
- 661

662 Across these three recommendations the emphasis is on the importance of a distributed, 663 collaborative and Indigneous-led approach. Practically, these three recommendations can all be 664 implemented by quickly identifying a small number (<5) priority watersheds, aquifers or regions 665 in which to concentrate groundwater licensing, and redeploy regulatory efforts in those areas. These may be in locations where there are existing agreements between Indigenous governing 666 667 organisations and the provincial government. In these locations it is paramount to define 668 sustainability goals and ecological thresholds and accurately assess surface and groundwater 669 sustainability to establish an adequate – even if shifting – picture of hydrology, hydrogeology and 670 water use. Meanwhile, initiate (or augment if already underway) a water sustainability planning 671 process in each location to create a watershed-specific mechanism for continuing to implement 672 groundwater management, adapt water use, and evaluate the long-term sustainability of 673 groundwater. By concentrating efforts in a few locations that can be expanded as earlier planning 674 processes conclude, provincial staff can marshal the resources to not only implement 675 groundwater regulation but establish watershed-specific governance processes to integrate 676 surface and groundwater use over time using an adaptive approach. Such a longer-term, 677 integrated and resource-specific approach addresses the invisible, slow and distributed qualities 678 of groundwater that necessitate a more careful regulatory design.

679

680 This approach has implications for regulatory design in common law states with legal pluralism 681 as well as states with customary water entitlements, and finally regardless of legal system for 682 practitioners seeking useful interdisciplinary language. The context in Canada of state-683 acknowledged aboriginal and treaty rights, alongside the provincial government's commitment to 684 implementing UNDRIP, reinforces the need for regulatory design that attends to the scalar and 685 other qualities of groundwater. Each First Nation continues to govern within a specific territory 686 that has a unique combination of hydrogeological, social and economic conditions and 687 relationships with water. These Indigenous territories also express specific legal and political 688 scales that necessitate a territorial- or watershed-based approach to groundwater regulation. The 689 design of those regimes will be defined or supported by plans and policies, such as for 690 environmental flows (Jackson et al 2015), that are informed by the local Indigenous legal order. 691 692 In a country such as Canada where multiple legal orders are entangled, successful groundwater 693 regulatory design cannot remain solely a centralized state endeavour. The qualities of

694 groundwater itself and the multiple legal orders have specific behaviours within a territory that

695 696	will establish parameters for sustainable groundwater governance.	
697 698 699 700 701	Finally, as alluded to in Section 2, the authors have found it useful to develop and use a common language between the social and natural sciences for exploring groundwater sustainability. This enhanced the clarity and robustness of the analysis while staying grounded in a science-forward approach to regulatory design.	
701	While there is broad agreement that "the analysis comes back to questioning the state's <i>ability</i> to	
703	deploy regulatory authority on the ground and its <i>willingness</i> to do so" (emphasis in the original,	
704	Molle and Closas 2020a, 1972), the endeavour in this paper is to highlight that in a jurisdiction	
705	where the state's ability and willingness are evident, its regulatory design must match the scale	
706	and distinctive physical parameters of groundwater for ultimate success in meeting its	
707	sustainability goals.	
708		
709	Funding information and conflicts of interest	
710		
711	The authors declare no conflicts of interest.	
712		
713	References	
714	Aeschbach-Hertig W, Gleeson T (2012) Regional strategies for the accelerating global	
715	problem of groundwater depletion. Nature Geoscience 5:853-861.	
716	https://doi.org/10.1038/ngeo1617	
717	Anderson, E.P, S Jackson, R.E Tharme, M Douglas, J.E Flotemersch, M Zwarteveen, C	
718	Lokgariwar, et al (2019) "Understanding Rivers and Their Social Relations: A	
719	Critical Step to Advance Environmental Water Management." Wiley	
720	Interdisciplinary Reviews. Water 6 (6): n/a. https://doi.org/10.1002/wat2.1381.	
721	Barlow PM, Leake SA (2012) Streamflow depletion by wells – Understanding and	
722	managing the effects of groundwater pumping on streamflow. U.S. Geological	
723 724	Survey Circular 1376 Porthal R. Saidl R (2017) Interdisciplingry Collaboration between Natural and Social	
724 725	Barthel R, Seidl R (2017) Interdisciplinary Collaboration between Natural and Social Sciences – Status and Trends Exemplified in Groundwater Research. PLoS ONE	
726	12(1): e0170754. https://doi.org/10.1371/journal.pone.0170754	
720	Bierkens MFP, Wada Y (2019) Non-renewable groundwater use and groundwater	
728	depletion: a review. Environmental Research Letters 14:063002.	
729	https://doi.org/10.1088/1748-9326/ab1a5f	
730	Blohmke, Julian, René Kemp, and Serdar Türkeli (2016) "Disentangling the Causal	
731	Structure behind Environmental Regulation." Technological Forecasting & Social	
732	Change 103 https://doi.org/10.1016/j.techfore.2015.10.013	
733	Bredehoeft JD (2002) The water budget myth revisited: Why hydrogeologists model	
734	Brunner P, Cook PG, Simmons CT (2011) Disconnected Surface Water and Groundwater:	
735	From Theory to Practice. Ground Water 49:460–467.	

736	https://doi.org/10.1111/j.1745-6584.2010.00752.x
737	Burke, J., M. Moench, and C. Sauveplane (1999) Ground water and society: Problems in
738	variability and points of engagement. In Ground Water—Legal and Policy
739	Perspectives, ed. M. Salman, and A. Salman, World Bank Technical Paper No.
740	456, 31–52, Washington, DC: The World Bank.
741	Caponera, Dante Augusto and Marcella Nanni (2019) Principles of Water Law and
742	Administration: National and International. 3 rd Edition. London;New York;
743	Routledge/Taylor & Francis Group
744	The Council of Canadian Academies (2009) "The Sustainable Management of
745	Groundwater in Canada." Ottawa: The Council of Canadian Academies.
746	Cuthbert MO, Gleeson T, Moosdorf N, et al (2019) Global patterns and dynamics of
747	climate–groundwater interactions. Nature Climate Change 9:137–141.
748	https://doi.org/10.1038/s41558-018-0386-4
749	Chandhoke N (2003) Governance and plurarisation of the state: implications for
750	democratic citizenship. Econ Political Weekly 38(28):2957–2968
751	Curran, Deborah (2017) Leaks in the System: Environmental Flows, Aboriginal Rights,
752	and the Modernization Imperative for Water Law in British Columbia." U.B.C.
753	Law Review, no. 2: 233–92
754	Curran, Deborah (2019) Indigenous Processes of Consent: Repoliticizing Water
755	Governance through Legal Pluralism, Water 11 (3): 571
756	https://doi.org/10.3390/w11030571
757	Curran, Deborah and Oliver M Brandes (2019) Water Sustainability Plans: Potential,
758	Options and Essential Content Victoria, Canada: POLIS Project on Ecological
759	Governance & Environmental Law Centre, University of Victoria.
760	https://poliswaterproject.org/files/2019/10/POLIS-WSP2019-6e1-web.pdf.
761	Dalin C, Wada Y, Kastner T, Puma MJ (2017) Groundwater depletion embedded in
762	international food trade, Nature 543:700-704. https://doi.org/10.1038/nature21403
763	Davies, Siobhan, Jason Wilson, and Malcolm Ridges (2021) "Redefining 'Cultural
764	Values' - the Economics of Cultural Flows." Australasian Journal of Water
765	Resources 25 (1): 15–26. https://doi.org/10.1080/13241583.2020.1795339.
766	Inge E.M. de Graaf, Rens L.P.H. van Beek, Tom Gleeson, Nils Moosdorf, Oliver Schmitz,
767	Edwin H. Sutanudjaja, Marc F.P. Bierkens (2017) A global-scale two-layer
768	transient groundwater model: Development and application to groundwater
769	depletion, Advances in Water Resources, 102: 53-67.
770	https://doi.org/10.1016/j.advwatres.2017.01.011.
771	de Graaf IEM, Gleeson T, (Rens) van Beek LPH, et al (2019) Environmental flow limits
772	to global groundwater pumping, Nature 574:90–94.
773	https://doi.org/10.1038/s41586-019-1594-4
774	De Stefano L, López-Gunn E (2012) Unauthorized groundwater use: institutional, social
775	and ethical considerations, Water Policy 14:147–160
776	Elshall AS, Arik AD, El-Kadi AI, et al (2020) Groundwater sustainability: a review of the

777	interactions between science and policy. Environmental Research Letters
778	15:093004. https://doi.org/10.1088/1748-9326/ab8e8c
779	Famiglietti JS (2014) The global groundwater crisis, Nature Climate Change 4:945–948.
780	https://doi.org/10.1038/nclimate2425
781	Fan Y, Li H, Miguez-Macho G (2013) Global Patterns of Groundwater Table Depth,
782	Science 339:940–943. https://doi.org/10.1126/science.1229881
783	Ferguson, Grant, Jennifer C. McIntosh, Oliver Warr, Barbara Sherwood Lollar,
784	Christopher J. Ballentine, James S. Famiglietti, Ji-Hyun Kim, Joseph R. Michalski,
785	John F. Mustard, Jesse Tarnas, Jeffrey J. McDonnell (2021) Crustal Groundwater
786	Volumes Greater than Previously Thought, Geophysical Research Letters 48:16
787	e2021GL093549 https://doi.org/10.1029/2021GL093549
788	First Nations Information Governance Centre (No date) The First Nations Principles of
789	OCAP ^(R) Online: https://fnigc.ca/ocap-training/
790	Food and Agriculture Organization of the United Nations (2016) Global Diagnostic on
791	Groundwater Governance – Groundwater Governance A Global Framework for
792	Action (Rome: Food and Agriculture Organization of the United Nations)
793	Forstner, T., Gleeson, T., Borrett, L., Allen, D.M., Wei, M., Baye, A (2018) Mapping
794	Aquifer Stress, Groundwater Recharge, Groundwater Use, and the Contribution of
795	Groundwater to Environmental Flows for Unconfined Aquifers across British
796	Columbia; Water Science Series; WSS2018-04; Province of British Columbia:
797	Victoria, BC, Canada Online:
798	http://a100.gov.bc.ca/appsdata/acat/documents/r54468/WSS-2018-
799	04GWfootprint_1532281350342_2278704448.pdf
800	Freeth, R., Caniglia, G. (2020) Learning to collaborate while collaborating: advancing
801	interdisciplinary sustainability research, Sustain Science 15, 247-261
802	https://doi.org/10.1007/s11625-019-00701-z
803	Gehring v Chevron Canada Ltd. 2006 BCSC 1639
804	Gehring v Chevron Canada Ltd. 2007 BCCA 557
805	Gleeson, Tom, Kevin Befus, Scott Jasechko, Elco Luijendijk, and M. Bayani Cardenas
806	(2016) The global volume and distribution of modern groundwater, Nature
807	Geoscience 9, 161–167 (2016). https://doi.org/10.1038/ngeo2590
808	Gleeson T, Cuthbert MO, Ferguson G, Perrone D (2020a) Global Groundwater
809	Sustainability, Resources, and Systems in the Anthropocene, Annual Review of
810	Earth and Planetary Sciences 48:431–463. https://doi.org/10.1146/annurev-earth-
811	071719- 055251
812	Gleeson T, Wang-Erlandsson L, Porkka M, et al (2020b) Illuminating water cycle
813	modifications and Earth system resilience in the Anthropocene. Water Resources
814	Research 56:. https://doi.org/10.1029/2019WR024957
815	Global Water Partnership (2000) Towards water security: a framework for action, GWP,
816	March 2000
817	Griebler C, Avramov M (2015) Groundwater ecosystem services: a review, Freshwater

818	Science 34:355–367. https://doi.org/10.1086/679903
819	Halalt First Nation v British Columbia (Minister of Environment) 2012 BCCA 472
820	Halstead v Water Manager (Ministry of Forests, Lands and Natural Resources Operations)
821	(2018). British Columbia Environmental Appeal Board. Decision No. 2017-WAT-
822	007(a)
823	Harris, L. M (2017) Political ecologies of the state: Recent interventions and questions
824	going forward, Political Geography, 58, 90–92.
825	https://doi.org/10.1016/j.polgeo.2017.03.006.
826	Hassing, Jan, Niels Ipsen, Torkil Jønch Clausen, Henrik Larsen and Palle Lindgaard-
827	Jørgensen (2009) Integrated Water Resource Management in Action. Paris, France:
828	UNESCO. Online:
829	https://www.gwp.org/globalassets/global/toolbox/references/iwrm-in-action-
830	unescounwwapunep-dhi-2009.pdf
831	Highlands District Community Association v British Columbia (Attorney General) 2020
832	BCSC 1386
833	Holley, Cameron, Tariro Mutongwizo, Susan Pucci, Juan Castilla-Rho, and Darren
834	Sinclair (2020) Groundwater Regulation, Compliance and Enforcement: Insights
835	on Regulators, Regulated Actors and Frameworks in New South Wales, Australia,
836	Sustainable Groundwater Management, 411–433. Cham: Springer International
837	Publishing
838	IGRAC (2020) Groundwater monitoring programmes: A global overview of quantitative
839	groundwater monitoring networks.
840	Jackson, Sue, Carmel Pollino, Kirsten Maclean, Rosalind Bark, and Bradley Moggridge
841	(2015) Meeting Indigenous Peoples' Objectives in Environmental Flow
842	Assessments; Case Studies from an Australian Multi-Jurisdictional Water Sharing
843	Initiative, Journal of Hydrology 522: 141–51.
844	https://doi.org/10.1016/j.jhydrol.2014.12.047
845	Jones, Judith (2007) Regulatory Design for Scientific Uncertainty: Acknowledging the
846	Diversity of Approaches in Environmental Regulation and Public Administration,
847	Journal of environmental law 19(3): 347–365.
848	Kemper KE (2007) Instruments and institutions for groundwater management In:
849	Giordano M, Villholth KG (eds) The agricultural groundwater revolution:
850	opportunities and threats to development. CABI, Wallingford, pp 153-171
851	Kollet SJ, Maxwell RM (2008) Capturing the influence of groundwater dynamics on land
852	surface processes using an integrated, distributed watershed model, Water
853	Resources Research 44:. https://doi.org/10.1029/2007WR006004
854	MacLeod, Andrew (2021) BC's Groundwater Licensing System is Still in Crisis, The
855	Tyee October 15 2021 Online: https://thetyee.ca/News/2021/10/15/BC-
856	Groundwater-Licensing-System-Crisis/
857	MacLeod, Andrew (2022) Government's Efforts to Licence Groundwater Falls Short"
858	The Tyee March 3 2022 Online: https://thetyee.ca/News/2022/03/03/Government-

859	Effort-To-License-Groundwater-Falls-Short/
860	Margat J, van der Gun J (2013) Groundwater around the World: A Geographic Synopsis.
861	CRC Press, Boca Raton, Florida
862	Mechlem, Kerstin (2016) Groundwater Governance: The Role of Legal Frameworks at
863	the Local and National Level-Established Practice and Emerging Trends, Water
864	(Basel) 8 (8): 347. https://doi.org/10.3390/w8080347
865	Moggridge, Bradley J (2020) Aboriginal People and Groundwater, The Proceedings of the
866	Royal Society of Queensland 126: 11–27.
867	https://search.informit.org/doi/10.3316/informit.626515044212169.
868	Molle, Francois, and Alvar Closas (2020a) Groundwater Licensing and Its Challenges,
869	Hydrogeology Journal 28 (6): 1961-74. https://doi.org/10.1007/s10040-020-
870	02179-x.
871	Molle, François, and Alvar Closas (2020b) Why Is State-centered Groundwater
872	Governance Largely Ineffective? A Review, Wiley Interdisciplinary Reviews.
873	Water 7 (1): n/a-n/a. https://doi.org/10.1002/wat2.1395.
874	Moore, Michele-Lee, Suzanne von der Porten, and Heather Castleden (2017) Consultation
875	Is Not Consent: Hydraulic Fracturing and Water Governance on Indigenous Lands
876	in Canada, Wiley Interdisciplinary Reviews: Water 4 (1): np-n/a.
877	https://doi.org/10.1002/wat2.1180
878	Muchmore, Adam I. (2016) Uncertainty, Complexity, and Regulatory Design, Houston
879	law review 53(5): 1321–1367.
880	Mukherji, Aditi, and Tushaar Shah (2005) Groundwater Socio-Ecology and Governance:
881	A Review of Institutions and Policies in Selected Countries, Hydrogeology Journal
882	13 (1): 328-45. https://doi.org/10.1007/s10040-005-0434-9
883	Naber, Al, and Francois Molle (2017) Controlling Groundwater over Abstraction : State
884	Policies Vs Local Practices in the Jordan Highlands, Water policy 19(4): 692–708.
885	Nanni, Marcella (2012) Legislation as a tool in support of adaptive water management in
886	response to climate change, Water International, 37:6, 628-639, DOI:
887	10.1080/02508060.2012.714966
888	Napoleon, Val (2009) Ayook: Gitksan Legal Order, Law, and Legal Theory, Victoria,
889	Canada: University of Victoria.
890	November, Jeroen, Rita Van Ham, and Sigrid Raedschelders (2021) Enforcement of
891	Groundwater Drilling and Abstraction Sites: Beyond the Backyard. In Advances in
892	Geoethics and Groundwater Management : Theory and Practice for a Sustainable
893	Development, 89–91. Cham: Springer International Publishing
894	Nygren, Anja (2021) Water and power, water's power: State-making and socionature
895	shaping volatile rivers and riverine people in Mexico, World Development 146
896	Syilx Nation (2014) Syilx Nation Siwłkw Declaration. Online:
897	https://www.syilx.org/wp/wp-content/uploads/2016/11/Okanagan-Nation-Water-
898	Declaration_Final_CEC_Adopted_July_31_2014.pdf.
899	Ostrom, Elinor (2005) Understanding Institutional Diversity, Princeton: Princeton

900	University Press
901	Ostrom, Elinor (2007) A Diagnostic Approach for Going beyond Panaceas, Proceedings
902	of the National Academy of Sciences - PNAS 104 (39): 15181-87.
903	https://doi.org/10.1073/pnas.0702288104
904	Parfitt, Ben (2021) Out of Water?, Canadian Centre for Policy Alternatives. May 21 2021.
905	Online: https://www.policynote.ca/water-licences/
906	Pettersson, Maria, and Patrik Soderholm (2014) Industrial Pollution Control and Efficient
907	Licensing Processes: The Case of Swedish Regulatory Design, Sustainability 6(8):
908	5401–5422.
909	Province of BC (No date-a) New Requirements for Groundwater Users. Online:
910	https://www2.gov.bc.ca/gov/content/environment/air-land-water/water/water-
911	licensing-rights/water-licences-approvals/new-requirements-for-groundwater-users
912	Province of BC (No date-b) Monitoring Aquifers: Provincial Groundwater Observation
913	Well Network. Online: https://www2.gov.bc.ca/gov/content/environment/air-land-
914	water/water/groundwater-wells-aquifers/groundwater-observation-well-network
915	Province of BC (No date-c) Understanding Aquifers. Online:
916	https://www2.gov.bc.ca/gov/content/environment/air-land-
917	water/water/groundwater-wells-aquifers/understanding-aquifers
918	Province of BC (2010) British Columbia's Water Act Modernization Discussion Paper.
919	Online:
920	https://engage.gov.bc.ca/app/uploads/sites/71/2019/03/wam_discussion_paper.pdf
921	Province of BC (2016a) Licensing Groundwater Users. Online:
922	http://www.llbc.leg.bc.ca/public/pubdocs/bcdocs2016/595361/licensinggroundwat
923	erbrochure.pdf
924	Province of BC (2016b) Water Pricing Changes. Online:
925	http://www.llbc.leg.bc.ca/public/pubdocs/bcdocs2016/597054/waterpricingchange
926	s_brochure_web.pdf
927	Province of BC (2016c) Environmental Flow Needs Policy. Online:
928	https://www2.gov.bc.ca/assets/gov/environment/air-land-water/water-
929	rights/efn_policy_mar-2016_signed.pdf
930	Province of BC (2019a) Long-term Trends in Groundwater Levels in B.C. Environmental
931	Reporting BC: State of Environment Reporting, Ministry of Environment and
932	Climate Change Strategy, British Columbia, Canada. Online:
933	https://www.env.gov.bc.ca/soe/indicators/water/print_ver/envreportbc_gwl_March
934	2019.pdf
935	Province of BC (2019b) Water Sustainability Act Blog Post #27 – Groundwater Licensing
936	Update. Online: https://engage.gov.bc.ca/watersustainabilityact/2019/02/19/blog-
937	post-27-groundwater-licensing-update/
938	Province of BC (2019c) Declaration on the Rights of Indigenous Peoples Act. SBC 2019
939	Chapter 44
940	Province of BC (2020) Partnership support management of Koksilah Watershed. Online:

941	https://news.gov.bc.ca/releases/2020FLNR0015-000248
942	Province of BC (2022) Order of the Minister of Forests, Lands and Natural Resource
943	Operations and Rural Development. Ministerial Order No. M8 January 13 2022
944	Reinecke, Robert, Laura Foglia, Steffen Mehl, Tim Trautmann, Denise Cáceres, and Petra
945	Döll (2019) Challenges in developing a global gradient-based groundwater model
946	(G3M v1.0) for the integration into a global hydrological model, Geosci. Model
947	Dev., 12, 2401–2418, https://doi.org/10.5194/gmd-12-2401-2019
948	Richey AS, Thomas BF, Lo MH, et al (2015) Quantifying renewable groundwater stress
949	with GRACE, Water Resources Research 51:5217-5238.
950	https://doi.org/10.1002/2015WR017349.Received
951	Rosa L, Chiarelli DD, Tu C, et al (2019) Global unsustainable virtual water flows in
952	agricultural trade, Environmental Research Letters 14:114001.
953	https://doi.org/10.1088/1748-9326/ab4bfc
954	Scott, Anthony (2008) The Evolution of Resource Property Rights, Oxford and New
955	York: Oxford University Press.
956	Seward, Paul & Yongxin Xu (2019) The case for making more use of the Ostrom design
957	principles in groundwater governance research: a South African perspective,
958	Hydrogeology Journal 27(3): 1017–1030, online:
959	<https: dftq2qxq="" go.exlibris.link=""></https:>
960	Shiklomanov, Igor A (2000) Appraisal and Assessment of World Water Resources, Water
961	International, 25:1, 11-32, DOI: 10.1080/02508060008686794
962	Syilx Okanagan Nation (2014) Syilx Nation Siwłkw Declaration. Online:
963	https://www.syilx.org/wp/wp-content/uploads/2016/11/Okanagan-Nation-Water-
964	Declaration_Final_CEC_Adopted_July_31_2014.pdf.
965	Tapley BD, Bettadpur S, Watkins M, Reigber C (2004) The gravity recovery and climate
966	experiment: Mission overview and early results, Geophysical Research Letters
967	31:L09607. https://doi.org/10.1029/2004GL019920
968	Taylor, M (2015)The political ecology of climate change adaptation: Livelihoods,
969	agrarian change and the conflicts of development. London: Routledge.
970	Taylor RG, Scanlon B, Döll P, et al (2013) Ground water and climate change, Nature
971	Climate Change 3:322–329. https://doi.org/10.1038/nclimate1744
972	United Nations General Assembly (1993) United Nations Declaration on the Rights of
973	Indigenous Peoples, Resolution A/RES/61/295.
974	Theesfeld, Insa (2010) Institutional Challenges for National Groundwater Governance:
975	Policies and Issues, Ground Water 48 (1): 131-42. <u>https://doi.org/10.1111/j.1745-</u>
976	<u>6584.2009.00624.x</u>
977	Van der Gun, Jac, Alice Aureli, and Andrea Merla (2016) Enhancing Groundwater
978	Governance by Making the Linkage with Multiple Uses of the Subsurface Space
979	and Other Subsurface Resources, Water (Basel) 8 (6): 222
980	https://doi.org/10.3390/w8060222.
981	Van der Gun, J.A.M. 2007. Sharing groundwater information, knowledge and experience

982 983 984	on a worldwide scale. In M. Giordano and K. Villholth (eds) The Agricultural Ground Water Revolution: Opportunities and Threats to Development. Wallingford, Oxon, UK: CABI. 362–392
985	Vervoort, J. M., L. Rutting, K. Kok, F. L. P. Hermans, T. Veldkamp, A. K. Bregt, and R.
986	van Lammeren (2012) Exploring dimensions, scales, and cross-scale dynamics
987	from the perspectives of change agents in social-ecological systems, Ecology and
988	Society 17(4): 24. http://dx.doi.org/10.5751/ES-05098-170424
989	Villholth KG, Conti KI (2017) Groundwater governance: rationale, definition, current
990	state and heuristic framework. In: Advances in Groundwater Governance, 1st edn.
991	CRC Press, Boca Raton, Florida, pp 3–32
992	Villholth, Karen G (2021) One Water: Expanding Boundaries for a New Deal and a Safe
993	Planet for All, One Earth 4 (4): 474–77.
994	https://doi.org/10.1016/j.oneear.2021.03.011.
995	Wada Y, Van Beek LPH, Van Kempen CM, et al (2010) Global depletion of groundwater
996	resources, Geophysical Research Letters 37:1–5.
997	https://doi.org/10.1029/2010GL044571
998	Water Protection Act (1995) SBC 1995 c 34
999	Water Sustainability Act (2014) SBC 2014 c 15
1000	Water Sustainability Regulation (2016) BC Reg. 36/2016 February 29 2016
1001	Water Sustainability Fees, Rentals and Charges Tariff Regulation (2016) BC Reg.
1002	37/2016 February 29 2016
1003	White III Kwulasultun, Douglas (2019) Consent, Vancouver, Canada: Union of British
1004	Columbia Indian Chiefs.
1005	Winter TC (1999) Relation of streams, lakes, and wetlands to groundwater flow systems,
1006	Hydrogeology Journal 7:28-45. https://doi.org/10.1007/s100400050178
1007	Winter TC, Harvey JW, Franke OL, Alley WM (1998) Ground water and surface water: A
1008	single resource
1009	
1010	
1011	
1012	
1013	[1] A case law search of conflicts relating to groundwater in BC yielded notable attention to
1014	groundwater contamination (see e.g. Gehring v Chevron Canada Ltd., 2006 and 2007), assertions
1015	of aboriginal rights to groundwater (see e.g. Halalt First Nation v BC, 2012), and protection of
1016	groundwater resources (see e.g. Highlands District Community Association v BC, 2020).
1017	