This manuscript is a pre-print. It has not undergone peer-review. Subsequent versions of this manuscript may have different content. If accepted, the final version of the manuscript will be available via the "Peer reviewed publication DOI" link on the right hand side of this webpage. Please feel free to contact any of the authors directly or to comment on the manuscript using hypothes.is (https://web.hypothes.is). We welcome your feedback.

- 1 Structural controls on the location, geometry, and
- 2 longevity of an intraplate volcanic system The
- 3 Tuatara Volcanic Field, Great South Basin, New

4 Zealand

- 5 ¹*Thomas B. Phillips & ²Craig Magee
- 6 ¹Department of Earth Sciences, Durham University, Science Labs, Elvet Hill, Durham, DH13LE
- 7 ²Institute of Geophysics and Tectonics, School of Earth Science and Environment, University of
- 8 Leeds, Leeds, LS2 9JT, UK
- 9 *Corresponding Author thomas.b.phillips@durham.ac.uk

10 Abstract

- 11 Intraplate volcanism is widely distributed across continental interiors. Yet controls on the location, 3D
- 12 geometry, and longevity of many individual intraplate volcanic systems are often poorly understood.
- 13 Geophysical and geodetic data provide insights into active intraplate magma plumbing systems,
- 14 particularly when coupled with petrological and chemical analyses of volcanic products, but these
- techniques are relatively low resolution and reveal little about the host rock structure. It is therefore
- difficult to evaluate whether magma transiting the lithosphere is directed by the complex and highly
- 17 heterogeneous structure of continental interiors. Here, we use borehole-constrained 2D seismic
- reflection data to characterise the 3D geometry of the newly-discovered, ancient, intraplate Tuatara
- 19 Volcanic Field in the Great South Basin, offshore the South Island of New Zealand, and investigate its
- 20 relationship with pre-existing crustal and lithospheric structures. The ~270 km² Tuatara Volcanic
- 21 Field is dominated by a dome-shaped edifice of tabular lavas, surrounded and overlain by ~69 distinct
- volcanoes connected and likely fed by a network of >70 sills. Seismic-stratigraphic analyses reveal

the volcanic system developed over 40 Myr, between the Late Cretaceous and Early Eocene (~85 Ma—45 Ma). We find that the Tuatara Volcanic Field is located directly above the Livingstone Fault, which separates the Caples and Dun Mountain-Maitai basement terranes; the recently active (600 yr before present) Auckland Volcanic Field is similarly located above the Livingstone Fault along-strike on the North Island. We suggest the Livingstone Fault controlled the location of the Tuatara Volcanic Field by: (i) producing relief at the base lithosphere, which we propose focused small-scale convection and/or lithosphere detachment, promoting periodic melting over ~40 Myr; and (ii) providing a pathway that facilitated magma ascent. Our work highlights that (recently) active intraplate volcanic systems, including the Auckland Volcanic Field, may comprise distributed volcanoes interconnected by sill-complexes, and be spatially and temporally controlled by preexisting crustal and/or lithospheric structures.

1 Introduction

Intraplate volcanism encompasses igneous activity away from and unrelated to plate boundary processes (e.g. subduction and mid-ocean ridge spreading). Such intraplate volcanic systems develop in a variety of forms, from the construction of volcanic chains (e.g., Davies et al., 2015), through to large caldera forming eruptions (e.g., Timm et al., 2009) or the formation of volcanic fields comprising small, relatively short-lived volcanoes (e.g., Németh, 2010; Németh et al., 2003; Reynolds et al., 2018). These different styles of volcanic activity reflect the range of processes that drive, and influence the location and longevity of, intraplate volcanism. For example, hotspot intraplate volcanism occurs above a fixed, thermal mantle anomaly, producing chains of extinct volcanoes as plate motion carries active volcanoes away from the melt source (e.g. Clague and Jarrard, 1973; Morgan, 1972; Sleep, 1992). In contrast, during continental rifting, the location and longevity of intraplate volcanic systems relates to the location and magnitude of lithospheric thinning (e.g., Wilson et al., 1995; Wu et al., 2018). In other intraplate settings, such as the Turkish-Iranian Plateau, Eastern Australia, or Zealandia, diffuse volcanism occurs seemingly randomly over wide (continental-scale) areas (e.g., Finn et al., 2005; Hoernle et al., 2006; Kaislaniemi et al., 2014; Rawlinson et al., 2017). Whilst records of intraplate volcanism across these broad areas may be relatively continuous,

individual volcanic systems are typically active across much shorter (Myr) timescales. Relative to hotspot- or rift-related intraplate volcanism, the processes driving the formation of these diffuse volcanic fields are often elusive and we particularly poorly understand the factors controlling the distribution and longevity of individual volcanic systems (e.g. Valentine and Hirano, 2010). In the absence of a clear process-driven control on the distribution of intraplate volcanic fields, pre-existing lithospheric and/or crustal structures may represent a crucial and commonly overlooked influence on their siting, magma plumbing system structure, and longevity. Constraining the 3D geometry of magma plumbing systems and assessing how intraplate volcanism relates to and/or may be influenced by pre-existing structures is difficult because (see Magee et al., 2018 and references therein): (i) geophysical and geodetic data typically provide only a relatively low resolution view of subsurface magma or igneous rock distribution, and capture little information on host rock structure; (ii) outcrop analyses of ancient plumbing systems allow detailed analyses of intrusion geometry and host rock structure, but limitations in exposure at Earth's surface mean we cannot often place these observations within a 3D context; and (iii) petrological and chemical data, whilst providing crucial insights into melt and magma evolution, are often interpreted within a poorly defined structural framework. Reflection seismology provides a powerful tool for imaging the 3D geometry of volcanoes and magma plumbing systems in the subsurface (e.g., Bischoff et al., 2017; Buntin et al., 2019; Magee et al., 2019; Magee et al., 2016; McLean et al., 2017; Morley, 2018; Quirie et al., 2019; Reynolds et al., 2017; Sun et al., 2019a). Here, we use borehole-constrained seismic reflection data to investigate the 3D structure of a hitherto unidentified intraplate volcanic field buried within the Great South Basin, offshore of the South Island of New Zealand. The volcanic field comprises a ~270 km² central edifice, formed of stacked lavas, surrounded and overlain by 69 volcanic cones; we also identify a network of >70 igneous sills that formed the shallow-level plumbing system and linked to individual volcanoes. We name this newly discovered province the 'Tuatara Volcanic Field' after the endemic New Zealand reptile, the name of which is derived from the Māori language and fittingly means 'peaks on the back'. The well exposed and studied basement geology onshore New Zealand (e.g., Mortimer, 2004; Tarling et al., 2019),

50

51

52

53

54

55

56

57

58

59

60

61

62

63

64

65

66

67

68

69

70

71

72

73

74

75

76

combined with a detailed and comprehensive record of intraplate volcanism throughout the Cenozoic (e.g., Adams, 1983; Cooper et al., 1987; Hoernle et al., 2006; Németh and White, 2003; Rout et al., 1993; Speight, 1943; Stipp and McDougall, 1968; Waight et al., 1998) and high-resolution marine geological and geophysical data available in the offshore domain (e.g., Mortimer et al., 2002; Phillips and McCaffrey, 2019; Tulloch et al., 2019; Uruski, 2015; Uruski et al., 2007), allow us to fully characterise and constrain the internal architecture of the Tuatara Volcanic Field and assess how it relates to the surrounding crustal structure. By identifying seismic-stratigraphic onlap and downlap relationships, we show the volcanoes and sills were emplaced between ~85 and ~45 Ma, recording ~40 Myr of punctuated igneous activity spanning the Late Cretaceous-to-Early Eocene. We propose the location and longevity of the Tuatara Volcanic Field was controlled by the underlying terrane boundary marked by the Livingstone Fault. In particular, we suggest changing relief of the lithosphere-asthenosphere boundary across the terrane boundary promoted local lithospheric detachment and melting, whilst the Livingstone Fault facilitated magma ascent. The structural setting of the Tuatara Volcanic Field is equivalent to that of the recently active Auckland Volcanic Field on the North Island (active 30 Ka - 600 y BP; Lindsay et al., 2011). Our study of the Tuatara Volcanic Field, which highlights the roles of pre-existing structure and sill-complex development in controlling the location and longevity of volcanic activity, may offer important insights into the processes occurring at the Auckland Volcanic Field and intraplate volcanism elsewhere.

95

96

97

98

99

100

101

102

77

78

79

80

81

82

83

84

85

86

87

88

89

90

91

92

93

94

2 Geological setting

Zealandia is an ideal natural laboratory to explore how crustal structure may affect the distribution, geometry, and evolution of volcanic fields: it hosts a long record of intraplate volcanism, from the Cenozoic to present day, dispersed across the length and breadth of a continent comprising a heterogeneous basement formed of multiple distinct terranes (e.g., Mortimer, 2004; Mortimer et al., 2002; Mortimer et al., 1999; Phillips and McCaffrey, 2019; Tulloch et al., 2019). This study focusses on a ~10,000 km² area in the northern part of the Great South Basin, offshore the east coast of the

South Island of New Zealand and located 60 km SE of the Dunedin Volcano on the Otago Peninsula (Figure 1). The study area forms part of the Campbell Plateau on the continental shelf of Zealandia, an extensive area of submerged and extended continental crust characterised by water depths of ~500–1500 m (Adams, 1962).

2.1 Regional geological evolution

103

104

105

106

107

108

109

110

111

112

113

114

115

116

117

118

119

120

121

122

123

124

125

126

127

128

129

The basement geology of New Zealand comprises the Austral Superprovince, which incorporates a series of terranes that accreted along the southern margin of Gondwana during Cambrian-to-Cretaceous subduction (e.g., Bishop et al., 1985; Howell, 1980; Johnston, 2019; Mortimer, 2004; Mortimer et al., 2014). These terranes are divided into the Eastern and Western provinces, which are separated by the Median Batholith (Figure 1) (Mortimer, 2004; Mortimer et al., 1999). Projecting onshore terrane boundaries offshore along-strike suggests the study area resides within the Eastern Province and spans the faulted boundary between the Caples Terrane and the Dun Mountain-Maitai Terrane (Figure 1). This terrane boundary corresponds to the Livingstone Fault (Figure 1), which is a serpentinite-dominated shear zone that ranges from 10's to 100's of metres wide, dips steeply to the northeast, and extends down to, at least, the base of the crust (Mortimer et al., 2002; Tarling et al., 2019). The Caples Terrane comprises weakly metamorphosed volcaniclastic greywackes, which accreted to the southern margin of Gondwana during the Permian-to-Triassic (Johnston, 2019; Mortimer, 2004; Robertson et al., 2019), whilst the Dun Mountain-Maitai Terrane includes the Early Permian Dun Mountain, mafic-to-ultramafic ophiolite belt and an overlying, 6 km thick sequence of Late Permian-Middle Triassic volcaniclastic sedimentary rocks (i.e. the Maitai Group; Mortimer, 2004). Due to its mafic/ultramafic lithology, the Dun Mountain ophiolite is delineated by the Junction Magnetic Anomaly, which forms a ~20 km wide positive anomaly onshore (e.g., Davey and Christoffel, 1978; Sutherland, 1999; Tulloch et al., 2019), but is less prominent offshore (Figure 2). Further positive magnetic anomalies, forming part of the Stokes Magnetic Anomaly System, are identified south of the Junction Magnetic Anomaly and likely relate to the Rotoroa igneous province and additional volcanics within the Eastern Province terranes (Figure 2) (Grobys et al., 2009; Hunt, 1978; Sutherland, 1999; Woodward and Hatherton, 1975).

Subduction and terrane accretion along the southern margin of Gondwana ceased during the mid-tolate Cretaceous as the Hikurangi Plateau, part of a Large Igneous Province, collided with and jammed the subduction zone (Davy et al., 2008). Following the cessation of subduction, Zealandia underwent two major phases of rifting related to the breakup of Gondwana during the Late Cretaceous (Figure 1B) (Kula et al., 2007; Laird and Bradshaw, 2004; Mortimer et al., 2019; Tulloch et al., 2019; Uruski et al., 2007). Initial rifting from ~100–90 Ma related to break-up between Zealandia and Australia, and may have led to extensional reactivation of terrane boundaries beneath the proto-Great South Basin (Figure 1) (Phillips and McCaffrey, 2019). The second rift phase occurred from ~90–80 Ma in response to extension between Zealandia and Western Antarctica, resulting in the formation of the NE-trending Great South and Canterbury basins (Figure 1) (Beggs, 1993; Grobys et al., 2009; Kula et al., 2007; Tulloch et al., 2019). The Alpine Fault formed during the Early Cenozoic to accommodate plate motion between the Pacific and Australian plates. Although located relatively close (~200 km) to the Alpine Fault between the Pacific and Australian plates, the Great South and Canterbury basins were relatively tectonically stable, and not influenced by back-arc extension or Alpine deformation, following Late Cretaceous rifting. The Alpine Fault offset the basement terranes across Zealandia, such that those beneath the South Island are also present beneath parts of the North Island (e.g. Cassidy and Locke, 2010; Collanega et al., 2018; Cooper and Norris, 1994; Howell, 1980; Lamb et al., 2016; Muir et al., 2000; Tarling et al., 2019). In particular, the Dun Mountain-Maitai and Caples terranes, which underlie our study area, are present beneath the Auckland Volcanic Field in the North Island (Figure 1) (Cassidy and Locke, 2010; McGee et al., 2013; Spörli et al., 2015). Late Cretaceous syn-rift strata within the Great South Basin, which were deposited unconformably onto the Permian-to-Triassic crystalline basement of the Caples and Dun Mountain-Maitai terranes, are dominated by siliciclastic rocks and coal measures of the Hoiho Group (Figure 1b) (Higgs et al., 2019; Killops et al., 1997; Sahoo et al., 2014). Widespread deposition of deep marine mudstones and siltstones occurred across the majority of the Great South and Canterbury Basins during the Cenozoic, with some carbonate deposition in the Oligocene-Miocene (Fig. 1b) (Bertoni et al., 2019; Chenrai and

130

131

132

133

134

135

136

137

138

139

140

141

142

143

144

145

146

147

148

149

150

151

152

153

154

155

156

Huuse, 2020; Morley et al., 2017). The Marshall Paraconformity forms the Oligocene-Eocene boundary across the area and is purported to be related to the onset of the Antarctic circumpolar current (Fulthorpe et al., 1996; Morley et al., 2017). Much of the shallow stratigraphy across the Great South and Canterbury Basins has been reworked into contourite deposits (Figure 1b) (Fulthorpe et al., 1996; Lu and Fulthorpe, 2004). At the present day, a series of steep-sided canyons traverse the seabed across the area, often eroding down to the Marshall Paraconformity surface (Figure 1b).

163

164

165

166

167

168

169

170

171

172

173

174

175

176

177

178

179

180

181

182

157

158

159

160

161

162

2.2 Intraplate igneous activity across Zealandia

Following the breakup of Gondwana in the Late Cretaceous, widespread and long-lived magmatic and volcanic activity has occurred in intraplate settings across Zealandia. Aside from back-arc rifting and associated volcanism in the Taupo Volcanic Zone (1.5 Ma-Present), examples of Late Cretaceous and/or Cenozoic intraplate volcanic systems include: the Auckland Volcanic Field (30 ka – 600 y BP) on the North Island (Acocella et al., 2003; Cassidy and Locke, 2010; McGee et al., 2013); and the Akaroa and Lyttleton volcanoes (12-6 Ma), and the Dunedin Volcano (16-11.7 Ma) of the Banks and Otago Peninsulas, respectively, on the South Island (Figure 1) (Price and Chappell, 1975; Speight, 1943; Stipp and McDougall, 1968). Offshore New Zealand, the Auckland (~37–19, 25–12 Ma) and Chatham islands (85–82, 41–35, 6–3 Ma) located towards the eastern and southern margins of Zealandia, respectively, were also repeatedly active during the Late Cretaceous-to-Cenozoic (Adams, 1983; Grindley et al., 1977), with further magmatic and volcanic activity having been documented in the Canterbury and Taranaki basins during the Miocene (Bischoff et al., 2017; Morley, 2018; Reeves et al., 2018). A detailed catalogue of the timings of intraplate volcanism across Zealandia can be found in Hoernle et al. (2006) and Timm et al. (2010), and references therein, with further examples of intraplate volcanism shown in Figure 1a. The causal mechanism for the diffuse Cenozoic-to-present record of intraplate volcanic activity across Zealandia is difficult to reconcile with fixed hotspot- and rift-related processes (Timm et al., 2010). For example, volcanic activity is not compatible with a plume-related origin as such a long record of

activity would require a static Zealandia relative to a 'fixed' mantle source; yet plate motion data indicate Zealandia has moved ~4000 km N/NW during the Cenozoic (Clouard and Bonneville, 2005; Hoernle et al., 2006; Sutherland, 1995; Wright et al., 2016). Furthermore, aside from igneous activity related to back-arc rifting in the Taupo Volcanic Zone, Cenozoic magmatism across Zealandia is not related to lithospheric thinning and extension, which ceased during the Late Cretaceous (Figure 1b) (Acocella et al., 2003; Kula et al., 2007; Laird and Bradshaw, 2004; Mortimer et al., 2019). The igneous rocks sampled onshore New Zealand also show an OIB-type affinity not compatible with riftrelated magmatism; their composition, including silica-undersaturated nephelenites and basanites, suggests they were derived from an asthenospheric source with varying degrees of input from a metasomatised mantle lithosphere (Finn et al., 2005; Hoernle et al., 2006). Intraplate volcanism across Zealandia is instead proposed to relate to localised detachment of dense material from the base of the lithosphere, small-scale convection, and decompression melting of upwelling asthenosphere (Elkins-Tanton, 2005; Hoernle et al., 2006; Timm et al., 2009; Timm et al., 2010). As a driver for lithosphere detachment, it has been suggested that the lithosphere beneath Zealandia contains large amounts of garnet pyroxenites and eclogites following protracted subduction, creating a contrast between dense lower lithosphere and relatively less dense upper asthenosphere (Elkins-Tanton, 2005; Hoernle et al., 2006; Timm et al., 2009). Similarly, increased mantle water content in a post-subduction setting may decrease mantle viscosity and lower the peridotite solidus, resulting in small-scale convection at the base of the lithosphere (Elkins-Tanton, 2005; Kaislaniemi et al., 2014). A key component of this coupled lithosphere detachment and small-scale convection mechanism is that the magma source is not fixed in specific locations in the mantle or lithosphere, allowing individual intraplate volcanic systems to occur over widespread areas and long timescales.

3 Data and methods

183

184

185

186

187

188

189

190

191

192

193

194

195

196

197

198

199

200

201

202

203

204

205

206

207

208

3.1 Available data and seismic interpretation

In this study, we use 2D seismic reflection data from three different surveys (OMV, DUN and HUN), with a total line length of >50,000 km. These datasets were acquired over a range of years (1972,

2006, and 2008) and, accordingly, have different acquisition and processing parameters. Two of the surveys (OMV, DUN) record to ~8 s two-way travel-time (TWT), whilst the HUN survey records to ~5 s TWT. Seismic lines are typically oriented either NE-SW or NW-SE, and have a maximum spacing of 2 km in the NE direction and ~8 km in the NW direction (Figure 2). All seismic data are zero phase and displayed in normal polarity, such that a downward increase in acoustic impedance (e.g., the seabed) is represented by a peak (red) reflection, with a downward decrease in acoustic impedance represented by a trough (blue). The seabed across the study area is cut by multiple, steep-sided, up to ~0.5 s TWT deep canyons, which often produce geophysical artefacts (multiples) at deeper stratigraphic levels that partially obscure reflection configurations. There are no boreholes in the study area but we tie our seismic data to the Toroa-1 well, located ~140 km to the SW, to constrain ages of key stratigraphic units (Figure 1a). The magnetic data used in this study are shown as reduced to pole in order to place the anomalies vertically above the magnetic source (Figure 2).

3.2 Seismic resolution

The limit of separability (wavelength (λ)/4) within the sedimentary succession of interest, based on an average seismic velocity of ~3 km s⁻¹ for the stratigraphic sequence derived from the Toroa-1 borehole (Figure 1) and an average dominant frequency of ~30 Hz, is ~25 m; the limit of visibility (λ /30), i.e. the thinnest structure that will be detected in the data, is ~3 m (Slatt, 2006). Features imaged in the seismic data that are thicker than the limit of separability will produce discrete reflections that can be linked to their top and base, whilst features with a thickness between the limits of separability and visibility will be displayed as tuned seismic reflection packages (Kallweit and Wood, 1982; Widess, 1973). Such tuned reflection packages occur because reflections from the top and base of the same feature interfere on their return to the surface and cannot be deconvolved (Brown, 2011).

No igneous features associated with the Tuatara Volcanic Field are penetrated by boreholes, so we do not know their composition or seismic velocity. However, based on comparison to the Maahunui

Volcanic Field located in the northern Canterbury Basin, where the Resolution-1 boreholes intersects

a gabbroic sill (Bischoff et al., 2020; Bischoff et al., 2019; Magee et al., 2019), and to volcanic fields

sampled onshore New Zealand (Hoernle et al., 2006; Németh and White, 2003; Timm et al., 2009), we infer the Tuatara Volcanic Field is likely dominantly mafic. From an average interval velocity of ~5.2 km s⁻¹ for the gabbroic sill intersected by Resolution-1 (Magee et al., 2019), coupled with estimated velocity ranges for mafic volcanic fields imaged in seismic reflection data elsewhere (e.g., western India - ~3:3–5.5 km s⁻¹, Calvès et al. (2011); Australia, Bight Basin - ~2:4–6.7 km s⁻¹, Magee et al. (2013b); Australia, Bass Basin - 2:2–4.0 km s⁻¹, Reynolds et al. (2018)), we anticipate that igneous rocks within the Tuatara Volcanic Field likely have an average seismic velocity of 4.5±1.5 km s⁻¹. Combined with a dominant seismic frequency of ~30 Hz within the depth interval of the Tuatara Volcanic Field, our inferred velocities correspond to limits of separability and visibility of ~25–50 m and 3–7 m, respectively. As we do not know the detailed velocity structure of the volcanic province and surrounding strata, particularly its lateral variability, we do not depth-convert the seismic reflection data and present measurements in time rather than depth to avoid additional errors.

3.3 Interpreting and dating volcano-magmatic features

We identify and map a series of different igneous sills, lavas, and volcanoes across the study area based on their (e.g. Eide et al., 2018; Planke et al., 2005; Planke et al., 2000; Symonds et al., 1998; Thomson, 2005): (i) relatively high amplitude compared to stratigraphic reflections; (ii) positive polarity; (iii) limited lateral extent; and (iv) geometrical similarity to sills, lavas, and volcanoes observed elsewhere. Sills were also mapped based on whether their corresponding reflection crosscuts, but does not offset background stratigraphic reflections (e.g. Magee et al., 2016; Planke et al., 2005; Thomson and Hutton, 2004). To constrain the relative age of inferred volcano-magmatic features, we mapped five stratigraphic horizons across the area that we correlated to the Tara-1 and Toroa-1 wells located ~130–140 km to the south (Figure 1 and Supplementary Figure 1): Top Coniacian (~86.3 Ma); Top Cretaceous (~66 Ma); Top Paleocene (~56 Ma); Top Early Eocene (~45.7 Ma); and the Marshall Paraconformity (Base Oligocene ~33.9 Ma). There is no well control on deeper stratigraphic levels throughout the Great South Basin, although a tentative top crystalline basement, corresponding to a high-amplitude reflection separating overlying continuous reflections from underlying chaotic reflectivity, is interpreted on individual sections (Sahoo et al., 2014; Uruski et al.,

2007; Uruski, 2010). From these mapped stratigraphic horizons, we can constrain the relative timing of emplacement of different igneous features by: (i) determining the age interval of strata that interpreted volcanoes and lavas were erupted onto (i.e. the syn-volcanic palaeosurface), and the age interval of strata that directly overlies and onlaps onto them (e.g. Magee et al., 2013b; Symonds et al., 1998); (ii) dating strata encasing sills, which the intrusions must post-date; and (iii) defining the age of strata onlapping onto intrusion-induced forced folds above sills, where observed, which formed at the contemporaneous free surface to accommodate sill intrusion (Hansen and Cartwright, 2006; Magee et al., 2017; Reeves et al., 2018; Trude et al., 2003). As only 2D seismic reflection data are available, many volcano-magmatic features are only observed on individual 2D lines, meaning we cannot assess or quantify their individual 3D geometry. Where volcano-magmatic features can confidently be mapped across several 2D lines, we utilise the seismic software to interpolate our 2D horizon interpretations and recover their approximated 3D structure (see Hansen et al., 2008). Whilst this interpolation technique is broadly applied to extract information on the 3D geometry of volcanoes and sills imaged in 2D seismic reflection, the 2D seismic lines may not intersect the centre or maximum diameter of any specific feature (e.g., Hansen et al. 2008; Magee et al. 2013). Furthermore, we acknowledge that seemingly isolated features interpreted on different sections may in fact form part of a larger, singular structure. Quantitative measurements can therefore only be considered to represent minimum estimates. Finally, we note that some small volcanomagmatic features present in the study area may occur between and thus not be imaged by our 2D

283

284

285

286

287

263

264

265

266

267

268

269

270

271

272

273

274

275

276

277

278

279

280

281

282

4 Identification of volcano-magmatic structures in the Tuatara

Volcanic Field

seismic grid.

We recognise a variety of different intrusive and extrusive igneous features that we can differentiate based on their location relative a central structural high, which we term the 'Central edifice'. For

clarity, here we sequentially describe and interpret the origin and age of: (i) high-amplitude reflectivity comprising the Central edifice; (ii) mound-like structures atop and beyond the lateral limits of the Central edifice; and (iii) intrusive features, and associated host rock structures, beyond the lateral limits of the main edifice.

292

293

288

289

290

291

4.1 Central edifice

4.1.1 Observations

294295

296

297

298

299

300

301

302

303

304

305

306

307

308

309

310

311

312

313

314

The Tuatara Volcanic Field is characterised by a ~0.5 s TWT thick package of stacked, broadly subparallel, high-amplitude seismic reflectivity that forms a convex-upwards domal structure (Figures 2, 3, 4); we term this the Central edifice. The top of the reflection package has a positive polarity, indicating it corresponds to a downwards increase in acoustic impedance (e.g., Figs 3, 4). Beneath this high-amplitude reflection package, seismic reflections appear dimmer and more chaotic (i.e. they are 'washed out') compared to areas at the same structural level beyond the lateral limits of the Central edifice (Figs 3, 4). Despite the poorer imaging beneath the high-amplitude reflection package, we are able to tentatively map the underlying top acoustic basement and, occasionally, the Top Coniacian and Top Cretaceous horizons (Figs 3, 4); we note that the most prominent reflections often correspond to seafloor canyon-related multiples (Fig. 3). Some offset reflections across potential faults can also be tentatively identified on individual seismic sections (Figure 3). In plan-view, the high-amplitude reflection package defining the Central edifice displays an elliptical geometry, covering ~270 km², with a NW-trending long axis 23 km in length and a 15 km long, NEtrending short axis (Figure 2b). The upper surface of the high-amplitude reflection package reaches 2 s TWT at its shallowest point in the centre and deepens to 2.5–3 s TWT around its margins (Figures 2b, 3, 4). At the deepest part of its upper surface, Upper Cretaceous strata onlap onto the highamplitude reflection package (Figure 3), whilst at shallower depths it is onlapped and overlain by Early Eocene strata. In places, the top Paleocene horizon can be mapped through the upper portion of the high-amplitude reflection package (Figure 3, 4).

We also identify some areas of lower amplitude reflectivity within the reflection package, which typically correspond to mound-shaped features (see section 4.2), or reflections displaying a clinoform-like geometry (Figs 3, 4); i.e. they consist of gently dipping reflections with a sigmoidal geometry <100 ms TWT high. The top inflexion point of these sigmoidal reflections is typically horizontal across the reflection package (Figure 5).

4.1.2 Interpretation

320321

322

323

324

325

326

327

328

329

330

331

332

333

334

335

336

337

338

339

340

341

342

315

316

317

318

319

We interpret the domal package of high-amplitude reflectivity as a series of stacked, tabular lava sequences based on: i) the high-amplitude and positive polarity of the reflections, consistent with a downwards increase in acoustic impedance from lower velocity (~3 km s⁻¹), lower density sedimentary rocks above into higher velocity (~4.5 km s⁻¹), higher density igneous lavas; ii) the inference that underlying reflections locally display a convex-upwards morphology, which could be a geophysical velocity 'pull-up' artefact akin to those observed beneath volcanoes elsewhere and related to seismic energy travelling through an overlying high velocity layer (e.g. Magee et al., 2013b; Sun et al., 2019a); iii) the lack of reflectivity beneath the package, as high impedance lavas can scatter and attenuate seismic energy, restricting imaging of underlying layers (e.g. Gallagher and Dromgoole, 2007; Maresh et al., 2006); and iv) the laterally discontinuous nature of the reflections, forming an isolated domal structure, suggestive of a non-sedimentary origin (Figure 3, 4). Similarities between the seismic expression of tabular lava sequences identified and confirmed by boreholes elsewhere and the domal high-amplitude reflection package we observed, supports our interpretation that the Central edifice comprises a stacked lava sequence (McLean et al., 2017; Quirie et al., 2019; Walker et al., 2019). Our tentative interpretation that normal faults can be recognised beneath the high-amplitude reflection package suggests that it may reside upon a horst-like structure; this inference remains contentious as we are unable to correlate interpreted faults across multiple seismic sections and thus cannot confirm the basement structure (Figure 3, 4). Based on their location within and associated with the stacked lava sequences, we suggest the relatively low-amplitude, sigmoidal reflection packages may also be igneous in origin. In particular, we consider these sigmoidal reflection packages correspond to lava or hyaloclastite deltas, as they

appear similar in their geometry, structural setting, and seismic character to examples identified, and occasionally drilled, in other sedimentary basins (Planke et al., 2000; Wright et al., 2012). Using the sequence-stratigraphic terminology applied to clinoforms, the sigmoidal reflection packages described here represent dominantly progradational sequences, indicative of transport away from areas of higher relief, with little to no aggradation (Figure 5). The relatively small height (<100 ms TWT) and progradational character of these sequences suggests that they built outwards into a shallow water environment of similar depth to the clinoform height (~100-150 m) (Figure 1b) (Patruno and Helland-Hansen, 2018; Wright et al., 2012). The presence of potential lava and/or hyaloclastite deltas, coupled with its domal geometry, suggest the Central edifice of the Tuatara Volcanic Field may have formed a shallow-water bathymetric high during its formation (Figure 3). At its deepest, the base of the Central edifice lava sequence occurs within Upper Cretaceous strata (i.e. extending just below the Top Coniacian), which also onlaps onto the lowermost section of the top lava sequence (Figure 3); these observations suggest lava extrusion to form the Central edifice initiated in the Upper Cretaceous, perhaps towards the end of the Coniacian (~86 Ma). It is difficult to determine whether the edifice was constructed during a single event or through multiple, periodic extrusive phases because we cannot distinguish whether the onlapping Palaeocene and Early Eocene strata was deposited around a pre-existing dome or on a progressively growing structure. However, on some 2D seismic lines, interpreted stratigraphic horizons can seemingly be mapped into the stacked lavas sequences, and thus potentially represent syn-volcanic paleosurfaces that allow us to constrain edifice growth (Figure 3, 4). The interpreted top basement horizon continues beneath and thus predates the formation of the Central edifice (Figure 4). Whilst the top Coniacian horizon also appears to mostly continue beneath the Central edifice (Figure 4), in some areas it extends into the highly reflective lava sequences, suggesting that this interval corresponds to an early stage of Central edifice construction (Figure 3). At shallow depths, the top Early Eocene horizon blankets the edifice indicating that it postdates its formation. Between these maximum and minimum age constraints, the top Paleocene horizon appears to represent the basal surface of a lava sequence in the upper parts of

343

344

345

346

347

348

349

350

351

352

353

354

355

356

357

358

359

360

361

362

363

364

365

366

367

368

the high-amplitude reflection package (Figure 4), suggesting the Central edifice formed through at least two extrusive events in the Upper Cretaceous and towards the end Palaeocene.

4.2 Mound shaped features

4.2.1 Observations

372373

374

375

376

377

378

379

380

381

382

383

384

385

386

387

388

389

390

391

392

393

394

369

370

371

We identify a total of 69 mound-shaped features distributed atop, within, and around the Central edifice at multiple stratigraphic levels spanning the Cretaceous to Early Eocene (Figure 2b, 6). These mound-shaped features are characterised by a variable amplitude, typically positive polarity top surface and a sub-horizontal, conformable basal reflection (Fig. 6). Where reflections are resolved within the mounds, they are typically low- to moderate-amplitude and either parallel the top mound surface or appear sub-horizontal (Figure 5b). The majority of mounds have a prominent peak (Figure 6b, e, f), although some display a flatter top (Figure 6a, c). The mounds typically have minimum heights of ~25 ms TWT and basal diameters of ~1–2 km, with the largest reaching minimum heights of up to 400 ms TWT and basal diameters of ~3 km (Figure 6). The mounds are located proximal to the Central edifice, with the majority (~43) situated atop or within the high amplitude reflection package (Figure 3, 4, 7a). The top of the edifice is characterised by two large conical features surrounded by stacked lava sequences (Figure 2b, 6a). Further mounds are identified at different stratigraphic levels within the edifice itself (Figure 3, 6a). In some instances we observe that the high-amplitude reflections interpreted as lavas are often spatially related to the mounds identified here, being located around their margins and often draping atop the structures (Figure 6a, e). Reflections above the mounds locally appear to deflect upwards, forming anticlinal folds, which occasionally host crestal faults (Figure 6a, d). Within one of these supra-mound folds, a bright, highamplitude, and horizontal reflection cross-cuts the folded strata (Figure 6e). In some instances, the mounds are associated with underlying vertical zones of seismic disturbance characterised relatively

low-amplitudes and reflection deflection (e.g., Figure 6f).

To the south of the Central edifice, we identify multiple high-amplitude, positive polarity, tuned reflection packages within the Lower Eocene succession (Figure 2a, 4, 8). These high-amplitude reflections are situated beneath, but close to, the top Early Eocene horizon and are downlapped by Early Eocene-aged strata (Figure 2, 8). In places, the high-amplitude reflections appear to cross-cut and/or truncate underlying reflections (Figure 8). The amplitude of these high-amplitude reflections decreases towards a small (~300 m wide), 60 ms TWT high mound is developed (Figure 8). This central mound is underlain by a zone of chaotic and upturned stratal reflections extending downwards from ~2.4–2.7 s TWT, before transitioning into a wide (from ~1 to ~2 km) acoustically transparent zone >2.7 s TWT (Figure 8). A ~0.1 s TWT deep depression is located above the mound at the Marshall Paraconformity surface (Figure 8).

4.2.2 Interpretation

395

396

397

398

399

400

401

402

403

404

405

406

407

408

409

410

411

412

413

414

415

416

417

418

419

420

421

Based on the following lines of evidence we interpret that the mound-shaped features are buried volcanoes: i) the relative location of the mounds within the stacked lava sequences and surrounding the Central edifice (Figure 7a), with the volcanoes likely responsible for the eruption of the lavas (Reynolds et al., 2017); ii) the mound-shaped geometry of the structures atop a conformable base and likely conical morphology of the structures in plan-view, resembling typical volcano geometries observed in seismic reflection data (Morley, 2018) (Figure 2b; 8); iii) the positive amplitude seismic character of the mounds, consistent with a positive impedance contrast expected between igneous volcanic rocks and overlying sedimentary material; and iv) where internal structures are resolved within the mounds, reflections parallel the top surface, consistent with volcano construction via the proportional addition of material to their summit and flanks (e.g., Magee et al., 2013). The occurrence of flat tops on some volcanoes may be indicative of later erosion as they emerge at the paleoseasurface (Bischoff et al., 2019; Bischoff et al., 2017), or may simply be a product of the volcano being intersected along its flank (not across its centre) by the 2D seismic lines. Sub-horizontal reflections within volcanoes may also correspond to the cut-effect of the seismic line sampling the flank of the structure. Although we are unable to determine the eruptive history of individual volcanoes, the distribution of multiple, relatively small volcanoes within a relatively localised area

(typically 20-30 km from the centre of the Central edifice), suggests that they may represent a monogenetic volcanic field (Németh, 2010; Németh and White, 2003). Geometrically, the distribution of volcanoes bears similarities to that of the monogenetic Auckland Volcanic Field in the North Island (Cassidy and Locke, 2010; Rout et al., 1993; Spörli and Eastwood, 1997), as well as monogenetic volcanic fields identified in seismic reflection data elsewhere (Bischoff et al., 2020; Bischoff et al., 2019; McLean et al., 2017). Due to their clustering within and surrounding the Central edifice, we suggest that, at least for the upper parts of the domal edifice, the volcanoes may have been responsible for the eruption of the stacked lava packages, with the majority of activity occurring in the Paleocene. The volcanoes are located at different stratigraphic levels within the reflection package, with buried cones likely responsible for the eruption of older lavas (Figure 3, 6a). Additional volcanoes, and potential fissure vents, may be present at greater depths beneath the edifice although we are unable to resolve these structures due to a lack of imaging beneath the thick lava sequence (Quirie et al., 2019) (Figure 3). Cumulatively the rocks comprising volcanoes (e.g., crystalline lavas, volcaniclastics) typically have a lower porosity than encasing and overlying, initially unconsolidated sedimentary material (e.g. Chopra and Marfurt, 2012). Upon burial, volcanoes therefore commonly compact less than the surrounding strata, promoting a differential compaction that results in the formation of anticlinal folds and associated outer-arc extension crestal faults above the volcano (e.g. Sun et al., 2019b; Zhao et al., 2014), similar to those we describe here (Figure 6a, c, d). Buried volcanoes have been shown to act as conduits for later fluid flow in the subsurface (Holford et al., 2017; Sun et al., 2019b). We interpret the sub-horizontal, high-amplitude reflection within the overlying differential compaction fold of one volcano as a 'flat-spot', likely corresponding to a trapped gas pocket (Figure 6e). To the south of the Central edifice, we interpret the small mound as a small volcano, with the adjacent high amplitude reflections interpreted as associated lava flows (Figure 8). This interpretation is corroborated by zone of chaotic and washed out reflectivity beneath the structure and the immediately adjacent upturned strata (Figure 8). The upturned strata are interpreted as a velocity pull-up, a seismic artefact generated due to relatively high velocities beneath the structure, suggestive of igneous

422

423

424

425

426

427

428

429

430

431

432

433

434

435

436

437

438

439

440

441

442

443

444

445

446

447

448

material. The sub-vertical chaotic reflectivity beneath the volcano may correspond to igneous dykes or pipes, forming a vertical plumbing system to individual volcanoes (Figure 6f, 8) (Wall et al., 2010). The apparent small size of this cone may be a result of the seismic section only intersecting the margin of the structure, rather than passing through its centre (Figure 8). The volcano is associated with a series of Early Eocene high-amplitude reflections, which we interpret as erupted lava flows (Figure 8). The brightening of the lava flows away from the volcanic cone likely represents a decrease in thickness, and an associated increase in seismic tuning, towards their termination (Kallweit and Wood, 1982; Smallwood and Maresh, 2002; Widess, 1973) (Figure 8). The truncation of underlying strata by the lava flows may correspond to the formation of lava channels and the associated bulldozing and erosion of the underlying stratigraphy (Sun et al., 2019a). The onlapping of Early Eocene strata onto the lava flow may relate to the dominantly contouritic nature of the stratigraphy in this interval (Figure 1b). The depression on the Marshall Paraconformity surface co-located above the volcanic cone appears to have formed due to fluid expulsion following burial, with the volcano focusing migrating fluids (Figure 8) (Holford et al., 2017; Sun et al., 2019b).

4.3 High-amplitude transgressive reflections

4.3.1 Observations

Aside from the high-amplitude, sub-horizontal reflection packages interpreted as lava flows, we identify 92 high-amplitude, positive polarity reflections that are laterally discontinuous and commonly display transgressive, saucer-shaped or inclined morphologies (Figure 9). These features typically have lengths ranging from 1-3 km, individually span depth ranges up to ~0.2 s TWT, and are observed at different stratigraphic levels between the pre-Coniacian and the Paleocene (Figure 7b, 9). Many of these transgressive high-amplitude reflections are located beneath interpreted volcanoes, although some appear independent of extrusive features and occur up to 30-40 km from the Central edifice (Figure 7b). The majority of these high-amplitude transgressive reflections are associated with clear anticlinal folds in the overlying strata, the outer inflection points of which directly overlie the lateral terminations of the high-amplitude reflection (Figure 9). These folds can be identified

throughout Late Cretaceous-to-Early Eocene strata, with strata onlapping onto their margins (Figure 9).

4.3.2 Interpretation

We interpret these high-amplitude, transgressive reflections as igneous sills because: i) the high amplitude and positive reflection that defines their upper surface is consistent with an acoustically hard lithology, such as igneous material (Hansen et al., 2008); ii) they transgress and cross-cut background reflections, distinguishing these feature from the aforementioned lava flows, but do not offset strata and thus are not faults; and iii) their typical saucer-shaped geometry is similar to sheet intrusions identified onshore (Galerne et al., 2011; Ledevin et al., 2012; Polteau et al., 2008) and igneous sills resolved in seismic data, some of which have been drilled, from the Rockall Basin (Morewood et al., 2004; Thomson and Hutton, 2004), Faroe-Shetland Basin (McLean et al., 2017; Smallwood and Maresh, 2002), offshore Australia (Jackson, 2012; Magee et al., 2017; Magee et al., 2016), and in the Canterbury Basin offshore New Zealand (Bischoff et al., 2017; Reeves et al., 2018). We are able to relate the 92 high-amplitude features identified here as corresponding to ~79 individual sills, with some sills resolved across multiple seismic sections. Additional sills may be present beneath the main central dome, but they are not resolved in our data (Figure 3, 4, 7b). Overall, we classify the mapped intrusions as a sill-complex (Magee et al. 2016).

We interpret the folds overlying the sills as intrusion-induced forced folds that formed via overburden uplift to accommodate shallow-level magma emplacement (Hansen and Cartwright, 2006; Magee et al., 2013a; Reeves et al., 2018; Trude et al., 2003). Recognition of overlying strata onlapping onto these folds indicates the top fold surface corresponded to the syn-emplacement palaeosurface (Figure 9), and can be used to date intrusion (e.g. Trude et al., 2003). For those sills not overlain by forced folds we use the age of the encasing strata as a maximum estimate for emplacement timing. From these seismic-stratigraphic onlap relationships we estimate sills ages within the Tuatara Volcanic Field range from the pre-Santonian (Top Teratan - >86.3 Ma) to Early Eocene (Top Heretaungan – 45.7 Ma), representing over 40 Myr of magmatic activity.

504

505

506

507

508

509

510

511

512

513

514

515

516

517

518

519

520

521

522

523

524

525

526

527

5 Distribution and age of volcano-magmatic structures in the

Tuatara Volcanic Field

The Central edifice of the Tuatara Volcanic Field, which comprises stacked lava sequences, hyaloclastites, and volcanoes covers a ~270 km² elliptical area that is elongated in a NW-SE orientation (Figure 2). Igneous sills are much more widely distributed around the edifice than the volcanoes (Figure 7b). A subtle WNW-ESE trend is present in the spatial distribution of volcanoes and sills; this is more pronounced with the volcanoes (Figure 7). By determining the age of emplacement for the sills and volcanic cones, we assign these structures to stratigraphic intervals and examine how their distribution evolved temporally. Those volcanoes and sills emplaced prior to the Santonian (>86.3 Ma) are typically located ~30 km to the southeast of the Central edifice, with some pre-Santonian aged sills also present northeast of the Central edifice (Figure 7). Late Cretaceous sills (from 86.3-66 Ma) are located closer to the central dome (~20 km) but distributed around its SW, SE, and NE sides (Figure 7b). No Late Cretaceous volcanoes were identified. Paleocene-aged structures are the most abundant across the area. Paleocene-aged volcanoes are relatively tightly clustered around the central dome compared to older volcanoes (~10 km) (Figure 7a). Paleocene sills are more proximal to the Central edifice relative to older sills, although they are still relatively distributed compared to volcanoes of the same age (Figure 7b). A cluster of Paleocene sills occur immediately west-northwest of the central dome. Early Eocene and younger sills and volcanoes occur to the northwest of the main edifice, with the exception of one sill straddling the Paleocene-Eocene boundary (Figure 9d), suggesting a broad north-westward migration of igneous activity from the pre-Santonian to the Early Eocene (Figure 7). The youngest structures, an Early Eocene sill (56-45.7 Ma) and a volcanoes younger than the Early Eocene (<45.7 Ma) (Figure 6b), are both located ~25-30 km to the northwest of the Central edifice, whereas the oldest interpreted structures are located approximately ~35 km to the southeast (Figure 7).

Given the mapped volcanoes and sills display a similar spatial and temporal distribution (Figure 7), with some intrusions seemingly extending up to the base of some volcanic edifices (e.g., Figure 6c), we consider magma was primarily delivered to the surface via the sill-complex. Importantly, recognising the mapped sill-complex likely fed the Tuatara Volcanic Field implies individual volcanoes were connected (Magee et al., 2016); i.e. activity at one volcano could have been linked to eruption at another as they probably shared a plumbing system. We also note that some volcanoes are underlain by pronounced vertical seismic disturbances, which we interpret as corresponding to dykes (Figure 6f, 7) (Magee and Jackson; Magee and Jackson, 2020; Wall et al., 2010). These dykes appear to feed isolated volcanic cones away from the central edifice (Figure 7a).

6 Discussion

The Tuatara Volcanic Field occupies a relatively localised (~270 km²) setting above the Livingstone Fault, which marks the boundary between the Dun Mountain-Maitai Terrane to the south, and the Caples Terrane in the north (Figure 10) (Mortimer et al., 2002; Tarling et al., 2019). Here, we examine the controls on the localisation, geometry, and longevity of intraplate volcanic activity at the Tuatara Volcanic Field. We also discuss how our observations of the internal structure and plumbing system of the Tuatara Volcanic Field may relate to the Auckland Volcanic Field and enhance our understanding of intraplate volcanic systems generally.

6.1 Controls on the location of the Tuatara Volcanic Field

Intraplate volcanism appears to display a relatively random distribution across Zealandia (Hoernle et al., 2006; Timm et al., 2010); similar areas of diffuse intraplate volcanism have been identified across the Turkish-Iranian Plateau (Kaislaniemi et al., 2014). Such diffuse regions of intraplate volcanism have been related to decompression melting of upwelling asthenosphere into areas where Rayleigh-Taylor instabilities and/or small-scale mantle convection, which occur due to density contrasts at the lithosphere-asthenosphere boundary and/or hydrated mantle following protracted subduction, has detached lithospheric material (Elkins-Tanton, 2005; Hoernle et al., 2006; Kaislaniemi et al., 2014). According to these models, intraplate volcanic systems are located directly above the seemingly

randomly distributed areas of detaching lithosphere and associated decompression melting (Elkins-Tanton, 2005; Hoernle et al., 2006; Kaislaniemi et al., 2014). However, because some volcanic systems, such as those on the Chatham Islands and Banks Peninsula, display repeated phases of activity with long intervening periods (Figure 1) (Hoernle et al., 2006; Timm et al., 2009), it is necessary to consider how localised areas of lithospheric detachment and volcanic activity could be rejuvenated. We consider lithospheric detachment as the likely mechanism for activity at the Tuatara Volcanic Field, which we suggest is reflected in its elliptical geometry, similar to that of the Auckland Volcanic Field (Spörli and Eastwood, 1997); i.e. the areal extent of the Tuatara Volcanic Field likely marks the limits of an underlying zone of melt where the lithosphere detached. However, we also note that the Tuatara Volcanic Field overlies the Livingstone Fault, which marks the boundary between the Caples and Dun Matai terranes. The Auckland Volcanic Field and volcanoes on the Banks Peninsula are also co-located along prominent basement terrane boundaries, namely the same boundary as the Tuatara Volcanic Field, between the Dun Mountain-Maitai and Caples terranes, and the Rakaia and Pahau terranes respectively (Figure 1a) (Eccles et al., 2005; Mortimer et al., 2002; Tarling et al., 2019). This co-location of volcanic fields with major basement terrane boundaries questions whether the localisation of intraplate volcanic systems may, at least partially, be controlled by pre-existing structures. For example, faults have been shown to act as conduits for magma and may thus spatially correlate with the plumbing systems of volcanoes (e.g. Mazzarini, 2007). Based on the overall location of the Tuatara Volcanic Field and the approximate NW-alignment of constituent volcanoes and sills, parallel to the underlying basement terranes and Livingstone Fault (Figure 2b), we suggest that the location of the Tuatara Volcanic Field was primarily controlled by underlying pre-existing structures. In particular, we envisage that the Livingstone Fault, and perhaps sub-vertical foliations within the Dun Mountain-Matai terrane (Eccles et al., 2005), provided viable pathways for magma

554

555

556

557

558

559

560

561

562

563

564

565

566

567

568

569

570

571

572

573

574

575

576

577

578

579

580

ascending through the crust.

Considering the location of the Tuatara Volcanic Field is linked to that of the Livingstone Fault at upper crustal depths, we in turn question whether the site of lithosphere detachment could have been

influenced by pre-existing structures. Regional seismic reflection data located offshore of the South Island indicate that the Livingstone Fault extends down to at least the Moho (Figure 1, 10c) (Mortimer et al., 2002). If the Dun Mountain-Matai and Caples terranes, which accreted to the southern margin of Gondwana, are characterised by different lithospheric thicknesses and properties, we suggest that the Livingstone Fault could extend deeper and have some expression at the base of the lithosphere (i.e. a change in lithospheric thickness or narrow keel; Figure 10c) (Eccles et al., 2005; Tarling et al., 2019). Such promontories at the base of the lithosphere may provide a first-order control on the development of small-scale mantle convection cells and Rayleigh-Taylor instabilities, focussing the detachment of lithospheric material (Figure 10c). Elsewhere, small-scale convection cells will be controlled by the spacing between adjacent cells, causing lithosphere detachment and the associated intraplate volcanic systems to not be 'directly' related to a pre-existing structure and appear randomly distributed (Kaislaniemi et al., 2014). Therefore, whilst pre-existing structures appear to control, or at least influence, the location of some individual intraplate volcanic systems (e.g., the Tuatara Volcanic Field), it also allows for a random background distribution of intraplate volcanic systems that bear no apparent relation to pre-existing structure. Although spatial correlation suggests the location of the Tuatara Volcanic Field as a whole was influenced by pre-existing structures, it is difficult to ascertain whether its individual intrusive or extrusive components were similarly structurally controlled. For example, at shallow depths within the Tuatara Volcanic Field, we are unable to fully constrain the geometry of rift-related faults beneath the Central edifice, although faults typically strike NE-SW across the Great South and Canterbury Basins (Phillips and McCaffrey, 2019; Uruski et al., 2007; Uruski, 2010). Overall, we suggest the transition from vertical magma ascent from the base of the lithosphere, likely via dykes, to formation of a sill-complex within the Great South Basin was related to a local change in the differential stress field at shallower depths (Stephens et al., 2017), and/or deflection of magma pathways along subhorizontal boundaries (Kavanagh et al., 2006; Kenny et al., 2012).

581

582

583

584

585

586

587

588

589

590

591

592

593

594

595

596

597

598

599

600

601

602

603

604

605

606

6.2 Controls on the longevity of the Tuatara Volcanic Field

The longevity of intraplate volcanic systems across Zealandia (i.e. those not related to rift activity) is proposed to be determined by the time taken for the area of material detached from the base of the lithosphere to anneal, thereby stopping any decompression melting of upwelling asthenosphere (Timm et al., 2009). Accordingly, the larger the diameter and depth of the volume of detached lithosphere, the greater the expected magmatism, either in magnitude or longevity. The magnitude of melting in turn influences the resultant style of volcanism; low-Si monogenetic volcanic fields are thought to relate to small areas of detaching lithosphere producing small-degree melts with larger shield volcanoes (i.e. those at Banks Peninsula) associated with larger and deeper areas of detaching lithosphere producing larger-degrees of melting (Hoernle et al., 2006). We document a ~40 Myr record of magmatic and volcanic activity across the Tuatara Volcanic Field lasting from ~85–45 Ma. Earlier volcano-magmatic features may be present at deeper levels, although we are unable to resolve structures at these depths (Figure 3, 4). The earliest phases of activity in the Tuatara Volcanic Field appear to post-date the cessation of subduction along the southern margin of Gondwana caused by impingement of the Hikurangi Plateau (Davy et al., 2008), and overlap with rifting associated with Gondwana breakup, which lasted until ~80 Ma (Kula et al., 2007; Tulloch et al., 2019). The vast majority of volcano-magmatic activity in the Tuatara Volcanic Field and across Zealandia occurred in an intraplate setting, with the main period of activity during the Paleocene (Figure 10a). The ages of sills and volcanoes identified in the Tuatara Volcanic Field migrates towards the northwest through time, following the orientation of the underlying basement terranes (Figure 7). Similarly, at the Banks Peninsula, volcanic activity initially occurs at the Lyttelton Volcano in the northwest (12.3-10.4 Ma), before migrating to the Akaroa Volcano ~25 km southeast (9.4-6.8 Ma), correlating to the NW-trending terrane boundary between the Pahau and Rakaia terranes, albeit migrating in the opposite direction to that observed at the Tuatara Volcanic Field (Timm et al., 2009). In the case of Banks Peninsula, this may reflect progressive lithosphere detachment towards the southeast along the terrane boundary; as the lithosphere begins to anneal beneath the Lyttelton Volcano, further detachment occurs to the southeast leading to activity at the Akaroa Volcano (Timm

607

608

609

610

611

612

613

614

615

616

617

618

619

620

621

622

623

624

625

626

627

628

629

630

631

632

633

et al., 2009). We propose a similar mechanism of along-strike progressive lithospheric detachment focused along the expression of the Livingstone Fault at the lithosphere-asthenosphere boundary to explain the longevity and age progression within the Tuatara Volcanic Field (Figure 11) (Mortimer, 2004). In particular, we suggest such localisation by pre-existing structures may result in a quasi-periodic 'dripping' of material from the base of the lithosphere, focusing magmatic upwelling and inhibiting the complete annealing of the lithosphere over prolonged (>10 Myr) periods. That monogenetic volcanic fields are typically characterised by small-degree melts (Hoernle et al., 2006; Timm et al., 2009) suggests this quasi-periodic dripping is characterised by relatively small, but relatively frequent detaching of lithospheric material.

6.3 Implications for intraplate volcanism

634

635

636

637

638

639

640

641

642

643

644

645

646

647

648

649

650

651

652

653

654

655

656

657

658

659

660

We document the 3D geometry and longevity of an intraplate volcanic system, highlighting that seismic reflection data can potentially provide important insights into the processes driving intraplate volcanism. For example, the recently active (last eruption 600y before present) Auckland Volcanic Field is situated in the same structural setting, i.e. above the terrane boundary between the Dun-Mountain-Maitai and Caples terranes represented by the Livingstone Fault, as the Tuatara Volcanic Field on the opposite side of the Alpine Fault on the North Island (Figure 10b) (e.g. Cassidy and Locke, 2010; Lindsay et al., 2011; McGee et al., 2013; Rout et al., 1993; Spörli et al., 2015; Tarling et al., 2019). Both volcanic fields display similar geometric characteristics at the surface: the Auckland Volcanic Field is characterised by ~50 individual volcanic centres (each typically ~1–2 km in diameter) distributed across a roughly elliptical area with a ~29 km long axis and a short axis of ~16 km (~375 km²) (Lindsay et al., 2011; Spörli and Eastwood, 1997); this is compared to 69 volcanoes (typically 1–2 km in diameter) identified within the 23 km x 15 km (~270 km²) Tuatara Volcanic Field. The Tuatara Volcanic Field may thus represent a crucial ancient analogue to the Auckland Volcanic Field, potentially helping to constrain our understanding of the currently uncertain magma plumbing system and subsurface geology of the latter. In particular, the shallow-level plumbing system of the Tuatara Volcanic Field appears dominated by interconnected sills, with only isolated dykes interpreted distally with respect to the Central edifice (Figure 6f). If the Auckland Volcanic

Field also comprises a shallow-level, sill-dominated plumbing system, it is plausible that individual sills are linked such that (Magee et al., 2016): (i) activity at one could instigate activity at another; and/or (ii) pre-eruption warning signals (e.g., ground deformation and seismicity) may be laterally offset from the subsequent eruption site. Our work also implies that extinct volcanoes may be buried beneath the current exposure of the Auckland Volcanic Field; these buried volcanoes could provide pathways for fluid/gas escape (e.g., Figure 6b) (e.g., Holford et al., 2017; Sun et al., 2019b). Finally, whilst we are unable to directly comment on the likely longevity of volcanic activity in the Auckland Volcanic Field, observations from the Tuatara Field described here suggest that volcanic fields partly controlled by pre-existing structures could periodically be rejuvenated. Overall, hazard assessment of the Auckland Volcanic Field should take into account potential constraints on the location, geometry, and longevity of the system afforded by our study of the analogue Tuatara Volcanic Field.

7 Conclusions

We use seismic reflection data to image and document a newly discovered volcanic field, which we name the Tuatara Volcanic Field, located in the Great South Basin, offshore of the South Island of New Zealand. The ~270 km² Tuatara Volcanic Field is characterised by a central edifice comprising stacked lava and hyaloclastite sequences surrounded by 69 volcanoes connected by a sill-complex. Igneous activity occurred periodically over 40 Myr, beginning after rifting in the Late Cretaceous (~85 Ma) and continuing until the Early-to-Mid Eocene (~45 Ma). The Tuatara Volcanic Field thus represents one of the longest-lived volcanic systems in Zealandia and potentially elsewhere. The location of the Tuatara Volcanic Field coincides with the Livingstone Fault, a crustal-to-lithosphere scale boundary between the Dun Mountain-Maitai and Caples terranes, which we suggest facilitated magma ascent. Activity within the field migrates towards the northwest and to higher stratigraphic levels through time, following the orientation of the underlying basement structure. We suggest that the Livingstone Fault had some expression at the base of the lithosphere, which periodically promoted detachment of material from the lithosphere by Rayleigh-Taylor instabilities and/or small-scale

mantle convection. Decompression melting of upwelling asthenosphere into this area of detached lithosphere likely controlled the site of the Tuatara Volcanic Field. Where such pre-existing structures are absent, lithosphere detachment and intraplate volcanism may occur randomly and display shorter periods of activity.

The geometry and structural setting of the Tuatara Volcanic Field resembles the Auckland Volcanic Field; the locations of both volcanic fields appear to be controlled by the pre-existing Livingstone Fault and terrane boundary. We suggest that the Tuatara Volcanic Field represents an ancient analogue to the Auckland Volcanic Field. Our observations of the internal structure and longevity of the Tuatara Volcanic Field may thus provide important insight into potential future activity at the Auckland Volcanic Field. In particular, whilst magma transport is dominantly vertical throughout the lithosphere, the plumbing system of the Auckland Volcanic Field may be characterised by a sillcomplex that connects and controls the distribution of volcanoes within the field. Furthermore, we postulate that the longevity and progression of activity at the Tuatara Volcanic Field could imply that the Auckland Volcanic Field is perhaps relatively early in its evolution and that activity may migrate along the pre-existing structure across geological time. In this study, we have characterised the internal plumbing system of a newly-discovered volcanic system offshore New Zealand. We highlight how pre-existing crustal and lithospheric structure exert an important influence over the location and longevity of individual intraplate volcanic systems. We offer insights into the internal structure and plumbing system of these volcanic fields that may be applicable to other ancient and active intraplate systems.

707

708

687

688

689

690

691

692

693

694

695

696

697

698

699

700

701

702

703

704

705

706

Figure Captions

710

711

712

713

709

Figure 1 – A) Onshore relief and offshore bathymetry map of the South Island of New Zealand highlighting the location of the Tuatara Volcanic Field and selected further intraplate volcanic products across the South Island. Also shown are the locations of the major terrane boundaries across

- 714 the area (after Mortimer et al 2002). Inset Map showing the regional basement geology across New
- Zealand. B) Tectono-stratigraphic column showing the major stratigraphy present in the Great South
- Basin, as well as the timings of regional tectonics and volcanism. After Bertoni et al. (2019); Higgs et
- 717 al. (2019); Mortimer et al. (2014).
- Figure 2 A) Magnetic anomaly map across the northern part of the Great South Basin. Data are
- reduced to pole in order to place the anomalies vertically above the magnetic source. The locations of
- major magnetic anomalies are shown after Tulloch et al. (2019) and Sutherland et al. (1999). The
- magnetic data are courtesy of the NZ SEEBASE database (Pryer et al., 2013). B) Two-way-time
- structure map of the top surface of the central edifice of the Tuatara Volcanic Field. The locations of
- prominent volcanic cones are shown by the white triangles. See Figure 1 for location.
- Figure 3 Uninterpreted and interpreted NW-SE oriented seismic section across the Tuatata Volcanic
- Field. The central edifice of the field is identified as a package of high-amplitude reflectivity, with
- 726 igneous sills and volcanic cones identified around the main structure. Image quality is greatly reduced
- beneath the main edifice. See Figure 2 for location.
- Figure 4 Uninterpreted and interpreted NE-SW oriented seismic section across the Tuatara Volcanic
- Field. The central edifice (shown in grey) is surrounded by multiple volcanic cones and igneous sills.
- 730 Image quality is greatly reduced beneath the central edifice. See Figure 2 for location.
- Figure 5 Close-up seismic sections and interpretations of the tabular lava sequences that comprise
- the central edifice of the Tuatara Volcanic Field. Stacked lava sequences, individual volcanic cones
- and lava delta sequences are highlighted in the interpretations. See Figure 2 for location.
- Figure 6 Interpreted seismic sections highlighting the morphology and seismic expression of
- volcanic cones within the Tuatara Volcanic Field. See Figure 7 for the locations of individual
- 736 sections.
- Figure 7 A) Map showing the age and distribution of interpreted volcanic cones surrounding the
- 738 Tuatara Volcanic Field. B) Map showing the age of emplacement and distribution of igneous sills

739 within and surrounding the Tuatara Volcanic Field. Note that the igneous sills are more widely 740 distributed around the central edifice compared to the volcanic cones. Figure 8 – Uninterpreted and interpreted seismic section showing a minor volcanic cone to the south 741 742 of the main edifice. See Figure 2 for location. Note the presence of Early Eocene aged lava flows 743 associated with the volcanic cone. 744 Figure 9 – Interpreted seismic sections showing a number of different sills interpreted throughout the 745 area. See Figure 7 for location. The age of sill emplacement can be estimated as the age of the strata onlapping onto the identified forced folds. 746 747 Figure 10 – A) Schematic cartoon showing the overall evolution of the Tuatara Volcanic Field. Sill 748 emplacement and volcanism begins in the Late Cretaceous, with the majority of activity, including the 749 formation of the majority of the central edifice occurring in the Paleocene. Activity migrates towards the northwest and wanes throughout the early Eocene, before the Tuatara Field becomes buried. B) 750 751 Map showing the distribution of sills and volcanic cones within the Tuatara Volcanic Field. The 752 distribution of volcano-magmatic features is co-located with the Livingstone Fault, forming the 753 boundary between the Caples and Dun Mountain-Maitai Terranes. Inset – Cartoon showing the setting 754 of the Auckland Volcanic Field, located between the same basement terranes on the North Island of 755 New Zealand. C) Regional model for the localisation of activity in the Tuatara Volcanic Field. Upper 756 crustal basement terranes are based on the SESI seismic section along the east coast of the South 757 Island of New, after Mortimer et al. (2002). The lower part of the figure shows the hypothesised 758 model for lithosphere detachment and melt generation in the lithosphere. See Figure 1 for location of 759 SESI seismic section. 760 Figure 11 – 3D block model showing the geometry of the Tuatara Volcanic Field and its hypothesised 761 link to magma generation at the base of the lithosphere. Areas of detaching material from the base of 762 the lithosphere promote decompression melting of upwelling asthenosphere. The detachment of 763 lithospheric material progressively migrates northwest-wards along the Livingstone Fault terrane boundary, causing the age progression identified in the Tuatara Volcanic Field. The field is thought to 764

- be dominated by vertical magma transport throughout the lithosphere, and is dominated by sills in the
- 766 upper crust.
- Supplementary Figure 1 Interpreted seismic section linking the study area to the nearby Toroa-1
- borehole, providing age constraints on the shallow sedimentary succession of the Tuatara Volcanic
- Field. Although located a great distance from the study area, the intervening geology between the
- borehole and the Tuatara Volcanic Field is relatively simple, dominated by post-rift strata allowing us
- to correlate horizons across the study area. See Figure 2 for location.

772

773

References

- Acocella, V., Spinks, K., Cole, J., Nicol, A., 2003. Oblique back arc rifting of Taupo
- 775 Volcanic Zone, New Zealand. Tectonics 22.
- Adams, C.J., 1983. Age of the volcanoes and granite basement of the Auckland Islands,
- Southwest Pacific. New Zealand Journal of Geology and Geophysics 26, 227-237.
- Adams, R.D., 1962. Thickness of the earth's crust beneath the Campbell Plateau. New
- Zealand Journal of Geology and Geophysics 5, 74-85.
- 780 Beggs, J., 1993. Depositional and tectonic history of the Great South Basin. South Pacific
- sedimentary basins. Sedimentary basins of the World 2, 365-373.
- Bertoni, C., Gan, Y., Paganoni, M., Mayer, J., Cartwright, J., Martin, J., Van Rensbergen, P.,
- Wunderlich, A., Clare, A., 2019. Late Paleocene pipe swarm in the Great South Canterbury
- 784 Basin (New Zealand). Marine and Petroleum Geology 107, 451-466.
- Bischoff, A., Nicol, A., Barrier, A., Wang, H., 2020. Characterization of a Middle Miocene
- 786 Monogenetic Volcanic Field Buried in the Canterbury Basin, New Zealand Part II.
- 787 Bischoff, A., Nicol, A., Rossetti, M., Kennedy, B., 2019. Characterization of a Middle
- 788 Miocene Monogenetic Volcanic Field Buried in the Canterbury Basin, New Zealand Part I.
- 789 EarthArXiv.
- Bischoff, A.P., Nicol, A., Beggs, M., 2017. Stratigraphy of architectural elements in a buried
- volcanic system and implications for hydrocarbon exploration. Interpretation 5, SK141-
- 792 SK159.
- Bishop, D., Bradshaw, J., Landis, C., 1985. Provisional terrane map of South Island, New
- 794 Zealand.

- Brown, A.R., 2011. Interpretation of three-dimensional seismic data. Society of Exploration
- 796 Geophysicists and American Association of Petroleum
- Buntin, S., Malehmir, A., Koyi, H., Högdahl, K., Malinowski, M., Larsson, S.Å., Thybo, H.,
- Juhlin, C., Korja, A., Górszczyk, A., 2019. Emplacement and 3D geometry of crustal-scale
- saucer-shaped intrusions in the Fennoscandian Shield. Scientific Reports 9, 10498.
- 800 Calvès, G., Schwab, A.M., Huuse, M., Clift, P.D., Gaina, C., Jolley, D., Tabrez, A.R., Inam,
- A., 2011. Seismic volcanostratigraphy of the western Indian rifted margin: The pre-Deccan
- igneous province. Journal of Geophysical Research: Solid Earth 116.
- 803 Cassidy, J., Locke, C.A., 2010. The Auckland volcanic field, New Zealand: Geophysical
- 804 evidence for structural and spatio-temporal relationships. Journal of Volcanology and
- 805 Geothermal Research 195, 127-137.
- 806 Chenrai, P., Huuse, M., 2020. Sand injection and polygonal faulting in the Great South Basin,
- New Zealand. Geological Society, London, Special Publications 493, SP493-2018-2107.
- 808 Chopra, S., Marfurt, K.J., 2012. Seismic attribute expression of differential compaction. The
- 809 Leading Edge 31, 1418-1422.
- 810 Clague, D.A., Jarrard, R.D., 1973. Tertiary Pacific Plate Motion Deduced from the Hawaiian-
- 811 Emperor Chain. GSA Bulletin 84, 1135-1154.
- 812 Clouard, V., Bonneville, A., 2005. Ages of seamounts, islands, and plateaus on the Pacific
- plate. Special Papers-Geological Society of America 388, 71.
- 814 Collanega, L., Jackson, C.A.L., Bell, R.E., Coleman, A.J., Lenhart, A., Breda, A., 2018.
- Normal fault growth influenced by basement fabrics: the importance of preferential
- 816 nucleation from pre-existing structures. Basin Res 0.
- 817 Cooper, A.F., Barreiro, B.A., Kimbrough, D.L., Mattinson, J.M., 1987. Lamprophyre dike
- intrusion and the age of the Alpine fault, New Zealand. Geology 15, 941-944.
- 819 Cooper, A.F., Norris, R.J., 1994. Anatomy, structural evolution, and slip rate of a plate-
- 820 boundary thrust: The Alpine fault at Gaunt Creek, Westland, New Zealand. GSA Bulletin
- 821 106, 627-633.
- Davey, F.J., Christoffel, D.A., 1978. Magnetic anomalies across Campbell Plateau, New
- 823 Zealand. Earth and Planetary Science Letters 41, 14-20.
- Davies, D.R., Rawlinson, N., Iaffaldano, G., Campbell, I.H., 2015. Lithospheric controls on
- magma composition along Earth's longest continental hotspot track. Nature 525, 511.
- Davy, B., Hoernle, K., Werner, R., 2008. Hikurangi Plateau: Crustal structure, rifted
- formation, and Gondwana subduction history. Geochemistry, Geophysics, Geosystems 9.

- 828 Eccles, J.D., Cassidy, J., Locke, C.A., Spörli, K.B., 2005. Aeromagnetic imaging of the Dun
- 829 Mountain Ophiolite Belt in northern New Zealand: insight into the fine structure of a major
- 830 SW Pacific terrane suture. Journal of the Geological Society 162, 723.
- 831 Eide, C.H., Schofield, N., Lecomte, I., Buckley, S.J., Howell, J.A., 2018. Seismic
- interpretation of sill complexes in sedimentary basins: implications for the sub-sill imaging
- problem. Journal of the Geological Society 175, 193-209.
- 834 Elkins-Tanton, L.T., 2005. Continental magmatism caused by lithospheric delamination, in:
- Foulger, G.R., Natland, J.H., Presnall, D.C., Anderson, D.L. (Eds.), Plates, plumes and
- paradigms. Geological Society of America, p. 0.
- Finn, C.A., Müller, R.D., Panter, K.S., 2005. A Cenozoic diffuse alkaline magmatic province
- 838 (DAMP) in the southwest Pacific without rift or plume origin. Geochemistry, Geophysics,
- Geosystems 6.
- Fulthorpe, C.S., Carter, R.M., Miller, K.G., Wilson, J., 1996. Marshall Paraconformity: a
- mid-Oligocene record of inception of the Antarctic circumpolar current and coeval glacio-
- eustatic lowstand? Marine and Petroleum Geology 13, 61-77.
- Galerne, C.Y., Galland, O., Neumann, E.-R., Planke, S., 2011. 3D relationships between sills
- and their feeders: evidence from the Golden Valley Sill Complex (Karoo Basin) and
- experimental modelling. Journal of Volcanology and Geothermal Research 202, 189-199.
- 646 Gallagher, J.W., Dromgoole, P.W., 2007. Exploring below the basalt, offshore Faroes: a case
- history of sub-basalt imaging. Petroleum Geoscience 13, 213.
- 648 Grindley, G.W., Adams, C.J.D., Lumb, J.T., Watters, W.A., 1977. Paleomagnetism, K-Ar
- dating and tectonic interpretation of Upper Cretaceous and Cenozoic volcanic rocks of the
- 850 Chatham Islands, New Zealand. New Zealand Journal of Geology and Geophysics 20, 425-
- 851 467.
- 652 Grobys, J.W.G., Gohl, K., Uenzelmann-Neben, G., Davy, B., Barker, D., 2009. Extensional
- and magmatic nature of the Campbell Plateau and Great South Basin from deep crustal
- studies. Tectonophysics 472, 213-225.
- Hansen, D.M., Cartwright, J., 2006. The three-dimensional geometry and growth of forced
- folds above saucer-shaped igneous sills. Journal of Structural Geology 28, 1520-1535.
- Hansen, D.M., Redfern, J., Federici, F., di Biase, D., Bertozzi, G., 2008. Miocene igneous
- activity in the Northern Subbasin, offshore Senegal, NW Africa. Marine and Petroleum
- 859 Geology 25, 1-15.
- Higgs, K.E., Browne, G.H., Sahoo, T.R., 2019. Reservoir characterisation of syn-rift and
- post-rift sandstones in frontier basins: An example from the Cretaceous of Canterbury and
- Great South basins, New Zealand. Marine and Petroleum Geology 101, 1-29.

- Hoernle, K., White, J.D.L., van den Bogaard, P., Hauff, F., Coombs, D.S., Werner, R., Timm,
- 864 C., Garbe-Schönberg, D., Reay, A., Cooper, A.F., 2006. Cenozoic intraplate volcanism on
- New Zealand: Upwelling induced by lithospheric removal. Earth and Planetary Science
- 866 Letters 248, 350-367.
- Holford, S.P., Schofield, N., Reynolds, P., 2017. Subsurface fluid flow focused by buried
- volcanoes in sedimentary basins: Evidence from 3D seismic data, Bass Basin, offshore
- southeastern Australia. Interpretation 5, SK39-SK50.
- Howell, D.G., 1980. Mesozoic accretion of exotic terranes along the New Zealand segment of
- 871 Gondwanaland. Geology 8, 487-491.
- Hunt, T., 1978. Stokes magnetic anomaly system. New Zealand journal of geology and
- geophysics 21, 595-606.
- Jackson, C.A.L., 2012. Seismic reflection imaging and controls on the preservation of ancient
- sill-fed magmatic vents. Journal of the Geological Society 169, 503.
- Johnston, M.R., 2019. Chapter 2 The path to understanding the central terranes of
- Zealandia. Geological Society, London, Memoirs 49, 15-30.
- Kaislaniemi, L., van Hunen, J., Allen, M.B., Neill, I., 2014. Sublithospheric small-scale
- convection—A mechanism for collision zone magmatism. Geology 42, 291-294.
- Kallweit, R.S., Wood, L.C., 1982. The limits of resolution of zero-phase wavelets.
- 881 Geophysics 47, 1035-1046.
- Kavanagh, J.L., Menand, T., Sparks, R.S.J., 2006. An experimental investigation of sill
- formation and propagation in layered elastic media. Earth and Planetary Science Letters 245,
- 884 799-813.
- Kenny, J.A., Lindsay, J.M., Howe, T.M., 2012. Post-Miocene faults in Auckland: insights
- from borehole and topographic analysis. New Zealand Journal of Geology and Geophysics
- 887 55, 323-343.
- Killops, S.D., Cook, R.A., Sykes, R., Boudou, J.P., 1997. Petroleum potential and oil-source
- correlation in the Great South and Canterbury Basins. New Zealand Journal of Geology and
- 890 Geophysics 40, 405-423.
- Kula, J., Tulloch, A., Spell, T.L., Wells, M.L., 2007. Two-stage rifting of Zealandia-
- 892 Australia-Antarctica: Evidence from 40Ar/39Ar thermochronometry of the Sisters shear
- zone, Stewart Island, New Zealand. Geology 35, 411-414.
- Laird, M.G., Bradshaw, J.D., 2004. The Break-up of a Long-term Relationship: the
- 895 Cretaceous Separation of New Zealand from Gondwana. Gondwana Research 7, 273-286.

- Lamb, S., Mortimer, N., Smith, E., Turner, G., 2016. Focusing of relative plate motion at a
- 897 continental transform fault: Cenozoic dextral displacement >700 km on New Zealand's
- 898 Alpine Fault, reversing >225 km of Late Cretaceous sinistral motion. Geochemistry,
- 899 Geophysics, Geosystems 17, 1197-1213.
- Ledevin, M., Arndt, N., Cooper, M.R., Earls, G., Lyle, P., Aubourg, C., Lewin, E., 2012.
- 901 Intrusion history of the Portrush Sill, County Antrim, Northern Ireland: evidence for rapid
- emplacement and high-temperature contact metamorphism. Geological Magazine 149, 67-79.
- Lindsay, J.M., Leonard, G.S., Smid, E.R., Hayward, B.W., 2011. Age of the Auckland
- Volcanic Field: a review of existing data. New Zealand Journal of Geology and Geophysics
- 905 54, 379-401.
- 2006 Lu, H., Fulthorpe, C.S., 2004. Controls on sequence stratigraphy of a middle Miocene-
- 907 Holocene, current-swept, passive margin: Offshore Canterbury Basin, New Zealand. GSA
- 908 Bulletin 116, 1345-1366.
- Magee, C., Briggs, F., Jackson, C.A.L., 2013a. Lithological controls on igneous intrusion-
- 910 induced ground deformation. Journal of the Geological Society 170, 853.
- Magee, C., Ernst, R.E., Muirhead, J., Phillips, T., Jackson, C.A.-L., 2019. Magma Transport
- Pathways in Large Igneous Provinces: Lessons from Combining Field Observations and
- 913 Seismic Reflection Data, Dyke Swarms of the World: A Modern Perspective. Springer, pp.
- 914 45-85.
- Magee, C., Hunt-Stewart, E., Jackson, C.A.L., 2013b. Volcano growth mechanisms and the
- ole of sub-volcanic intrusions: Insights from 2D seismic reflection data. Earth and Planetary
- 917 Science Letters 373, 41-53.
- Magee, C., Jackson, C.A.-L., How do normal faults grow above dykes? EarthArXiv.
- Magee, C., Jackson, C.A.L., 2020. Seismic reflection data reveal the 3D structure of the
- 920 newly discovered Exmouth Dyke Swarm, offshore NW Australia. EarthArXiv.
- Magee, C., Jackson, C.A.L., Hardman, J.P., Reeve, M.T., 2017. Decoding sill emplacement
- and forced fold growth in the Exmouth Sub-basin, offshore northwest Australia: Implications
- 923 for hydrocarbon exploration. Interpretation 5, SK11-SK22.
- Magee, C., Muirhead, J.D., Karvelas, A., Holford, S.P., Jackson, C.A.L., Bastow, I.D.,
- 925 Schofield, N., Stevenson, C.T.E., McLean, C., McCarthy, W., Shtukert, O., 2016. Lateral
- magma flow in mafic sill complexes. Geosphere 12, 809-841.
- Magee, C., Stevenson, C.T.E., Ebmeier, S.K., Keir, D., Hammond, J.O.S., Gottsmann, J.H.,
- Whaler, K.A., Schofield, N., Jackson, C.A.L., Petronis, M.S., O'Driscoll, B., Morgan, J.,
- 929 Cruden, A., Vollgger, S.A., Dering, G., Micklethwaite, S., Jackson, M.D., 2018. Magma
- Plumbing Systems: A Geophysical Perspective. Journal of Petrology 59, 1217-1251.

- Maresh, J., White, R.S., Hobbs, R.W., Smallwood, J.R., 2006. Seismic attenuation of Atlantic
- margin basalts: Observations and modeling. Geophysics 71, B211-B221.
- 933 Mazzarini, F., 2007. Vent distribution and crustal thickness in stretched continental crust: The
- case of the Afar Depression (Ethiopia). Geosphere 3, 152-162.
- 935 McGee, L.E., Smith, I.E.M., Millet, M.-A., Handley, H.K., Lindsay, J.M., 2013.
- 936 Asthenospheric Control of Melting Processes in a Monogenetic Basaltic System: a Case
- 937 Study of the Auckland Volcanic Field, New Zealand. Journal of Petrology 54, 2125-2153.
- 938 McLean, C.E., Schofield, N., Brown, D.J., Jolley, D.W., Reid, A., 2017. 3D seismic imaging
- of the shallow plumbing system beneath the Ben Nevis Monogenetic Volcanic Field: Faroe–
- 940 Shetland Basin. Journal of the Geological Society 174, 468.
- Morewood, N.C., Shannon, P.M., Mackenzie, G.D., 2004. Seismic stratigraphy of the
- 942 southern Rockall Basin: a comparison between wide-angle seismic and normal incidence
- reflection data. Marine and Petroleum Geology 21, 1149-1163.
- Morgan, W.J., 1972. Deep mantle convection plumes and plate motions. AAPG bulletin 56,
- 945 203-213.
- Morley, C.K., 2018. 3-D seismic imaging of the plumbing system of the Kora Volcano,
- Taranaki Basin, New Zealand: The influence of syn-rift structure on shallow igneous
- 948 intrusion architecture. Geosphere 14, 2533-2584.
- 949 Morley, C.K., Maczak, A., Rungprom, T., Ghosh, J., Cartwright, J.A., Bertoni, C.,
- Panpichityota, N., 2017. New style of honeycomb structures revealed on 3D seismic data
- 951 indicate widespread diagenesis offshore Great South Basin, New Zealand. Marine and
- 952 Petroleum Geology 86, 140-154.
- 953 Mortimer, N., 2004. New Zealand's Geological Foundations. Gondwana Research 7, 261-
- 954 272.
- Mortimer, N., Davey, F.J., Melhuish, A., Yu, J., Godfrey, N.J., 2002. Geological
- 956 interpretation of a deep seismic reflection profile across the Eastern Province and Median
- 957 Batholith, New Zealand: Crustal architecture of an extended Phanerozoic convergent orogen.
- New Zealand Journal of Geology and Geophysics 45, 349-363.
- 959 Mortimer, N., Rattenbury, M.S., King, P.R., Bland, K.J., Barrell, D.J.A., Bache, F., Begg,
- J.G., Campbell, H.J., Cox, S.C., Crampton, J.S., Edbrooke, S.W., Forsyth, P.J., Johnston,
- 961 M.R., Jongens, R., Lee, J.M., Leonard, G.S., Raine, J.I., Skinner, D.N.B., Timm, C.,
- Townsend, D.B., Tulloch, A.J., Turnbull, I.M., Turnbull, R.E., 2014. High-level stratigraphic
- scheme for New Zealand rocks. New Zealand Journal of Geology and Geophysics 57, 402-
- 964 419.
- Mortimer, N., Tulloch, A.J., Spark, R.N., Walker, N.W., Ladley, E., Allibone, A.,
- Kimbrough, D.L., 1999. Overview of the Median Batholith, New Zealand: a new

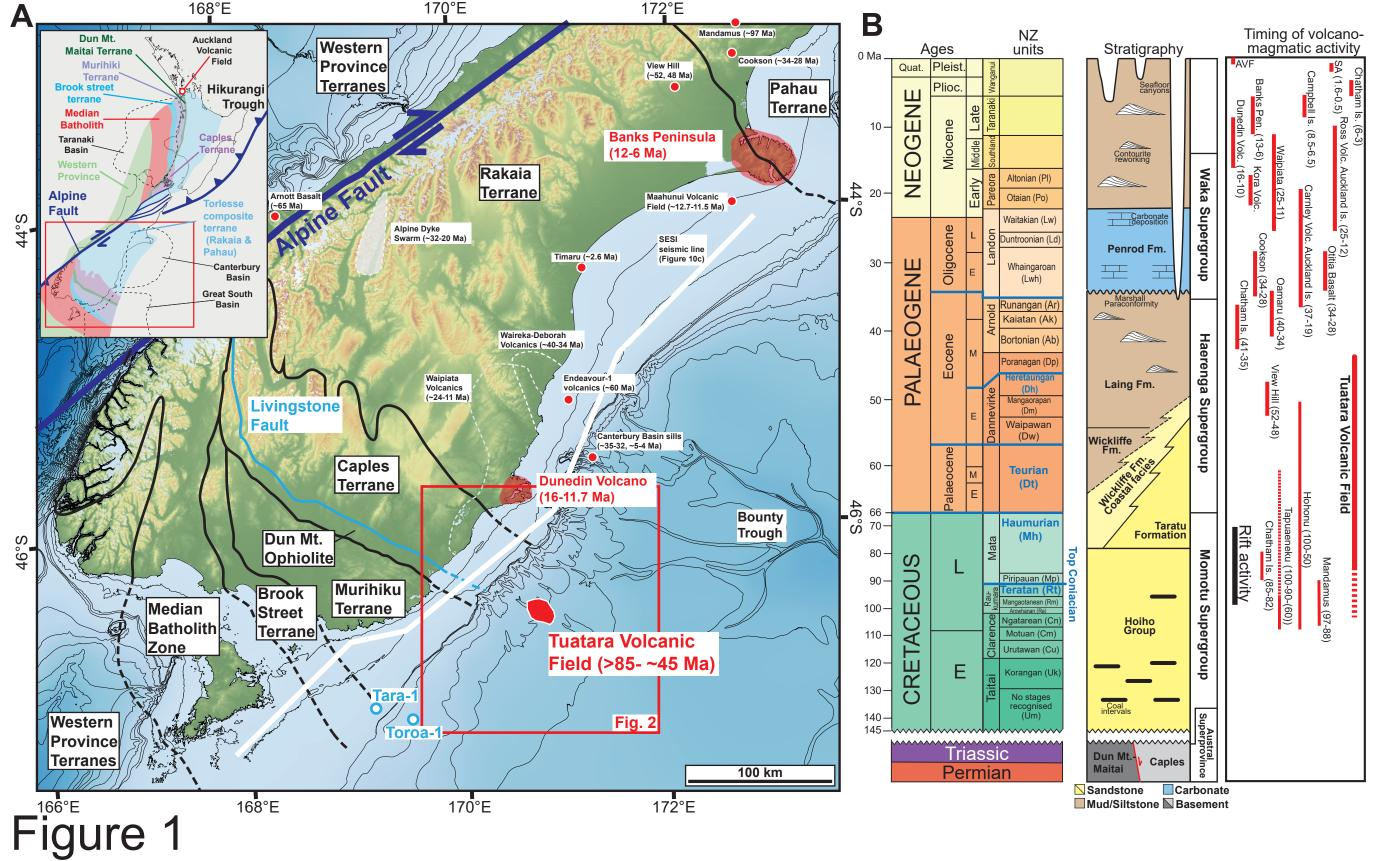
- 967 interpretation of the geology of the Median Tectonic Zone and adjacent rocks. Journal of
- 968 African Earth Sciences 29, 257-268.
- Mortimer, N., van den Bogaard, P., Hoernle, K., Timm, C., Gans, P.B., Werner, R., Riefstahl,
- 970 F., 2019. Late Cretaceous oceanic plate reorganization and the breakup of Zealandia and
- 971 Gondwana. Gondwana Research 65, 31-42.
- Muir, R.J., Bradshaw, J.D., Weaver, S.D., Laird, M.G., 2000. The influence of basement
- 973 structure on the evolution of the Taranaki Basin, New Zealand. Journal of the Geological
- 974 Society 157, 1179.
- Németh, K., 2010. Monogenetic volcanic fields: Origin, sedimentary record, and relationship
- 976 with polygenetic volcanism, in: Cañón-Tapia, E., Szakács, A. (Eds.), What Is a Volcano?
- 977 Geological Society of America, p. 0.
- Németh, K., White, J.D.L., 2003. Reconstructing eruption processes of a Miocene
- 979 monogenetic volcanic field from vent remnants: Waipiata Volcanic Field, South Island, New
- 280 Zealand. Journal of Volcanology and Geothermal Research 124, 1-21.
- Németh, K., White, J.D.L., Reay, A., Martin, U., 2003. Compositional variation during
- 982 monogenetic volcano growth and its implications for magma supply to continental volcanic
- 983 fields. Journal of the Geological Society 160, 523.
- Patruno, S., Helland-Hansen, W., 2018. Clinoforms and clinoform systems: Review and
- 985 dynamic classification scheme for shorelines, subaqueous deltas, shelf edges and continental
- 986 margins. Earth-Science Reviews 185, 202-233.
- Phillips, T.B., McCaffrey, K.J., 2019. Terrane boundary reactivation, barriers to lateral fault
- 988 propagation and reactivated fabrics Rifting across the Median Batholith Zone, Great South
- 989 Basin, New Zealand. Tectonics 0.
- 990 Planke, S., Rasmussen, T., Rey, S.S., Myklebust, R., 2005. Seismic characteristics and
- 991 distribution of volcanic intrusions and hydrothermal vent complexes in the Vøring and Møre
- basins. Geological Society, London, Petroleum Geology Conference
- 993 series 6, 833.
- Planke, S., Symonds, P.A., Alvestad, E., Skogseid, J., 2000. Seismic volcanostratigraphy of
- 995 large-volume basaltic extrusive complexes on rifted margins. Journal of Geophysical
- 996 Research: Solid Earth 105, 19335-19351.
- 997 Polteau, S., Ferré, E.C., Planke, S., Neumann, E.R., Chevallier, L., 2008. How are saucer-
- shaped sills emplaced? Constraints from the Golden Valley Sill, South Africa. Journal of
- 999 Geophysical Research: Solid Earth 113.
- 1000 Price, R., Chappell, B., 1975. Fractional crystallisation and the petrology of Dunedin
- Volcano. Contributions to mineralogy and petrology 53, 157-182.

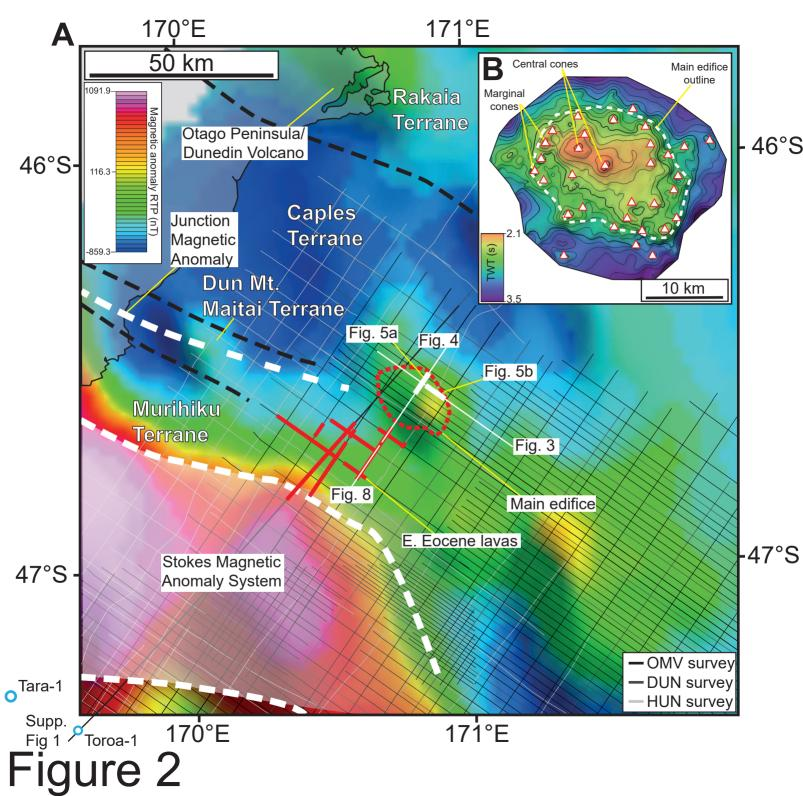
- 1002 Pryer, L., Weir, J., Debacker, T., Romine, K., 2013. Interpretation of basement: NZ ECS
- 1003 SEEBASE: Advantage New Zealand Petroleum Summit. April.
- Quirie, A.K., Schofield, N., Hartley, A., Hole, M.J., Archer, S.G., Underhill, J.R., Watson,
- D., Holford, S.P., 2019. The Rattray Volcanics: Mid-Jurassic fissure volcanism in the UK
- 1006 Central North Sea. Journal of the Geological Society 176, 462-481.
- Rawlinson, N., Davies, D.R., Pilia, S., 2017. The mechanisms underpinning Cenozoic
- intraplate volcanism in eastern Australia: Insights from seismic tomography and geodynamic
- modeling. Geophysical Research Letters 44, 9681-9690.
- 1010 Reeves, J., Magee, C., Jackson, C., 2018. Unravelling intrusion-induced forced fold
- kinematics and ground deformation using 3D seismic reflection data. Volcanica, 1-17.
- Reynolds, P., Holford, S., Schofield, N., Ross, A., 2017. Three-Dimensional Seismic Imaging
- of Ancient Submarine Lava Flows: An Example From the Southern Australian Margin.
- Geochemistry, Geophysics, Geosystems 18, 3840-3853.
- Reynolds, P., Schofield, N., Brown, R.J., Holford, S.P., 2018. The architecture of submarine
- monogenetic volcanoes insights from 3D seismic data. Basin Res 30, 437-451.
- 1017 Robertson, A.H.F., Campbell, H.J., Johnston, M.R., Palamakumbra, R., 2019. Chapter 15
- 1018 Construction of a Paleozoic–Mesozoic accretionary orogen along the active continental
- margin of SE Gondwana (South Island, New Zealand): summary and overview. Geological
- 1020 Society, London, Memoirs 49, 331-372.
- Rout, D.J., Cassidy, J., Locke, C.A., Smith, I.E.M., 1993. Geophysical evidence for temporal
- and structural relationships within the monogenetic basalt volcanoes of the Auckland
- volcanic field, northern New Zealand. Journal of Volcanology and Geothermal Research 57,
- 1024 71-83.
- Sahoo, T., King, P., Bland, K., Strogen, D., Sykes, R., Bache, F., 2014. Tectono-sedimentary
- evolution and source rock distribution of the mid to Late Cretaceous succession in the Great
- 1027 South Basin, New Zealand The APPEA Journal 54, 259-274.
- Slatt, R.M., 2006. Stratigraphic reservoir characterization for petroleum geologists,
- geophysicists, and engineers. Elsevier.
- 1030 Sleep, N.H., 1992. Hotspot volcanism and mantle plumes. Annual Review of Earth and
- 1031 Planetary Sciences 20, 19-43.
- Smallwood, J.R., Maresh, J., 2002. The properties, morphology and distribution of igneous
- sills: modelling, borehole data and 3D seismic from the Faroe-Shetland area. Geological
- Society, London, Special Publications 197, 271.

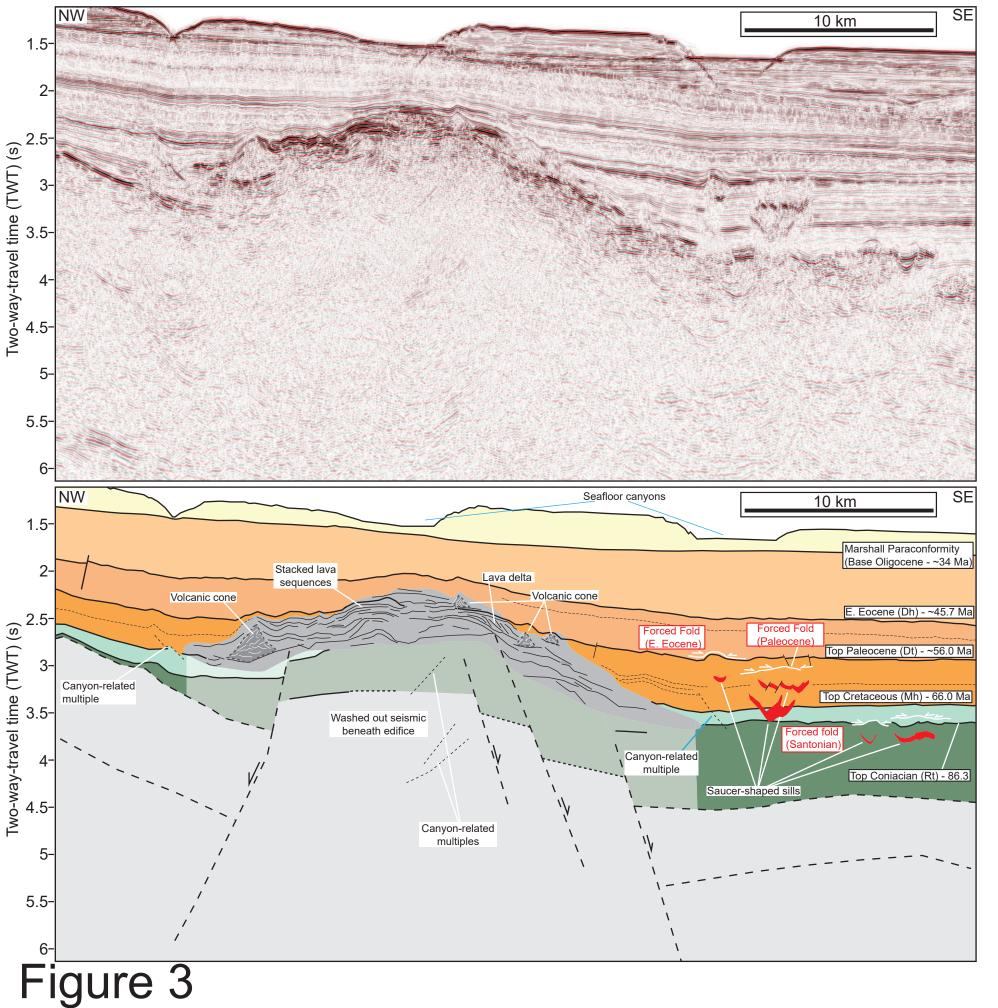
- Speight, R., 1943. The geology of Banks Peninsula: a revision, Transactions of the New
- 1036 Zealand Institute, pp. 13-26.
- Spörli, K.B., Black, P.M., Lindsay, J.M., 2015. Excavation of buried Dun Mountain-Maitai
- terrane ophiolite by volcanoes of the Auckland Volcanic field, New Zealand. New Zealand
- Journal of Geology and Geophysics 58, 229-243.
- Spörli, K.B., Eastwood, V.R., 1997. Elliptical boundary of an intraplate volcanic field,
- Auckland, New Zealand. Journal of Volcanology and Geothermal Research 79, 169-179.
- Stephens, T.L., Walker, R.J., Healy, D., Bubeck, A., England, R.W., McCaffrey, K.J.W.,
- 1043 2017. Igneous sills record far-field and near-field stress interactions during volcano
- 1044 construction: Isle of Mull, Scotland. Earth and Planetary Science Letters 478, 159-174.
- Stipp, J.J., McDougall, I., 1968. Geochronology of the Banks Peninsula Volcanoes, New
- Zealand. New Zealand Journal of Geology and Geophysics 11, 1239-1258.
- Sun, Q., Jackson, C.A.L., Magee, C., Mitchell, S.J., Xie, X., 2019a. Extrusion dynamics of
- deep-water volcanoes. Solid Earth Discuss. 2019, 1-40.
- Sun, Q., Jackson, C.A.L., Magee, C., Xie, X., 2019b. Deeply buried ancient volcanoes
- 1050 control hydrocarbon migration in the South China Sea. Basin Res n/a.
- Sutherland, R., 1995. The Australia-Pacific boundary and Cenozoic plate motions in the SW
- Pacific: Some constraints from Geosat data. Tectonics 14, 819-831.
- Sutherland, R., 1999. Basement geology and tectonic development of the greater New
- Zealand region: an interpretation from regional magnetic data. Tectonophysics 308, 341-362.
- Symonds, P.A., Planke, S., Frey, O., Skogseid, J., 1998. Volcanic evolution of the Western
- Australian continental margin and its implications for basin development.
- Tarling, M.S., Smith, S.A.F., Scott, J.M., Rooney, J.S., Viti, C., Gordon, K.C., 2019. The
- internal structure and composition of a plate-boundary-scale serpentinite shear zone: the
- Livingstone Fault, New Zealand. Solid Earth 10, 1025-1047.
- 1060 Thomson, K., 2005. Volcanic features of the North Rockall Trough: application of
- visualisation techniques on 3D seismic reflection data. Bulletin of Volcanology 67, 116-128.
- Thomson, K., Hutton, D., 2004. Geometry and growth of sill complexes: insights using 3D
- seismic from the North Rockall Trough. Bulletin of Volcanology 66, 364-375.
- 1064 Timm, C., Hoernle, K., Van Den Bogaard, P., Bindeman, I., Weaver, S., 2009. Geochemical
- Evolution of Intraplate Volcanism at Banks Peninsula, New Zealand: Interaction Between
- 1066 Asthenospheric and Lithospheric Melts. Journal of Petrology 50, 989-1023.

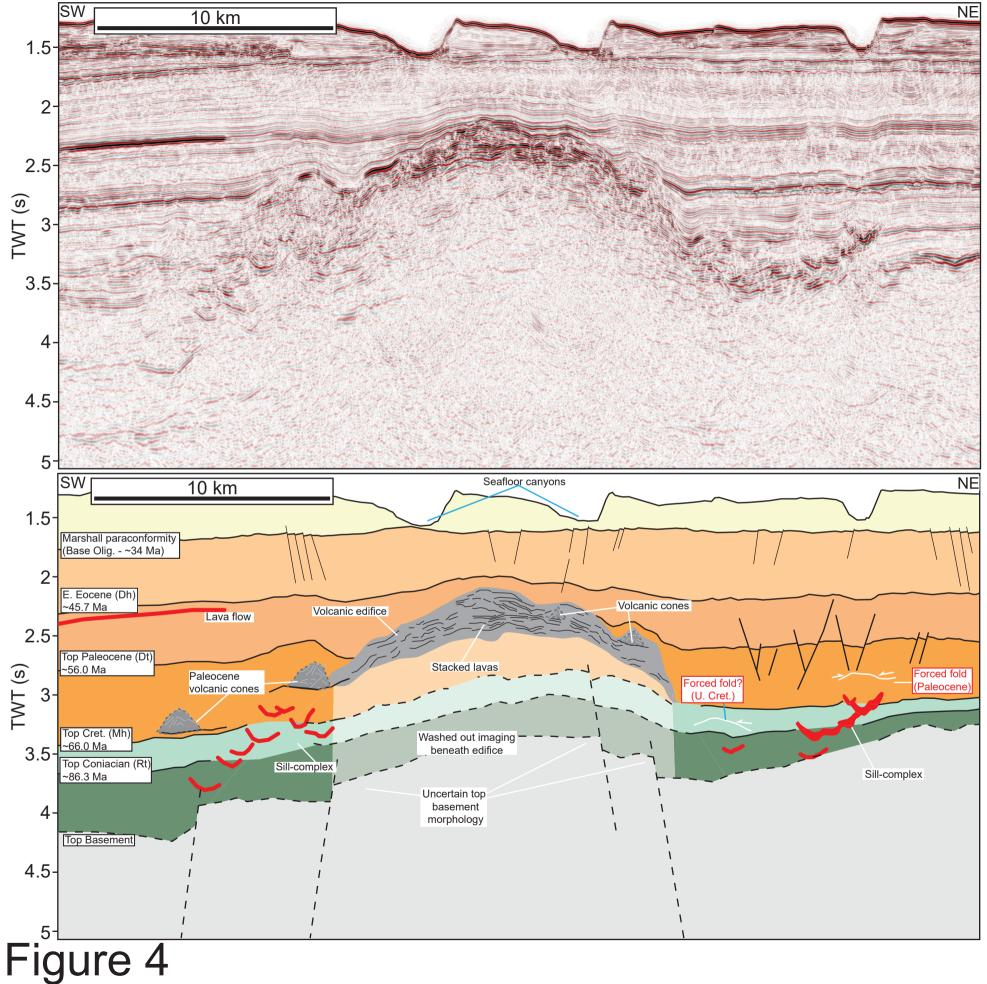
- Timm, C., Hoernle, K., Werner, R., Hauff, F., den Bogaard, P.v., White, J., Mortimer, N.,
- Garbe-Schönberg, D., 2010. Temporal and geochemical evolution of the Cenozoic intraplate
- volcanism of Zealandia. Earth-Science Reviews 98, 38-64.
- 1070 Trude, J., Cartwright, J., Davies, R.J., Smallwood, J., 2003. New technique for dating igneous
- 1071 sills. Geology 31, 813-816.
- Tulloch, A., Mortimer, N., Ireland, T., Waight, T., Maas, R., Palin, M., Sahoo, T., Seebeck,
- H., Sagar, M., Barrier, A., Turnbull, R., 2019. Reconnaissance basement geology and
- tectonics of South Zealandia. Tectonics 0.
- 1075 Uruski, C., 2015. The contribution of offshore seismic data to understanding the evolution of
- the New Zealand continent. Geol Soc Spec Publ 413, 35-51.
- 1077 Uruski, C., Kennedy, C., Harrison, T., Maslen, G., Cook, R., Sutherland, R., Zhu, H., 2007.
- 1078 Petroleum potential of the Great South Basin, New Zealand—New seismic data improves
- imaging. The APPEA Journal 47, 145-161.
- 1080 Uruski, C.I., 2010. New Zealand's deepwater frontier. Marine and Petroleum Geology 27,
- 1081 2005-2026.
- Valentine, G.A., Hirano, N., 2010. Mechanisms of low-flux intraplate volcanic fields—Basin
- and Range (North America) and northwest Pacific Ocean. Geology 38, 55-58.
- Waight, T.E., Weaver, S.D., Maas, R., Eby, G.N., 1998. French Creek Granite and Hohonu
- Dyke Swarm, South Island, New Zealand: Late Cretaceous alkaline magmatism and the
- opening of the Tasman Sea. Australian Journal of Earth Sciences 45, 823-835.
- Walker, F., Schofield, N., Millett, J., Jolley, D., Hole, M., Stewart, M., 2019. Paleogene
- volcanic rocks in the northern Faroe-Shetland Basin and Møre Marginal High: Understanding
- lava field stratigraphy. Geological Society, London, Special Publications 495, SP495-2019-
- 1090 2013.
- Wall, M., Cartwright, J., Davies, R., McGrandle, A., 2010. 3D seismic imaging of a Tertiary
- Dyke Swarm in the Southern North Sea, UK. Basin Res 22, 181-194.
- 1093 Widess, M.B., 1973. How thin is a thin bed? Geophysics 38, 1176-1180.
- Wilson, C., Houghton, B., McWilliams, M., Lanphere, M., Weaver, S., Briggs, R., 1995.
- Volcanic and structural evolution of Taupo Volcanic Zone, New Zealand: a review. Journal
- of volcanology and geothermal research 68, 1-28.
- 1097 Woodward, D., Hatherton, T., 1975. Magnetic anomalies over southern New Zealand. New
- Zealand journal of geology and geophysics 18, 65-82.

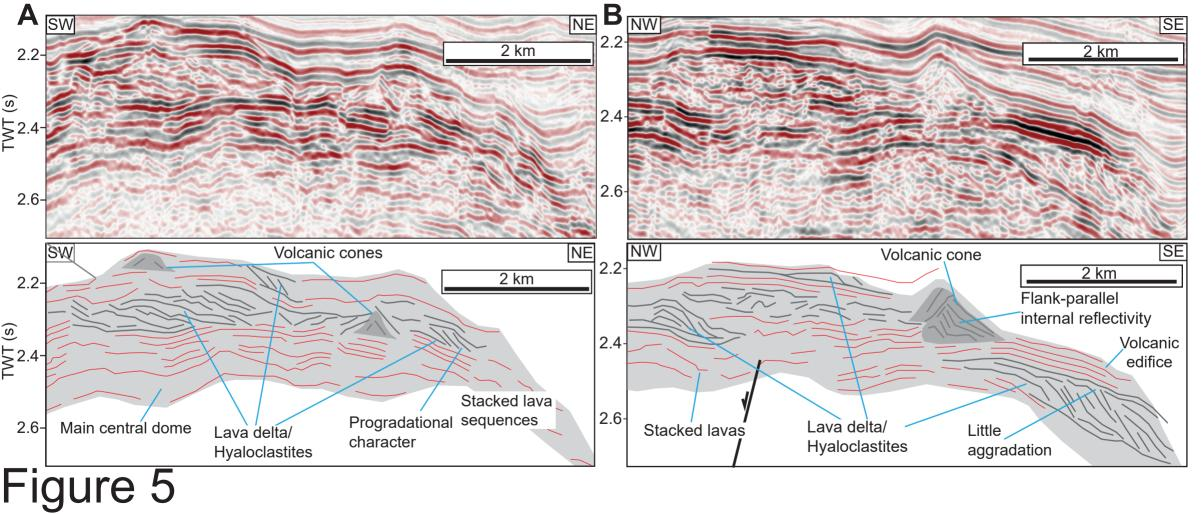
- Wright, K.A., Davies, R.J., Jerram, D.A., Morris, J., Fletcher, R., 2012. Application of
- seismic and sequence stratigraphic concepts to a lava-fed delta system in the Faroe-Shetland
- 1101 Basin, UK and Faroes. Basin Res 24, 91-106.
- Wright, N.M., Seton, M., Williams, S.E., Müller, R.D., 2016. The Late Cretaceous to recent
- tectonic history of the Pacific Ocean basin. Earth-Science Reviews 154, 138-173.
- 1104 Wu, L., Mei, L., Paton, D.A., Guo, P., Liu, Y., Luo, J., Wang, D., Li, M., Zhang, P., Wen, H.,
- 2018. Deciphering the origin of the Cenozoic intracontinental rifting and volcanism in eastern
- 1106 China using integrated evidence from the Jianghan Basin. Gondwana Research 64, 67-83.
- Zhao, F., Wu, S., Sun, Q., Huuse, M., Li, W., Wang, Z., 2014. Submarine volcanic mounds in
- the Pearl River Mouth Basin, northern South China Sea. Marine Geology 355, 162-172.
- 1109











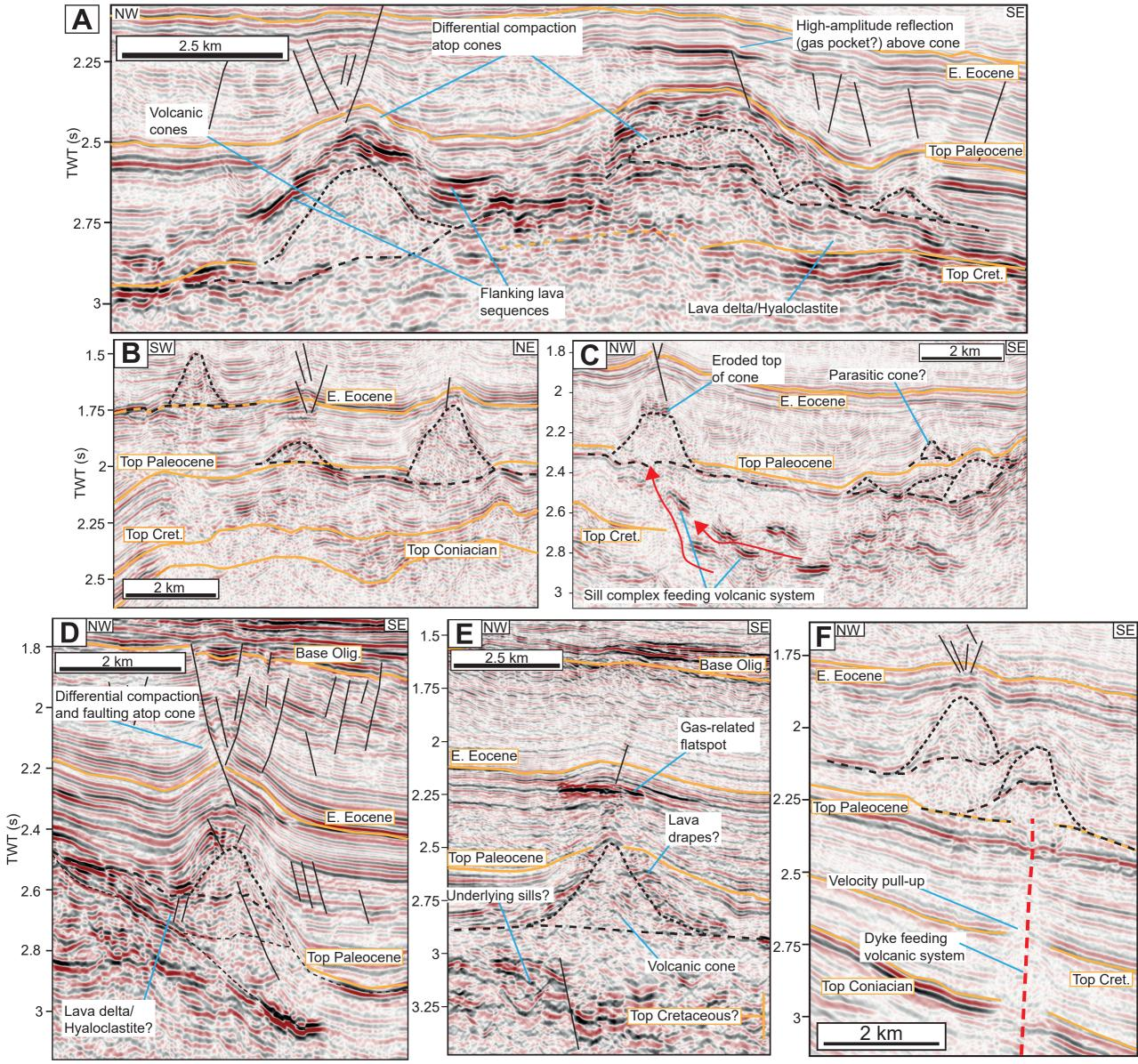


Figure 6

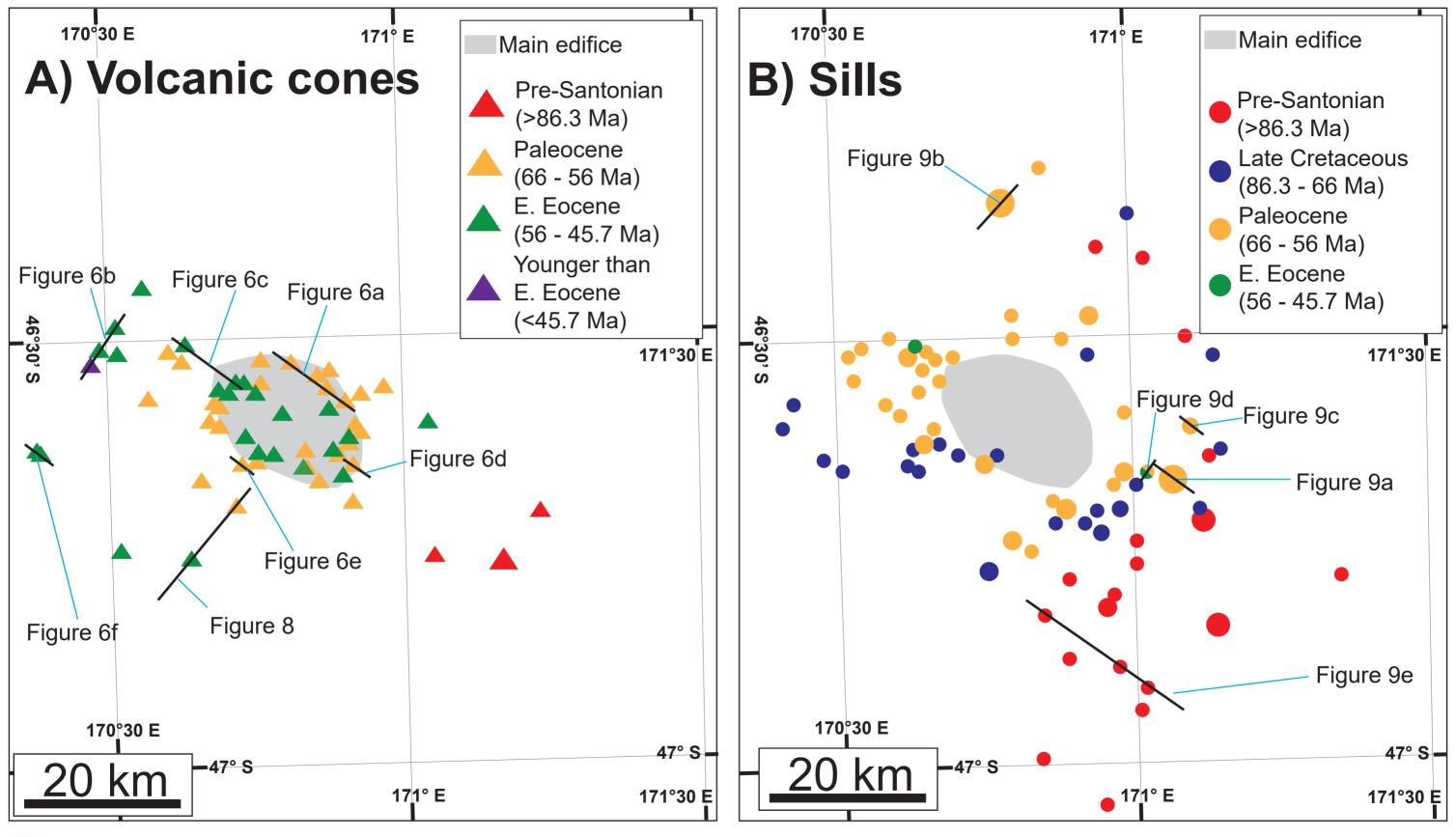
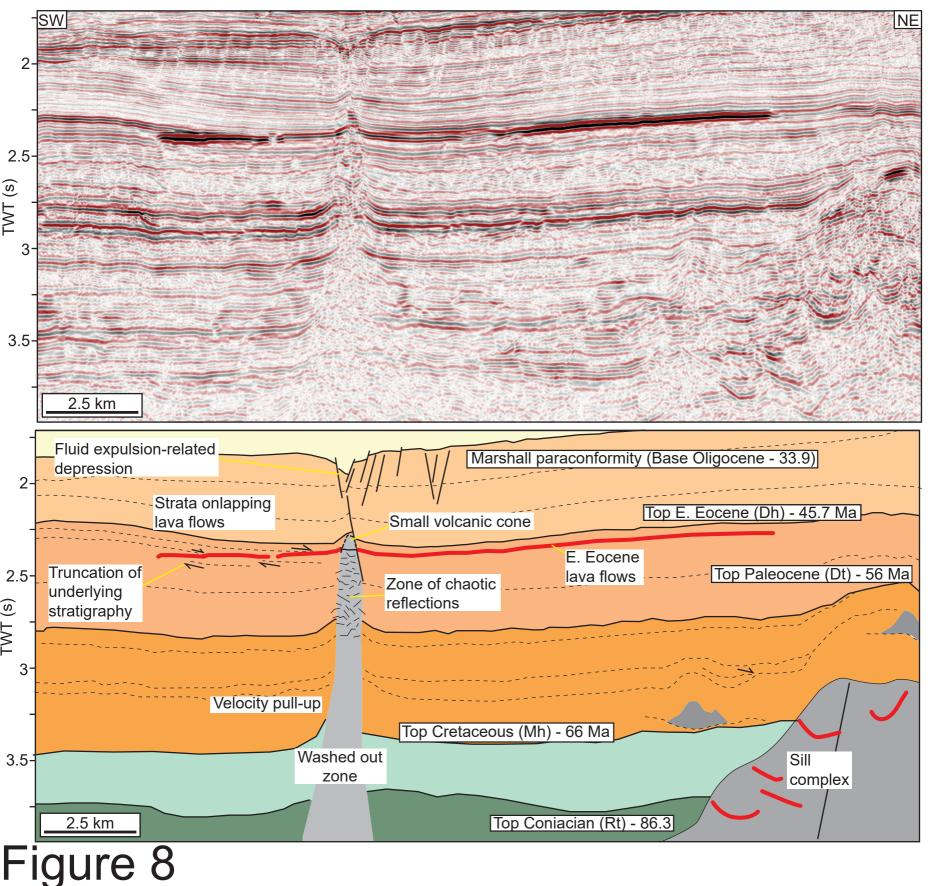


Figure 7



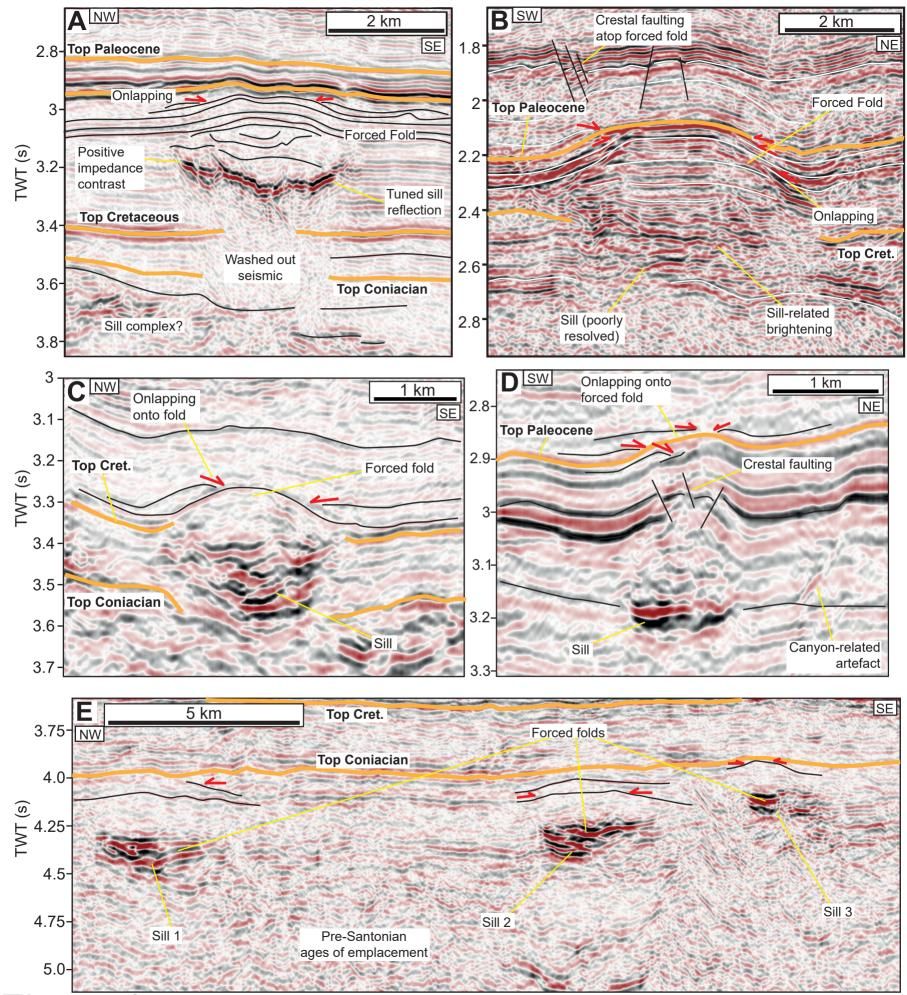
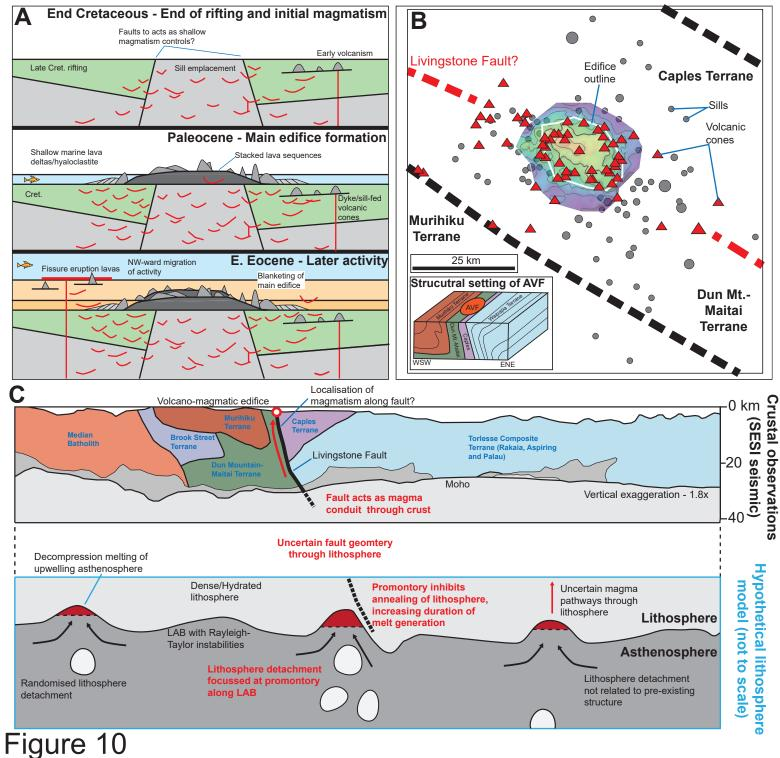
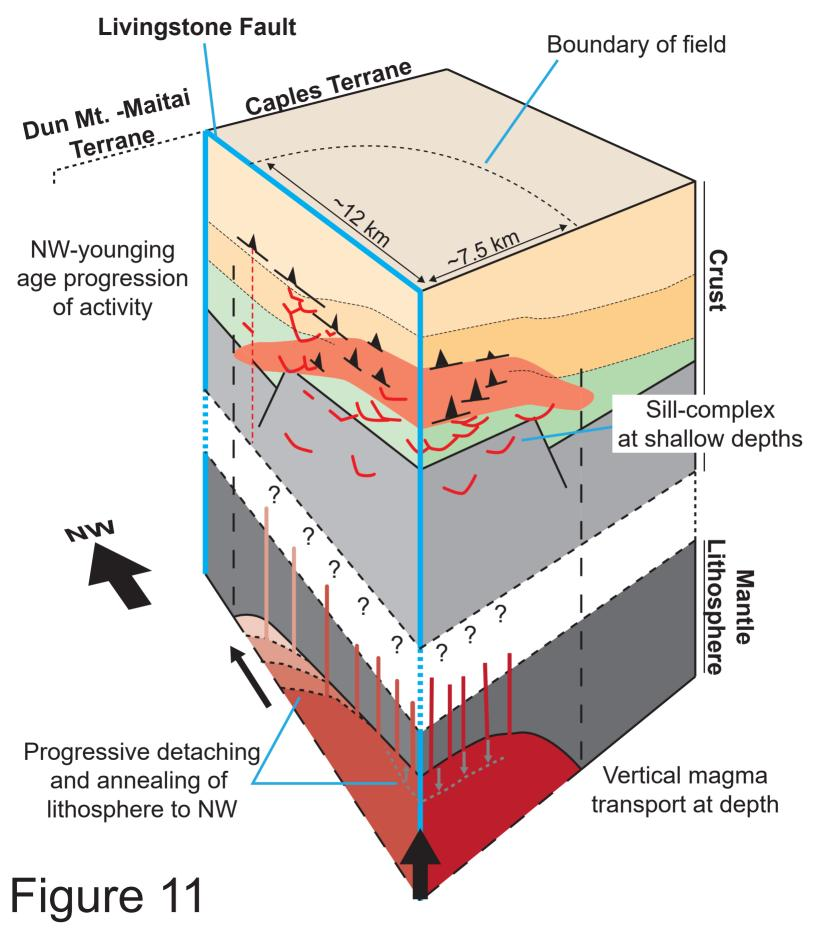
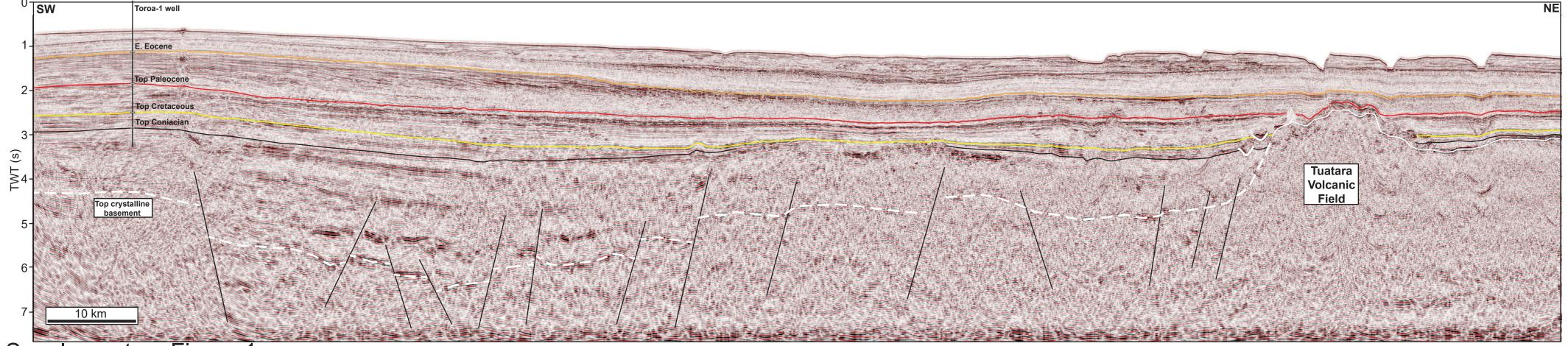


Figure 9







Supplementary Figure 1