- 1 This manuscript is a preprint and has been submitted to Basin Research.
- 2 This manuscript has not yet undergone peer-review and subsequent versions of the manuscript may
- 3 have different content. We welcome feedback and invite you to contact any of the authors directly to
- 4 comment on the manuscript

5 Leaky salt: pipe trails record the history of cross-evaporite fluid escape in the

6 northern Levant Basin, Eastern Mediterranean

- Davide Oppoa*, Sian Evansb, David Iacopinic, SM Mainul Kabird, Vittorio Masellie, Christopher A-L. Jacksonb
- 8 a Sedimentary Basins Research Group, School of Geosciences, University of Louisiana at Lafayette,
- 9 Lafayette, USA
- 10 b Basins Research Group (BRG), Department of Earth Science & Engineering, Imperial College, London, UK
- 11 ° Dipartimento di Scienze della Terra, dell'Ambiente e delle Risorse (DiSTAR), Universita di Napoli Federico
- 12 II, Napoli, Italy
- d School of Geosciences, University of Aberdeen, Aberdeen, UK
- ^e Department of Earth and Environmental Sciences, Life Sciences Centre, Dalhousie University, Halifax,
- 15 Nova Scotia, Canada
- *Corresponding author: <u>davide.oppo@louisiana.edu</u>

17

35

18 Keywords

- 19 Fluid escape; Overpressure; Fluid pipe; Cross-evaporite escape; Salt leakage; Focused fluid flow; Eastern
- 20 Mediterranean

21 Abstract

- Despite salt being regarded as an extremely efficient, low-permeability hydraulic seal, an increasing number of cross-evaporite fluid escape features have been documented in salt-bearing sedimentary
- basins. Because of this, it is clear that our understanding of how thick salt deposits impact fluid flow in
- 25 sedimentary basins is incomplete. We here examine the causes and evolution of cross-evaporite fluid
- 26 escape in the northern Levant Basin, Eastern Mediterranean. High-quality 3D seismic data offshore
- 27 Lebanon image hundreds of supra-salt fluid escape pipes distributed widely along the margin. The pipes
- consistently originate at the crest of prominent sub-salt anticlines, where overlying salt is relatively thin.
- 29 The fact the pipes crosscut the salt suggests this hydrofractured permitting focused fluid flow. Sequential
- 30 pipes from unique emission points are organized along trails that are several kilometers long, and which
- 31 are progressively deformed due to basinward gravity gliding of salt and its overburden. Correlation of
- 32 pipes in 12 trails suggests margin-wide fluid escape started in the Late Pliocene/Early Pleistocene,
- coincident with a major phase of uplift of the Levant margin. We interpret that the consequent transfer
- 34 of overpressure from the central basin area, in addition to gas exsolution from hydrocarbons already
 - trapped in sub-salt anticlines, triggered seal failure and cross-evaporite fluid flow. We infer that other

causes of fluid escape in the Eastern Mediterranean, such as subsurface pressure changes driven by sealevel variations and salt deposition associated with the Messinian Salinity Crisis, played only a minor role in triggering cross-evaporite fluid flow in the northern Levant Basin. Further phases of fluid escape are unique to each anticline and cannot be easily correlated across the margin. Therefore, despite a common initial cause, long-term fluid escape proceeded according to structure-specific characteristics, such as local dynamics of fluid migration and anticline geometry. Our work shows that the mechanisms triggering cross-evaporite fluid flow in salt basins vary in time and space.

1. Introduction

The important role of salt in controlling fluid migration and accumulation has been described in various basins worldwide. In particular, salt act as seals for hydrocarbon reservoirs and CO₂ storage sites (Selley & Sonnenberg, 2015; Warren, 2016). Salt commonly form excellent membrane and hydraulic seals because of extremely low permeability (Warren, 2016), potentially allowing volumetrically significant, sub-salt fluid and gas accumulations (e.g. Esestime et al., 2016). However, recent research show that salt is not a perfect seal (Warren, 2017). Tectonic evolution (e.g. basin uplift, thick-skinned faulting, halokinesis), excessive overpressure, and interaction with pore fluids can reduce or completely destroy the sealing capacity of salt (Davison, 2009; Schoenherr et al., 2007; Warren, 2017). This disruption can permit cross-evaporite fluid escape, which remain poorly understood in the history of a salt basin not yet influenced by mature halokinesis.

The Eastern Mediterranean is a prominent salt basin showing widespread fluid escape that started during the Messinian and continues today (e.g. C. Bertoni et al., 2017; Eruteya et al., 2015). During the Messinian Salinity Crisis (MSC) the isolation of the Mediterranean Sea from the Atlantic Ocean led to the relatively rapid deposition of a thick, halite-dominated evaporite sequence (Roveri et al., 2016). The Messinian salt reaches a thickness of c. 2 km over most of the deep water Eastern Mediterranean (Haq et al., 2020; Lofi et al., 2011) Thanks to the Messinian salt, various giant hydrocarbon fields occur in the underlying, subsalt sequences (Esestime et al., 2016; Gardosh & Tannenbaum, 2014; R. Ghalayini et al., 2018). However, the seal is not perfect. Despite the fact that most fluid escape features occur and appear to originate within supra-salt sedimentary sequences, numerous cross-evaporitic features are observed (C. Bertoni et al., 2017; C Kirkham et al., 2017). The wide range of fluid escape features, a kilometers-thick relatively undeformed salt sheet, and the known basin deformation history make the Eastern Mediterranean the

perfect case study to investigate cross-evaporite fluid escape, from which we can develop models that can be applied worldwide.

Thin-skinned normal faults, evaporite dissolution by undersaturated fluids, and overpressure-related hydrofracturing are the main processes hypothesized to drive fluid escape in the Eastern Mediterranean (C. Bertoni et al., 2017). The most effective and widespread of these processes is overpressure-related hydrofracturing. The causes for overpressure formation vary (Swarbrick & Osborne, 1998), and within the Eastern Mediterranean several different mechanism are proposed. For example, the rapid deposition of thick, pelitic successions in the Nile deep sea fan led to compactional disequilibrium during burial and to the generation of hydrocarbons (Al-Balushi et al., 2016). The resulting supra-lithostatic overpressure led to the development of a large mud volcano province (C Kirkham et al., 2017). The tectonic stress associated with the growth of the Syrian Arc contributed to overpressure generation and drove fluid escape in the Latakia and Cyprus basins, with the formation of intrusive sedimentary bodies and pockmarks (C. Bertoni et al., 2017; Hübscher et al., 2009). Three events associated with the MSC are commonly identified as the main causes of overpressure generation in the Eastern Mediterranean basin: 1) rapid water unloading and pressure release during the initial stages of the MSC, 2) rapid deposition of the thick Messinian evaporite, and 3) water loading during the sea-level rise at the end of the MSC (Claudia Bertoni & Cartwright, 2015). The juxtaposition of these events during a relatively short period of time during the MSC (~5.96 to ~5.33 Ma) (Roveri et al., 2016) profoundly altered the subsurface pressure regime in the Eastern Mediterranean, creating multiple phases of overpressure generation and release.

Fluid escape systems can be regionally active on a multi-million-year time scale (Capozzi et al., 2017; Maestrelli et al., 2017). However, reconstructing the timing and evolution of repeated fluid expulsion events expressed in seismic reflection data can be challenging because of they may overlap in time and space, and thus not be represented by discrete features. In the northern Levant Basin, distinct fluid expulsion events from common leakage points formed cross-evaporite fluid escape pipes (sensu J. Cartwright & Santamarina, 2015). The fluid escape pipes are clearly preserved in the stratigraphic record due to the coeval and still-active Messinian salt tectonics. Salt-detached gravity gliding of the overburden progressively translates the pipe away from the original emission point and towards the deeper basin. This process deforms the intra-salt portion of fluid escape pipes from an initially vertical to an arcuate geometry, in accordance with a dominantly Couette-type salt flow regime (J. Cartwright et al., 2018). The basinward displacement of the overburden crosscut by the pipes allows the translation of an unaltered sediment pile above the emission point, which is able to record new fluid escape events. This means that

successive fluid escape events from various unique leakage points form trails of deformed pipes and overlying pockmarks. The described fluid escape process has been first observed in the deep-water Levant Basin by Cartwright et al. (2018), and later by Kirkham et al (2019). The authors studied five pipe trails to infer the kinematics of the Messinian salt layer in this region. The causes, significance, and implications of the pipe trails have never been analyzed in detail. To date, no similar examples are documented in other sedimentary basins worldwide.

Despite a wealth of research during the last few decades, the processes driving overpressure buildup and fluid escape through thick evaporite units are still poorly understood. To fully understand the limits of salt as sealing unit, it is fundamental to evaluate the mechanisms governing cross-evaporite fluid escape. In addition, fluid escape features can record key geological events during the evolution of sedimentary basins, such as regional tectonics and base-level changes. By understanding the fluid escape history, we can obtain fundamental information to reconstruct fluid generation and migration in rapidly deforming systems, such as those typified by salt basins.

The exceptional pipe trails in the northern Levant Basin hold important, high-resolution information on the processes regulating fluid escape establishment, duration, and cyclicity in the period following the deposition of a thick evaporite unit along a continental margin. We use high-quality 3D seismic reflection data from offshore Lebanon (Fig. 1) to illustrate the causes and history of cross-evaporite fluid escape in this region of the Eastern Mediterranean. We analyze the distribution and spacing of the fluid escape pipes within twelve trails to reconstruct the history of fluid migration, charge, and expulsion. In doing so, we demonstrate that basin-scale tectonic events, rather than events explicitly associated with the MSC itself, are responsible for cross-evaporite fluid escape in this area of a relatively undeformed salt giant.

2. Geological setting

The Levant Basin mainly formed during multiphase rifting linked to the opening of Neotethys Ocean during the Permo-Triassic and Jurassic (Nader et al., 2018). Since the Late Cretaceous, this region has been shaped by the collision of the African and Eurasian plates, with the former being subducted beneath the latter. Plate collision led to the formation of the Latakia Ridge as part of the Cyprus Arc System (Robertson et al., 1996). The northern Levant Basin, the focus of this study, formed during the Oligocene within the overall compressive regime (Steinberg et al., 2011). Compression led to folding and thrusting along the basin eastern margin, leading to the generation of NE-trending anticlines that deformed the Oligo-

Miocene sedimentary units prior to, or at the onset of, the Messinian Salinity Crisis (MSC) (Ramadan Ghalayini et al., 2014; Hawie et al., 2013). The lack of visible deformation of the post-Messinian overburden, possibly because of the accommodation of anticline amplification within the salt, makes it difficult to confidently demonstrate post-Messinian growth of the subsalt anticlines (Ramadan Ghalayini et al., 2014). The Saida-Tyr platform represents the boundary between the northern and southern Levant Basin, and forms the southern limit of the study area. The northern boundary of the Saida-Tyr platform is represented by the Saida fault, an Early Mesozoic normal fault that was reactivated under dextral transpression during the Late Miocene (R. Ghalayini et al., 2018; Ramadan Ghalayini et al., 2014). This reactivation deformed the Tertiary sedimentary units, generating several anticlines bordering the northwestern flank of the Saida-Tyr platform. Tectonic activity in the northern area of the basin during the Late Miocene-Pliocene also reactivated the Latakia Ridge under sinistral transpression (Hall et al., 2005), promoting the growth of thrust-related folds on its southeastern side. A fundamental tectonic event started at the end of the Messinian when activity on the Levant Fracture System, onshore Lebanon and Israel gradually uplifted the eastern margin of Levant Basin (Gvirtzman et al., 2013). The rate of uplift was not constant, with higher rates occurring during the Late Miocene-Pliocene (R. Ghalayini et al., 2018) and Late Pleistocene (Matmon et al., 1999).

127

128

129

130

131

132

133

134

135

136

137

138

139

140

141

142

143

144

145

146

147

148

149

150

151

152

153

154

155

156

157

158

The lack of well data in the northern Levant Basin prevents the exact calibration of the basin-fill stratigraphy; age constraints are instead inferred by correlation with units preserved onshore Lebanon and the southern Levant Basin (Gvirtzman et al., 2013; Hawie et al., 2013; Meilijson et al., 2019). Mesozoic deposits, formed by deep-water carbonates and siliciclastic, are thought to be overlaid by a >7 km-thick Cenozoic succession (R. Ghalayini et al., 2018). Undercompacted Paleogene shales pass upwards into Oligo-Miocene siliciclastic sediment, sourced from the proto-Nile delta and by the erosion of the uplifting Levant basin margins (R. Ghalayini et al., 2018). During the MSC, an up to c. 2 km-thick evaporitedominated succession was deposited in most of the Levant Basin. Following this, a brief phase of evaporite fluvial reworking deposited the Nahr Menashe Unit in the northern Levant Basin (Kabir et al., 2019), which subsequently experienced fluvial incision and deposition (Madof et al., 2019). Marine flooding of the basin at the end of MSC and the renewed siliciclastic influx deposited a Plio-Pleistocene succession that, within the study area, is thought to be composed of hemipelagic and pelagic sediment (Hawie et al., 2013). Uplift and associated tilting of the eastern basin margin, as well as differential loading, led to gravity-driven salt tectonics that resulted in salt flow towards the deep basin (Allen et al., 2016; J. A. Cartwright & Jackson, 2008; Gvirtzman et al., 2013). Salt movement resulted in three kinematically-linked domains that trend broadly parallel to the basin margin: 1) an updip extensional domain, characterized by margin-parallel

growth faults; 2) a central translational domain, characterized by limited deformation of the overburden, but intense intra-salt deformation; 3) a downdip contractional domain, containing widespread thrusting and folding of both the salt and overburden (Allen et al., 2016; J. A. Cartwright & Jackson, 2008).

The petroleum system offshore Lebanon is still under-explored and thus poorly understood. However, direct hydrocarbon indicators and stratigraphic correlation with nearby areas point to a potentially prolific basin. Many possible source rocks spanning from the Permian/Triassic to the Miocene are identified in various areas of the basin (R. Ghalayini et al., 2018). Thermogenic hydrocarbon generation has been active since the Late Cretaceous in the deeper basin and Latakia Ridge (Bou Daher et al., 2016), whereas biogenic methane generation started in the Miocene across the Lebanese offshore. Biogenic methane generation still occurs in the upper part of the sub-salt Miocene sediments along the basin margins and in the shallower units on the Latakia Ridge (R. Ghalayini et al., 2018). The reservoir units are composed of Oligo-Miocene deep-water sandstones deformed in Syrian Arc-related structural traps. The most notable traps are NE-trending, Oligo-Miocene anticlines and Early Miocene fault blocks (R. Ghalayini et al., 2018). The main seals in the Levant Basin comprise fine-grained sediments interbedded within the Oligo-Miocene reservoirs and, ultimately, the thick Messinian salt (R. Ghalayini et al., 2018).

3. Material and Methods

The seismic data used for this study are a post-stack time migrated 3D multi-channel seismic reflection survey (MC3D LEB MegaSurvey Plus) acquired by PGS between 2006 and 2013. The seismic survey covers ~10,000 km² offshore Lebanon in water depths between 200 and 1900 m (Fig. 1). The data are near-zero phase at the seafloor reflection and are displayed here with SEG negative polarity; i.e. a downward increase in acoustic impedance is represented by a trough (red color) and termed a "hard kick", whereas a peak (black color) represents a downward decrease in acoustic impedance and is termed a "soft kick" (A. R. Brown, 2001).

Bin dimensions were 25 x 25 m during data processing. The dominant frequencies of the seismic data are 50 Hz in the post-salt overburden, 25 Hz in the Messinian salt, and 17 Hz in the sub-salt units. Average P-wave velocities for these intervals (2,000 m/s, 4,200 m/s and 3,000 m/s, respectively) are derived using information from exploration wells in the southern Levant Basin (Feng et al., 2016; Gardosh & Tannenbaum, 2014) and proprietary data processing reports provided by PGS Geophysical AS. Based on

these data, the estimated vertical resolution of the post-evaporite, Messinian Evaporite, and preevaporite units, calculated as a quarter of the dominant wavelength, are 10, 42 and 44 m, respectively.

We used the seismic data to map the top (TS), base salt (BS), and key horizons in the overburden (e.g. the 1.8 Ma reflection, see Section 5). Post-stack seismic attributes, including Variance (Chopra & Marfurt, 2007) and Root Mean Square (RMS) amplitude, were calculated (Barnes, 2016). Variance was used to highlight fluid escape features and structural discontinuities (i.e. faults). RMS was calculated to image anomalous amplitudes inferred to be driven by variations in pore fluid and/or gas (herein termed 'fluid' to include pore water, gas, and liquid hydrocarbon), and/or variations in the degree of cementation. Amplitude anomalies are qualitatively defined as zones where the amplitude of reflections is distinctly higher than the average value of nearby areas, whereas Vertical Anomaly Clusters (VAC) are defined as a vertical region of amplitude anomalies inferred to be genetically linked by fluid migration processes (Foschi et al., 2014).

4. Results

4.1. Seismic expression of fluid escape features

In the northern Levant Basin, we classified 325 vertical seismic data anomalies as fluid escape pipes according to well-established recognition criteria (J. Cartwright & Santamarina, 2015; Moss & Cartwright, 2010). The fluid escape pipes (herein termed 'pipes') are narrow vertical areas of locally disrupted and/or attenuated seismic reflections (Fig. 2). These areas are roughly circular area in planform, varying from near-seismic resolution (c. 25-50 m) to c. 255 m in diameter. Pipes taper either upwards or downwards, or maintain their diameter over their visible depth range (Fig. 2). The pipe root zone is frequently difficult to image because of the seismic signal degradation beneath the thick evaporite units, as well as the depth at which the root zone lies. Nevertheless, we recognized that all pipes originate within the sub-salt units, and no examples are present solely within the post-salt overburden. The upper terminus of the pipes is either a pockmark or a small mud volcano, indicating the present or past expulsion of fluid and sediment at the seafloor (Fig. 2).

The pipes are either linear or arcuate in section. Linear pipes connect vertically aligned root and terminus. Recent pipes are typically linear and are capped by pockmarks or mud volcanoes at or near the present-day seafloor (e.g. Fig. 3b, 4). Arcuate pipes are gently dipping at their roots near base-salt, increasing in dip upwards to top salt. Above the salt, arcuate pipes are undeformed and vertical (Fig. 3). These two

geometries also have a different seismic response within the evaporite unit. The vertical pipes are in agreement with the general model (i.e. disrupted and attenuated signal) whereas the deformed portion of the pipes are characterized by a narrow, linear, high-amplitude reflection with a soft-kick response (Fig. 5) (see also Kirkham et al., 2019). Interpreting the pipes' internal geometry can pose significant challenges. The presence of fluids and/or the similarity between the pipe diameter and the seismic data resolution may generate seismic imaging artifacts (A. Brown, 2011). The narrower pipes seldom show recognizable internal geometries and appear as vertical zones of dimmed seismic signal with occasional inverted polarity (Fig. 2). In contrast, the larger pipes (diameter >100 m) have internal characteristics that commonly relate to the type of upper terminus. More specifically, when either a paleo- or present-day pockmark occurs, the internal reflections are either concave-downward, or disrupted and chaotic (Fig. 2). When the upper terminus is a mud volcano, and the pipe is thus inferred to be associated with significant sediment remobilization, the pipe internal reflections have convex-upward geometries, which may become chaotic and concave upwards (Fig. 2).

The pipes in Fig. 6 show the variation in terminus style moving landwards. The terminus of the first pipe has a mounded morphology defined by a hard kick with an amplitude anomaly on top (Figs. 6b, 7). This mound is onlapped by overlying reflection and the first 68 ms TWT of the overlying succession are deflected upwards (Fig. 7). The base of the mounded feature is a soft kick that lies on the onlap surface of a ramp syncline basin (RSB; see Section 4.2 for details). These characteristics support the hypothesis that the mounded feature is real and not a seismic artifact, and that it likely formed positive relief on the paleoseafloor. The basal reflection of the mounded feature is concave downward at the top of the underlying pipe. The internal geometries of the mounded feature are difficult to determine because of the seismic resolution, but they appear to be discordant with the overlying, relatively flat-lying, onlapping reflections. Comparable geometries and reflection polarities have been documented in buried mud volcanoes (e.g. Hansen et al., 2005). Moving further landwards still, the pipe terminus appears transitioning from mud volcano to buried pockmark (Fig. 6d), a relationship clearly imaged in Fig. 6e. The last pipe forms a pockmark on the present-day seafloor, recording relatively recent seepage of fluids (Fig. 6f).

4.2. Basin-scale distribution and salt-tectonic context of fluid escape features

In the northern Levant Basin, fluid escape mainly occurs along the eastern margin of the salt translational domain, where most of the pipes fall into one of 12 trails (Pipe Trails, PT1-12; Fig. 8). We define a trail as

a series of roughly aligned pipes that lie within a 250 m belt defining the central trail trend (see inset in Fig. 8). The trails are c. 2.3 to 12 km long when measured from the inferred fluid leakage point, which is consistently associated with one of the NE-trending, sub-salt anticlines. The pipe trails trend approximately NW, broadly parallel to regionally extensive sub-salt faults (Fig. 8). These Miocene normal faults seldom extend upwards into the salt (R. Ghalayini et al., 2018). Despite similar trends, we do not observe a direct connection between the pipe roots and the faults. This observation is supported by trails PT2 and PT3, which have an overall different trend respect to the faults (Fig. 8). One additional small trail occurs within the salt contractional domain of the basin outside the seismic data analyzed in this study (Fig. 8, Oceanus structure) (J. Cartwright et al., 2018).

All pipe trails are associated with RSBs (e.g. Fig. 3). RSBs form in response to the down-dip translation of the overburden across a detachment ramp, with the concomitant creation of accommodation at sediment onlap onto the RSB hinge (Jackson & Hudec, 2005; Pichel et al., 2018). Continuous translation leads to the downward rotation of the older syn-kinematic onlaps, which transform into pseudo-downlaps and define pseudo-clinoforms (Jackson & Hudec, 2005; Pichel et al., 2018). Consequently, the diachronous surface formed by the onlaps represents a continuum of paleo-depocenters and records the history of salt and overburden movement (S. L. Evans & Jackson, 2019). After vertical forming above the sub-salt anticlines, the pipes are translated into the RSB depocenter and progressively buried. The pipes therefore terminate upwards at an onlap surface defining the base of the coeval RSBs (e.g. Fig. 3). This means that the age of each pipe in the trail can be approximated by the age of the corresponding intra-RSB stratigraphic surface. In each pipe trail, the pipe culminations (i.e. pockmarks or mud volcano) occur within progressively younger sediments updip toward their source anticlines. The pipe positioned furthest basinward represents the first (i.e. the oldest) cross-evaporite fluid migration event of the trail, whereas the pipe closest to the anticline, occasionally forming a present-day pockmark, is the youngest (J. Cartwright et al., 2018; Chris Kirkham et al., 2019).

Not all pipes are organized in trails. An exceptional cluster of pipes occurs SE of the Latakia Ridge. Here, c. 50 pipes propagate from the culmination of a sub-salt thrust anticline where the evaporite cover is absent and a primary weld (sensu Wagner & Jackson, 2011) occurs (Fig. 9). The pipes crosscut the Plio-Quaternary overburden, occasionally reaching the seafloor and forming several pockmarks (Fig. 10). The pockmarks are confined within a 2.5 x 4.7 km, up to 60 m deep depressed area directly overlying the fluid escape zone. A mounded feature occurs in the depressed area and shows a central elongated depression on its southern side (Fig. 10a).

4.3. Distribution of pipes within trails

For every trail we measured the distance of each pipe from its leakage point (Fig. 11b) and plotted it against relative time intervals (T1 to T11), derived by our regional correlation of intra-RSB units (Fig. 11c; see also Evans et al. 2020). We observed that the pipes have a first-order distribution, in which a small but well-defined cluster of closely spaced (<1 km) pipes, or a single pipe, is separated from younger features by a c. 1 km gap. These younger pipes are more widely dispersed along the trail length, occasionally forming individual clusters separated by small gaps.

In addition to this distribution, which correlates the inferred trend of fluid emission among anticlines at the basin scale, more unique, somewhat second-order cycles of pipe spacing and formation are observed within each trail. For example, PT2 shows long quiescence intervals between periods of intense pipe formation. Similar cycles of higher and lower frequency of fluid escape occur in all trails. PT6 shows a clear decrease of pipe frequency towards more recent times; this trend is also observed in PTs 4, 5, and 9. An end member is PT 7, which shows only an initial group of pipes and a complete lack of more recent activity.

4.4. Amplitude anomalies and lateral fluid diffusion

The fluid pipes are frequently associated with single or multiple reflections showing increased amplitude with respect to the host unit (herein termed amplitude anomalies). The occurrence of amplitude anomalies in areas of fluid migration and escape has been widely documented and is interpreted as an accumulation of either gas-rich fluids, or hydrocarbon-mediated precipitation of authigenic minerals, depending on their soft or hard kick seismic character, respectively (e.g. Gay et al., 2007; Oppo & Hovland, 2019). In this study, given all the amplitude anomalies associated with fluid pipes are soft kicks (e.g. Fig. 6), we infer they reflect higher (gas-rich) fluid saturation. Most likely, the fluids migrating through the pipes are connate water and methane gas, as documented in many examples worldwide (e.g. J. Cartwright & Santamarina, 2015).

The amplitude anomalies are commonly within, and in proximity of, the pipes (Fig. 6), or at their upper terminus (Fig. 4). Amplitude anomalies only occur in the post-salt sedimentary succession. The anomalies extend laterally from the pipes up to c. 1 km and either have sharp amplitude cutoffs at their edges or progressively reduce in amplitude. At the edge of the amplitude anomalies, the lack of evident

discontinuities or likely lithology change shows that the anomalies are a fluid-related seismic response. The amplitude anomalies are concordant with the host stratification, indicating fluid diffused laterally along sedimentary strata defined by enhanced permeability (Fig. 6). Occasionally, amplitude anomalies originate from minor normal faults overlying the interval affected by the pipes (e.g. Fig. 3). These faults, which formed after the deactivation of the pipes by likely draining residual fluids from the pipes, represent local high-permeability pathways in an otherwise sealing, fine-grained sedimentary succession.

We classify subvertical groups of amplitude anomalies as vertical anomaly clusters (VAC) following the definition by Foschi et al. (2014). VACs are observed offshore Lebanon within anticlines associated with RSBs (Fig. 6), within contourite-like deposits (Fig. 12), and around the pipe cluster at Latakia Ridge (Fig. 10). A VAC develops from the post-salt portion of a mud volcano feeder pipe and extends up-dip towards the culmination of a small contourite-like deposit (Fig. 12). An RMS amplitude map shows a direct connection between the mud volcano feeder pipe and the VAC, thus evidencing that cross-evaporite pipes can promote extensive lateral migration, and possible accumulation, through carrier beds in the post-salt overburden.

The Latakia Ridge pipe cluster is associated with the largest VAC in the dataset (Fig. 10). A complex VAC extends laterally from the pipes along the anticline axis for a total length of c. 10 km. The anomaly cluster has a maximum thickness of c. 200 ms in the northeastern half, and tapers to only two reflections on its SW side. Whereas the NE portion of the VAC is well-defined, the SW sector is dissected by numerous normal faults that offset the anomalies. A basal anomaly delimits the lower edge of the VAC, whereas its upper limit is more fragmented (Fig. 10d). A flat soft kick anomaly delineates the upper VAC in the pipes area and transitions laterally to reflections apparently dipping NE; this anomaly has a very limited lateral extension in the NW-SE direction and its origin remains unclear. The flatness rapidly disappears moving laterally (Fig. 9), with this feature not thought to be a bottom simulating reflection (BSR) given its geometry is independent from that of seafloor. The possibility of it being a hydrocarbon-generated flat spot is excluded because its soft kick character.

5. Discussion

The 325 mapped fluid escape pipes provide an exceptional record of fluid escape history in the northern Levant Basin. The organization of these pipes into trails records various phases of cross-evaporite fluid escape starting in the Late Pliocene/Early Pleistocene. We analyze trail lengths and pipe distributions to

reconstruct the processes that triggered and sustain fluid escape in the basin. The seismic reflection dated 1.8 Ma by Kirkham et al.(2019) in the southern study area provides the only absolute time marker, and we can identify only relative time intervals using this datum as a reference point.

5.1. Mechanisms of cross-evaporite fluid escape in the northern Levant Basin

Fluid escape through evaporite seals is difficult because of the intrinsic salt properties, such as its ability to maintain seal integrity, to flow under stress, and to quickly re-anneal fractures (Warren, 2006). However, salt welding, faulting, salt dissolution, and overpressure/hydrofracturing can promote fluid escape (Warren, 2006). These factors occur in the Eastern Mediterranean thanks to the unique tectonostratigraphic development of its constituent sub-basins, generating a wide range of fluid escape features (C. Bertoni et al., 2017).

In the northern Levant Basin, the nearly simultaneous start of pipe formation and the main phase of salt movement (S. Evans et al., 2020) may suggest a causal connection between the two events. Despite the temporal coincidence, measured changes in rates of salt movement derived from RSBs do not directly correlate with pipe distribution within the trails (S. Evans et al., 2020); i.e. increases or decreases of salt gliding rate are not matched by increases or decreases of pipes spacing, respectively. This observation suggests that overpressure pulses and pipe formation are independent from salt tectonics. Additionally, during the initial stages of gliding the salt was quite thick and significant variations in the pressure regime within the underlying reservoirs is unlikely.

Normal faults do not contribute to cross-evaporite fluid escape in the northern Levant Basin. Such structures, which are related to thin-skinned, salt-detached extension, breach the salt seal and create vertical fluid migration pathways in the Cyprus Basin (Hübscher et al., 2009). However, along the northern Levant margin, thin-skinned structures detach within the top of and do not crosscut the evaporite layer. Instead, the fluid pipes are occasionally associated with smaller normal faults that develop within the post-salt sediments and rarely extend down into the salt (Figs. 4b, 6a). The location and characteristics of these faults suggest they formed by a combination of compaction of intra-RSB sediments and overburden folding during salt-detached translation. Amplitude anomalies and VACs show that the faults may favor fluid migration by weakening the overburden and connecting intervals with higher permeability, thus promoting both vertical and lateral fluid diffusion within the post-salt sediments. We conclude that fault-induced fluid migration within the overburden is a secondary process and is not responsible for pipe genesis.

A different scenario occurs at the Latakia pipe cluster, where E-W-striking normal faults dissect both the pre- and post-salt sedimentary units (Fig 10d). One fault system crosscuts the sub-salt sediments along the entire anticline, likely favoring vertical fluid migration from deeper units. Another fault system is mainly confined to the post-salt overburden to the SW of the pipe cluster. Here, the faults displace the present seafloor to define several grabens. Although the pipes disrupt the seismic signal and limit the interpretation of the post-salt interval geometries, the faults do not appear to extend into this area as no seafloor displacement occurs within the depression. Variance and RMS maps also do not show any evidence for subsurface faults (Fig. 10b-d). The faults vertically offset the amplitude anomalies originating from the pipe cluster. This suggests that the start of fluid escape, or at least the periods of lateral fluid diffusion, predates fault formation. Additionally, the sedimentary sequence and the seafloor in the graben area are barren of features related to vertical fluid migration, which are instead mostly confined within the depressed area. Based on these observations, we suggest that the Latakia supra-salt faults do not have a role in the fluid escape but may act as lateral barriers and/or baffles to fluid movement.

Salt dissolution favored cross-evaporite fluid migration in other areas of Eastern Mediterranean (e.g. C. Kirkham et al., 2018). Deep-sourced fluids can propagate into evaporite units through hydrofracturing and induce salt dissolution and collapse within pipes, in a mechanism comparable to the stoping of igneous intrusions (C. Kirkham et al., 2018). Deep-sourced fluids can dissolve the salt, generating circular depressions on the top-salt as observed in the southern Levan Basin (C. Bertoni & Cartwright, 2005), or can, in combination with hydrofracturing and sediment withdrawal, cause the entire evaporite and overburden sequence to sag downwards as observed in the mud volcanoes of the Nile deep-sea fan (C. Kirkham et al., 2018). We do not observe these morphologies in association with fluid escape pipes in the northern Levant Basin. It is possible that dissolution also occurred in this area, but the lack of visible evidences points to its negligible role compared to overpressure-induced hydrofracturing.

5.1.1. Overpressure generation and hydrofracturing

Overpressure and hydrofracturing are the principal causes of cross-evaporite fluid escape in the Eastern Mediterranean (C. Bertoni et al., 2017). Salt is excellent seal rock because extremely low permeability, and near-lithostatic overpressure is a critical precondition to reach its fracture threshold (Warren, 2017). Across the Eastern Mediterranean, the Nile and southern Levant basins have the longest record of fluid escape, starting in the Late Miocene and continuing until present (C. Bertoni et al., 2017). The rapid sea-

level changes during the MSC had a significant role in pressure variation and promotion of fluid escape (Claudia Bertoni & Cartwright, 2015). In addition, the thick Messinian salt accumulated rapidly (Roveri et al., 2016), loading the underlying sediments and favoring undercompaction and overpressure (Al-Balushi et al., 2016; Warren, 2006).

Offshore Lebanon, a few pockmarks at the base-salt reflection are the only potential fluid escape features predating the Pliocene (Fig. 6 in C. Bertoni et al., 2017). Because underlying fluid pipes are not visible in the seismic images, these pockmarks may represent dewatering or gas expulsion from near-seafloor sediments caused by the initial MSC sea level drop. Therefore, the oldest fluid escape pipes in the Lebanese offshore formed during Late Pliocene/Early Pleistocene, thus postdating the end of the MSC by >2 Myr. This lag suggests that the MSC did not create sufficient overpressure within the sub-salt reservoirs to reach the near-lithostatic level necessary to fracture the overlying salt. Therefore, fluid escape along the Lebanese margin required other overpressure-inducing mechanisms.

We hypothesize that tilting of the Levant margin was the primary cause for the beginning of extensive fluid escape from sub-salt anticline crests in the northern Levant Basin. The eastern Levant margin has been gradually uplifting since the Late Messinian, which together with differential sediment loading and tectonic subsidence near the Cyprus Arc, triggered salt-detached gravity gliding (Gvirtzman et al., 2013). At the same time, this uplift would have promoted fluid migration from the deep basin towards basin margin anticlines (Fig. 13). This mechanism is similar to the vertical pressure transfer described in the Baram delta offshore Brunei, in which overpressurized fluids in the pro-delta migrated up-dip into the inner shelf deltaic sequences after margin inversion and uplift (Tingay et al., 2007). In this model, uplift is a key agent for transferring overpressure generated in deeper distal units towards shallower, more proximal successions. Although we cannot conclusively show the past existence of overpressure in the distal Lebanese offshore, it most likely occurred by analogy with other areas of the Eastern Mediterranean (C. Bertoni et al., 2017). Our hypothesis also agrees with models for the regional petroleum system, which postulate up-dip hydrocarbon migration eastwards from biogenic and thermogenic source rocks located towards the deeper basin (R. Ghalayini et al., 2018; Nader et al., 2018). Besides promoting fluid migration, basin margin uplift may have also reduced the water column along the margin, inducing gas exsolution from the hydrocarbons already trapped in the anticlines, thus increasing overpressure by buoyancy (e.g. Al-Balushi et al., 2016).

In addition to the basin tilt, compressive tectonic stress may have contributed to the buildup of overpressure in subsalt rocks. The creation and transfer of overpressure by compressive tectonics has

been documented in many basins worldwide (Morley et al., 2014), where it can drive fluid escape. The northern Levant Basin has a long history of compressive tectonics (e.g. Hawie et al., 2013). The most recent phases started in the Messinian and formed detachment folds and transpressive strike-slip structures along the eastern margin (Ramadan Ghalayini et al., 2014). Later, in the Pliocene, the Latakia Ridge shifted from pure compression to transpression (Hall et al., 2005). The fluid escape started shortly after these tectonic phases and originated from structures deformed during this period. We thus suggest a secondary contribution of regional compression to overpressure development.

Therefore, we argue that the main processes responsible for fluid escape genesis in northern Levant Basin differ from those in the southern Levant and Nile deep-sea fan basins. Whereas events linked to the MSC likely contributed to increasing the pressure within sub-salt reservoir units, the lack of fluid escape features immediately following the MSC indicates that this was (and is) a second-order control. Consequent tectonic activity, at the scale of the northern Levant Basin, had an essential role in creating the near-lithostatic overpressure necessary to generate cross-evaporite fluid expulsion. We argue that the regional tectonics of the margin, more specifically basin tilt, were responsible for promoting both salt movement and fluid leakage.

5.2. Relationship between fluid escape and salt

All the documented fluid escape features form at leakage points on the crest of prominent sub-salt anticlines (this study and J. Cartwright et al., 2018) (Fig. 8). These structures act as 4-way-dip closure hydrocarbon traps that allow extensive fluid accumulation, increasing the potential for overpressure generation and hydrofracturing. Various NE-trending anticlines are documented in the Lebanese offshore, but fluid escape occurs only when fluid accumulation combines with significant salt thinning (c. 250-500 m) above the anticlines (Fig. 14). The overall thickness of the Messinian salt varies from over 1 km in the central basin to zero at the eastern basin margin and at the Latakia Ridge (Fig. 14). The pipes predominantly occur in the latter two areas, thus suggesting a direct relationship between reduced salt thickness and increased fluid escape in the Lebanese offshore, as has been demonstrated elsewhere in the Eastern Mediterranean (C. Bertoni et al., 2017). Equally, the lack of fluid escape at the proximal pinchout of the salt indicates that the presence of a sub-salt trap structure is just as important as the reduced salt thickness. With the exception of the Oceanus structure (J. Cartwright et al., 2018), anticlines in more distal positions do not leak, despite potentially hosting fluids. We attribute this to a combination of smaller

anticline size and thicker salt cover (1200-1500 m). The large Oceanus structure must have accommodated enough fluids to increase the overpressure above the high fracture threshold, thus overcoming the thick salt cover.

The pipe cluster at the Latakia Ridge exemplifies the importance of thinned salt and anticline presence in facilitating across-salt leakage (Figs. 9 and 10). This thrust-related fold is a 4-way structural trap where fluids migrating into it may leak in absence of an efficient top seal. The anticline was already deforming during the MSC, thus limiting evaporite deposition on top of the structure. Later growth of the structure may have caused salt to flow off the anticline crest, causing further salt thinning at its apex. The salt progressively thins towards the anticline culmination, becoming absent or sub-seismic resolution (c. 10-40 m) in the area where the pipes develop. Therefore, the area where the salt is absent strictly defines the fluid escape extent (Fig. 9). In the surrounding region, where salt occurs, there is no cross-evaporitic fluid escape (Fig. 10d).

5.3. Super-sheared pipes

Along the Lebanese margin, the root of the pipes appears shifted downwards along the anticlines flank; i.e. older pipes seem to emanate from the anticline flanks, not crest (Figs. 3, 5, 6). A similar geometry is hypothesized but never demonstrated at the Saida-Tyr fold B (Chris Kirkham et al., 2019). Pipe emission from the flank of the anticlines is not reasonable as the fold culmination represents the point of highest buoyancy forces and likely fluid leakage, as demonstrated by the location of the most recent pipes (e.g. Fig. 6a). Here, we hypothesize that the apparent displacement of the pipe roots down the anticline flank may result from very high shear strains due to the large drag force acting on the base-salt. Indeed, the pipes may have been sheared to such a degree (i.e. super-sheared pipes) that the lower, gently dipping portion closer to the base salt is no longer imaged in the seismic data despite its root still occurring at the anticline crest (Fig. 5). This observation is accurate for all the pipe trails in the northern Levant Basin, except for the Oceanus Structure, which shows all the pipe roots converge at a common leakage point (J. Cartwright et al., 2018). The (super) shearing of the pipe base along the anticlines flank may record the fold amplification during the Plio-Pleistocene, intra-salt deformation, or a combination of both processes.

5.4. Evolution of fluid escape recorded by pipe trails

Fluid expulsion started asynchronously among the pipe trails during the Late Pliocene/Early Pleistocene and is continuing at present. The 1.8 Ma reflection gives a spot age estimate for the trail formation, dividing them into two groups (i.e. pre- and post-1.8 Ma). The intra-RSB stratigraphic units offer a better, alternative calibration over the entire life span of each trail, allowing the relative age of the pipes to be correlated across the margin (S. Evans et al., 2020). The first pipe of each trail falls within RSB units of different ages (Fig. 11c), showing variability in the exact timing of initial fluid escape along the margin.

Prominent anticlines along the Lebanese offshore experienced an initial, geologically brief episode of overpressure buildup and fluid expulsion that is separated from the more recent fluid escape by a period of inactivity. We reconstructed the fluid escape activity by considering the pipes position in terms of relative time during which fluid expulsion was either active or quiescent. The oldest trail in each anticline started during T1 (excluding the significantly younger PTs 1 and 9, which started in T4 and T8, respectively). On this basis and for the purpose of this discussion, we approximate the start of fluid escape as being contemporaneous along the Lebanese margin. Fluid emission initiated with a brief episode that was followed by a longer quiescent period (Fig. 11c). This first episode of fluid escape most likely led to a significant reduction of fluid volume within the reservoirs. The resultant lower pressure prevented new hydrofracturing across the entire margin during a relatively long interval, as testified by the long gap between the oldest pipe group and the younger features (Fig. 11). A second period of fluid release begun when sufficient overpressure built up again and represents the main fluid leakage phase in the northern Levant Basin. This phase started during T2 and is still active, mostly in the Saida-Tyr anticlines. The recorded fluid escape suggests that the Levant Basin tilt generated an exceptional initial pulse of overpressure along the entire Lebanese margin, which was able to overcome the salt seal. Because of the absence of further major tectonic changes, sufficient overpressure required time to be re-established by more local processes, such as hydrocarbon generation within individual sub-basins and permeability of local carrier beds.

Because pipe formation requires hydrofracturing by fluid-generated overpressure, the distribution of pipes along the trails can be used as a proxy for fluid input in the anticlines. The pipes formed during the second fluid escape period record cycles in hydrofracturing and quiescence, indicating overpressure oscillations due to alternating fluid charge and discharge (Fig. 11). These overpressure oscillations are not homogeneous between the various anticlines, as indicated by the different pipe distributions within trails. While the basin tilt is likely continuing to favor fluid migration from the deep basin, the diverse overpressure oscillations are most likely governed by local factors. Rate of hydrocarbon production,

efficiency of migration from the source rocks, trap size and geometry, reservoir porosity and permeability, and salt characteristics are all possible factors. A similar variability of fluid influx into traps is widely documented in hydrocarbon reservoirs (e.g. Deville & Guerlais, 2009; Oppo et al., 2013) and in fluid escape systems (Judd & Hovland, 2007; Maestrelli et al., 2017; Oppo et al., 2013).

The variability of trap charge and discharge is particularly evident in the pipe trails originating from fold B at Saida-Tyr (Fig. 8b). In this location various trails (i.e. PT2, 3, 4, 5) develop in an area where the salt and overburden translate uniformly away from the structure (i.e. uniform velocity along fold strike) (S. Evans et al., 2020), thus contemporaneous pipes fall within the same RSB interval (Fig. 11). The total length of the pipe trails varies by up to c. 4 km among these closely spaced trails. This variation does not have a defined trend; i.e. trails are neither progressively longer nor shorter moving north. The different lengths also indicate distinct start times for the initiation of the trails, thus pointing to an independent fluid escape history for each. This hypothesis is supported by the widely differing distributions of pipes within the four trails. These differences are significant and may reflect hydraulically independent sectors within the anticline. Amplitude and variance attribute analyses show that the Saida fault inversion did not disrupt the lateral continuity of the NW-SE-striking normal faults within fold B (Fig. 15). Therefore, we infer that the leakage points along the anticline crest are located within different tilted fault blocks. It is reasonable to hypothesize that the normal faults act as barriers or baffle lateral fluid movement, thus creating reservoir sectors displaying different cycles of overpressure build up and release.

6. Conclusions

We analyzed novel 3D seismic data offshore Lebanon to reconstruct overpressure generation mechanisms and fluid escape duration and cyclicity following the deposition of the thick Messinian salt along the continental margin of northern Levant Basin. The high number of fluid escape pipes occurring in the northern Levant Basin proves the existence of a highly active regional petroleum system able to generate large volumes of hydrocarbons over a relatively long time span.

The Lebanese offshore experienced diffuse fluid expulsion since the Late Pliocene/Early Pleistocene, which peaked in the Late Pleistocene. The initial pipe formation is asynchronous across the basin despite concentrating within a narrow time interval coincident with the main uplift of the eastern sector of the basin. We interpret the uplift as the main event leading to cross-evaporite fluid escape in this region of the Eastern Mediterranean, thanks to its role in transferring overpressured fluids into prominent

anticlines along the basin margin. Dissimilarities in the initiation of fluid expulsion from a single anticline and, more generally, across the Levant Basin suggest that, after an initial fluid escape episode linked to the margin uplift, local dynamics of fluid migration and overpressure buildup over-imposed on the controls acting at a regional scale. In particular, it can be observed that: 1) the pipes location is strongly controlled by the structural arrangement of the sub-salt units; 2) the cyclicity of overpressure and fluid charge/discharge is regulated by fluid dynamics dependent on the individual structures.

In conclusion, recent efforts in the study of salt basins not yet extensively deformed by halokinesis continue contributing to unravel the processes driving overpressure generation and fluid escape through thick salt. While in the southern areas of the Eastern Mediterranean cross-evaporite fluid escape has been mainly attributed to the MSC and compaction disequilibrium, we argue that in the northern Levant Basin this is not suitable; here fluid escape was mainly driven by the tectonic evolution of the margin. In this frame, our study shows that the causes of cross-evaporite fluid escape can be multiple, vary over time, act in synergy, and have different impacts in the various areas of salt giant basins.

Acknowledgements

- We gratefully acknowledge Ramadan Ghalayini, Wissam Chbat, and the Lebanese Petroleum
- Administration (LPA) for the provision of data without which this project would not have been possible;
- 566 Schlumberger for granting Petrel® academic licenses.

Funding statement

- This research did not receive any specific grant from funding agencies in the public, commercial, or not-
- 569 for-profit sectors.

Data availability statement

- 571 The data that support the findings of this study are available from LPA. Restrictions apply to the
- availability of these data, which were used under license for this study.

Conflict of Interest

No conflict of interest is declared.

576	References
577	Al-Balushi, A. N., Neumaier, M., Fraser, A. J., & Jackson, C. AL. (2016). The impact of the Messinian
578	salinity crisis on the petroleum system of the Eastern Mediterranean: A critical assessment using
579	2D petroleum system modelling. Petroleum Geoscience, 22(4), 357–379.
580	https://doi.org/10.1144/petgeo2016-054
581	Allen, H., Jackson, C. AL., & Fraser, A. J. (2016). Gravity-driven deformation of a youthful saline giant:
582	The interplay between gliding and spreading in the Messinian basins of the Eastern
583	Mediterranean. Petroleum Geoscience, 22(4), 340–356. https://doi.org/10.1144/petgeo2016-
584	034
585	Barnes, A. E. (2016). Handbook of Poststack Seismic Attributes. Society of Exploration Geophysicists.
586	https://doi.org/10.1190/1.9781560803324
587	Bertoni, C., & Cartwright, J. A. (2005). 3D seismic analysis of circular evaporite dissolution structures,
588	Eastern Mediterranean. Journal of the Geological Society, 162(6), 909–926.
589	https://doi.org/10.1144/0016-764904-126
590	Bertoni, C., Kirkham, C., Cartwright, J., Hodgson, N., & Rodriguez, K. (2017). Seismic indicators of focused
591	fluid flow and cross-evaporitic seepage in the Eastern Mediterranean. Marine and Petroleum
592	Geology, 88, 472-488. https://doi.org/10.1016/j.marpetgeo.2017.08.022
593	Bertoni, Claudia, & Cartwright, J. (2015). Messinian evaporites and fluid flow. Marine and Petroleum
594	Geology, 66, 165–176. https://doi.org/10.1016/j.marpetgeo.2015.02.003
595	Bou Daher, S., Ducros, M., Michel, P., Hawie, N., Nader, F. H., & Littke, R. (2016). 3D thermal history and
596	maturity modelling of the Levant Basin and its eastern margin, offshore—onshore Lebanon.
597	Arabian Journal of Geosciences, 9(6), 440. https://doi.org/10.1007/s12517-016-2455-1
598	Brown, A. (2011). Interpretation of Three-Dimensional Seismic Data (AAPG Memoir 42, 7th edition).
599	AAPG & SEG.
600	Brown, A. R. (2001). Color in seismic display. <i>The Leading Edge</i> , 20(5), 549–549.
601	https://doi.org/10.1190/1.1438992

Capozzi, Oppo, D., & Taviani, M. (2017). Cold seepages: An economic tool for hydrocarbon appraisal.

**AAPG Bulletin, 101(4), 617–623. https://doi.org/10.1306/011817DIG17041

Cartwright, J. A., & Jackson, M. P. A. (2008). Initiation of gravitational collapse of an evaporite basin margin: The Messinian saline giant, Levant Basin, eastern Mediterranean. **Geological Society of Capital Society

America Bulletin, 120(3-4), 399-413. https://doi.org/10.1130/B26081X.1

607	Cartwright, J., Kirkham, C., Bertoni, C., Hodgson, N., & Rodriguez, K. (2018). Direct calibration of salt
608	sheet kinematics during gravity-driven deformation. Geology, 46(7), 623–626.
609	https://doi.org/10.1130/G40219.1
610	Cartwright, J., & Santamarina, C. (2015). Seismic characteristics of fluid escape pipes in sedimentary
611	basins: Implications for pipe genesis. Marine and Petroleum Geology, 65, 126–140.
612	https://doi.org/10.1016/j.marpetgeo.2015.03.023
613	Chopra, S., & Marfurt, K. J. (2007). Seismic Attributes for Prospect Identification and Reservoir
614	Characterization. Society of Exploration Geophysicists and European Association of Geoscientists
615	and Engineers. https://doi.org/10.1190/1.9781560801900
616	Davison, I. (2009). Faulting and fluid flow through salt. Journal of the Geological Society, 166(2), 205–
617	216. https://doi.org/10.1144/0016-76492008-064
618	Deville, E., & Guerlais, SH. (2009). Cyclic activity of mud volcanoes: Evidences from Trinidad (SE
619	Caribbean). Marine and Petroleum Geology, 26(9), 1681–1691.
620	https://doi.org/10.1016/j.marpetgeo.2009.03.002
621	Eruteya, O. E., Waldmann, N., Schalev, D., Makovsky, Y., & Ben-Avraham, Z. (2015). Intra- to post-
622	Messinian deep-water gas piping in the Levant Basin, SE Mediterranean. Marine and Petroleum
623	Geology, 66, 246–261. https://doi.org/10.1016/j.marpetgeo.2015.03.007
624	Esestime, P., Hewitt, A., & Hodgson, N. (2016). Zohr – A newborn carbonate play in the Levantine Basin,
625	East-Mediterranean. First Break, 34, 8.
626	Evans, S., Jackson, C. AL., & Oppo, D. (2020). Taking the pulse of salt-detached gravity gliding in the
627	eastern Mediterranean. EarthArXiv.
628	Evans, S. L., & Jackson, C. AL. (2019). Base-salt relief controls salt-related deformation in the Outer
629	Kwanza Basin, offshore Angola. Basin Research, bre.12390. https://doi.org/10.1111/bre.12390
630	Feng, Y. E., Yankelzon, A., Steinberg, J., & Reshef, M. (2016). Lithology and characteristics of the
631	Messinian evaporite sequence of the deep Levant Basin, eastern Mediterranean. Marine
632	Geology, 376, 118–131. https://doi.org/10.1016/j.margeo.2016.04.004
633	Foschi, M., Cartwright, J. A., & Peel, F. J. (2014). Vertical anomaly clusters: Evidence for vertical gas
634	migration across multilayered sealing sequences. AAPG Bulletin, 98(9), 1859–1884.
635	https://doi.org/10.1306/04051413121
636	Gardosh, M. A., & Tannenbaum, E. (2014). The Petroleum Systems of Israel. <i>Memoir 106: Petroleum</i>
637	Systems of the Tethyan Region, 179–216.

638	Gay, A., Lopez, M., Berndt, C., & Séranne, M. (2007). Geological controls on focused fluid flow associated
639	with seafloor seeps in the Lower Congo Basin. Marine Geology, 244(1), 68–92.
640	https://doi.org/10.1016/j.margeo.2007.06.003
641	Ghalayini, R., Nader, F. H., Bou Daher, S., Hawie, N., & Chbat, W. E. (2018). PETROLEUM SYSTEMS OF
642	LEBANON: AN UPDATE AND REVIEW. Journal of Petroleum Geology, 41(2), 189–214.
643	https://doi.org/10.1111/jpg.12700
644	Ghalayini, Ramadan, Daniel, JM., Homberg, C., Nader, F. H., & Comstock, J. E. (2014). Impact of
645	Cenozoic strike-slip tectonics on the evolution of the northern Levant Basin (offshore Lebanon):
646	Cenozoic tectonics of the Levant basin. <i>Tectonics</i> , 33(11), 2121–2142.
647	https://doi.org/10.1002/2014TC003574
648	Gvirtzman, Z., Reshef, M., Buch-Leviatan, O., & Ben-Avraham, Z. (2013). Intense salt deformation in the
649	Levant Basin in the middle of the Messinian Salinity Crisis. Earth and Planetary Science Letters,
650	379, 108–119. https://doi.org/10.1016/j.epsl.2013.07.018
651	Hall, J., Calon, T. J., Aksu, A. E., & Meade, S. R. (2005). Structural evolution of the Latakia Ridge and
652	Cyprus Basin at the front of the Cyprus Arc, Eastern Mediterranean Sea. Marine Geology, 221(1),
653	261–297. https://doi.org/10.1016/j.margeo.2005.03.007
654	Hansen, J. P. V., Cartwright, J. A., Huuse, M., & Clausen, O. R. (2005). 3D seismic expression of fluid
655	migration and mud remobilization on the Gjallar Ridge, offshore mid-Norway. Basin Research,
656	17(1), 123–139. https://doi.org/10.1111/j.1365-2117.2005.00257.x
657	Haq, B., Gorini, C., Baur, J., Moneron, J., & Rubino, JL. (2020). Deep Mediterranean's Messinian
658	evaporite giant: How much salt? Global and Planetary Change, 184, 103052.
659	https://doi.org/10.1016/j.gloplacha.2019.103052
660	Hawie, N., Gorini, C., Deschamps, R., Nader, F. H., Montadert, L., Granjeon, D., & Baudin, F. (2013).
661	Tectono-stratigraphic evolution of the northern Levant Basin (offshore Lebanon). Marine and
662	Petroleum Geology, 48, 392-410. https://doi.org/10.1016/j.marpetgeo.2013.08.004
663	Hübscher, C., Tahchi, E., Klaucke, I., Maillard, A., & Sahling, H. (2009). Salt tectonics and mud volcanism
664	in the Latakia and Cyprus Basins, eastern Mediterranean. <i>Tectonophysics</i> , 470(1–2), 173–182.
665	https://doi.org/10.1016/j.tecto.2008.08.019
666	Jackson, M. P. A., & Hudec, M. R. (2005). Stratigraphic record of translation down ramps in a passive-
667	margin salt detachment. Journal of Structural Geology, 27(5), 889–911.
668	https://doi.org/10.1016/j.jsg.2005.01.010

669	Judd, A., & Hovland, M. (2007). Seabed Fluid Flow: The Impact on Geology, Biology and the Marine
670	Environment. Cambridge University Press. https://doi.org/10.1017/CBO9780511535918
671	Kabir, M., Iacopini, D., Hartley, A., Maselli, V., & Oppo, D. (2019). Seismic Characterization of the Top
672	Messinian Unit in North Eastern Levant Basin, Offshore Lebanon. 34th IAS Meeting of
673	Sedimentology, Rome, Italy.
674	Kirkham, C, Cartwright, J., Hermanrud, C., & Jebsen, C. (2017). The spatial, temporal and volumetric
675	analysis of a large mud volcano province within the Eastern Mediterranean. Marine and
676	Petroleum Geology, 81, 1–16. https://doi.org/10.1016/j.marpetgeo.2016.12.026
677	Kirkham, C., Cartwright, J., Hermanrud, C., & Jebsen, C. (2018). The genesis of mud volcano conduits
678	through thick evaporite sequences. Basin Research, 30(2), 217–236.
679	https://doi.org/10.1111/bre.12250
680	Kirkham, Chris, Cartwright, J., Bertoni, C., Rodriguez, K., & Hodgson, N. (2019). 3D kinematics of a thick
681	salt layer during gravity-driven deformation. Marine and Petroleum Geology, 110, 434–449.
682	https://doi.org/10.1016/j.marpetgeo.2019.07.036
683	Lofi, J., Déverchère, J., Gaullier, V., Gillet, H., Gorini, C., Guennoc, P., Loncke, L., Maillard, A., Sage, F., &
684	Thinon, I. (2011). Seismic Atlas of the Messinian Salinity Crisis markers in the Mediterranean and
685	Black Seas. In <i>Mémoire de la Société Géologique n.s.: Vol. t. 179</i> (pp. 1–72). Société Géologique
686	de France. https://hal-brgm.archives-ouvertes.fr/hal-00593502
687	Madof, A. S., Bertoni, C., & Lofi, J. (2019). Discovery of vast fluvial deposits provides evidence for
688	drawdown during the late Miocene Messinian salinity crisis. Geology, 47(2), 171-174.
689	https://doi.org/10.1130/G45873.1
690	Maestrelli, D., Iacopini, D., Jihad, A. A., Bond, C. E., & Bonini, M. (2017). Seismic and structural
691	characterization of fluid escape pipes using 3D and partial stack seismic from the Loyal Field
692	(Scotland, UK): A multiphase and repeated intrusive mechanism. Marine and Petroleum
693	Geology, 88, 489–510. https://doi.org/10.1016/j.marpetgeo.2017.08.016
694	Matmon, A., Enzel, Y., Zilberman, E., & Heimann, A. (1999). Late Pliocene and Pleistocene reversal of
695	drainage systems in northern Israel: Tectonic implications. Geomorphology, 28(1), 43-59.
696	https://doi.org/10.1016/S0169-555X(98)00097-X
697	Meilijson, A., Hilgen, F., Sepúlveda, J., Steinberg, J., Fairbank, V., Flecker, R., Waldmann, N. D., Spaulding,
698	S. A., Bialik, O. M., Boudinot, F. G., Illner, P., & Makovsky, Y. (2019). Chronology with a pinch of
699	salt: Integrated stratigraphy of Messinian evaporites in the deep Eastern Mediterranean reveals

700	long-lasting halite deposition during Atlantic connectivity. Earth-Science Reviews, 194, 374–398.
701	https://doi.org/10.1016/j.earscirev.2019.05.011
702	Morley, C. K., Warren, J., Tingay, M., Boonyasaknanon, P., & Julapour, A. (2014). Comparison of modern
703	fluid distribution, pressure and flow in sediments associated with anticlines growing in
704	deepwater (Brunei) and continental environments (Iran). Marine and Petroleum Geology, 51,
705	210–229. https://doi.org/10.1016/j.marpetgeo.2013.11.011
706	Moss, J. L., & Cartwright, J. (2010). 3D seismic expression of km-scale fluid escape pipes from offshore
707	Namibia: 3D seismic expression of km-scale fluid escape pipes. Basin Research, 22(4), 481–501.
708	https://doi.org/10.1111/j.1365-2117.2010.00461.x
709	Nader, F. H., Inati, L., Ghalayini, R., Hawie, N., & Bou Daher, S. (2018). Key geological characteristics of
710	the Saida-Tyr Platform along the eastern margin of the Levant Basin, offshore Lebanon:
711	Implications for hydrocarbon exploration. Oil & Gas Science and Technology – Revue d'IFP
712	Energies Nouvelles, 73, 50. https://doi.org/10.2516/ogst/2018045
713	Oppo, D., Capozzi, R., & Picotti, V. (2013). A new model of the petroleum system in the Northern
714	Apennines, Italy. Marine and Petroleum Geology, 48, 57–76.
715	https://doi.org/10.1016/j.marpetgeo.2013.06.005
716	Oppo, D., & Hovland, M. (2019). Role of deep-sourced fluids on the initiation and growth of isolated
717	carbonate build-ups. Marine and Petroleum Geology, 105, 141–157.
718	https://doi.org/10.1016/j.marpetgeo.2019.04.019
719	Pichel, L. M., Peel, F., Jackson, C. AL., & Huuse, M. (2018). Geometry and kinematics of salt-detached
720	ramp syncline basins. <i>Journal of Structural Geology</i> , 115, 208–230.
721	https://doi.org/10.1016/j.jsg.2018.07.016
722	Robertson, A. H. F., Dixon, J. E., Brown, S., Collins, A., Morris, A., Pickett, E., Sharp, I., & Ustaömer, T.
723	(1996). Alternative tectonic models for the Late Palaeozoic-Early Tertiary development of Tethys
724	in the Eastern Mediterranean region. Geological Society, London, Special Publications, 105(1),
725	239–263. https://doi.org/10.1144/GSL.SP.1996.105.01.22
726	Roveri, M., Gennari, R., Lugli, S., Manzi, V., Minelli, N., Reghizzi, M., Riva, A., Rossi, M. E., & Schreiber, B.
727	C. (2016). The Messinian salinity crisis: Open problems and possible implications for
728	Mediterranean petroleum systems. <i>Petroleum Geoscience</i> , 22(4), 283–290.
729	https://doi.org/10.1144/petgeo2015-089
730	Schoenherr, J., Urai, J. L., Kukla, P. A., Littke, R., Schleder, Z., Larroque, JM., Newall, M. J., Al-Abry, N.,
731	Al-Siyabi, H. A., & Rawahi, Z. (2007). Limits to the sealing capacity of rock salt: A case study of

732	the infra-Cambrian Ara Salt from the South Oman salt basin. AAPG Bulletin, 91(11), 1541–1557
733	https://doi.org/10.1306/06200706122
734	Selley, R., & Sonnenberg, S. (2015). Elements of Petroleum Geology. Elsevier.
735	https://doi.org/10.1016/C2010-0-67090-8
736	Steinberg, J., Gvirtzman, Z., Folkman, Y., & Garfunkel, Z. (2011). Origin and nature of the rapid late
737	Tertiary filling of the Levant Basin. Geology, 39(4), 355–358. https://doi.org/10.1130/G31615.1
738	Swarbrick, R. E., & Osborne, M. J. (1998). Mechanisms that Generate Abnormal Pressures: An Overview
739	In Abnormal Pressures in Hydrocarbon Environments: Vol. AAPG Memoir 70 (pp. 13–34). AAPG
740	Special Volumes.
741	http://archives.datapages.com/data/specpubs/memoir70/m70ch02/m70ch02.htm
742	Tingay, M. R. P., Hillis, R. R., Swarbrick, R. E., Morley, C. K., & Damit, A. R. (2007). 'Vertically transferred
743	overpressures in Brunei: Evidence for a new mechanism for the formation of high-magnitude
744	overpressure. <i>Geology</i> , 35(11), 1023–1026. https://doi.org/10.1130/G23906A.1
745	Wagner, B. H., & Jackson, M. P. A. (2011). Viscous flow during salt welding. <i>Tectonophysics</i> , 510(3), 309
746	326. https://doi.org/10.1016/j.tecto.2011.07.012
747	Warren. (2006). Evaporites: Sediments, Resources and Hydrocarbons. Springer Science & Business
748	Media.
749	Warren. (2016). Evaporites: A Geological Compendium (2nd ed.). Springer International Publishing.
750	https://doi.org/10.1007/978-3-319-13512-0
751	Warren. (2017). Salt usually seals, but sometimes leaks: Implications for mine and cavern stabilities in
752	the short and long term. Earth-Science Reviews, 165, 302–341.
753	https://doi.org/10.1016/j.earscirev.2016.11.008
754	

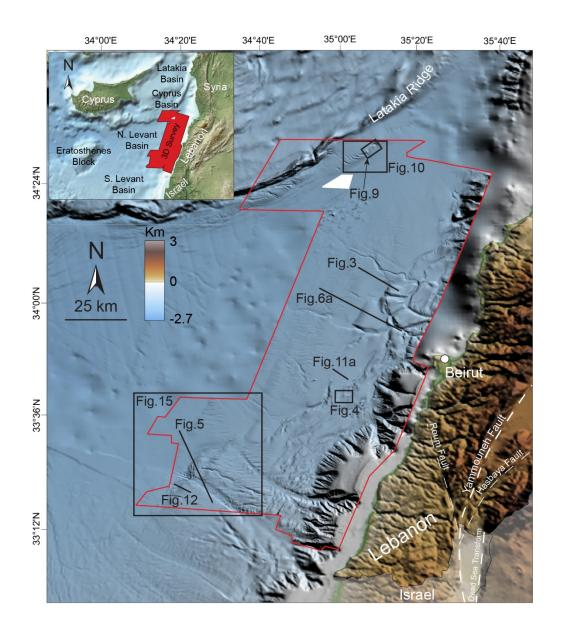


Fig. 1 Map of northern Levant Basin showing the areal coverage of the interpreted 3D seismic data (red polygon) and the location of figures referenced in text. Bathymetry is derived by the 3D seismic data, GEBCO, and EDMOnet databases.

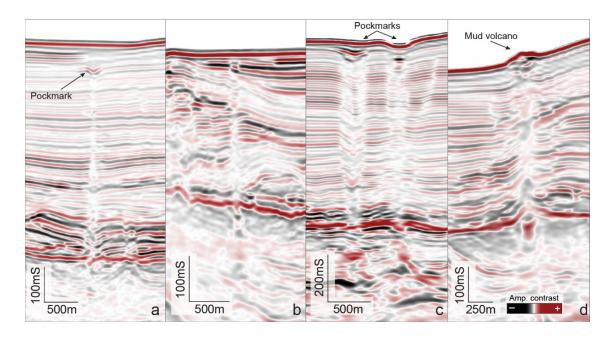


Fig. 2 Seismic expression of different fluid escape pipe geometries. a) upward tapering conical pipe showing a clear pockmark terminus marked by an amplitude anomaly; b) cylindrical pipes roughly maintaining the same diameter; c) downward tapering conical pipes with large pockmark at seafloor and in the shallow subsurface; d) mud volcano feeder conduit showing lateral migration of fluid into the hosting sediments.

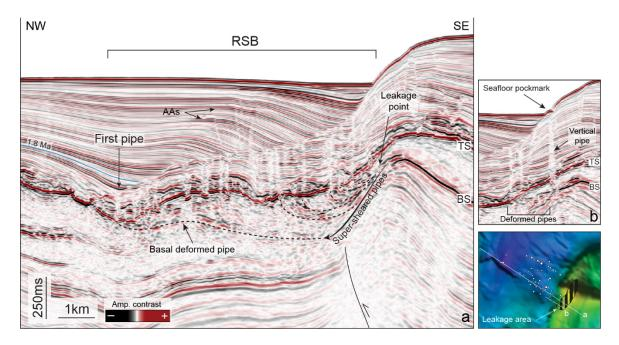


Fig. 3 a) seismic cross section showing pipes originating from one thrust top anticline and progressively translated basinward. The dashed basal deformed pipe marks the present-day expression of the first fluid escape pipe within the salt. Arrow indicates the apparent translation of pipes root down the anticline flank from the leakage point, forming a super-sheared pipe (see also Section 5.3). b) Example of vertical pipe and pockmark on the present-day seafloor not yet deformed and translated by the salt movement. TS: top-salt, BS: base-salt, AAs: amplitude anomalies, RSB: ramp syncline basin (see text for more details).

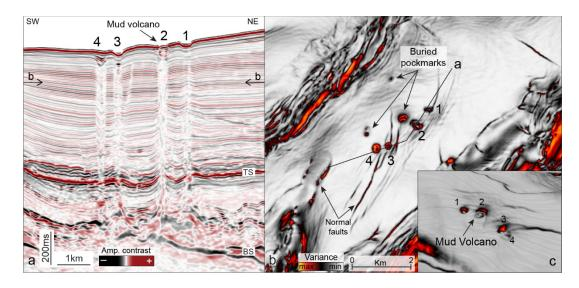


Fig. 4 a) Seismic line showing example of pipes rooting on the top of a small anticline. The pipes are not organized in a trail but roughly parallel to the basin margin and have all different internal geometries and seismic response. b) variance time slice (north is up; see 'a' for location) showing a map view of the pipes. Secondary normal faults crosscut the sediment overburden but do not extend into the salt units crossed by the pipes. c) variance attribute on the present-day seafloor showing the morphological expression of pipes terminus. TS: top-salt, BS: base-salt.

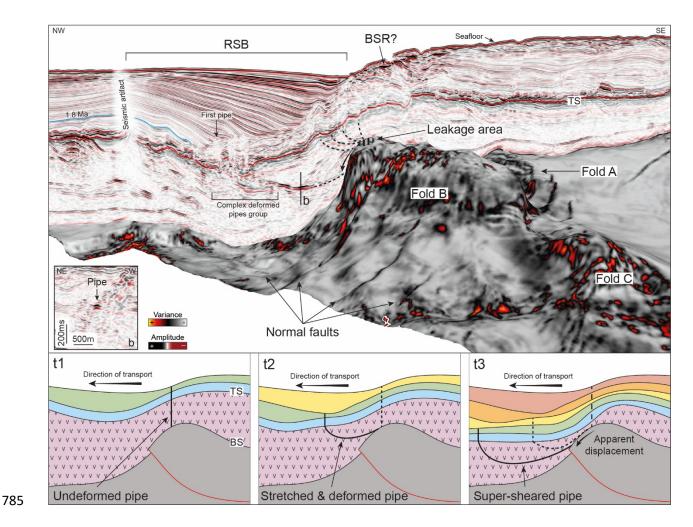


Fig. 5 Perspective view of pipe trail 3, originating from the culmination of fold B at Saida-Tyr. The variance attribute is calculated on the base-salt surface. Inset b shows the cross-section of a deformed pipe within the salt as a narrow soft-kick anomaly. Bottom panels: sketch of pipes formation and deformation. t1) an initial pipe is formed vertically from the anticline culmination. At the same time the RSB starts forming following the basinward salt gliding; t2) the first pipe is translated basinward while its portion within the salt is progressively stretched and deformed in an arcuate geometry. A second pipe is formed; t3) as the gliding of salt and overburden proceeds, the first pipe is stretched to such an extent that it becomes 'super-sheared'. In this phase, its lowermost portion is too fragmented to be still visible in the seismic data and the root appear shifted along the anticline flank. The second pipe started to deform while a new one forms. TS: top-salt, RSB: ramp syncline basin, BSR: bottom-simulating reflector.

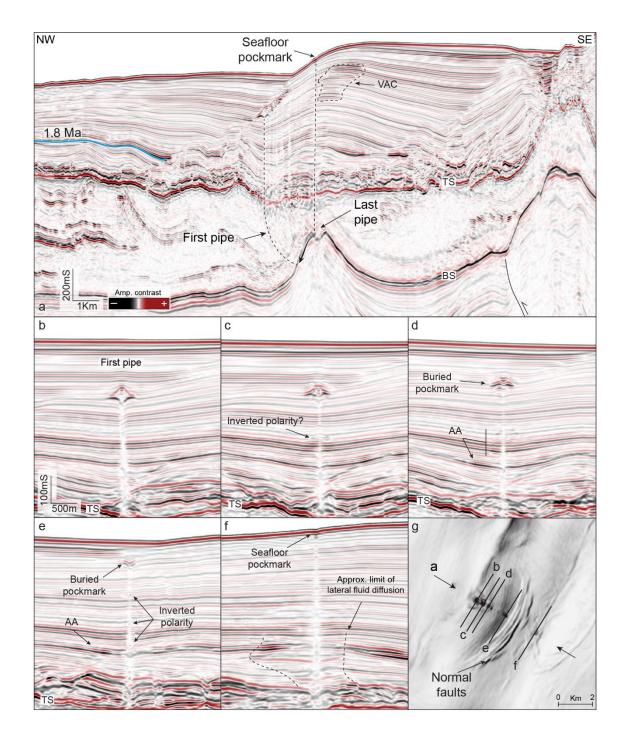


Fig. 6 a) Seismic cross-section showing pipe trail 9, which develops in between two superimposed RSBs. b-f) cross-sections perpendicular to the trail direction (see 'g' for location) showing the progressive transformation of the pipes terminus from mud volcano to pockmark. g) variance time slice at -2372 ms. A small set of normal accommodation faults does not crosscut the salt unit but most likely favored the lateral fluid migration within the overburden. TS: top-salt, BS: base-salt, AAs: amplitude anomalies, VAC: vertical anomaly cluster.

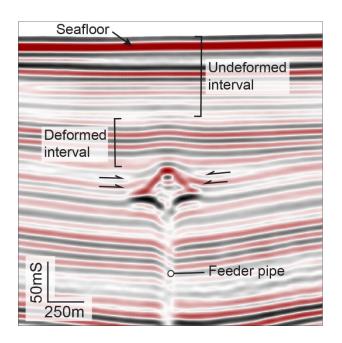


Fig. 7 Detail of first pipe terminus in pipe trail 9 (see also Fig. 6). The geometrical and seismic amplitude characteristics indicate that this likely is a mud volcano (see text for further details).

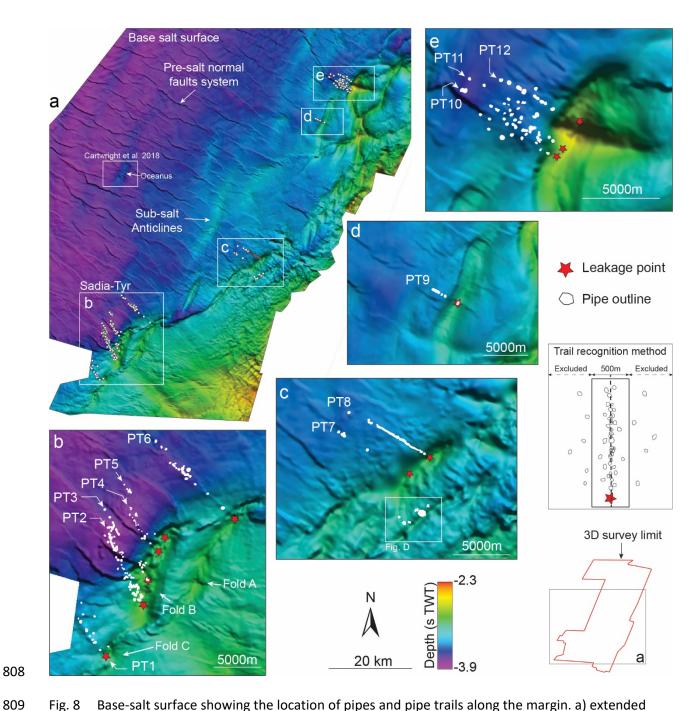


Fig. 8 Base-salt surface showing the location of pipes and pipe trails along the margin. a) extended overview of the dataset showing sub-salt anticlines and normal fault system, and the location of Oceanus pipe trail. b-e) details of the twelve pipe trails occurring along the northern Levan margin.

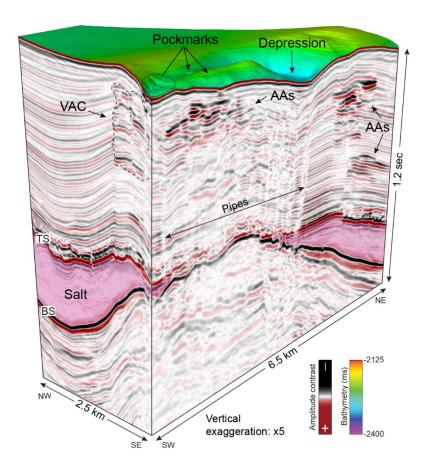


Fig.9 Perspective view of pipe cluster originating from a Latakia thrust anticline. Pockmarks occur on the seafloor within a depressed area directly overlying the pipes. The pipes are located only at the anticline culmination where salt occurs. The fluids migrate laterally in the salt overburden forming VACs. TS: top-salt, BS: base-salt, AAs: amplitude anomalies, VAC: vertical anomaly cluster.

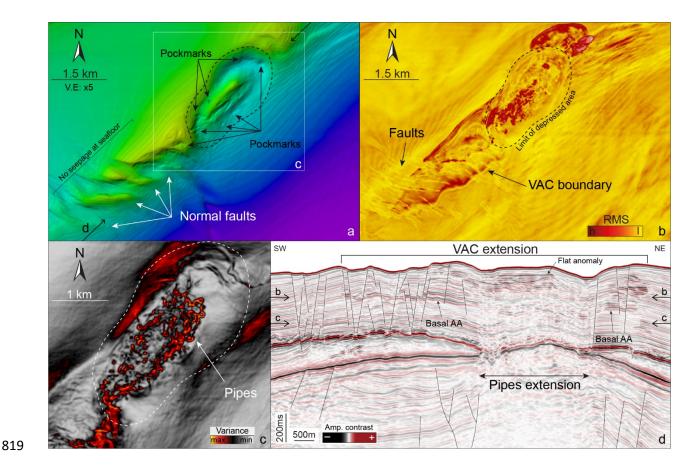


Fig. 10 a) seafloor bathymetry at the Latakia pipe cluster. The pockmarks are confined in the depressed zone (dashed area), while the graben area on the SW is barren of fluid emission features. Arrows indicate the location of seismic line of panel d. b) RMS calculated on time slice (see arrows in panel d for location). The RMS clearly images the lateral extent of the VAC above the anticline. c) variance attribute calculated on a time slice (see arrows in panel d for location) and showing the pipes cluster. d) Seismic cross-section through the pipes cluster showing the two systems of normal faults and the lateral extent of the VAC characterizing this structure. AAs: amplitude anomalies, VAC: vertical anomaly cluster.

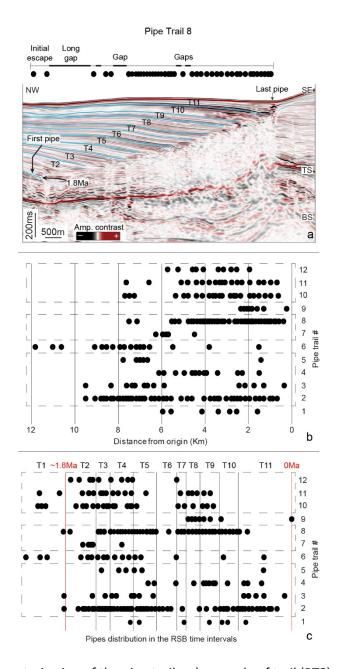


Fig. 11 Quantitative characterization of the pipe trails. a) example of trail (PT8) showing the relationship between the pipes distribution and the RSB time intervals. b) horizontal distance of each pipe in a trail (black dots) from their emission point at the anticlines crest. The dashed boxes group the trails originating from the same sub-salt anticline. c) distribution of the pipes within trails according to their occurrence into the time intervals (T1-T11) calculated though RSB analysis. In figure, the length of the time intervals is displayed according to that of the anticline where PT2-5 occur.

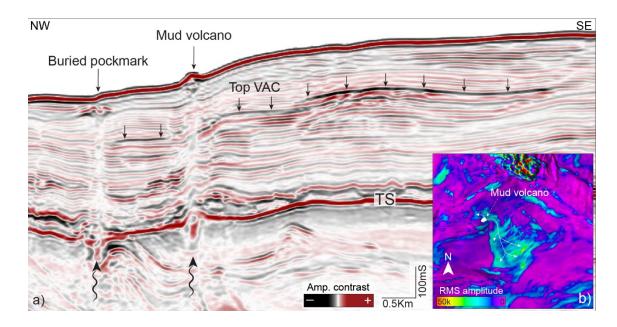


Fig. 12 a) vertical anomaly cluster originating from a mud volcano feeder pipe, which promotes the lateral up-dip fluid diffusion in the hosting sediment. b) RMS calculated on the VAC top to show the lateral extent of the amplitude anomaly and its origin from the mud volcano.

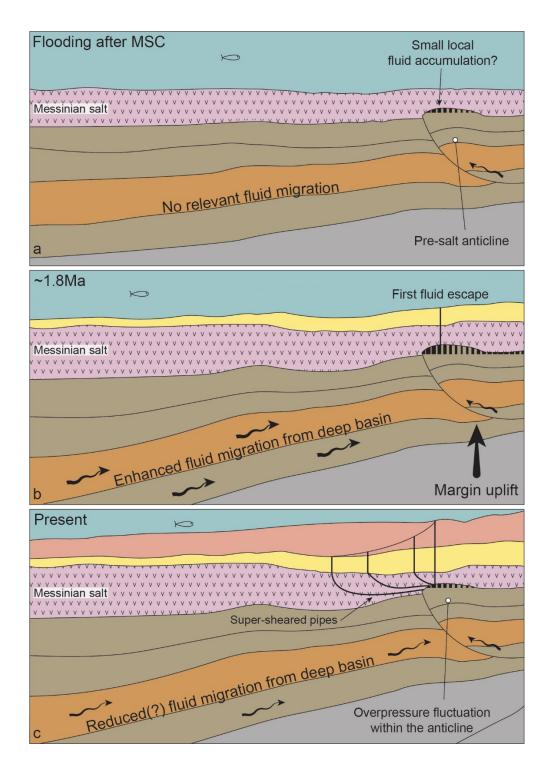


Fig. 13 Sketch of pipe trails evolution. An increased uplift of the Levant margin at c. 1.8Ma triggered enhanced fluid migration towards the sub-salt anticlines from the deeper areas of the basin (b). As consequence, supra-lithostatic overpressure formed inside the anticlines leasing to hydrofracture and the formation of the first pipes. During the subsequent period and until present, local processes govern overpressure buildup and the formation of cross-evaporite fluid escape.

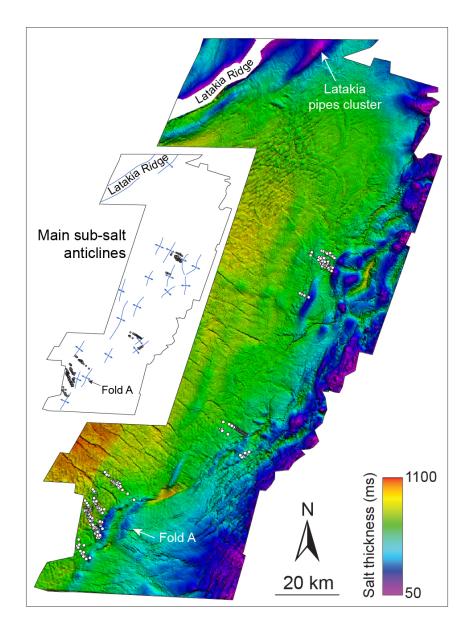


Fig. 14 Isopach map of the Messinian salt. The pipe trails constantly originate from the top of anticlines where the salt thickness is reduced.

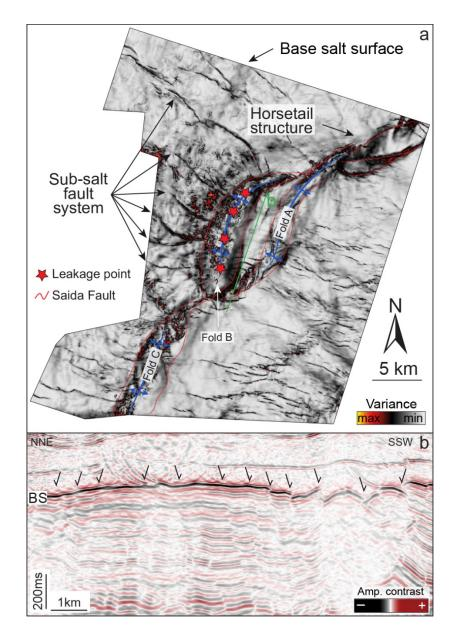


Fig. 15 a) variance attribute calculate on bas-salt surface to evidence the Saida-Tyr structure and showing the interaction of the sub-salt fault system with the fold B (see also panel b). The location of fluid leakage points supports the hypothesis that the faults are barrier to fluid movement and form a compartmentalized reservoir, which parts experienced fairly independent fluid charge and discharge histories.