1 **Title**

- 2 Paleotsunami record of the past 4300 years in the complex coastal lake system of
- 3 Lake Cucao, Chiloé Island, south central Chile
- 4

5 Authors

Philipp Kempf^{1,2}, Jasper Moernaut³, Maarten Van Daele², Mario Pino⁴, Roberto
 Urrutia⁵, Marc De Batist²

8

9 Affiliations

- 10 1) Institute of Geological Sciences, Freie Universität Berlin, Berlin Germany
- 11 2) Renard Centre of Marine Geology, Ghent University, Gent, Belgium
- 12 3) Institute of Geology, University of Innsbruck, Innsbruck, Austria
- 13 4) Instituto de Ciencias de la Tierra, Universidad Austral de Chile, Valdivia, Chile
- 14 5) Centro EULA Chile, Universidad de Concepción, Concepción, Chile
- 15

16 Abstract

17 In CE 1960, Lake Cucao on Chiloé Island in south central Chile, was inundated by the tsunami of the Great Chilean Earthquake (M_w 9.5). The area of what is now the lake 18 19 basin is submerged since the end of the rapid postglacial sea level rise and may have 20 recorded tsunami inundations in its sedimentary record since then. Sub-bottom 21 profiles and side scan sonar data reveal a tidal delta with a crosscutting channel, 22 which controls the sedimentary environment in the coast-facing part of Lake Cucao. 23 The convergent pattern of sub-bottom reflections near this channel indicates that tidal 24 currents were active in the lake at least episodically since the formation of a major 25 unconformity with strong reflection amplitude, i.e. the onset of lacustrine 26 sedimentation. A radiocarbon date at the base of one of the 21 collected sediment 27 cores dates this reflector to ~3800 yrs BP. Little net vertical displacement in 28 combination with an outlet river channel that can act as a pathway for sediment 29 transport appears to have maintained the sensitivity of Lake Cucao to record tsunamis 30 in its sedimentary record. The sub-bottom profiles show a succession of antidunes, of 31 which the geometry is used to reconstruct the flow speed and depth of the flow that formed them to 6.8 m s⁻¹ and 4.8 m, respectively. The sedimentary record contains 15 32 33 clastic layers which are interpreted as tsunami deposits with a varying level of 34 confidence. The confidence level on the tsunami interpretation depends on five 35 criteria; there are site-specific criteria, i.e. i) high magnetic susceptibility of the sediment indicating high clastic content, ii) cross core correlation indicating 36 37 widespread deposition, iii) acoustic reflector correlation to the sedimentary record 38 (also indicating widespread deposition), and general criteria, e.g. iv) presence of mud 39 clasts, and v) age correlation to known paleotsunamis in the area. In this way 8 clastic

- 40 layers are interpreted as tsunami deposits with a high confidence level, 5 with a
- 41 medium confidence level and 2 with a relatively low confidence level. The
- 42 paleotsunami record of Lake Huelde, a mere 2 km north of Lake Cucao, contains 14
- 43 or 15 tsunami deposits in the same time interval, of which at least 10 can be
- 44 correlated. This study adds a long paleotsunami record on a coastline where extreme
- 45 tsunamis occur frequently and where long (>2000 yrs) paleotsunami records are still
- 46 sparse. This study underlines the many challenges and extraordinary advantages
- 47 associated to paleotsunami research on coastal lakes and demonstrates how
- 48 indispensable geophysical mapping and numerous coring sites can be in
- 49 understanding the depositional environment of dynamic coastal lakes for extracting
- 50 high-quality paleotsunami records.

51 Keywords

52 Tsunami deposits, lacustrine sediments, sub-bottom profiles, south central Chile, 53 coastal sediment dynamics.

54 **1 Introduction**

55 Long and continuous sedimentary records of infrequent large-scale tsunamis are 56 essential in characterising recurrence patterns - a requisite for reliable hazard 57 assessments. During the past decades the scientific means to research the sedimentary 58 record of tsunamis have grown in quantity and quality (Chagué-Goff et al., 2017, 59 2011). Linking tsunami deposits to tsunamis from documented history is a necessary 60 step to calibrate tools in paleotsunami research. However, the primary reason for 61 sedimentological investigations is to extend the historical record which is often not long enough to capture the variability in tsunami recurrence (Kempf et al., 2018). A 62 63 challenging task, because long and continuous sedimentary records in often highly 64 dynamic coastal areas are rare.

- 65 Written history in south central Chile begins with the Spanish invasion in CE 1541
- 66 (Cisternas et al., 2005; Lomnitz, 2004, 1970). In the ~500 years since then, four major
- 67 earthquakes were chronicled in the area between the Arauco peninsula (~37°S) and
- the Chile Triple Junction ($\sim 46^{\circ}$ S). The latest was the CE 1960 Great Chilean
- 69 Earthquake (M_w 9.5), notorious for being the strongest earthquake on instrumental
- record. The older events occurred in CE 1575, 1737 and 1837. According to damage
- reports, tsunamis damaged coastal towns in all but the CE 1737 earthquake.
- 72 Sedimentological investigations produced evidence for tsunami inundation for all
- three documented tsunamis in a multitude of coastal areas of Chile (Atwater et al.,
- 74 2013; Cisternas et al., 2017, 2005; Dura et al., 2015; Ely et al., 2014; Garrett et al.,
- 75 2015; Kempf et al., 2015; Nentwig et al., 2015; Reinhardt et al., 2010). In addition,
- six sites, i.e. Tirúa (Nentwig et al., 2018), Maullín (Cisternas et al., 2005), Caulle
- 77 (Atwater et al., 2013), Chucalén (Garrett et al., 2015), Cocotué (Cisternas et al., 2017)
- 78 and Lake Huelde (Kempf et al., 2017) are known to have recorded tsunami inundation
- 79 before written history began (Fig. 1). Of these six sites, only the Maullín and Lake
- 80 Huelde records extend the tsunami history past 1000 yrs BP, highlighting the need for
- 81 adequate sites that have recorded a long sedimentary tsunami record.

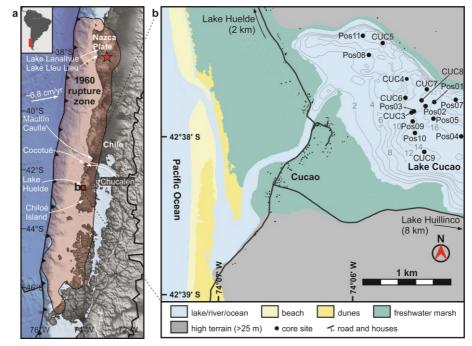


Figure 1: a) Topographic and bathymetric overview of south central Chile. The
digital elevation model is based on the ETOPO1 dataset (Amante and Eakins,
2009). The epicentre and the 1 m slip contour line representing the rupture zone

- 86 (Moreno et al., 2009) of the CE 1960 earthquake are drawn in red. Locations of
- 87 coastal sediment records discussed in the text are indicated in white; b) detailed
- 88 map of the study area. The geomorphological units are based on field
- 89 observations and are extended using satellite imagery (Google Earth). The lake
- 90 bathymetry map is based on side scan sonar bottom tracks (*Kempf et al.*, 2015).

91 One of the difficulties when researching tsunami deposits on millennial timescales, is 92 relative sea level change, which plays a key role in tsunami deposition and

- 93 preservation (Dura et al., 2016; Kelsey et al., 2015). Relative sea level rise creates the
- 94 needed accommodation for tsunami deposit preservation in coastal lowlands.
- 95 However, with too much relative sea level rise or fall or coastal erosion or
- 96 progradation, the shoreline displacement may shift the area of tsunami deposition in
- 97 respect to the previous tsunami deposit, which makes long and continuous
- 98 paleotsunami records from coastal lowlands rare. In contrast, coastal lakes can
- 99 provide excess accommodation and may be in a position with a stable sensitivity to
- 100 record tsunami inundation since the culmination of the early Holocene sea level rise.
- 101 This study partially builds on a chapter in the doctoral thesis of the first author
- 102 (Kempf, 2016). It presents a long and continuous sedimentary record from coastal
- 103 Lake Cucao, with multiple tsunami deposits reaching back to ~4300 yrs BP based on
- 104 a dense coverage of acoustic data and 21 sediment cores. The quality of the tsunami
- 105 record is assessed by evaluating the sedimentary environment, tsunami deposit
- 106 composition and age correlation with paleotsunamis in the region. The spatial
- 107 multiproxy approach allows us to assign a confidence level to the interpretation as
- 108 tsunami deposits, allowing a better evaluation of the temporal correlation of
- 109 paleotsunamis.

82

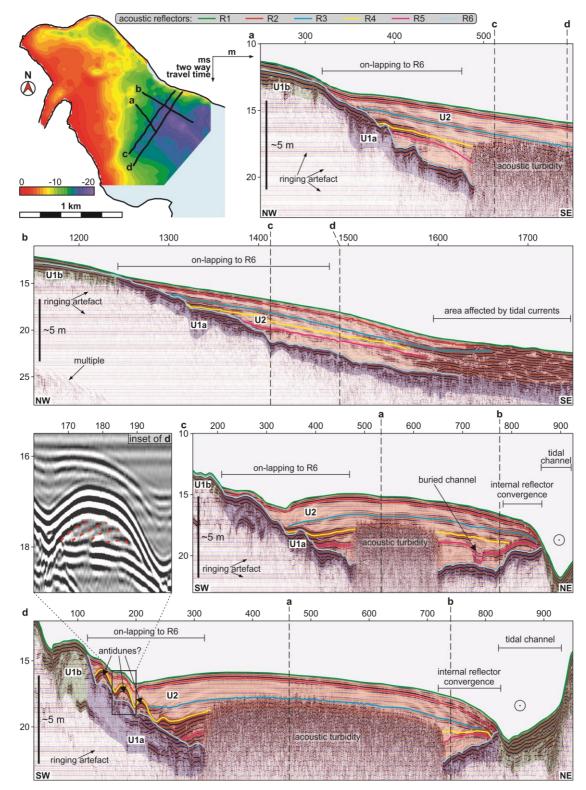


Figure 2: Sub-bottom profiles show the seismic stratigraphy of Lake Cucao with
seismic units U1a (blue), U1b (green) and U2 (red). Profiles a) and b) parallel
to the lake's long axis image the on-lapping of the internal acoustic reflectors
R1–R5 onto acoustic reflector R6. Profiles in cross-direction to the lake's long
axis c) and d) show down-lapping in the southeast and convergent internal
reflectors towards the tidal channel. Reflector R4 expresses three hummocks (see
inset), which are interpreted as antidunes.

118 **2 Setting**

Lake Cucao (74.09°W, 42.63°S) is a coastal lake located on the west coast of Chiloé
Island in south central Chile (Fig. 1a). It is connected to the Pacific Ocean by its

- 121 outlet river channel, which crosses the 1.3 km wide barrier of an up to 250 m wide
- beach, a narrow belt of active dunes followed by ancient dunes and pastures (Fig. 1b).
- 123 Lake Cucao is an elongated lake with its long axis in NW-SE direction of 7.9 km and
- 124 a width of ~1.5 km. It is 10.6 km^2 large and up to 25 m deep. It has a small catchment
- 125 to lake surface ratio of 3.1:1, because of the upstream adjacent Lake Huillinco. The
- 126 only direct riverine input is a small creek from the south in the eastern part. The outlet
- 127 channel of the lake facilitates water exchange between lake and ocean in both
- 128 directions, because the lake level lies in the intertidal zone (Kempf et al., 2015;
- 129 Villalobos et al., 2003). The daily exchange of water forms a stable saline bottom
- 130 water body in Lake Cucao and Lake Huillinco (Fig. 1) (Villalobos et al., 2003). With
- 131 the transport of water from the Pacific comes erosion, transport and deposition of
- 132 sediment, which produced a tidal delta around the outlet channel in Lake Cucao.
- 133 Active mega-ripples on the tidal delta and a crosscutting channel through the delta are
- the bedform expressions of relatively strong present-day tidal currents (Fig. 2 and 3)(Kempf et al., 2015).
- 136 **3 Methods**

137 *3.1 Acoustic imaging*

- 138 The complex sedimentary system around Lake Cucao's outlet, was imaged with a
- 139 Klein3000 side scan sonar, which uses 100 kHz and 500 kHz frequencies to produce a
- 140 50 m wide swath of the lake floor's acoustic reflectivity. The data was visualised with
- 141 SonarWizMap v4 and has been presented in detail in Kempf et al. (2015). Here, we
- 142 make use of the mapped mega-ripple crest outlines (Fig. 3).
- 143 We collected 25 km of high-resolution sub-bottom profiles with a 3.5 kHz
- 144 GeoAcoustics GeoPulse pinger in 71 lines. At 3.5 kHz, the vertical resolution is
- 145 between 10 and 20 cm. The data was visualised and interpreted with IHS Markit
- 146 Kingdom v8.8. We use the sub-bottom profiles to
- i) image the sedimentary architecture of the lake basin infill,
- 148 ii) to map geomorphologic features.
- 149 iii) to describe the general seismic stratigraphy,
- 150 iv) to determine coring sites,
- 151 v) to integrate the sediments cores with the acoustic data (ground truthing)

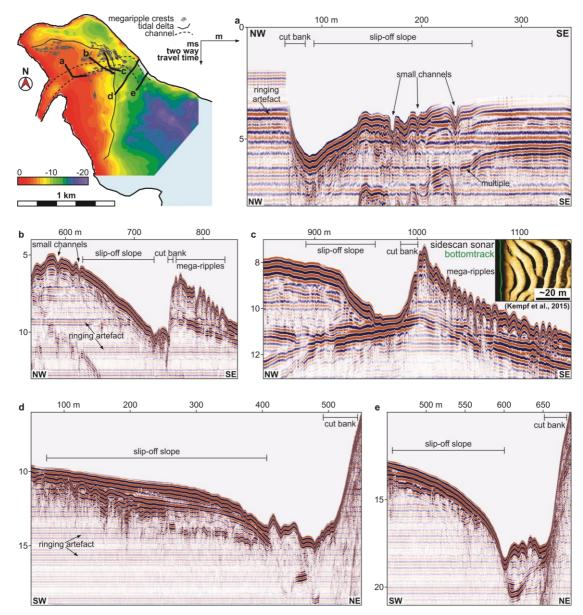


Figure 3: Sub-bottom profiles across the tidal channel expressing the asymmetry of
the channel with alternating slip-off slopes and cut banks. Tidal currents
produce mega-ripples outside the cut bank and small channels are present on the
upper bank of the slip-off slope.

157 **3.1** Sediment core analysis

152

158 In total, we cored at 21 locations in Lake Cucao, 9 of which were cored deeper than 2 159 m burial depth, with a maximum of ~8 m burial depth recovered. The top core section at each coring site is comprised of a gravity core, because gravity corers produce 160 161 relatively undisturbed near-surface sediment samples. Any deeper core sections were 162 obtained with a UWITEC hammer-driven piston corer. Deep and full recovery was 163 achieved by overlapping 3-m-long core sections to produce composite cores. Both types of cores have a 6 cm inner diameter. 164 165 Each split core was analysed with a multi-sensor core logger (Geotek MSCL) for

166 high-resolution line scan core surface imagery, gamma ray attenuation density

- 167 logging and magnetic susceptibility logging (Bartington MS2E point sensor). The
- 168 organic content was estimated using protocols in Heiri et al. (2001) for loss on
- 169 ignition to 550 °C. Some core sections were X-ray CT-scanned with a Siemens Flash
- 170 medical CT-scanner with a voxel size of $\sim 0.15 \times \sim 0.15 \times 0.6$ mm. Grain size
- 171 distributions were measured with a Malvern Mastersizer 2000 after treatment with 2
- 172 ml of 35% hydrogen peroxide to dissolve organic content (where necessary this step
- 173 was repeated), 1 ml of 10% nitric acid to dissolve calcareous content and 300 mg
- 174 sodium hexametaphosphate to prevent grain flocculation. Material for radiocarbon
- 175 dating was extracted by either identifying macrofossils or by wet-sieving 1 cm thick
- 176 slices of sediment and picking remains of plants and periostraca in the sieve (Tab. 1).
- 177 The age control is based on 7 radiocarbon dates (Tab. 1) and the results of Kempf et
- al. (2015), who identified the youngest clastic layer as the CE 1960 tsunami deposit
- by the means of ¹³⁷Cs and ²¹⁰Pb-dating. The radiocarbon dates were calibrated using
- 180 the southern hemisphere calibration curve SHCal13 (Hogg et al., 2013). The samples
- 181 are comprised of leaves, small plant fragments and periostraca of (probably) *Diplodon*
- 182 *chilensis* and fragments thereof. *Diplodon chilensis* is a freshwater species
- 183 (Valdovinos and Pedreros, 2007).
- 184 *Table 1: Radiocarbon data for fossil leaves, plant fragments and periostraca from*
- 185 composite core Pos04, which is used as the master core for the age-control of
 186 the Lake Cucao sedimentary record.

sample ID	core ID	section depth	core depth in event-free age model cm	material	lab ID	14Cage 14C yrs BP	14Cage error
CUCA10B-1.5	CUCA10B	1.5	142.5	shell fragment and plant fragments	LIBA-37365	26178	yrs 161
CUCA10B-51	CUCA10B	51	190	plant fragments	UBA-37369	5189	56
CUCA11A-52	CUCA11A	52	246	plant fragments	UBA37370	2360	63
CUCA11A-101.5	CUCA11A	101.5	285.5	plant and periostracum fragments	UBA-37368	2166	34
CUCA11B-22	CUCA11B	22	313	plant fragments	UBA-37367	2342	33
CUCA11B-91.5	CUCA11B	91.5	353.5	periostracum	UBA-37364	2829	38
CUCA12B-82.5	CUCA12B	82.5	504	leaf	UBA-21476	3445	34

188 **4 Results**

187

189 *4.1 Seismic stratigraphy*

190 Two seismostratigraphic units can be differentiated on sub-bottom data from Lake 191 Cucao, U1 and U2 (Kempf et al., 2015). U1 (a and b) includes the acoustic base of the sedimentary infill. They laterally merge into one another. U1a is covered by the lake's 192 193 sedimentary infill in relatively deep areas, whereas U1b is at least sporadically 194 reworked by tidal currents entering and exiting the lake in shallow areas near a tidal channel and not covered by lake infill (Fig. 2). U2 is the lacustrine sediment infill. 195 196 The basal contact of U2 to U1a creates an unconformity (reflector R6) characterized 197 by on-lapping reflector terminations towards the west. The internal reflector geometry 198 of U2 in the upper part (above reflector R4) is parallel to sub-parallel with a low-199 amplitude acoustic facies including infrequent high amplitude, continuous reflections.

(Fig. 2c). The lower part of U2 (below reflector R4) describes a more complex infill
 pattern with few internal unconformities.

202 The presence of shallow gas in the sediment of the central basin causes acoustic

203 turbidity, which blanks the internal reflector geometry of U2 at depths greater than

~1.5 m (2 ms two-way-travel time, TWT). In total, five parallel to sub-parallel

- 205 reflectors (R1–R5) can be traced within U2. R1 represents the lake floor and produces
- a continuous, strong reflection with decreasing amplitude towards the deeper lake
- basin in the southeast (Fig. 2). R2–R5 show high-amplitude, continuous internal
- 208 reflections and form on-laps to either R6 or to one of the other internal reflectors, e.g.
- 209 R4 on-laps to R5 in some areas. Of all internal reflectors, R4 has the highest reflection
- amplitude and marks the top of a hummocky paleo-surface in the south of the
- surveyed area (Fig. 2d). The hummocks are ~30 m long and ~1 m thick with up-slope
 dipping internal reflections. The two lowermost internal reflectors, R4 and R5, exhibit
- erosion of the underlying acoustically transparent lake sediment in the form of few

214 buried channels (Fig. 2c).

215 The tidal channel incises the shallow delta up to 3.5 m deep and ~100 m wide, at its

western end as a prolongation of the outlet river channel (Fig. 3a). The bathymetric

217 cross-profiles of the channel are asymmetric with a flatter slip-off slope and a steeper

- 218 cut bank of the channel (Fig. 3). The asymmetry alters along the channel. About 10 m
- 219 wide and 0.5 m deep incised channels are common on the upper slip-off slope. Mega-
- ripples with about 8 m ripple wavelength and ~0.4 m ripple height are abundant
- around the incised channel, with a concentric arrangement (Kempf et al., 2015).The
- channel continues towards the north-eastern shore (Fig. 3b, c) and bends southeastward to align with the long axis of the lake from where it continues parallel to the
- north-eastern shoreline (Fig. 3d, e). Towards the channel, the parallel to sub-parallel
- sedimentary infill of U2 (R1–R5) becomes convergent (Fig. 2c, d).

226 4.2 Lacustrine sedimentation

On the intertidal delta and in the crosscutting channel, i.e. areas where the top of U1b is at the lake floor, the sediment consists of a well-sorted medium to fine sand with mostly quartz, feldspar, hornblende and mica minerals (Fig. 4, e.g. core CUC7). The coarse and moderately to well sorted sand prevented penetration deeper than 20 cm with the coring equipment in these locations. This sand is mostly massive with some

- occurrences of 1 cm thick grey muddy layers. The magnetic susceptibility of this sand is very high, sometimes exceeding 1000×10^{-5} SI.
- 233 is very high, sometimes exceeding 1000×10^{-5} SI.
- 234 Sediment from the lake basin consists mostly of brown to black homogenous, poorly
- sorted organic-rich mud. The transition from black to brown mud can be gradual or
- sharp. In the case of sharp transitions, the brown mud is on top. The organic content
- for both black and brown mud is between 20 and 35 % and consists of seeds, fibrous
- 238 plant material, pollen and fragments of bivalve periostraca without the calcareous
- shell. The periostraca are sometimes fully preserved with distinct growth rings and are
- 240 probably from *Diplodon chilensis*, the most common freshwater clam in southern and

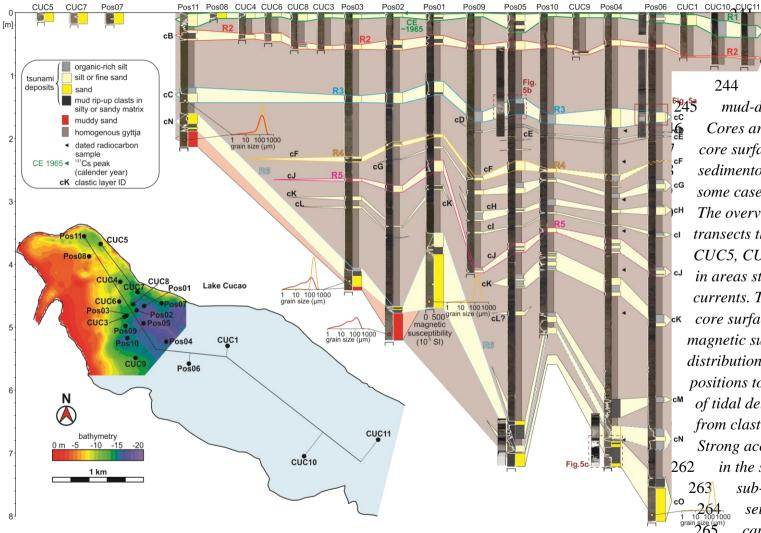


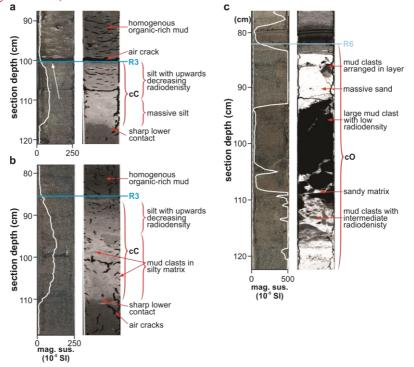
Figure 4: Core to core correlation of clastic 244 layers in the organic-rich mud-dominated lake sediments. *Cores are represented by a split* core surface image, a sedimentological core log and in some cases 2D slices of CT-scans. The overview map shows two core transects through the lake. Cores CUC5, CUC7 and Pos07 are located in areas strongly affected by tidal currents. The white line on the split ck core surface images represents magnetic susceptibility. Grain size distributions are shown in 7 different positions to differentiate muddy sand of tidal delta foresets (red lines) from clastic layers (orange lines). Strong acoustic reflectors are drawn in the same colour as they are on sub-bottom profiles. The 264 10 100 1000 grain size (um) 265 seismic to core correlation is captured in figure 6.

south central Chile. The organic-rich mud smells strongly of hydrogen sulphide when

cores are opened the first time (both during fieldwork and in the lab), indicating

hypoxic or anoxic conditions. The magnetic susceptibility is low between 0 and 40×10^{-5} GL (Ti = 4 = 1.5)

269 10⁻⁵ SI (Fig. 4 and 5).



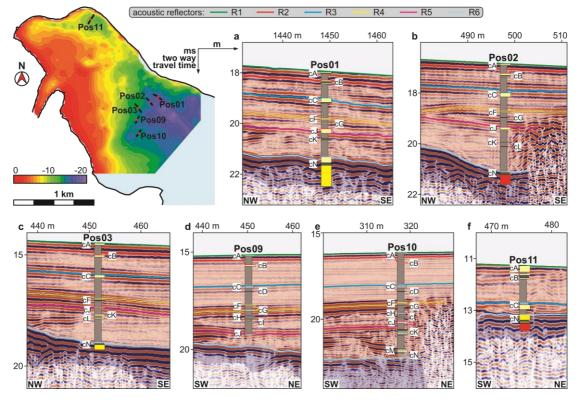
270

Figure 5: X-ray CT-scans of selected core sections. Lighter grey means higher
radiodensity. a) and b) CT-scans of clastic layer cC associated acoustic reflector
R3; c) clastic layer cN under acoustic reflector R6. All clastic layers exhibit a
sharp contact at the bottom. CT-scans in a) and b) show upwards decreasing
radiodensity. In b) and c) mud clasts with two differing CT-densities are
surrounded by silty (b) to sandy (c) matrix.

277 In all 9 long cores, there are 1 to 30 cm thick layers with high clastic content. The 278 medium silt to fine sand of the clastic layers is coarser than the clastic fraction of the 279 organic-rich mud below and above. However, the clastic layers always contain a 280 fraction of organic matter, too. The magnetic susceptibility signal of these layers ranges from relatively low, with values between 40 and 100×10^{-5} SI, to relatively 281 high, with values up to 500×10^{-5} SI and higher (Fig. 4 and 5). The clastic layers are 282 283 often visually indistinguishable from the organic-rich mud on the split core surface, 284 except for black to brown colour contrasts. CT-scans of the clastic layers reveal sharp 285 lower contacts with the highest radiodensity at the base, gradually decreasing upwards 286 (Fig. 5a, b). Some clastic layers bear 1 to 3 cm large mud clasts in a matrix of sand or silt. The mud clasts have lower radiodensity than the matrix and are discernible on 287 288 CT-scan as darker bodies (Fig. 5b). The mud clasts were difficult to impossible to 289 identify on split core surfaces except for clastic layer cN. All other mud clasts were identified on X-ray CT-scans. If the clastic layers are brown, then they often coincide 290 291 with a sharp colour transition from black to brown at their base. Some clastic layers 292 have recognisable characteristics, e.g. thickness, colour, shape of the magnetic

susceptibility log etc. that can be traced laterally throughout the basin. This way the easiest-to-trace clastic layers were correlated, helping with the correlation of the other

- clastic layers.
- 296 The clastic layers are labelled from cA to cO, where "c" stands for Lake Cucao and
- the capital letter is in alphabetical order down core. This is in analogy to the Lake
- Huelde record 2 km north of Lake Cucao, where similar layers interpreted as tsunami
- deposits, are labelled hC, hD, and so on to hQ (Kempf et al., 2017). The topmost
- 300 clastic layer in Lake Cucao was identified in Kempf et al. (Kempf et al., 2015) as the
- 301 tsunami deposit of the CE 1960 tsunami and will be called CE 1960, instead of cA.



302

Figure 6: Seismic to core correlation of the CE 1960 tsunami deposit (cA) and clastic
layers cB to cN (cO not represented on this figure) with strong acoustic

reflectors R1 to R6. The assumption of uniform p-wave velocity within the entire
lake infill and the piston coring process can cause minor offsets between cores
and acoustic reflectors on sub-bottom profiles.

308 Seven of 9 long cores contain the clastic layer cN in the lowest part of the

309 sedimentary record, which is markedly coarser (fine to medium sand) and exhibits

310 higher magnetic susceptibility values than the other clastic layers, with peaks up to

- 311 2500×10^{-5} SI. Like in all other clastic layers, the sand of cN does not contain mica.
- 312 The lack of mica distinguishes the sand of the clastic layers from the sand in samples
- from the tidal delta and the crosscutting channel (Kempf et al., 2015). In cN, intervals
- of well-sorted massive sands are intercalated with intervals of mud clasts in a sandy
- 315 matrix. The mud clasts can exceed the size of the core liner (6 cm) and are up to 11
- 316 cm thick. Smaller mud clasts are often arranged along horizons (Fig. 5c). Based on
- 317 the radiodensity of the mud clasts, two types can be differentiated; one type with a

- 318 low radiodensity (black) and one type with an intermediate radiodensity (dark grey)
- 319 (Fig. 5c). The sand of the matrix and intervals of massive sand contain grains of
- 320 orthoclase, plagioclase, quartz, iron oxides (responsible for the high magnetic
- susceptibility), hornblende and rarely zircon, as well as lithic grains. The same 321
- 322 composition of sand is reported for the CE 1960 deposit in Lake Cucao and Lake
- 323 Huelde and for the beach sand and dunes sand between Lake Cucao and the Pacific
- 324 Ocean (Kempf et al., 2015).
- 325 Three cores (Pos02, Pos03 and Pos11) contain poorly sorted, muddy sand at their base
- 326 (Fig. 4). The muddy content makes this sand distinctly different in grain size from the

327 well-sorted sand in the coarser clastic layers, e.g. clastic layers cC and cN. It consists

- 328 of the same minerals and lithic grains as the sand on the tidal delta and in the channel.
- 329
- 4.3 Sub-bottom profiles to core correlation

330 Six of the long cores were projected on sub-bottom profiles that show acoustic 331 penetration of the entire seismic unit U2 (Fig. 6). The correlation between cores and 332 the sub-bottom profiles is performed under the assumption of a constant p-wave 333 velocity in the entire sedimentary sequence and no vertical deformation during 334 hammer-driven piston coring and then tying key marker layer with the sub-bottom 335 profile. Realistically, variability in p-wave velocity is expected to produce minor

- 336 offsets. The vertical deformation during hammer coring will cause net compression
- 337 and wave action on the lake while coring can cause extension, which will likely be
- heterogenous and may produce significantly larger offsets. Some offsets are indicated 338
- 339 on the sub-bottom profiles to core correlation (Fig. 6).
- 340 The six reflectors of U2 (R1 to R6) can all be confidently correlated to clastic layers 341 in the cores (Fig. 4). The top of the CE 1960 tsunami deposit is buried by ≤ 3 cm of 342 lacustrine sediment in the western part of Lake Cucao (Kempf et al., 2015), which is 343 below the vertical resolution of the sub-bottom profiles (vertical resolution between 10 and 20 cm). R1, the uppermost strong reflector therefore correlates to the lake 344 345 floor as well as the top of the CE 1960 tsunami deposit. R2 correlates to clastic layer 346 cB. However, R2 is so close to the lake floor and R1 reflection, that interference of 347 reflections may lead to a poor identification of R2 in most cases. R3 correlates to cC, 348 R4 to cF and R5 to cJ, which are major traceable clastic layers in the sedimentary 349 record of Lake Cucao. They tend to be especially thick and coarse, and are 350 represented in most or all cores containing that specific stratigraphic interval. R6 is 351 the reflector that sticks out, because reflectors R2 to R5 on-lap to it. Even though a 352 spatial feature such as on-lapping is difficult to observe by comparison of multiple 353 cores, clastic layers cF to cM appear to on-lap to cN (Fig. 4). Because of its 354 stratigraphic position, the on-lapping and the strong sedimentary contrast between 355 organic-rich mud and the medium sand of clastic layer cN, we correlate the high-
- 356 amplitude reflector R6 to the coarse clastic layer cN (Tab. 2).
- 357

Table 2: Summary of confidence levels for the interpretation of tsunami deposits for
each clastic layer in Lake Cucao, with age and age-correlation to a known
tsunami, maximum magnetic susceptibility, traceability of the clastic layers
throughout the sedimentary record, correlation to acoustic reflections and
content of mud rip-up clasts.

event name	median age (95% age interval)	potential age- correlation to published tsunami deposits	max. magnetic susceptibility	traceability in the sedimentary record	correlated to acoustic reflector	mud rip-up clasts	confidence level
				represented in cores/cores reaching			
cA/CE 1960	yrs BP -7 (-11 to -5)		(10^-5 SI) 677	this depth interval	R1		high
cB	287 (185 - 418)	yes ves	695	18/18 17/17	R1 R2	yes	high high
сС	1081 (894 - 1274)	maybe	1601	9/9	R3	yes	high
cD	1226 (1031 - 1418	ves	57	5/8	-	not observed	medium
cE	1274 (1079 - 1466)	maybe	51	2/8	_	not observed	low
cF	1656 (1454 - 1656)	ves	581	8/8	- R4	ves	high
cG	1825 (1624 - 1986)	,	431	7/8	-	not observed	medium
cH	1962 (1765 - 2109)	ves	202	5/8	_	not observed	medium
cl	2099 (1914 - 2213)	no	335	5/8		not observed	medium
cl	2254 (2077 - 2322)	ves	306	8/8	- R5	ves	high
cK	2530 (2378 - 2662)	ves	300	7/7	-	ves	high
cL	2883 (2670 - 3001)	no	92	3/7		not observed	low
cM	3699 (3530 - 3906)	ves	585	4/4			high
cN	3783 (3612 - 3994)	ves	2269	8/8	- R6	yes	high
cO (in model)	3798 (3626 - 4011)	no	1656	3/3	-	not observed	medium
	4101 (3959 - 4344)	"	"		-	"	"

363

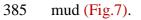
364 *4.4 Age control*

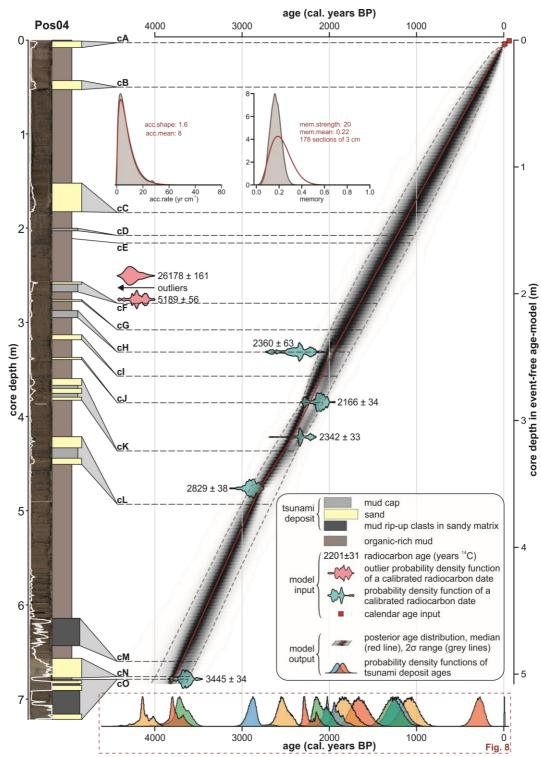
The clastic layers exhibit characteristics of abrupt deposition, e.g. sharp lower contacts, mud clasts and decreasing upwards radiodensity, which often reflects fining upwards (cf. Van Daele et al., 2014). The intervals of the clastic layers are therefore likely to have been deposited with a different accumulation rate from the rest of the sedimentary record, most likely quasi-instantaneously.

We used composite core Pos04 to develop an age-depth model for Lake Cucao. Theprior age-depth information consists of the following data and considerations:

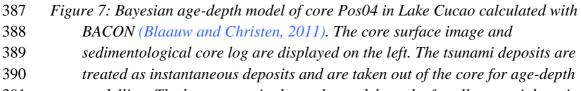
- i) radionuclide data that identified the CE 1960 tsunami deposit (Kempf et al., 2015)
- 374 ii) 7 radiocarbon dates (Tab. 1)
- iii) clastic layers were treated as instantaneous deposits, i.e. they were taken
 out of the core for age-depth modelling
- iv) the sediment is a lacustrine sedimentary sequence, so we assume a
 relatively stable sedimentation. This is supported by the uniform nature of
 the sediment sequence with parallel reflections on sub-bottom profiles at
 the core site.
- 381 All age-depth information of Pos04 was fed into the autoregressive Bayesian age-
- depth modelling algorithm BACON (Blaauw and Christen, 2011). The parameters
- 383 were adjusted to divide the core into 178 sections of 3 cm and to reflect the relatively

384 stable lake environment, i.e. continuous sedimentation of the organic-rich lacustrine









- 391 modelling. The bottom x-axis shows the model results for all tsunami deposits as
- 392 *coloured age distributions.*

- 393 The model output shows that there are two obvious outliers, i.e. extreme age
- reversals, among the radiocarbon dates (samples CUCA10B-1.5 and CUCA10B-51),
- 395 which were neglected by the age-depth algorithm for making the age-depth model.
- 396 From the resulting age-depth model we extracted the age probability distributions of
- all clastic layers that were treated as instantaneous deposits (Fig. 7). The problem
- 398 connected to the relatively long interval of interpolation between the core top and the
- 399 shallowest radiocarbon date (2360 \pm 63 yrs BP) is minimised by the relatively stable
- 400 sedimentary environment at core site Pos04.
- 401 The assumption of relatively stable accumulation rates in Pos04 (iv) appears to fail
- 402 only at the lowest end of the sedimentary record (between clastic layers cN and cO).
- 403 This becomes evident when comparing the 2 cm thick organic-rich mud interval in
- 404 core Pos04 with the 43.5 cm thick organic-rich mud interval of the same stratigraphic
- 405 position in core Pos06. The age-depth model on core Pos04 likely underestimates the
- 406 time difference between clastic layers cN and cO. Using the average accumulation
- 407 rate of the entire record down to clastic layer cN of ~ 1.31 mm yr⁻¹ (502 cm of
- 408 sediment accumulation in 3845 years), clastic layer cO is probably ~330 years older
- than clastic layer cN.

410 **5 Discussion**

411 5.1 Antidunes as a product of tsunami inundation in Lake Cucao

- 412 The hummocks with the up-slope dipping internal reflectors underneath R4 (clastic
- 413 layer cF) are interpreted as antidunes due to their height and length in combination
- 414 with the up-slope dipping internal reflectors. Antidunes form in the upper stage
- 415 supercritical flow regime. The wavelength of antidunes is related to the wavelength of
- 416 the standing wave that produced them (Allen, 1984), which in turn is proportional to
- 417 the square of the flow speed during formation (Kennedy, 1963). The resulting
- 418 relationship between flow speed and wavelength of the antidune bedform is described
- 419 by Carling (2009) with

$$420 \qquad U = \sqrt{\frac{g L_a}{2\pi}} \tag{1}$$

- 421 Where U is the flow speed, g the gravitational acceleration on earth and L_a the
- 422 average wavelength in a train of antidune bedforms. The flow depth d in dependence 423 on average wavelength is expressed by

$$424 \qquad d = \frac{L_a}{2\pi} \tag{2}$$

- 425 According to equation (1) the flow speed during antidune formation was $\sim 6.8 \text{ m s}^{-1}$
- 426 (24.6 km h^{-1}) and according to equation (2) the flow depth was ~4.8 m. Both
- 427 dimensions compare well with directly measured flow properties of recent large-scale
- 428 tsunami inundations (cf. Fritz et al., 2012). The location of the antidunes suggests that
- 429 the freshwater marsh, which now accommodates most inhabitants of the village of
- 430 Cucao was washed over by strong, certainly destructive water currents. Despite their
- 431 size, antidunes form relatively quickly once supercritical flow develops. However,

432 with three antidunes of similar shape and size, we argue that supercritical flow was

433 well developed, steady and sustained.

434 5.2 Age control and accumulation rate variability in Lake Cucao

435 There is no overall strong spatial variability in accumulation rate between long cores 436 from the western part of the basin, which is indicated by sub-parallel clastic layers in

- 437 the core to core correlation. This is confirmed by parallel to sub-parallel reflectors R1
- 438 to R5 on sub-bottom profiles (Fig. 2a, b).

439 There are three exceptions, which are

- 440 i) confined areas of erosional truncation in form of small channels (Fig. 2c),
- 441 ii) the area close to the crosscutting channel along the north-eastern side of
 442 the lake, where the sedimentary infill becomes significantly thinner or is
 443 non-existent (Fig. 2c, d), and
- the deepest part of most long cores, where the strata form on-laps (thisincludes the age-depth modelled core Pos04 between cN and cO).
- 446 All long core sites avoid the areas of i) and ii).
- 447 In short cores CUC10 and CUC11, located 2–3 km southeast of most other cores (Fig.
- 448 4), and where tidal currents are probably weaker or absent, up to 21 cm of organic-
- rich mud accumulated above the CE 1960 tsunami deposit. This thickness is
- 450 comparable to 20–30 cm of post-1960 sediment accumulation in Lake Huelde (Kempf
- 451 et al., 2015), which is currently unaffected by tidal currents. In all other cores further
- 452 west in Lake Cucao the same interval is either ≤ 4 cm thick or missing, showing non-
- deposition or episodes of erosion in the post-1960 lake environment in the ocean-proximal area of the lake.
- 455 The age-control of the last 2000 yrs relies strongly on the assumption of stable
- 456 accumulation rates between the CE 1960 tsunami deposit and the uppermost useful
- 457 radiocarbon date at 246 cm (event-free core depth) (Fig. 7, Tab. 1). Cores and sub-
- bottom profiles justify this interpolation, because of the uniform stratigraphy with
- little lateral variability in this part of the stratigraphic record of U2 near the coring sitePos04.

461 Chronologies of other regional paleotsunami and paleoseismic records from south 462 central Chile are based on similar primary age-depth information, i.e. on radiocarbon

- dates of plants flattened by the tsunami, rootlets in soil, terrestrial plant fragments
 from the pre- and post-tsunami lacustrine sediment and tephras (Atwater et al., 2013;
- 465 Cisternas et al., 2017, 2005; Garrett et al., 2015; Kempf et al., 2017; Moernaut et al.,
- 466 2018, 2014). The uncertainty intervals of tsunami ages in the Lake Cucao record are
- 467 greater than the uncertainty intervals of the tsunami ages of, for example, the
- 468 paleotsunami record of Lake Huelde. Nevertheless, the Lake Cucao ages correlate
- 469 well with regional paleotsunami records (Fig. 8). The age-control can be considered
- 470 of comparable quality.
- 471

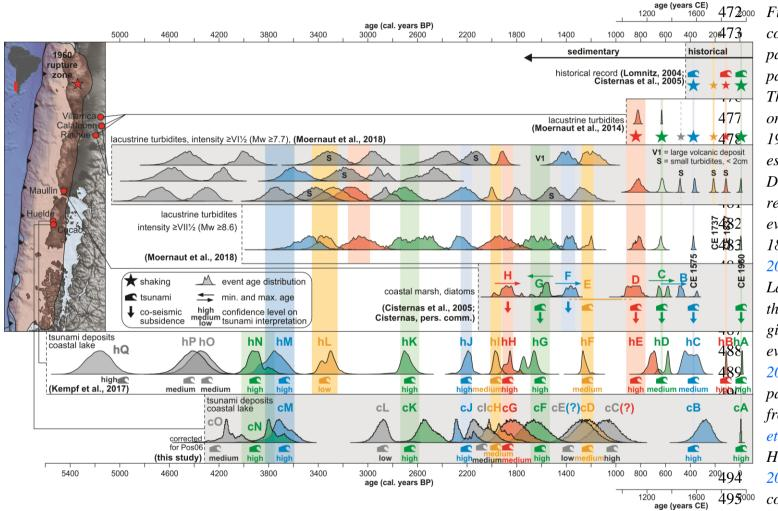


Figure 8: Regional correlation of paleoseismic and paleotsunami records. The instrumental record only includes the CE 1960 event and is not especially listed here. Documented history reveals three more large events in CE1575, 1737, 1837 (Cisternas et al., 2005; Lomnitz, 2004). Lacustrine turbidites from the Chilean lake district give paleoseismic evidence (Moernaut et al., 2018, 2014). The paleotsunami records from Maullín (Cisternas et al., 2005) and Lake Huelde (Kempf et al., 2017) offer the direct comparisons between

496 tsunami deposits. The age of cO is here corrected by 330 yrs because of the regular organic-rich lacustrine sediment between cN and cO in core
497 Pos06 (in contrast to core Pos04 for which the age-depth model was made).

498 5.3 Age of the crosscutting channel and constraints on Lake Cucao's vertical 499 displacement history

500 Coastal areas on subduction zones are known to be prone to vertical deformation throughout the seismic cycle (Wesson et al., 2015). The CE 1960 Great Chilean 501 502 Earthquake caused the area around Lake Cucao to subside co-seismically by ~1 m (Plafker and Savage, 1970), which put Lake Cucao into an intertidal position, if the 503 504 lake level was not already in the intertidal zone before. The subsidence of ~1 m may 505 have intensified the tidal currents, which would explain the limited post-CE 1960 sedimentation in all but the most distal coring sites. The tidal currents entering the 506 507 lake during high tide are continuing to form the intertidal delta, the crosscutting 508 channel and the mega-ripples. Given that the sedimentary record below the CE 1960 509 tsunami deposit appears to have stable accumulation rates, we argue that the vertical

- 510 position of the river channel in relation to the relative sea level is probably at an
- 511 extreme low at present in respect to the last 4300 yrs.
- 512 If the channel would be a recently formed feature, it would truncate the mostly
- 513 parallel to sub-parallel internal reflectors of seismic unit U2. This is not the case; all
- 514 internal reflectors, R1 to R5, in U2 converge towards the channel (Fig. 2c), which
- 515 indicates that intertidal currents were active at least episodically during the period
- 516 represented by the sedimentary infill visible on sub-bottom profiles. This constrains
- 517 the net vertical displacement of Lake Cucao in the last 4300 yrs to a narrow window
- 518 around its current position.
- 519 Additionally, river channels play a primary role in connecting the ocean with coastal
- 520 lakes during tsunami inundation (Kempf et al., 2017, 2015). Consequently, regardless
- 521 of the exact position of the coastline and river channel migrations, Lake Cucao may
- 522 have been a reliable tsunami recorder with relatively stable sensitivity to tsunami
- 523 inundation in the past 4300 yrs and potentially longer.

524 5.4 Identifying tsunami deposits in the Lake Cucao sedimentary record

- 525 The clastic layers share similar sedimentary characteristics to the tsunami deposit of
- 526 CE 1960. However, other causative processes must be excluded before a tsunami
- 527 origin can be assigned. Tsunami deposits have several sedimentary characteristics,
- 528 most are site-specific, and few are unique to tsunami deposits. For example,
- 529 landwards thinning and landward fining sand sheets can be produced by storm surges
- and tsunamis alike (Kortekaas and Dawson, 2007). However, the relatively distant
- inland location (~1.3 km between ocean and lake) makes storm deposition in Lake
- 532 Cucao unlikely. While storms occur on the south central Chilean coast, the tropical
- 533 cyclones with the potential to create deposits kilometres inland and in coastal lakes,
- have not been documented and are unlikely to happen, even under strong El Niño
- 535 conditions (Fedorov et al., 2010).
- 536 Excluding competing hypotheses for the formation of similar layers is equally
- 537 valuable. For Lake Cucao we can, for example, exclude flood turbidites, which are
- not uncommon in Chilean lakes (e.g. Van Daele et al., 2019), because upstream

- adjacent Lake Huillinco traps riverine flood input to Lake Cucao, which reduces the
 direct riverine input to Lake Cucao to a small creek that enters Lake Cucao from the
 south in its eastern part. The small creek does not have a large enough catchment to
 produce lake-wide flood turbidites. And if it were to produce flood turbidites the
- 543 fining of sediment would be away from the inflow of the creek, i.e. east to west in the
- 544 study area and not west to east.
- 545 We define the following five criteria for the sedimentary environment of Lake Cucao,
- which are either indicative of tsunami deposition or can be used to exclude otherprocesses.
- 548 i) High magnetic susceptibility – Magnetic susceptibility is controlled by the ferrimagnetic mineral content of the sediment. High magnetic susceptibility in 549 Lake Cucao means the sediment contains iron oxides (i.e. hematite and 550 551 magnetite). The concentrations of ferrimagnetic minerals in the basin of Lake 552 Cucao can be increased by organic matter depletion, compaction or by 553 deposition of iron oxides. The low magnetic susceptibility values of organic-554 rich mud and the sometimes extremely high values of magnetic susceptibility in the clastic layers suggest that the layers with high magnetic susceptibility 555 556 values are from extra-lacustrine sources. Processes that could provide such a 557 sediment source are limited to lake-inundating events, such as storms and 558 tsunamis. This effect has been described for the CE 1960 tsunami deposit 559 (Kempf et al., 2015).
- 560 ii) Traceability in the sedimentary record – Tsunami deposits in coastal lakes are spatially variable in thickness (Kelsey et al., 2005; Kempf et al., 2017). 561 562 However, tsunami deposits are often continuous deposits to where they wedge out towards their maximum lateral extent. When tsunamis inundate coastal 563 564 lakes, the water flow contains and deposits sand, remobilises muddy lake 565 sediment and redistributes it within the lake basin. Areas beyond the zone of sandy deposition can receive exclusively muddy tsunami sediment (Kelsey et 566 al., 2005; Kempf et al., 2017, 2015). Therefore, tsunami deposits should be 567 568 traceable in the sedimentary record throughout large areas of the lake, if not the entire lake basin. The criterion is given as a fraction of the number of 569 570 cores, in which the clastic layer is observed over the number of cores, in 571 which the stratigraphic interval of the clastic layer in question was recovered. 572 Complete or nearly complete representation in the sedimentary archive is 573 treated as indicative for tsunami deposition (Fig. 4).
- iii) Acoustic reflector correlation The six strong reflectors (R1–R6) on the subbottom profiles represent strong contrasts in acoustic impedance, i.e.
 differences in p-wave velocity and/or density. In an organic-rich muddominated environment high acoustic impedance contrast can be associated
 with clastic layers. Not every clastic layer will necessarily produce a highamplitude reflector, but if a clastic layer can be correlated to a basin-wide
 high-amplitude acoustic reflector, then this points towards basin wide

- 581distribution and high clastic content, which is expected from a tsunami582deposit.
- iv) Mud rip-up clasts We interpret the mud clasts as mud rip-up clasts. Mud rip-583 up clasts are generated by high-energy processes in otherwise low-energy 584 585 environments. In sub-aquatic landslides, mud rip-up clasts occur on the 586 spectrum of disintegration of the sliding sediment from slumps, to debris flows, to turbidity currents (cf. Lee et al., 2013). Onshore landslides that 587 588 impact muddy fjord sediment have also produced mud rip-up clasts, which may show paleo flow direction by imbrication (Van Daele et al., 2014). In 589 fluvial systems mud rip-up clasts are associated with cut bank collapses of 590 591 muddy soils. In coastal environments, like marshes, mud rip-up clasts are commonly associated with tsunami deposition (Peters et al., 2007), however, 592 593 storm surges reportedly can produce mud rip-up clasts, too (Phantuwongraj et 594 al., 2013). In Lake Cucao, two types of mud rip-up clasts can be differentiated 595 by their radiodensity. One type has the same radiodensity as the lacustrine organic-rich mud and is interpreted as such. The other type has higher 596 597 radiodensity and could represent soil from the lake-surrounding marshes. 598 Similar variations in mud rip-up clasts were described in trenches on the Chilean main land near Maullín (Atwater et al., 2013). Specifically for Lake 599 600 Cucao, the presence of both types of mud rip-up clasts excludes strong tidal 601 currents and slope failure turbidites. Tidal currents could work similarly to fluvial systems with regard to the erosional process for the source material of 602
- mud rip-up clasts and to the depositional process of clastic layers. 603 604 v) Age-correlation – Megathrust earthquake-induced tsunamis hit long stretches of coastline. Tsunami deposits can be correlated over long distances using 605 606 their chronology (Cisternas et al., 2017; Peters et al., 2007). If a clastic layer 607 correlates in age to an identified tsunami deposit elsewhere in south central 608 Chile, then this corroborates the interpretation as a tsunami deposit. In the 609 Lake Cucao sedimentary record, the interpretation of the CE 1960 tsunami deposit was partially based on such an age correlation. Downcore, age-610 611 correlation with the Lake Huelde sedimentary record (Kempf et al., 2017) is 612 especially interesting, because of the lakes' proximity (2 km) to each other and the similarity of the paleotsunami record, despite the difference in lacustrine 613 614 sedimentary environments.
- Two of the 15 clastic layers (cE, and cL) fulfil only one or no criterion at all. The confidence of an interpretation as a tsunami deposit in these cases is low, however, a tsunami origin is probably still the most favourable hypothesis (Tab. 2). Eight clastic layers fulfil three or more criteria and the confidence level for interpreting these layers as tsunami deposits is high. The remaining 5 clastic layers fulfil two criteria sufficiently and receive a medium confidence level.
- The Lake Cucao record potentially matches with 10 regionally known paleotsunami
 and paleoseismic events (Fig. 8, Tab. 3). Additionally, deposit cC matches to some
 extent with deposit hE in Lake Huelde and event D in Maullín, but weaker age control

624 in the Lake Cucao record for the last ~2000 yrs may inhibit a conclusive correlation.

The confidence level for both event deposit hE and cC are high, which supports the

626 hypothesis of same origin, because in no other instance is there a high confidence

627 tsunami deposit in Lake Huelde without a matching tsunami deposit in Lake Cucao

and vice versa. The only exception is the cryptic CE 1837 tsunami deposit, that was

629 recognised in Lake Huelde by IRSL dating (Kempf et al., 2015).

630	Table 3: Regional	age-correlation	of paleotsunami ai	nd paleoseismic events.
-----	-------------------	-----------------	--------------------	-------------------------

historical record	Cucao	Huelde	Maullín	Rinihue Calafquen Villarrica
	name in record	name in record		
year of event	(confidence level)	(confidence level)	name in record	correlating event
1960	cA (high)	hA (high)	Α	yes
1837	-	hB (high)	-	yes
1737	-	-	-	yes
1575	cB (high)	hC (medium)	В	yes
beyond record	-	hD (medium)	С	yes
	cC (high) (?)	hE (high)	D	yes
	cD (medium)	hF (medium)	E	yes
	cE (low) (?)	-	F	(?)
	cF (high)	hG (high)	G	yes
	cG (medium)	hH (high)	Н	yes
	cH (medium)	hl (medium)	beyond record	yes
	cl (medium)	-		(?)
	cJ (high)	hJ (high)		yes
	cK (high)	hK (high)		yes
	cL (low)	-		no
	-	hL (low)		yes
	cM (high)	hM (high)		yes
	cN (high)	hN (high)		(?)
	cO (medium)	-		(?)
	beyond record	hO (medium)		(?)
		hP (medium)		(?)
		hQ (high)		beyond record

631

632 Deposit cE matches well with event F in Maullín, however, Lake Huelde does not
 633 record tsunami deposition in this period and in Maullín the event was only recognised

by co-seismic subsidence and not with a tsunami deposit (Tab. 3) (Cisternas et al.,

635 2005; Kempf et al., 2017). Either Lake Cucao was relatively sensitive to tsunami

inundation at the time and recorded a minor tsunami that had no sedimentary impact

637 in Maullín, Lake Huelde and other regional paleotsunami records. Or as the low

638 confidence level denotes, deposit cE is potentially not a tsunami deposit.

639 Both deposits cL and hL have only a minor sedimentary imprint in Lake Cucao and

640 Lake Huelde, respectively, with low confidence level on the interpretation as tsunami

641 deposits (cf. Kempf et al., 2017). If either deposit is a tsunami deposit, then the origin

642 is probably a minor tsunami. The age-depth modelling in both records does not match

- the two deposits, so that it can be concluded that they are most likely not from thesame event.
- 645 In contrast, for example, deposits cK and hK from Lake Cucao and Lake Huelde,
- 646 respectively, share a similar clear (high confidence level), but not extreme
- 647 sedimentary imprint in their respective records. The age-depth models match the two
- 648 deposits, so it is likely that cK and hK were deposited during the same tsunami
- 649 inundation event.

650 5.5 Spatial perspective on tsunami deposits in a lake basin

Event maps (Figs. 9 and 10) that summarise the sedimentary characteristics of the
tsunami deposits visualise spatial trends of the tsunami deposits. The following
conclusions are supported by the spatial data.

- i) Mud rip-up clasts are limited to the proximal part of the lake basin (Fig.
 9). The tsunami deposit cO at core site Pos04 is the only exception. This
 trend seems plausible as it requires high energy water flow to erode and
 transport mud rip-up clasts. Dissipating energy in the fluid flow over
 distance would dictate that mud rip-up clasts would be the first particles to
 resist transport or remobilisation.
- For a large extent in the lake basin, tsunami deposits do not decrease in 660 ii) 661 thickness. This contradicts the spatial trend in onshore tsunami deposits, 662 where tsunami deposit thickness is influenced by the onshore morphology and tends to decrease with increasing run-up distance (Goto et al., 2014). 663 This study has thickness data along up to \sim 3 km of inundation distance. 664 Even for the tsunami deposit thickness data from CE 1960 and CE 1575 665 666 (cB) with a ~3 km long transect no decreasing trend in thickness can be recognised. Logically, in the most distal parts of the record the tsunami 667 668 deposit must wedge out, however, the core sites are not located in the area where this occurs. 669
- 670 iii) From the location where a tsunami deposit has a muddy component, the
 671 muddy characteristic in the tsunami deposits is always present in more
 672 distal locations. Examples are the tsunami deposits cF, cK or cM. This
 673 highlights one aspect of the reliability of coastal lakes to record tsunami
 674 deposits.
- 675 To record tsunami deposition over large parts of a lacustrine basin, muddy iv) grainsizes can be sufficient, e.g. tsunami deposit cD (Fig. 9). However, 676 detection of those deposits is more difficult, because of the similarities to 677 678 the surrounding regular lacustrine sediment. In the case of the muddy 679 tsunami deposits in Lake Cucao the magnetic susceptibility was enough to 680 indicate candidate clastic layers. In environments, where magnetic 681 susceptibility cannot be used, other methods need to be tested, e.g. XRF 682 scanning or a bio-marker analysis.

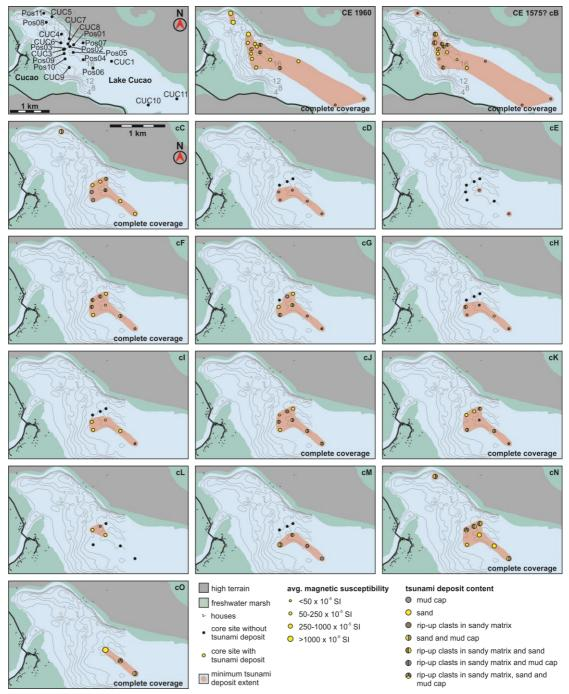




Figure 9: Event map of all tsunami deposit cA, i.e. CE 1960, to cO. The dots refer to
core sites that contain the stratigraphic interval in which the tsunami deposit is
located. Black dots mean the tsunami deposit was not detected. The size of the dot
is a function of the average magnetic susceptibility over the entire tsunami
deposit. The colour of the dot is a function of the sedimentary content of the
tsunami deposit. The red polygon depicts the lateral extent of the tsunami deposit.

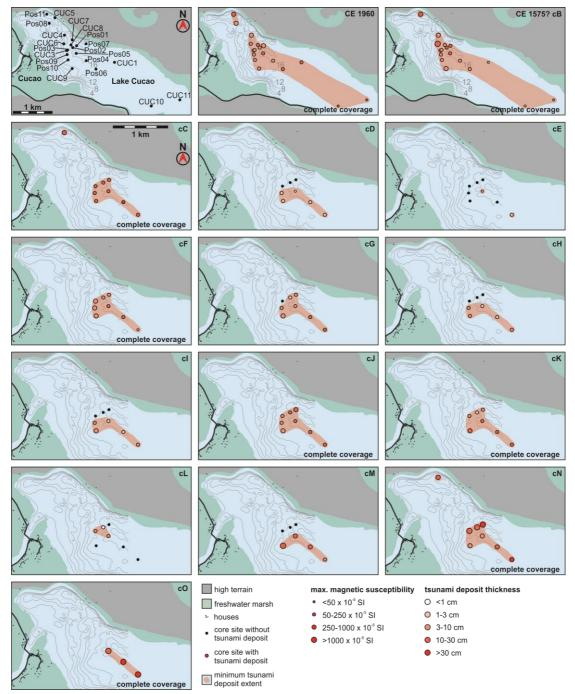


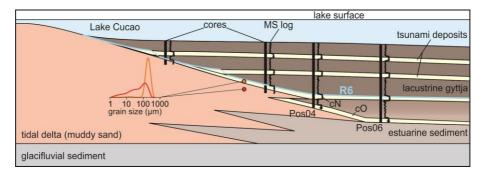


Figure 10: Event map of all tsunami deposit cA, i.e. CE 1960, to cO. The dots refer to
core sites that contain the stratigraphic interval in which the tsunami deposit is
located. Black dots mean the tsunami deposit was not detected. The size of the
dot is a function of the maximum magnetic susceptibility of the tsunami deposit.
The colour of the dot is a function of the tsunami deposit). The red polygon depicts the lateral
extent of the tsunami deposit.

700 5.6 A conceptual model towards the origin and evolution of the lake basin

In order to contrive a conceptual stratigraphic model of Lake Cucao that incorporates
all sedimentologic evidence available, we begin with the topographical depression
that is now occupied by Lake Cucao. The depression was a glacifluvial river valley
(Glasser et al., 2008), which was submerged during the last global post-glacial
eustatic sea-level rise (Siddall et al., 2003). During this transgression, the glacifluvial
valley must have become an estuary, a similar evolution to lakes Lanalhue and Lleu

- 707Lleu ~500 km further north (Fig. 1) (Stefer et al., 2010). The oldest recovered
- sediment in core Pos04 (around tsunami deposit cN, reflector R6) is lacustrine,
- indicating that the barrier, which makes Lake Cucao a coastal lake, rather than an
- restuary, has been in place earlier than 4300 yrs ago.
- 711 Most likely aeolian sediments silled off the estuary and created the barrier and
- therewith the enclosed lake basin. The timing of the sill formation is unclear,
- 713 however, one plausible hypothesis is that the expanding westerlies between 8.5 and
- 5.5 ka (Lamy et al., 2010) may have enabled aeolian processes to create the sill.
- 715 Aeolian processes are still prevailing in the coastal area west of Lake Cucao
- 716 evidenced by an active dune belt.



717

Figure 11: Conceptual stratigraphic model of Lake Cucao's sedimentary infill that
summarizes the sedimentologic evidence available in the literature and in the
results of this study. This model also explains the corrected age of tsunami
deposit cO.

722 Currently, Lake Cucao lies in the intertidal zone (Kempf et al., 2015; Villalobos et al., 723 2003), with saline water flowing into the lake from the Pacific during high tide. This 724 process has been active at least sporadically since 4300 cal. yrs BP, evidenced by the 725 convergent internal reflectors in the entire sediment sequence of U2 near the tidal 726 channel. The same process has built up a tidal delta in Lake Cucao around the outlet. 727 The conceptual stratigraphic model includes foresets of the tidal delta interfingering 728 with lake basin and estuarine sediments (Fig. 11). One of these foresets may explain the muddy sand with the same characteristics as the exposed tidal delta sediments at 729 730 the base of cores Pos02, Pos03 and Pos11. Clastic layer cN, interpreted as a tsunami 731 deposit, is in direct contact to the muddy sand in all cores of the western part of the basin, except at Pos06. It appears that the formation of cN disrupted the deposition of 732 733 muddy sand at the mentioned core locations. Clastic layer cN is thicker and coarser 734 than all other clastic layers in most core locations. Additionally, the deposit correlates

- chronologically to deposit hN, which is among the thicker and coarser tsunami
 deposits from the nearby Lake Huelde paleotsunami record (Kempf et al., 2017).
- 737 The overall extreme character relative to other tsunami deposits in the respective
- records of cN and hN may point towards an unusually strong tsunami. The end of
- 739 foreset sedimentation after deposition of cN could be due to a large amount of either
- 740 co-seismic uplift or subsidence during this event.
- In the uplift scenario the lake system may stop interacting with the Pacific Oceanaltogether. Tidal inflows into the lake would not occur and the processes, which form
- topsets and foresets on the tidal delta, would stop. Large amounts of co-seismic uplift
- can occur on the Chilean coast, e.g. in CE 1960 on Isla Guafo (Sievers et al., 1963).
- However, the geometry of the crust on and off Chiloé Island probably needs splay
- fault slip to generate such an uplift and an outstanding tsunami, as neither CE 1960,
- 747 1837 nor 1575 created large co-seismic uplift there (Cisternas et al., 2017; Garrett et
- 748 al., 2015; Plafker and Savage, 1970; Sievers et al., 1963).
- The subsidence scenario seems more plausible, because of the example given by co-
- 750 seismic subsidence around Cucao (~1 m) during the CE 1960 earthquake (Plafker and
- 751 Savage, 1970). The subsidence would create accommodation, which would favour
- aggradation at the cost of progradation of the delta. During aggradation on the delta,
- the lake basin would accumulate organic-rich mud. Once aggradation used up the
- newly available accommodation, the lake system would switch back to progradation
- and begin forming the next interfingering foreset. In both examples, the presence of
- the tidal delta would be less dominant in the basinal sediments.

757 6 Conclusions

- Based on sub-bottom profiles and numerous sediment cores, we add a new, long andcontinuous paleotsunami record in the rupture zone of the CE 1960 Great Chile
- 760 Earthquake. We present following conclusions:
- i) Sub-bottom profiles are crucial to understand the dynamic sedimentary system
 of coastal lakes and to help in selecting the most appropriate coring locations
 for paleotsunami research. Moreover, sub-bottom profiles may reveal
 sedimentary structures which can allow quantification of flow speed and
 depth, e.g. antidunes (Fig. 2).
- 766 ii) Dynamic coastal lakes with daily tidal inflow can be used for extracting long paleotsunami records. For the last 4300 yrs, Lake Cucao presents 15 tsunami 767 768 deposits of mostly moderate to high confidence on the interpretation. This 769 confidence level was based on physical sedimentary characteristics and 770 contextual characteristics (Tab. 2), such as maximum magnetic susceptibility, 771 traceability (Figs. 9 and 10), correlation to acoustic reflectors on the sub-772 bottom profiles (Fig. 6), the presence or lack of mud rip-up clasts (Figs. 5 and 773 9), and age correlation with regional paleotsunami (Fig. 8). At least 10
- tsunami deposits correlate to paleotsunami deposits found in nearby LakeHuelde.

- 776 iii) The most complete tsunami record was found in core Pos05, 1.3 km from the 777 lake outlet (tidal inlet) and a total 2.6 km from the present-day coastline. This 778 relatively far inland location for regular tsunami deposition is facilitated by the 779 river channel. There is evidence for tidal currents throughout the entire record, 780 and thus persistent river connection, which allowed for continuous recording 781 of tsunamis, despite co-, post- and inter-seismic relative sea level change in 782 the late Holocene. However, such tidal currents can affect sediment dynamics, 783 leading to variable depositional rates in space and time, adding complexity for reliable mapping and dating of tsunami deposits. 784
- iv) This study underlines the many challenges and extraordinary advantages 785 associated to paleotsunami research on coastal lakes and demonstrates how 786 787 indispensable geophysical mapping and numerous coring sites are in 788 understanding the depositional environment of dynamic coastal lakes for 789 extracting high-quality, long and continuous paleotsunami records.

790 Acknowledgments

791 PK acknowledges financial support by the Special Research Fund of Ghent University

792 (BOF), JM from the Chilean Fondecyt projects nr. 1150346 and 1150321, MVD from 793

the Research Foundation Flanders (FWO travel grant K201512N), RU from

794 CONICYT/FONDAP/15130015. We thank Koen De Rycker, Willem Vandoorne and

795 Gauvain Wiemer for fieldwork support, Dr. Claire Schepens and Dr. Eric Achten for

796 CT-scanner support. IHS Markit is acknowledged for providing the Kingdom seismic 797 interpretation software within their educational grant program.

798 References

- 799 Allen, J.R.L., 1984. Sedimentary Structures: Their Character and Physical Basis. 800 Elsevier, Amsterdam.
- 801 Amante, C., Eakins, B.W., 2009. ETOPO1 1 Arc-Minute Global Relief Model: 802 Procedures, Data Sources and Analysis. NOAA Technical Memorandom 803 NESDIS NGDC-24. National Geophysical Data Center, NOAA.
- 804 doi:10.7289/V5C8276M
- 805 Atwater, B.F., Cisternas, M., Yulianto, E., Prendergast, A.L., Jankaew, K., Eipert, 806 A.A., Ignatius, W., Fernando, S., Tejakusuma, I., 2013. The 1960 tsunami on 807 beach-ridge plains near Maullín, Chile: Landward descent, renewed breaches, aggraded fans, multiple predecessors. Andean Geology 40, 393–418. 808 809 doi:10.5027/andgeoV40n3-a01
- 810 Blaauw, M., Christen, J.A., 2011. Flexible Paleoclimate Age-Depth Models Using an 811 Autoregressive Gamma Process. Bayesian Analysis 6, 457–474. doi:10.1214/11-812 BA618
- Carling, P., Burr, D., Brennand, T.A., 2009. A review of open-channel megaflood 813 814 depositional landforms on Earth and Mars A review of open-channel megaflood 815 depositional landforms on Earth and Mars, in: Burr, D.M., Carling, P.A., Baker,

816	V.R. (Eds.), Megaflooding on Earth and Mars. pp. 33–49.
817	doi:10.1017/CBO9780511635632.003
818	Chagué-Goff, C., Schneider, JL., Goff, J.R., Dominey-Howes, D., Strotz, L., 2011.
819	Expanding the proxy toolkit to help identify past events — Lessons from the
820	2004 Indian Ocean Tsunami and the 2009 South Pacific Tsunami. Earth-Science
821	Reviews 107, 107–122. doi:10.1016/j.earscirev.2011.03.007
822	Chagué-Goff, C., Szczuciński, W., Shinozaki, T., 2017. Applications of geochemistry
823	in tsunami research: A review. Earth-Science Reviews 165, 203–244.
824	doi:https://doi.org/10.1016/j.earscirev.2016.12.003
825	Cisternas, M., Atwater, B.F., Torrejón, F., Sawai, Y., Machuca, G., Lagos, M., Eipert,
826	A., Youlton, C., Salgado, I., Kamataki, T., Shishikura, M., Rajendran, C.P.,
827	Malik, J.K., Rizal, Y., Husni, M., 2005. Predecessors of the giant 1960 Chile
828	earthquake. Nature 437, 404–407. doi:10.1038/nature03943
829	Cisternas, M., Garrett, E., Wesson, R., Dura, T., Ely, L.L., 2017. Unusual geologic
830	evidence of coeval seismic shaking and tsunamis shows variability in earthquake
831	size and recurrence in the area of the giant 1960 Chile earthquake. Marine
832	Geology 385, 101–113. doi:10.1016/j.margeo.2016.12.007
833	Dura, T., Cisternas, M., Horton, B.P., Ely, L.L., Nelson, A.R., Wesson, R.L.,
834	Pilarczyk, J.E., 2015. Coastal evidence for Holocene subduction-zone
835	earthquakes and tsunamis in central Chile. Quaternary Science Reviews 113, 93–
836	111. doi:10.1016/j.quascirev.2014.10.015
837	Dura, T., Engelhart, S.E., Vacchi, M., Horton, B.P., Kopp, R.E., Peltier, W.R.,
838	Bradley, S., 2016. The Role of Holocene Relative Sea-Level Change in
839	Preserving Records of Subduction Zone Earthquakes. Current Climate Change
840	Reports 2, 86–100. doi:10.1007/s40641-016-0041-y
841 842 843	Ely, L.L., Cisternas, M., Wesson, R.L., Dura, T., 2014. Five centuries of tsunamis and land-level changes in the overlapping rupture area of the 1960 and 2010 Chilean earthquakes. Geology 42, 995–998. doi:10.1130/G35830.1
844	Fedorov, A. V, Brierley, C.M., Emanuel, K., 2010. Tropical cyclones and permanent
845	El Niño in the early Pliocene epoch. Nature 463, 1066–1070.
846	doi:10.1038/nature08831
847	Fritz, H.M., Phillips, D.A., Okayasu, A., Shimozono, T., Liu, H., Mohammed, F.,
848	Skanavis, V., Synolakis, C.E., Takahashi, T., 2012. The 2011 Japan tsunami
849	current velocity measurements from survivor videos at Kesennuma Bay using
850	LiDAR. Geophysical Research Letters 39, 6. doi:10.1029/2011GL050686
851	Garrett, E., Shennan, I., Woodroffe, S.A.A., Cisternas, M., Hocking, E.P.P., Gulliver,
852	P., 2015. Reconstructing paleoseismic deformation, 2: 1000 years of great
853	earthquakes at Chucalén, south central Chile. Quaternary Science Reviews 113,
854	112–122. doi:10.1016/j.quascirev.2014.10.010

855 856 857 858	 Glasser, N.F., Jansson, K.N., Harrison, S., Kleman, J., 2008. The glacial geomorphology and Pleistocene history of South America between 38°S and 56°S. Quaternary Science Reviews 27, 365–390. doi:10.1016/j.quascirev.2007.11.011
859 860 861	Goto, K., Hashimoto, K., Sugawara, D., Yanagisawa, H., Abe, T., 2014. Spatial thickness variability of the 2011 Tohoku-oki tsunami deposits along the coastline of Sendai Bay. Marine Geology 358, 38–48. doi:10.1016/j.margeo.2013.12.015
862 863 864	Heiri, O., Lotter, A.F., Lemcke, G., 2001. Loss on ignition as a method for estimating organic and carbonate content in sediments : reproducibility and comparability of results. Journal of Paleolimnology 25, 101–110. doi:10.1023/A:1008119611481
865 866 867 868	 Hogg, A.G., Hua, Q., Blackwell, P.G., Niu, M., Buck, C.E., Guilderson, T.P., Heaton, T.J., Palmer, J.G., Reimer, P.J., Reimer, R.W., Turney, C.S.M., Zimmerman, S.R.H., 2013. SHCal13 Southern Hemisphere Calibration, 0–50,000 Years cal BP. Radiocarbon 55, 1889–1903. doi:10.2458/azu_js_rc.55.16783
869 870 871 872	 Kelsey, H.M., Engelhart, S.E., Pilarczyk, J.E., Horton, B.P., Rubin, C.M., Daryono, M.R., Ismail, N., Hawkes, A.D., Bernhardt, C.E., Cahill, N., 2015. Accommodation space, relative sea level, and the archiving of paleo-earthquakes along subduction zones. Geology 43, 675–678. doi:10.1130/G36706.1
873 874 875 876	Kelsey, H.M., Nelson, A.R., Hemphill-Haley, E., Witter, R.C., 2005. Tsunami history of an Oregon coastal lake reveals a 4600 yr record of great earthquakes on the Cascadia subduction zone. Geological Society of America Bulletin 117, 1009– 1032. doi:10.1130/B25452.1
877 878	Kempf, P., 2016. Tsunamis in south central Chile: evidence from coastal lakes. Ghent University.
879 880 881	Kempf, P., Moernaut, J., Batist, M. De, 2018. Bimodal Recurrence Pattern of Tsunamis in South-Central Chile: A Statistical Exploration of Paleotsunami Data. Seismological Research Letters 90, 194–202. doi:10.1785/0220180204
882 883 884 885	Kempf, P., Moernaut, J., Van Daele, M., Vandoorne, W., Pino, M., Urrutia, R., De Batist, M., 2017. Coastal lake sediments reveal 5500 years of tsunami history in south central Chile. Quaternary Science Reviews 161, 99–116. doi:http://doi.org/10.1016/j.quascirev.2017.02.018
886 887 888 889	Kempf, P., Moernaut, J., Van Daele, M., Vermassen, F., Vandoorne, W., Pino, M., Urrutia, R., Schmidt, S., Garrett, E., De Batist, M., 2015. The sedimentary record of the 1960 tsunami in two coastal lakes on Isla de Chiloé, south central Chile. Sedimentary Geology 328, 73–86. doi:10.1016/j.sedgeo.2015.08.004
890 891	Kennedy, J., 1963. The mechanics of dunes and antidunes in erodible-bed channels. Journal of Fluid Mechanics 16, 521–544. doi:10.1017/S0022112063000975
892 893	Kortekaas, S., Dawson, A.G., 2007. Distinguishing tsunami and storm deposits: An example from Martinhal, SW Portugal. Sedimentary Geology 200, 208–221.

894	doi:https://doi.org/10.1016/j.	sedgeo.2007.01.004

- Lamy, F., Kilian, R., Arz, H.W., Francois, J.-P., Kaiser, J., Prange, M., Steinke, T.,
 2010. Holocene changes in the position and intensity of the southern westerly
 wind belt. Nature Geosci 3, 695–699.
- Lee, Sang Hoon, Jung, W.-Y., Bahk, J.J., Gardner, J.M., Kim, J.K., Lee, Su Hwan,
 2013. Depositional features of co-genetic turbidite–debrite beds and possible
 mechanisms for their formation in distal lobated bodies beyond the base-ofslope, Ulleung Basin, East Sea (Japan Sea). Marine Geology 346, 124–140.
 doi:10.1016/j.margeo.2013.09.001
- Lomnitz, C., 2004. Major Earthquakes of Chile: A Historical Survey, 1535-1960.
 Seismological Research Letters 75, 368–378. doi:10.1785/gssrl.75.3.368
- Lomnitz, C., 1970. Major Earthquakes and Tsunamis in Chile during the period 1535
 to 1955. Geologische Rundschau 59, 938–960.
- Moernaut, J., Van Daele, M., Fontijn, K., Heirman, K., Kempf, P., Pino, M.,
 Valdebenito, G., Urrutia, R., Strasser, M., De Batist, M., 2018. Larger
 earthquakes recur more periodically: New insights in the megathrust earthquake
 cycle from lacustrine turbidite records in south-central Chile. Earth and Planetary
- 911 Science Letters 481, 9–19. doi:https://doi.org/10.1016/j.epsl.2017.10.016
- Moernaut, J., Van Daele, M., Heirman, K., Fontijn, K., Strasser, M., Pino, M.,
 Urrutia, R., De Batist, M., 2014. Lacustrine turbidites as a tool for quantitative
 earthquake reconstruction: New evidence for a variable rupture mode in south
 central Chile. Journal of Geophysical Research: Solid Earth 119, 1607–1633.
 doi:10.1002/2013JB010738
- Moreno, M.S., Bolte, J., Klotz, J., Melnick, D., 2009. Impact of megathrust geometry
 on inversion of coseismic slip from geodetic data: Application to the 1960 Chile
 earthquake. Geophysical Research Letters 36, L16310.
 doi:10.1020/2009CL020276
- 920 doi:10.1029/2009GL039276
- Nentwig, V., Bahlburg, H., Górecka, E., Huber, B., Bellanova, P., Witkowski, A.,
 Encinas, A., 2018. Multiproxy analysis of tsunami deposits—The Tirúa example,
 central Chile. Geosphere 14, 1067–1086. doi:10.1130/GES01528.1
- Nentwig, V., Tsukamoto, S., Frechen, M., Bahlburg, H., 2015. Reconstructing the
 tsunami record in Tirúa, Central Chile beyond the historical record with quartzbased SAR-OSL. Quaternary Geochronology 30, 299–305.
 doi:http://dx.doi.org/10.1016/j.quageo.2015.05.020
- Peters, R., Jaffe, B., Gelfenbaum, G., 2007. Distribution and sedimentary
 characteristics of tsunami deposits along the Cascadia margin of western North
 America. Sedimentary Geology 200, 372–386. doi:10.1016/j.sedgeo.2007.01.015
- Phantuwongraj, S., Choowong, M., Nanayama, F., Hisada, K.-I., Charusiri, P.,
 Chutakositkanon, V., Pailoplee, S., Chabangbon, A., 2013. Coastal geomorphic

933	conditions and styles of storm surge washover deposits from Southern Thailand.
934	Geomorphology 192, 43–58. doi:10.1016/j.geomorph.2013.03.016
935	Plafker, G., Savage, J.C., 1970. Mechanism of the Chilean Earthquakes of May 21
936	and 22, 1960. Geological Society of America Bulletin 81, 1001–1030.
937	doi:10.1130/0016-7606(1970)81
938	Reinhardt, E.G., Nairn, R.B., Lopez, G., 2010. Recovery estimates for the Río Cruces
939	after the May 1960 Chilean earthquake. Marine Geology 269, 18–33.
940	doi:10.1016/j.margeo.2009.12.003
941	Siddall, M., Rohling, E.J., Almogi-Labin, A., Hemleben, C., Meischner, D.,
942	Schmelzer, I., Smeed, D.A., 2003. Sea-level fluctuations during the last glacial
943	cycle. Nature 423, 853–858.
944	Sievers, H., Villegas, G.C., Barros, G., 1963. The seismic sea wave of 22 May 1960
945	along the Chilean coast. Bulletin of the Seismological Society of America 53,
946	1125–1190.
947	Stefer, S., Moernaut, J., Melnick, D., Echtler, H.P., Arz, H.W., Lamy, F., De Batist,
948	M., Oncken, O., Haug, G.H., 2010. Forearc uplift rates deduced from sediment
949	cores of two coastal lakes in south-central Chile. Tectonophysics 495, 129–143.
950	doi:http://dx.doi.org/10.1016/j.tecto.2009.05.006
951 952 953 954	Valdovinos, C., Pedreros, P., 2007. Geographic variations in shell growth rates of the mussel Diplodon chilensis from temperate lakes of Chile: Implications for biodiversity conservation. Limnologica 37, 63–75. doi:https://doi.org/10.1016/j.limno.2006.08.007
955	Van Daele, M., Araya-Cornejo, C., Pille, T., Vanneste, K., Moernaut, J., Schmidt, S.,
956	Kempf, P., Meyer, I., Cisternas, M., 2019. Distinguishing intraplate from
957	megathrust earthquakes using lacustrine turbidites. Geology 47, 127–130.
958	Van Daele, M., Cnudde, V., Duyck, P., Pino, M., Urrutia, R., De Batist, M., 2014.
959	Multidirectional, synchronously-triggered seismo-turbidites and debrites
960	revealed by X-ray computed tomography (CT). Sedimentology 61, 861–880.
961	doi:10.1111/sed.12070
962 963 964	Villalobos, L., Parra, O., Grandjean, M., Jaque, E., Woelfl, S., Campos, H., 2003. A study of the river basins and limnology of five humic lakes on Chiloé Island. Revista chilena de historia natural 76. doi:10.4067/S0716-078X2003000400003
965 966 967	Wesson, R.L., Melnick, D., Cisternas, M., Moreno, M., Ely, L.L., 2015. Vertical deformation through a complete seismic cycle at Isla Santa Maria, Chile. Nature Geoscience 8, 547–551.
968	