Impacts of the African Humid Period termination may have been delayed in the Atlantic Sahara

- 3 Juliana Nogueira^{1,2}, Heitor Evangelista², Abdelfettah Sifeddine³, Ahmed ElMouden⁴,
- 4 Lhoussaine Bouchaou^{4,5}, Mercedes Mendez-Millan³, Sandrine Caquineau³, Patricia
- 5 Piacsek⁶, Francisco Javier Briceño-Zuluaga⁷, Hugues Boucher³, Moussa Masrour⁴, Lucie
- 6 Juřičková⁸

1

2

9

18 19

20 21

27

28

29

- 7 ¹ Faculty of Forestry and Wood Sciences, Czech University of Life Sciences Prague. Kamýcká 129. 165 00.
- 8 Prague, Czech Republic
 - ² LARAMG Radioecology and Climate Change Laboratory, Department of Biophysics and Biometry, Rio de
- Janeiro State University. Rua São Francisco Xavier, 524. 20550-013. Rio de Janeiro, RJ, Brazil.
- ³IRD, Sorbonne Universite, CNRS, MNHN, IPSL, LOCEAN, Bondy, France.
- ⁴ Laboratory of Applied Geology and Geo-Environment, Ibn Zohr University, Agadir, Morocco.
- S International Water Research Institute (IWRI), Mohammed VI Polytechnic University (UM6P), Ben Guerir,
 Morocco.
- 6 Centro de Geociencias, Universidad Nacional Autónoma de México (UNAM), Blvd. Juriquilla 3001, Campus
 UNAM 3001, 76230 Juriquilla, Querétaro, México.
- ⁷ Facultad de Ciencias Básicas Universidad Militar Nueva Granada, Bogotá, Colombia.
 - 8 Department of Zoology, Faculty of Science, Charles University, Viničná 7, CZ-128 44 Praha 2, Czech Republic.

Corresponding author: snogueira.j@gmail.com, Twitter: @PaleoJuh

This paper is a non-peer reviewed preprint submitted to EarthArXiv and will be submitted soon to Communications Earth & Environment

30 ABSTRACT

31 32

33 34

35

36 37

38

39

40

41

42

43

44 45

46

47

The paleoenvironmental changes recorded at the Khnifiss Lagoon, on the Saharan Atlantic coast, southern Morocco, during the last 3.5 kyrs BP puts another piece to the puzzle on the intricate relationship between North Atlantic climate patterns and climate variations in Northwest Africa. This study shed light on the hydroclimatic dynamics during a pivotal climatic period: the transition from the mid- to late Holocene and the termination of the African Humid Period. Our research unveils two key periods of salt marsh expansion at the Khnifiss Lagoon, approximately 3.5 and 2.7 kyrs BP when humidity conditions and increased marine influence were recorded. Those conditions paint a scenario of increased storminess and precipitation in NW Africa, compatible with a negative NAO-like climatic configuration. Our data revealed a synchronization between this scenario in NW Africa and cooling events in the North Atlantic during the transition from the mid-to-late Holocene, related to Rapid Climate Changes (RCCs) occurring between 3.5 and 2.5 kyrs BP, also known as the Bond event #2. These findings can potentially enhance climate prediction models, offering opportunities to better prepare for and adapt to the evolving climate patterns in the region. High-resolution paleoenvironmental records are still rare in Northwest Africa and are highly needed. The knowledge gained from these studies represents a critical step towards addressing the climate challenges in Northwest Africa and fortifying the region's resilience in the face of climate change.

48 49

Keywords: Africa; Coastal wetlands; Climate change; Holocene; African Humid Period; Paleolimnology; Sedimentology.

51

50

INTRODUCTION

54

55

58

59

60

62

63

64

65

66

67

68

69

74

77

78

79

Climate change and its impacts on the environment and societies represent one of the most 56 significant challenges of this century. Africa is one of the most climate-vulnerable continents 57 due to the combined effect of its significant exposure to climate change and its low socioeconomic adaptive capacity ¹. In the last decade, the northwest coast of Morocco has been hit by severe winter storms and occasional cyclones, causing extensive damage to the environment and society ². Situated along Africa's northern tectonic plates, Morocco faces various meteorological and 61 seismic threats, including earthquakes ³, tsunamis ⁴, landslides ⁵, inundations ⁶, marine storms ², and the impacts of rising sea levels due to global climate change ⁷. Marine winter storms cause intense flooding, beach erosion, and severe damage to roads and tourist facilities ². Morocco boasts a coastal zone that stretches for over 3,500 kilometers along the Atlantic Ocean and the Mediterranean Sea, encompassing a maritime area of approximately 1.2 million square kilometers and a fishing potential estimated by the FAO (United Nations Food and Agriculture Organization) at nearly 1.5 million tons, renewable every year 8. The fishing sector in Morocco is the third most significant contributor to the national economy, 70 following only agriculture and tourism. The Atlantic coast of Morocco is under many human pressures, including urban expansion, pollution, and excessive exploitation of coastal 71 resources ⁹. Furthermore, high-energy marine events, such as marine storms, are increasing 72 73 the stress in the region, leading to short-term inundation of coastal lowlands, posing a threat to people's safety and infrastructure ¹⁰. Therefore, a better understanding of climate change's impact, such as increased storminess, 75 76 on Moroccan coastal environments and population is needed. However, information on climate change in Northwest Africa, and especially in the Atlantic Sahara, remains scarce, especially from the point of view of long records covering important periods in the Earth's climate history ¹¹.

While the Holocene is generally regarded as a period of relative climatic stability, the transition from the mid to late Holocene was marked by significant environmental changes ^{12–14}. This shift in Africa represented the transition from the "African Humid Period" during the early Holocene to a drier late Holocene phase ¹⁵. Influenced by enhanced summer insolation over North Africa and the consequent latitudinal displacement and contraction of the Intertropical Convergence Zone (ITCZ), the W Africa monsoonal system underwent a shift in its northward extent ^{15–19}. The West African monsoonal system was pivotal in governing moisture transport to Northwestern Africa, triggering substantial alterations in the hydrological cycle and vegetation cover ^{18,20}. Both models ^{21,22} and proxy-based reconstructions ^{15,16,23} suggest that this shift led to an amplification of the monsoonal climate system and its northward reach due to feedback mechanisms involving vegetation, soil ²⁴ and extended water bodies ²⁵. However, several questions surrounding the aridification patterns in Northwest Africa during the mid to late Holocene persist. These inquiries revolve around three key aspects: first, the exact timing of this transition ^{15,16,26,27}; second, whether this shift towards arid conditions was generally abrupt ^{18,21,28–30}, and finally, the extent of the monsoonal influence reaching northward ^{28,31,32}. Clarifying these questions is vital for gaining a more comprehensive understanding of the hydroclimatic dynamics during this significant period in the Holocene and the environmental feedback. North Africa is a pivotal region for examining the intricate connections between low-latitude African monsoon systems and large-scale millennial climate change ³³. The paleoenvironmental reconstruction of coastal deposits provides valuable insights into climate change and sea level changes caused by global to regional-scale exogenic processes ³⁴. The primary obstacle when it comes to researching Holocene paleoenvironments in arid regions lies in the somewhat limited preservation potential of sediments ³⁵. This limitation poses a significant challenge to creating a comprehensive climatic change record. For this

80

81

82

83

84

85

86

87

88

89

90

91

92

93

94

95

96

97

98

99

100

101

102

103

104

reason, rare records are found within the region ^{11,18,36,37} and even fewer are located by the coast ^{38,39}, which underscore the importance of our specific record in the northwestern Sahara region.

In this study, we employ a multiproxy approach to document the paleoenvironmental transformations that have taken place in the Khnifiss Lagoon, located in southern Morocco, over the past 3.5 thousand years Before Present (kyrs BP). By reconstructing the paleoenvironment at this unique site, situated on the Saharan Atlantic coast, we aim to shed light on the hydroclimatic dynamics during a pivotal climatic period: the transition from the mid to late Holocene and the termination of the African Humid Period. Furthermore, the strategic latitudinal position of the Khnifiss Lagoon allows us to assess the interplay of Northern Hemisphere climate patterns and the low-latitude African monsoon system on the hydro-climate of northwest Africa and their variability in the past. Herein, the paleoenvironmental reconstruction of a coastal lagoon in NW Africa recorded the impact of increased storminess over the region and a relative delay in the drying tendency after the mid Holocene, revealing an apparent synchronization between those events and the occurrence of cooling events in the North Atlantic. Given the lack of studies in this important climatic region, we expect that our results will contribute to understanding hydroclimate variability in the transition from mid- to late Holocene and improve climate prediction models that could enhance sustainable development and climate change adaptation.

126

106

107

108

109

110

111

112

113

114

115

116

117

118

119

120

121

122

123

124

125

METHODS

128

129

127

The Khnifiss Lagoon

130 Situated along the southern Atlantic coast of Morocco, the Khnifiss Lagoon (28°02'54" N, 12°13'66" W) stretches for 20 km in length, covering an expansive surface area of 65 km² 131 (Fig. 1a). The Khnifiss Lagoon, including its salt flats, is the second most important wetland 132 in Morocco and the only tidal lagoon in the desert zone, providing shelter for a highly 133 diverse fauna, including wintering birds ⁴⁰. Data from the Ramsar sheet indicate that 134 Khnifiss Park is home to several vulnerable or threatened species at the national or 135 136 international level. This coastal lagoon presents a small and shallow basin and rare freshwater input originating 137 138 from the temporary river (*Oued*) Aouedri. The lagoon is connected to the Atlantic Ocean by a perennial inlet known as *Foum Agoutir*, leaving the lagoon subject to tidal influence ⁴¹. 139 140 The lagoon features dendritic channels that fill progressively with the tides and narrow 141 upstream. The interconnected tidal channels are flanked by intertidal mudflats, a seagrass 142 bed (Zoostera), and an extensive tidal salt marsh, which only floods on the highest tides and boasts a wide variety of vegetation. These salt marshes reveal a clear zoning pattern within 143 144 the tidal ecosystem, often attributed to the flora's resilience and adaptation to fluctuating flood and salinity conditions. 145 146 The salt marsh extends upstream into the salt flat named Sebkha Tazra. However, due to its 147 distance from the inlet, most of Sebkha Tazra is unaffected by the tidal cycle and lacks vegetation. During rare periods of rain or exceptionally high spring tides, Sebkha Tazra can 148 be briefly flooded ⁴². This extensive saltflat depression is enclosed by cliffs, and 149 150 groundwater lies close to its sandy floor. Due to this configuration, it is possible to observe a thick salt crust formed after the evaporation of groundwater. In the northern and northeast 151 parts of Sebkha Tazra, we find transitional areas between salt marsh, desert reg, and salt flat, 152 where small communities of plants grow on small mounds of sand (Fig. 1c). 153 The Khnifiss Lagoon is under a hot desert climate (BWh), characteristic of dry, arid, low-154 latitude deserts, according to the Köppen Climate Classification System. Previous works ^{43–} 155

⁴⁵ describe southwestern Morocco under the influence of interannual to multidecadal timescale climate changes and within the Saharan bioclimatic stage. Wind, humidity, and precipitation in the region are associated with the North Atlantic Oscillation (NAO) phase and the relative position of the Azores anticyclone, as it generates the trade winds that hit the coast obliquely. The very same winds are associated with an important upwelling phenomenon that occurs in the region of the Canary Current (CC), particularly near Cape Ghir, as highlighted by previous research ⁴⁶ (Fig. 1a). A speleothem from southwestern Morocco revels a millennial long influence of both the NAO and the Atlantic Multidecadal Oscillation (AMO) in the region ⁴⁴. Previous research in the Khnifiss Lagoon suggests that, in the last century, the coast was directly affected by NAO oscillations and sea level changes 45. A combined approach with remote sensing data and geochemical analysis reveals the sensitivity of the Khnifiss Lagoon to large-scale climatic processes, such as NAO. During its positive phase, a strong east-towest wind leads to a widening of the inlet, which, in turn, affects the hydrodynamics and biogeochemical cycles of the lagoon ⁴⁵. Previous studies indicate that the expansion of the Khnifiss Lagoon and surrounding areas is governed by the inlet's dynamic, the sea level of Morocco, and changes in the hydrological condition ^{45,47}. Therefore, our record has the potential to improve further our knowledge of the climatic mechanisms and dynamics influencing NW Africa environments during the last ~3.5 kyrs BP.

156

157

158

159

160

161

162

163

164

165

166

167

168

169

170

171

172

173

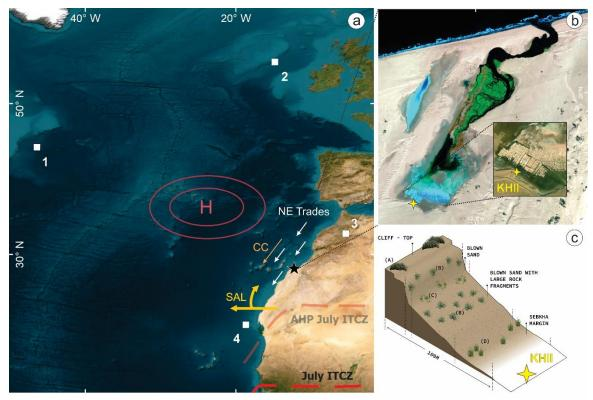


Figure 1 – Geographical, climatic and ecological set of the Khnifiss Lagoon (black star). (a) Climatic mechanisms acting over south Morocco: CC (Canaries Current); SAL (Saharan Air Layer); latitudinal position of the Intertropical Convergence Zone (ITCZ) during winter in the present day (red dashed line) and in the African Humid Period (AHP; faded red dashed line); latitudinal position of the Azores High Pressure Zone (red H); (1) and (2) correspond to the marine cores presented by Bond et al. ^{48,49} (MC52 + VM29191 and MC21 + GGC22), (3) Pollen reconstruction for the Atlas Mountain based on data from the sediment core at Lake Tigalmamine⁵⁰ (4) NW Africa Humidity Index marine sediment core GeoB7920²⁹. (b) The Khnifiss Lagoon remote sense image in the composition 543 where the vegetation (green), water (black) and salt flat (*sebkha*; blue) and the position of the KHII sediment core (yellow star) are highlighted. (c) vegetation distribution profile around the coring location.

Sediment core

To deepen our understanding of the region's paleoclimatic dynamics and the changes in its paleoenvironment, we manually collected a sediment core from the innermost area of Sebkha Tazra in the Khnifiss Lagoon (KHII: 27°54 '55.1' N, 12°22'04.4" W) (Fig. 1b). Before opening, the sediment core was x-rayed using a Siemens 500 ma Polymat S Plus X-ray equipment operating at 85 kVp, 124 mA, 200 mAs. The gray scale of the image was generated using the software ImageJ. The sediment core was opened in half with a subsequent description of the most prominent visible features and the color following the Munsell chart. Subsequently, an X-ray fluorescence (XRF) analysis was performed using an

ARTAX Bruker AXS XRF spectrometer, operating at 25 kV and 500 mA, to obtain the elementary mapping of the sample surface along the sediment core. The sediment core was then sliced into 1-cm subsamples, and visible shells and other mineral specimens were separated for further analysis. The KHII sediment core was dated at the LMC14 Artemis Laboratory in Saclay, France, according to the following methodology. Samples were treated in an excess of 0.5N hydrochloric acid for several hours at 80°C to eliminate carbonates, then rinsed with ultrapure water until neutral pH. Different quantities, depending on the % Total Organic Carbon (TOC) of the samples, were taken to obtain, after combustion, a volume of CO₂ containing about 1 mg of carbon. The sample was burned in the presence of about 500 mg of copper oxide and a silver wire for 5 hours at 835°C. The CO₂ was then reduced by hydrogen in the presence of iron powder at 600°C. The mass of iron is equal to 3 times the mass of carbon, with a minimum value of 1.5 mg and a maximum value of 4 mg. The carbon deposited on the iron powder and the assembly was pressed into a support for measurement by Accelerator Mass Spectrometry (AMS). The ¹⁴C activity of the sample was calculated by comparing the sequentially measured intensities of the ¹⁴C, ^{13C,} and ¹²C beams of each sample with those of CO₂ standards prepared from the reference oxalic acid HOxII and expressed in pMC (percent Modern Carbon) normalized to a deltaC13 of -25 per thousand. Radiocarbon ages were calculated according to Mook and van der Plicht (1999) in correcting the fractionation with the deltaC13 calculated from the ¹³C/¹²C ratio measured on ARTEMIS. The deltaC13 used included fractionation during both sample preparation and the SMA measurement. Measurement uncertainty accounted for both statistical error and measurement variability for the sample and the subtracted blank. To determine the origin of sedimentary organic matter, elemental and isotopic carbon concentrations were analyzed in samples after acid attack (HCl 3%) to remove the carbonate fraction. δ¹³C and organic carbon determination were performed in a FlashHT 2000

195

196

197

198

199

200

201

202

203

204

205

206

207

208

209

210

211

212

213

214

215

216

217

218

219

221 elemental analyzer coupled with a Delta V Advantage mass spectrometer from Thermo Fisher Scientific with a precision of 0.05 per mil for δ^{13} C and 0.05% for organic carbon. The 222 δ¹³C is expressed in per mil (‰) against the international standard VPDB (Vienna Pee Dee 223 224 Belemnite). 225 To determine the composition of three mineral specimens recovered from the sediment core, 226 finely crushed sub-samples were deposited on a flat silicon (Si) monocrystal support. X-ray 227 diffraction (XRD) patterns of the samples were recorded on a Panalytical X'Pert Powder 228 diffractometer equipped with a PIXcel detector (255 active channels) and Cu anticathode operating at 40 kV and 40 mA. The diffractograms were measured in the 3°- 70° 2θ range 229 230 with a step size. Mineral identification was performed using Highscore 3.0 software and two databases: ICSD (Inorganic Crystal Structure Database) and COD (Crystallography Open 231 232 Database). Preserved specimens of mollusk shells, preferably whole, were separated for identification 233 234 during core subsampling. The samples were subjected to an ultrasonic bath for two rounds 235 of 1 minute using ultrapure water to remove the deposited material. Specimens were identified by specialists at the Department of Zoology, Charles University (Czech Republic) 236 and at the Laboratory of Applied Geology and Geo-Environment, Ibn Zohr University 237 238 (Morocco), taking into account the species distribution at the Khnifiss Lagoon and later 239 photographed. A principal component analysis (PCA) was performed using Statistica software by StatSoft 240 241 to support multi-proxy interpretation and discussion. 242

243

RESULTS AND DISCUSSION

The Khnifiss Lagoon paleoenvironment in the last 3.5 kyr

The 207 cm sediment core has shown clear zonation that reflects the paleoenvironmental changes that occurred in the Khnifiss Lagoon (Fig. 2). To understand the timing of those changes, we focused on the portion between 155 and 227 cm of depth and dated four key positioned samples (160-161: 2769 \pm 27 cal yrs BP,185-186: 6587 \pm 56 cal yrs BP, 202-203: 3442 ±35 cal yrs BP and 218-219: 3428 ±29 cal yrs BP). Dating of coastal lagoons inserted in semi-/arid areas is challenging and outliers, as the one in sample 185-186, can be common ^{10,52} mainly due to remobilization or periods of intense desiccation cycles. Although, we acknowledge the limitations derived from the reduced number of ¹⁴C samples, we are convinced that this chronology should not limit the analysis of the overall trend recorded over the past \sim 3.5 kyrs and described as it follows.

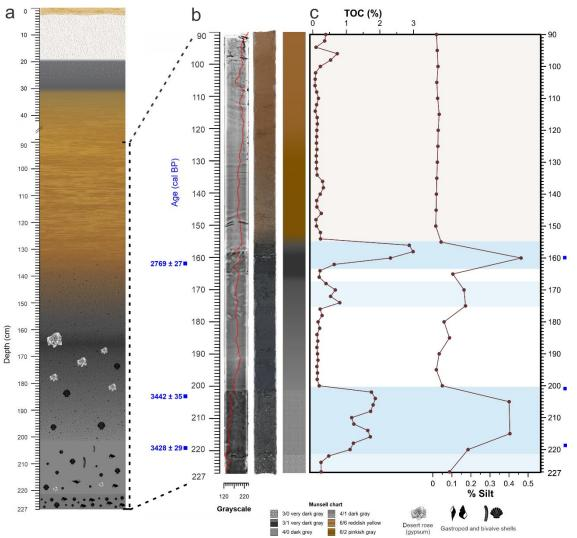


Figure 2 – KHII sediment core profile (a), x-ray (b), photography, and (c) TOC and silt variation. Blue shading represents periods of higher humidity, while orange shading refers to dry periods.

The first phase, corresponding to the period before 3428 ± 29 cal yrs BP (221 - 227 cm), shows a continuous increase of COT ($\mu = 0.97\%$), C/N, and silt, followed by a decrease in salinity (Fig. 3), as indicated by the Sr/Ca ratio ⁴⁵. In a previous study, the isotope and elemental signatures of vegetation within Khnifiss Park were reported (Nogueira et al., 2022). This information served as the basis for interpreting the C/N vs. δ^{13} C, suggesting a combined contribution of submerged vegetation and phytoplankton. The abundant presence of mollusk shells (*Cerastoderma edule*, *Dosinea exoleta*, *Giberulla miliaria*, Calliostomatidae, and Nasaridae) suggests a perennial presence of water during this period. The mentioned species inhabit intertidal muddy sand flats and are also typically associated

with Zoostera grass beds. Granulometry during this period indicated a muddy sand substrate characterized by poorly sorted grains that varied in the size of medium sand and very coarse silt. The combined interpretation of the proxies points to an environment with a perennial presence of water and a gradual development of pioneer marsh vegetation ⁴⁵. Therefore, a progressive increase in water levels, the related drop in salinity, and the predominance of marine dinoflagellate cysts may indicate a greater marine influence during this period. The second phase, centered around 3435 ± 32 cal yrs BP (201 – 221 cm), shows an increase in TOC ($\mu = 1.52\%$) content and a displacement towards higher C/N values. The C/N vs. δ¹³C diagram points to an increased contribution of eventually submerged salt marsh vegetation. At the same time, the amount of titanium, here used as a proxy for silt/clay minerals ⁵³, increases, reflecting changes in the soil possibly related to marsh development. The large drop in salinity and the continuous presence of marine dinoflagellate cysts and Chenopodiaceae pollen corroborate the interpretation of a well-developed salt marsh with high marine influence, as also described for the lagoon Moulay-Boulsalham in north Morocco 54. Although less abundant, mollusks such as Cerastoderma edule, Odostomia sp., Solen sp., Turitella sp., Nassaridae, Mathildidae are still present and are known to typically inhabit Zostera seagrass and intertidal zones, possibly indicating the low tide mark. In general, during phase II there is an established salt marsh, with constant presence of water, increased marine influence, and high sedimentation rate (20 cm deposited around 3435 ± 32 cal yrs BP). The third phase, which occurred between 3435 ± 32 cal yrs BP and $\sim 2769 \pm 27$ cal yrs BP (155 – 201 cm), records a dramatic environmental change. At the beginning of this phase, between 175 and 201 cm, a very low TOC ($\mu = 0.17\%$) is found, and nitrogen values are lower than the detection limit. This could indicate a possible organic matter decomposition, denitrification, and volatilization of nitrogen compounds as the lagoon, at this point, dries out. Furthermore, no dinoflagellate cysts or pollens were found during this period. The grain

280

281

282

283

284

285

286

287

288

289

290

291

292

293

294

295

296

297

298

299

300

301

302

303

304

size analysis shows moderately well and moderately sorted fine and medium sand grains, generally associated with a selective sedimentation agent, such as the wind. Indeed, the xray image (Fig. 2b) reveals a lamination pattern of deposition during this phase. Aeoliandeposited sand typically displays wind-ripple laminations characterized by planar-parallel and undulatory layers and fine to medium grains⁵⁵. Thus, a predominant aeolian influence was occurring at the distal point of the Khnifiss Lagoon during the beginning of the third phase. The water would still arrive at this point, probably per percolation initially, and later, towards the end of this phase, forming a shallow water column accompanied by a decrease in salinity. Between 165 and 175 cm, it is possible to observe a significant number of crystalline structures identified by DRX analysis as gypsum rosettes. The presence of these minerals of evaporites is associated with rapid fluctuations of water in an arid environment rich in CaSO₄, especially in shallow-water saline lakes and lagoons that go through repeated cycles of dissection ⁵⁶. During this phase, it is possible to observe two brief increases in TOC: the first one centered around 173 cm and the second and highest one centered around 160 cm (i.e., around 2769 ±27 cal yrs BP) that are both accompanied by a drop in salinity. These could indicate a brief return of marine influence, allowing a discreet salt marsh to develop in the distal part of the lagoon. This interpretation is corroborated by the low presence of dinocysts and the increased presence of pollens of dry environments. This phase is abruptly interrupted in 2769 ± 27 cal yrs BP (30 – 155 cm) by dry conditions indicated by a laminated reddish yellow (6/6) sand associated with aeolian transportation and deposition. The well-sorted and rounded sand-grain population shows that the source of aeolian sand may have become dominated by coastal dunes. A thick layer of approximately 16 cm of salt covered by loose sand tops the laminated sand (Figure 2a). The salt crust is then followed by a gray sticky silt layer (4/0 dark gray) of about 10 cm. This layer's average organic carbon content is 0.51%, except for the most recent layer, which presents 2.17%. The presence of crust and grey silt is due to variations in

306

307

308

309

310

311

312

313

314

315

316

317

318

319

320

321

322

323

324

325

326

327

328

329

330

groundwater level, which is linked to variations in local rainfall, sea level, and hydrological changes ⁵⁷.

In summary, in contrast to the established *Sebkha* seen today, a developed salt marsh was present $\sim 3435 \pm 32$ cal yrs BP and $\sim 2769 \pm 27$ cal yrs BP, indicating an advance in the marine influence even in the most continental portions of the lagoon. The current arid condition, therefore, was only completely established after 2769 ± 27 cal yrs BP. These significant shifts in environmental parameters highlight the dynamic nature of the region's ecosystem during these particular timeframes.

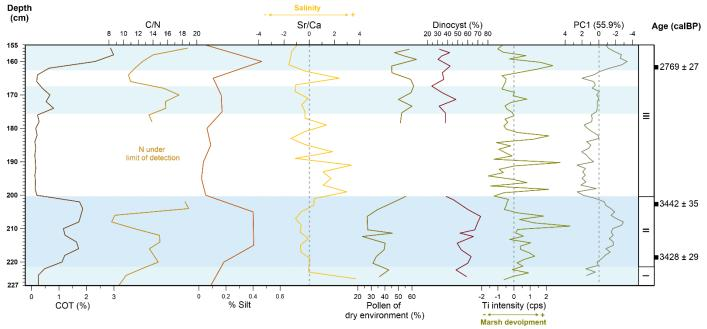


Figure 3 – KHII's main proxies' profile and phases.

Holocene Climate Variability and Coastal Responses in Northwest Africa

In the present days, during the boreal winter season, the characteristics of storms, including their location, intensity, and frequency in the North Atlantic, are predominantly influenced by the dynamics of the jet stream and the atmospheric pressure systems within the region. This relationship is elucidated by the NAO index, with anomalies correlated to fluctuations in solar activity, notably in ultraviolet radiation ⁵⁸. In the positive phase of the NAO,

intensified westerly winds push the storm track northward, directing it towards northern Europe. Consequently, this region witnesses warmer and wetter conditions, while northern Africa and southern Europe face drier-than-normal weather. Conversely, during the negative phase, the storm tracks shift southward, resulting in increased precipitation in the western Mediterranean and northern Africa and causing northern Europe to experience colder and drier conditions than usual ^{59–61}. Throughout the Holocene, both models and paleoclimate reconstructions have indicated that orbital changes led to a progressively steeper temperature gradient and an overall northward shift in the storm track towards the present days ^{60–64}. In the late Holocene, the northern hemisphere witnessed recurring cooling events, as documented by Bond et al.⁶⁵. These events, potentially linked to reduced solar irradiance, may have given rise to a scenario reminiscent of a negative phase of the NAO. This climatic pattern, a consequence of the interplay of atmosphere-ocean dynamics, resulted in increased precipitation and storm activity across southern Europe and North Africa 66. Data from a marine core retrieved off the coast of western Africa (at 20° N) indicates that the Holocene climatic cycles closely paralleled synchronous changes in Sea Surface Temperature (SST), emphasizing a strong inphase relationship between high- and low-latitude climates ¹⁵. Our sediment core has documented two periods of salt marsh expansion in the most inland portions of the Khnifiss Lagoon in 3.5 kyrs BP (event 1 = E1) and 2.7 kyrs BP (event 2 = E2). Coastal wetlands in arid regions can respond to changes in the i) relative sea level; ii) fluvial apport variation; iii) precipitation amount; iii) wind structure linked to the tidal inlet dynamics; and iv) extreme events such as tsunamis and storms ^{45,67–70}. At the ebb-dominated Khnifiss Lagoon, previous studies indicated that when storm surges are directed to the continent, increased wave energy causes an enhanced hydraulic slope in the flooding tide within the inlet channel, leading to a net landward movement of sediment and water. This process culminates in the upbuilding of the flood tidal delta – with the deposition of higher

348

349

350

351

352

353

354

355

356

357

358

359

360

361

362

363

364

365

366

367

368

369

370

371

372

grain size – and in the washover of smaller grain size sediments on the salt marsh, allowing its development and expansion ^{45,47,69,71}. A comprehensive analysis, incorporating both remote sensing data and geochemical assessments, has provided a detailed account of the dynamics within the Khnifiss Lagoon over the past century. This investigation has suggested varying degrees of sensitivity to climatic events depending on the proximity to the lagoon's inlet. Notably, the more inland regions of the lagoon appear to be impacted solely by significant climatic events ⁴⁵. To comprehend the dynamics behind progradation events E1 and E2, we conducted a Principal Components Analysis (PCA) using data on TOC content, Sr/Ca ratio, silt content, and Ti from KHII. Notably, the first principal component accounted for a significant 56% of the explained variance, as shown in Figure 5a, and revealed a distinct pattern characterized by alternating phases of decrease and increase, which decreases were linked to salt marsh accretion. These data are in agreement with different paleoenvironmental studies carried out on the Moroccan Atlantic coast (Fig. 5b) that show high-energy-deposited-sediments occurring at the same time as E1 and E2, suggesting a regional forcing causing these marine transgressions. These on-shore deposits were reported in the form of fine sediments layers at the estuaries of Tahaddart (35.5° N) ^{10,72} and Loukkos (35.15° N) ⁴ and at the Moulay-Bousalham (34°N) and Oualidia (32°N) lagoons ^{38,39,54}, and marine gastropods shells deposited at Moulay Douraïne (31° N) ⁷³. Biogeographic evidence from the NW African coast (28 – 19° N) suggests a transgression event taking place around 3.5 kyrs BP ⁷⁴, also recorded by wetlands on the Atlantic coast of Spain in addition to another one around 2.8 kyrs BP ^{75–77}. Changes in Holocene vegetation in France and southwest Spain indicate a humid period between 3.4 and 2.8 kyrs BP, with two arid phases (4.3 – 3.4 kyrs BP and 2.8 – 1.7 kyrs BP) flanking it ⁷⁸ (Jalut et al. 2000). Along the Portuguese coast, a humid period occurred around 3 kyrs BP, interrupting the drier conditions that preceded and followed it ⁷⁹. Flood frequency records from northeastern Morocco also point to increased precipitation

374

375

376

377

378

379

380

381

382

383

384

385

386

387

388

389

390

391

392

393

394

395

396

397

398

between 3.2 and 2.7 kyrs BP 80. In the western Mediterranean, increased precipitation recorded around 3.3 and 2.7 kyrs BP ⁶⁶ coincided with low NAO stages ⁸¹. Both simulations ²⁵ and paleo records ^{18,28,29,32,52,82–84} indicate humid conditions in the northern Africa around 3 kyrs. On a millennial timescale, coastal areas' sediments can become more or less likely to record overwash deposition according to variations of relative sea level, inlet(s) position and size, and sediment supply changes ^{10,85,86}. This can lead to variations in the record of events' frequency and intensity in the sediments, resulting in potential delays or omissions when comparing these events across different environments. Nevertheless, the sediment records along the Morocco, Iberian Peninsula, and the Mediterranean point to high-energy events and humid conditions around 3.5 kyrs and 2.8 kyrs BP, impacting as south as 27° N. For the Khnifiss Lagoon, the E2 relative lower sedimentation, when compared to E1, and the abundance of gypsum rosettes during this period are climatically influenced and are a consequence of the rising aridity trend observed in Morocco 87 (Fig. 5c) and NW Africa in general ²⁹ (Fig. 5d) that may have limited the saltmarsh accretion. Peak synchronism among the Khnifiss Lagoon and other proxy records, as evident in Figure 5, indicates an influence of storm surges that probably caused the inlet opening and widening and water to arrive even in the most distant parts of the lagoon. In combination with a more humid climate, the salt marsh thrived in this portion of the lagoon during these events; however, once drier conditions settled in, the marsh gave way to a salt flat, present until these days. Currently, the climate in our study region is dominated by the baroclinic variation over the North Atlantic 88, and therefore, we hypothesize that our record can be compared to proxies from higher latitudes in the northern hemisphere. Between 3.5 kyrs BP and 2.6 kyrs BP, proxy records point to low temperatures in the Northern Hemisphere, as suggested by the stacked record of Ice-Rafted Debris (IRD) reconstructed in the North Atlantic (Bond #2)¹⁴. During the late Holocene, the cooling observed in the North Atlantic region may be attributed to atmospheric-ocean dynamics, including changes in the strength of sub-tropical

400

401

402

403

404

405

406

407

408

409

410

411

412

413

414

415

416

417

418

419

420

421

422

423

424

gyres, as previously explained. This cooling increased precipitation over Northwestern Africa and the Mediterranean, causing a southward shift in the storm tracks. These changes are reflected in the North Atlantic storm index (Fig. 5e; ⁶⁴. This climatic scenario is 428 comparable with the present NAO negative phase 89 and is evident in the reconstructed 429 Holocene NAO index⁸¹ (Fig. 5f) and pointed out previously⁸². When reviewing paleoclimate 430 records from diverse global regions, researchers have pinpointed up to six noteworthy 432 periods of rapid climate change (RCC) within the Holocene. A distinct cooling trend in polar regions marked these RCC events. Among these, one particularly significant RCC event unfolded between 3.5 and 2.5 kyrs BP ^{12,14} that may have been linked with the negative NAO-like scenarios that impacted northwest Africa. The termination of the African Humid Period (AHP) has been the subject of debate within the scientific community, with most studies convergent on an overall abrupt climatic change occurring at ~5.5 kyrs BP ^{15,18,90,91}. However, few other studies favor a more gradual transition ^{21,28,29}. The Khnifiss Lagoon, located at 27°N, currently has a climate dominated by the North Atlantic climate system 88. However, during the Holocene, this latitude 441 represented the boundary between a dominance by this system at north and a monsoonal climate system dominance at south ¹⁸. In the transition from mid- to late Holocene, this 442 region was under the influence of the northernmost expansion of the West African Summer 443 Monsoon (WASM) 11,28,31,32,36,83. Therefore, the Khnifiss Lagoon's core, with its sensitivity 444 to the interplay of these two climatic systems, supports the idea of a gradual climate transition in Northwest Africa's coastal regions and records humid conditions until ca 2.7 kyrs BP. This observation agrees with other studies that suggest that a humid period can be 447 clearly recognized from about 5 kyrs BP to 3 kyrs BP in North Africa 92 and until 2 kyrs BP 448 in south Morocco ⁹³. Hence, we claim that the proposed prolongation of wetter conditions in 450 the Atlantic Sahara was a consequence of the combination of i) RCC events characterized by polar cooling that may have caused an NAO-like scenario that triggered the southward

426

427

431

433

434

435

436

437

438

439

440

445

446

449

migration and weakening of the Azores High and storminess over north Africa and ii) a northward expansion of the West African Summer Monsoon (WASM). These conditions sustain the concept of a possible teleconnection between hydrological conditions over Northwest Africa and the North Atlantic climatic variability. On a smaller scale, our work, in conjunction with Nogueira et al. ⁴⁵, highlights the resilience of coastal wetlands to climate fluctuations. It underscores the significant influence of humidity conditions, particularly in arid regions, on salt marsh accretion and inland expansion.

Anticipated global warming may reduce the temperature gradient in mid- to high latitudes, causing winter storm tracks to shift southward and increasing the frequency of storms along Morocco's Atlantic coast ⁶⁴. Enhancing our knowledge of the environmental feedback to these changes is crucial in minimizing uncertainties associated with such shifts, which is essential for effective climate adaptation strategies.

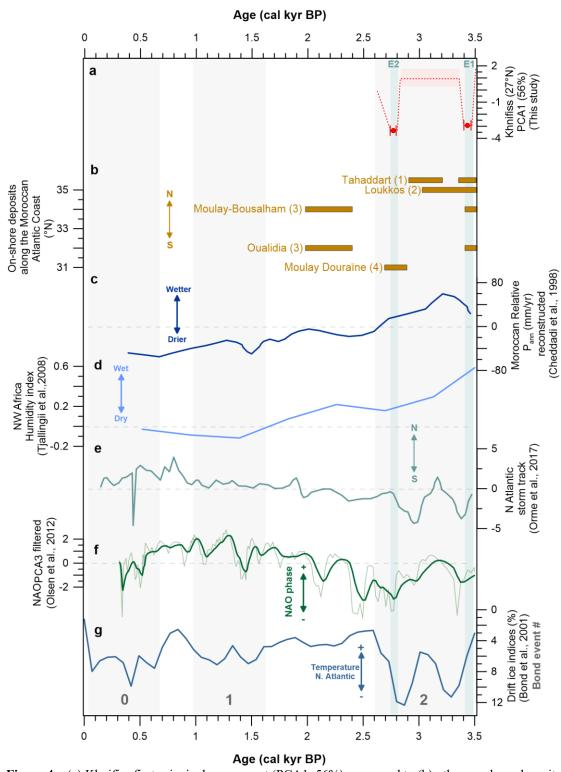


Figure 4 – (a) Khnifiss first principal component (PCA1, 56%) compared to (b) other on-shore deposits along the Moroccan Atlantic coast at: (1) Tahaddart estuary10, (2) Loukkos estuary4, (3) Moulay-Boulsalham and Oualidia coastal lagoons39 and (4) Moulay Douraine94; (c) Moroccan relative precipitation reconstruction based on pollen records50; (d) NW Africa Humidity index29; (e) North Atlantic storm track reconstruction64; (f) North Atlantic Oscillation (NAO) reconstruction81 and (g) North Atlantic drift ice indices48. Vertical gray bars and numbers represent the different Bond events while green vertical bars mark the timing of high energy events (Event 1: E1, Event 2: E2) recorded at the Khnifiss Lagoon.

473 **CONCLUSION**

474 The challenges posed by climate change in Morocco and Northwest Africa are significant 475 and multifaceted. The region grapples with environmental and societal threats like storms, 476 earthquakes, and rising sea levels, all exacerbated by urbanization and resource exploitation. The research conducted in the Khnifiss Lagoon serves as a valuable window into the 477 478 transition from the mid to late Holocene, shedding light on the intricate relationship between 479 climate patterns in the North Atlantic and the climate in NW Africa. 480 The paleoenvironmental reconstruction in the Khnifiss Lagoon has revealed a 481 synchronization between increased storminess and delayed aridification in NW Africa and 482 cooling events in the North Atlantic during the mid- to late Holocene transition. As 483 previously suggested by other researchers, a negative NAO-like scenario could be 484 responsible for such circumstances in south Morocco. At the same time, these conditions 485 must have delayed the aridification trend in the north Saharan coastal environments, which 486 only started after about 2.7 kyrs BP. This suggests that the African Humid Period termination, usually regarded as ca 5.5 kyrs BP, must have happened at different times 487 across North Africa due to environmental specificities. More research on the exact time and 488 nature of these changes, extending the knowledge further back in the past with high 489 490 resolution archives is needed to understand the extension of the impacts and the climatic feedback between NW Africa and conditions in the North Atlantic. 491 The emphasis on understanding the dynamic interplay between climate fluctuations and 492 coastal environments highlights the resilience and adaptability of these regions. With the 493 494 specter of global warming on the horizon, research focusing on predicting possible changes 495 in storm patterns along Morocco's Atlantic coast is necessary. These findings can potentially enhance climate prediction models, offering opportunities to better prepare for and adapt to 496 the evolving climate patterns in the region. Overall, the knowledge gained from these studies 497

represents a critical step towards addressing the climate challenges in Northwest Africa and fortifying the region's resilience in the face of climate change.

500

501

REFERENCES

- Niang, I. et al. Africa. in Climate Change 2014: Impacts, Adaptation and Vulnerability Contributions
 of the Working Group II to the Fifth Assessment Report of the Intergovernmental Panel on Climate
 Change. 1199–1265 (Cambridge University Press, 2014).
- Mhammdi, N. et al. Marine storms along the Moroccan Atlantic coast: An underrated natural hazard?
 J. African Earth Sci. 163, 103730 (2020).
- Cherkaoui, T. & El Hassani, A. Seismicity and Seismic Hazard in Morocco 1901-2010. *Bull. l'Institut Sci.* 34, 45–55 (2012).
- Mhammdi, N. *et al.* Sedimentary evidence of palaeo-tsunami deposits along the Loukkos estuary
 (Moroccan Atlantic Coast). *Journal Tsunami Soc. Int.* 34, 83–100 (2015).
- 5. Harmouzi, H. *et al.* Landslide susceptibility mapping of the Mediterranean coastal zone of Morocco 512 between Oued Laou and El Jebha using artificial neural networks (ANN). *Arab. J. Geosci.* **12**, 696 513 (2019).
- 514 6. Wadi Flash Floods. (Springer Singapore, 2022). doi:10.1007/978-981-16-2904-4.
- Satta, A., Snoussi, M., Puddu, M., Flayou, L. & Hout, R. An index-based method to assess risks of
 climate-related hazards in coastal zones: The case of Tetouan. *Estuar. Coast. Shelf Sci.* 175, 93–105
 (2016).
- 8. Royaume du Maroc. *Portrait de secteur de pêche maritime au Maroc*. (2015).
- Snoussi, M., Khouakhi, A. & Niang-diop, I. Geomorphology Impacts of sea-level rise on the Moroccan
 coastal zone: Quantifying coastal erosion and flooding in the Tangier Bay. 107, 32–40 (2009).
- 521 10. Khalfaoui, O., Dezileau, L., Degeai, J. P. & Snoussi, M. A late Holocene record of marine high-energy
 522 events along the Atlantic coast of Morocco: new evidences from the Tahaddart estuary.
- *Geoenvironmental Disasters* **7**, (2020).

- 524 11. Ait Brahim, Y., Bouchaou, L. & Wanaim, A. Speleothem-based paleoclimate research in South
- Morocco: Interest and perspectives. Front. Sci. Eng. 11, 9–16 (2021).
- 526 12. Mayewski, P. a. et al. Holocene climate variability. Quat. Res. 62, 243-255 (2004).
- 527 13. Haug, G. H. Southward Migration of the Intertropical Convergence Zone Through the Holocene.
- 528 Science (80-.). 293, 1304–1308 (2001).
- 529 14. Bond, G. et al. Persistent solar influence on north atlantic climate during the Holocene. Science (80-.).
- **294**, 2130–2136 (2001).
- 531 15. deMenocal, P. et al. Abrupt onset and termination of the African Humid Period: Quat. Sci. Rev. 19,
- **532** 347–361 (2000).
- 533 16. Claussen, M., Kubatzki, C., Brovkin, V. & Ganopolski, A. Simulation of an abrupt change in Saharan
- vegetation in the mid-Holocene. *Geophys. Res. Lett.* **26**, 2037–2040 (1999).
- Haug, G. H., Hughen, K. A., Sigman, D. M., Peterson, L. C. & Röhl, U. Southward migration of the
- intertropical convergence zone through the holocene. Science (80-.). 293, 1304–1308 (2001).
- 537 18. Kuhlmann, H., Meggers, H., Freudenthal, T. & Wefer, G. The transition of the monsoonal and the N
- Atlantic climate system off NW Africa during the Holocene. *Geophys. Res. Lett.* **31**, 1–4 (2004).
- 539 19. McGee, D., Donohoe, A., Marshall, J. & Ferreira, D. Changes in ITCZ location and cross-equatorial
- heat transport at the Last Glacial Maximum, Heinrich Stadial 1, and the mid-Holocene. Earth Planet.
- 541 *Sci. Lett.* **390**, 69–79 (2014).
- 542 20. Kuhlmann, H., Freudenthal, T., Helmke, P. & Meggers, H. Reconstruction of paleoceanography off
- NW Africa during the last 40,000 years: Influence of local and regional factors on sediment
- 544 accumulation. Mar. Geol. 207, 209–224 (2004).
- 545 21. Tierney, J. E., Pausata, F. S. R. & DeMenocal, P. B. Rainfall regimes of the Green Sahara. Sci. Adv. 3,
- 546 (2017).
- 547 22. Jolly, D., Harrison, S. P., Damnati, B. & Bonnefille, R. Simulated climate and biomes of Africa during
- the late Quaternary: Comparison with pollen and lake status data. *Quat. Sci. Rev.* 17, 629–657 (1998).
- 549 23. Shanahan, T. M. et al. Atlantic forcing of persistent drought in West Africa. Science (80-.). 324, 377–
- 550 380 (2009).

- 551 24. Claussen, M., Dallmeyer, A. & Bader, J. Theory and Modeling of the African Humid Period and the
- *Green Sahara*. vol. 1 (Oxford University Press, 2017).
- 553 25. Specht, N. F., Claussen, M. & Kleinen, T. Simulated range of mid-Holocene precipitation changes
- from extended lakes and wetlands over North Africa. Clim. Past 18, 1035–1046 (2022).
- 555 26. Kröpelin, S. et al. Climate-Driven Ecosystem Succession in the Sahara: The Past 6000 Years. Science
- 556 *(80-.)*. **320**, 765–768 (2008).
- 557 27. Bloszies, C., Forman, S. L. & Wright, D. K. Water level history for Lake Turkana, Kenya in the past
- 558 15,000 years and a variable transition from the African Humid Period to Holocene aridity. *Glob. Planet.*
- 559 *Change* **132**, 64–76 (2015).
- 560 28. Höpker, S. N. et al. Pronounced Northwest African Monsoon Discharge During the Mid- to Late
- 561 Holocene. *Front. Earth Sci.* **7**, 1–17 (2019).
- 562 29. Tjallingii, R. et al. Coherent high- and low-latitude control of the northwest African hydrological
- 563 balance. *Nat. Geosci.* 1, 670–675 (2008).
- 30. Armitage, S. J., Bristow, C. S. & Drake, N. A. West African monsoon dynamics inferred from abrupt
- fluctuations of Lake Mega-Chad. *Proc. Natl. Acad. Sci.* **112**, 8543–8548 (2015).
- 566 31. Faure, H. Changements climatiques au sud des regions mediterranennes: le Sahara et le Sahel au
- Quaternaire. in Quaternary climate in Western Medi-terranean (ed. Lopez-Vera, F.) 533–534
- 568 (Universidad Autonoma, 1986).
- 569 32. Wengler, L. & Vernet, J. L. Vegetation, sedimentary deposits and climates during the Late Pleistocene
- and Holocene in eastern Morocco. *Palaeogeogr. Palaeoclimatol. Palaeoecol.* **94**, 141–167 (1992).
- Weldeab, S., Lea, D. W., Schneider, R. R. & Andersen, N. 155,000 Years of West African Monsoon
- and Ocean Thermal Evolution. *Science* (80-.). **316**, 1303–1307 (2007).
- 573 34. Ghandour, I. M. et al. Mid-Late Holocene Paleoenvironmental and Sea Level Reconstruction on the Al
- Lith Red Sea Coast, Saudi Arabia. Front. Mar. Sci. 8, 1–20 (2021).
- 575 35. Ritchie, J. C., Eyles, C. H. & Haynes, C. V. Sediment and pollen evidence for an early to mid-
- Holocene humid period in the eastern Sahara. *Nature* **314**, 352–355 (1985).
- 577 36. Sha, L., Brahim, Y. A., Wassenburg, J. A., Yin, J. & Peros, M. How Far North Did the African
- Monsoon Fringe Expand During the African Humid Period? Insights From Southwest Moroccan

- 579 Speleothems Geophysical Research Letters. 93–102 (2019) doi:10.1029/2019GL084879.
- 580 37. Baqloul, A. et al. Climate and land-use effects on hydrological and vegetation signals during the last
- three millennia: Evidence from sedimentary leaf waxes in southwestern Morocco. *Holocene* 31, 699–
- 582 708 (2021).
- 583 38. Raynal, J. & Ballouche, A. Nouvelles données sur la formation des systèmes lagunaires atlantiques
- marocains pendant le cycle mellahien. (1985) doi:10.13140/RG.2.1.2517.3928.
- 585 39. Ballouche, A. & Carruesco, C. Evolution holocène d'un écosystème lagunaire : la lagune de Oualidia
- 586 (Maroc atlantique). Rev. géologie Dyn. géographie Phys. 27, 113–118 (1986).
- 587 40. Beaubrun, P.-C., Thevenot, M. & Schouten, J. R. Wintering and summering water bird populations in
- the Khnifiss Lagoon. in The Khinifiss lagoon and its sorrouding environment (Province of L'ayoune,
- 589 *Morocco*) (eds. Dakki, M. & Ligny, W. de) 125–140 (Trav. Inst. Sci., 1988).
- 590 41. Dakki, M. & Ligny, W. de. The Khnifiss lagoon and its sorrounding environment (Province of
- 591 L'ayoune, Morocco). Trav. Inst. Sci. (1988).
- 592 42. Dakki, M. & Parker, D. M. The Khnifiss Lagoon and adjacent desert area: geographical description
- and recent coastline changes. in *The Khinifiss lagoon and its sorrouding environment (Province of and its sorrouding environment)*
- 594 *L'ayoune, Morocco)* (eds. Dakki, M. & Ligny, W. de) 2–6 (1988).
- 595 43. Idrissi, J. L. et al. Organisation et fonctionnement d'un écosystème côtier du Maroc : la lagune de
- 596 Khnifiss. Rev. des Sci. l'eau 17, 447–462 (2004).
- 597 44. Ait Brahim, Y. et al. Speleothem records decadal to multidecadal hydroclimate variations in
- 598 southwestern Morocco during the last millennium. *Earth Planet. Sci. Lett.* **476**, 1–10 (2017).
- 599 45. Nogueira, J. et al. Coastal wetland responses to a century of climate change in northern Sahara,
- 600 Morocco. *Limnol. Oceanogr.* 67, 285–299 (2022).
- 601 46. McGregor, H. V, Dima, M., Fischer, H. W. & Mulitza, S. Rapid 20th-Century Increase in Coastal
- Upwelling off Northwest Africa. *Science* (80-.). **315**, 637–639 (2007).
- 47. Agbani, M. A. El, Fekhaoui, M., Bayed, A. & Schouten, J. R. The Khnifiss Lagoon and adjacent
- waters: hydrology and hydrodynamics. in *The Khnifiss Lagoon and its surrounding environment*
- 605 (Province of La'youne, Morocco) (eds. Dakki, M. & Ligny, W. de) 17–26 (Trav. Inst. Sci., 1988).
- 606 48. Bond, G. et al. Persistent Solar Influence on North Atlantic Climate During the Holocene. Science (80-

- 607 .). **294**, 2130–2136 (2001).
- 608 49. Bond, G. et al. A pervasive millennial-scale cycle in North Atlantic Holocene and glacial climates.
- 609 Science (80-.). 278, 1257–1266 (1997).
- 610 50. Cheddadi, R., Lamb, H. F., Guiot, J. & Van Der Kaars, S. Holocene climatic change in Morocco: A
- quantitative reconstruction from pollen data. Clim. Dyn. 14, 883–890 (1998).
- 612 51. Mook, W. G. & van der Plicht, J. Reporting 14 C Activities and Concentrations. *Radiocarbon* 41, 227–
- 613 239 (1999).
- 52. Ndiaye, A. et al. Reconstruction of the holocene climate and environmental changes of Niayes peat
- bog in northern coast of Senegal (NW Africa) based on stable isotopes and charcoals analysis. *Quat.*
- 616 Sci. Rev. 289, 107609 (2022).
- 617 53. Pannozzo, N., Smedley, R. K., Plater, A. J., Carnacina, I. & Leonardi, N. Novel luminescence
- diagnosis of storm deposition across intertidal environments. Sci. Total Environ. 867, 161461 (2023).
- 619 54. Ballouche, A., Lefevre, D., Carruesco, C., Raynal, J. P. & Texier, J. P. Holocene environments of
- 620 coastal and continental Morocco. Quat. Clim. West. Mediterr. 517–531 (1986)
- doi:10.13140/2.1.1724.7529.
- 622 55. Winsemann, J., Hartmann, T., Lang, J., Fälber, R. & Lauer, T. Depositional architecture and
- aggradation rates of sand-rich, supercritical alluvial fans: Control by autogenic processes or high-
- frequency climatic oscillations? Sediment. Geol. 440, (2022).
- 625 56. Torfstein, A., Gavrieli, I., Katz, A., Kolodny, Y. & Stein, M. Gypsum as a monitor of the paleo-
- 626 limnological-hydrological conditions in Lake Lisan and the Dead Sea. *Geochim. Cosmochim. Acta* 72,
- 627 2491–2509 (2008).
- 628 57. Parker, D., Bell, R. & Pye, S. Soils of the coastal platform between Khnifiss Lagoon and Tarfaya. in
- The Khnifiss Lagoon and its surrounding environment (Province of La'youne, Morocco) (eds.
- 630 Mohamed Dakki & Ligny, W. De) 172 (Trav. Inst. Sci., 1988).
- 631 58. Martin-Puertas, C. et al. Regional atmospheric circulation shifts induced by a grand solar minimum.
- 632 *Nat. Geosci.* **5**, 397–401 (2012).
- 633 59. Hurrell, J. W. Decadal Trends in the North Atlantic Oscillation: Regional Temperatures and
- Precipitation. *Science* (80-.). **269**, 676–679 (1995).

- 635 60. Orme, L. C. et al. Aeolian sediment reconstructions from the Scottish Outer Hebrides: Late Holocene
- storminess and the role of the North Atlantic Oscillation. *Quat. Sci. Rev.* **132**, 15–25 (2016).
- 637 61. Goslin, J. et al. Holocene centennial to millennial shifts in North-Atlantic storminess and ocean
- 638 dynamics. Sci. Rep. 8, 1–12 (2018).
- 639 62. Brayshaw, D. J., Hoskins, B. & Black, E. Some physical drivers of changes in the winter storm tracks
- over the North Atlantic and Mediterranean during the Holocene. *Philos. Trans. R. Soc. A Math. Phys.*
- 641 Eng. Sci. 368, 5185–5223 (2010).
- 63. Bakke, J., Lie, Ø., Dahl, S. O., Nesje, A. & Bjune, A. E. Strength and spatial patterns of the Holocene
- wintertime westerlies in the NE Atlantic region. *Glob. Planet. Change* **60**, 28–41 (2008).
- 644 64. Orme, L. C. et al. Past changes in the North Atlantic storm track driven by insolation and sea-ice
- 645 forcing. Geology 45, 335–338 (2017).
- 646 65. Bond, G. et al. A Pervasive Millennial-Scale Cycle in North Atlantic Holocene and Glacial Climates.
- 647 Science (80-.). 278, 1257–1266 (1997).
- 648 66. Zielhofer, C. et al. Western Mediterranean hydro-climatic consequences of Holocene ice-rafted debris
- 649 (Bond) events. Clim. Past 15, 463–475 (2019).
- 650 67. Deaton, C. D., Hein, C. J. & Kirwan, M. L. Barrier island migration dominates ecogeomorphic
- 651 feedbacks and drives salt marsh loss along the Virginia Atlantic Coast, USA. Geology (2017)
- doi:10.1130/G38459.1.
- 653 68. Schuerch, M. et al. Future response of global coastal wetlands to sea-level rise. Nature (2018)
- doi:10.1038/s41586-018-0476-5.
- 655 69. Roman, C. T., Peck, J. A., Allen, J. R., King, J. W. & Appleby, P. G. Accretion of a New England
- 656 (U.S.A.) salt marsh in response to inlet migration, storms, and sea-level rise. Estuar. Coast. Shelf Sci.
- 657 (1997) doi:10.1006/ecss.1997.0236.
- 658 70. Więski, K., Guo, H., Craft, C. B. & Pennings, S. C. Ecosystem Functions of Tidal Fresh, Brackish, and
- 659 Salt Marshes on the Georgia Coast. *Estuaries and Coasts* **33**, 161–169 (2010).
- 71. FitzGerald, D. M. Shoreline Erosional-Depositional Processes Associated with Tidal Inlets. *Hydrodyn*.
- 661 Sediment Dyn. Tidal Inlets 29, 186–225 (1988).
- 662 72. Khalfaoui, O. et al. Paleoenvironmental evolution and evidence of marine submersion events from

- mid-to late Holocene in northwestern Morocco: The case of the Tahaddart lower estuary. Cont. Shelf
- 664 Res. 256, 104958 (2023).
- 665 73. Weisrock, A. L. E. Late-middle pleistocene, late pleistocene and holocene palaeo-sea-level records at
- agadir and the atlantic atlas coastal reach, morocco: An updated overview. Quaternaire 23, 211–225
- 667 (2012).
- 668 74. Petit-Maire, N. Holocene biogeographical variation along the northwestern African coast (28 19 N).
- in Sahara and the surrounding areas (eds. Sarnthein, M., Seibold, E. & Rognon, P.) 365–377
- 670 (Balkema, 1980).
- 671 75. Zazo, C. et al. The coastal archives of the last 15ka in the Atlantic-Mediterranean Spanish linkage
- area: Sea level and climate changes. *Quat. Int.* **181**, 72–87 (2008).
- 673 76. Lario, J. et al. Holocene palaeotsunami catalogue of SW Iberia. Quat. Int. 242, 196–200 (2011).
- 77. Ruiz, F. et al. Geomorphology Sedimentological and geomorphological imprints of Holocene tsunamis
- in southwestern Spain: An approach to establish the recurrence period. Geomorphology 203, 97–104
- 676 (2013).
- 78. Jalut, G., Esteban Amat, A., Bonnet, L., Gauquelin, T. & Fontugne, M. Holocene climatic changes in
- the Western Mediterranean, from south-east France to south-east Spain. *Palaeogeogr. Palaeoclimatol.*
- 679 Palaeoecol. 160, 255–290 (2000).
- 680 79. Santos, L., Sánchez-Goñi, M. F., Freitas, M. C. & Andrade, C. Climatic and environmental changes in
- the Santo André coastal area (SW Portugal) during the last 15,000 years. in *Quaternary climatic*
- changes and environmental crises in the Mediterranean Region 175–179 (2003).
- 683 80. Zielhofer, C., Bussmann, J., Ibouhouten, H. & Fenech, K. Flood frequencies reveal Holocene rapid
- 684 climate changes (Lower Moulouya River, northeastern Morocco). J. Quat. Sci. 25, 700–714 (2010).
- 685 81. Olsen, J., Anderson, N. J. & Knudsen, M. F. Variability of the North Atlantic Oscillation over the past
- 5,200 years. *Nat. Geosci.* **5**, 808–812 (2012).
- 687 82. Holz, C., Stuut, J. B. W., Henrich, R. & Meggers, H. Variability in terrigenous sedimentation processes
- 688 off northwest Africa and its relation to climate changes: Inferences from grain-size distributions of a
- Holocene marine sediment record. Sediment. Geol. 202, 499–508 (2007).
- 690 83. Kim, J. H. et al. Impacts of the North Atlantic gyre circulation on Holocene climate off northwest

- 691 Africa. *Geology* **35**, 387–390 (2007).
- 692 84. Bouimetarhan, I. et al. Palynological evidence for climatic and oceanic variability off NW Africa
- during the late Holocene. *Quat. Res.* **72**, 188–197 (2009).
- 694 85. Woodruff, J. D., Irish, J. L. & Camargo, S. J. Coastal flooding by tropical cyclones and sea-level rise.
- 695 *Nature* **504**, 44–52 (2013).
- 696 86. Dezileau, L. et al. Intense storm activity during the Little Ice Age on the French Mediterranean coast.
- 697 Palaeogeogr. Palaeoclimatol. Palaeoecol. 299, 289–297 (2011).
- 698 87. Cheddadi, R., Lamb, H. F., Guiot, J. & Van Der Kaars, S. Holocene climatic change in Morocco: A
- quantitative reconstruction from pollen data. Clim. Dyn. 14, 883–890 (1998).
- 700 88. Knippertz, P., Christoph, M. & Speth, P. Long-term precipitation variability in Morocco and the link to
- the large-scale circulation in recent and future climates. *Meteorol. Atmos. Phys.* **83**, 67–88 (2003).
- 702 89. Jalali, B., Sicre, M.-A., Azuara, J., Pellichero, V. & Combourieu-Nebout, N. Influence of the North
- Atlantic subpolar gyre circulation on the 4.2 ka BP event. Clim. Past 15, 701–711 (2019).
- 704 90. McGee, D., deMenocal, P. B., Winckler, G., Stuut, J. B. W. & Bradtmiller, L. I. The magnitude, timing
- and abruptness of changes in North African dust deposition over the last 20,000 yr. Earth Planet. Sci.
- 706 *Lett.* **371–372**, 163–176 (2013).
- 707 91. Collins, J. A. et al. Rapid termination of the African Humid Period triggered by northern high-latitude
- 708 cooling. *Nat. Commun.* **8**, 1372 (2017).
- 709 92. Roberts, N. The Holocene: an environmental history. (John Wiley & Sons, 2014).
- 710 93. Weisrock, A. Geomorphologie et Paleoenvironments de l'Atlas atlantique, Maroc. (Notes et Memoires
- 711 du Service Geologique du Maroc, 1993).
- 712 94. Weisrock, A. Geomorphologie et paleoenvironments de l'Atlas atlantique, Maroc. (Universite Paris I
- 713 Pantheon-Sorbonne, 1980).

714