This manuscript is a preprint that is currently under review in Interpretation (https://seg.org/Publications/Journals/Interpretation).

"CONJUGATE MARGINS" – AN OVERSIMPLIFICATION OF THE COMPLEX SOUTHERN NORTH ATLANTIC RIFT AND SPREADING SYSTEM?

Alexander L. Peace^{1,2} & J. Kim Welford²

¹School of Geography and Earth Sciences

McMaster University

Hamilton, Ontario, Canada

peacea2@mcmaster.ca

²Department of Earth Sciences,

Memorial University of Newfoundland,

St. John's, NL, Canada

kwelford@mun.ca

Original paper date of submission: 22/05/2019

Revised version submitted: 11/10/2019

ABSTRACT

The prevalence of conjugate margin terminology and studies in the scientific literature is testimony to the contribution that this concept and approach has made to the study of passive margins, and more broadly extensional tectonics. However, when applied to the complex rift, transform and spreading system of the southern North Atlantic (i.e. the passive margins of Newfoundland, Labrador, Ireland, Iberia and southern Greenland), it becomes obvious that at these passive continental margin settings additional geological phenomena complicate this convenient description. These aspects include: 1) the preservation of relatively undeformed continental fragments, 2) formation of transform systems and oblique rifts, 3) triple junctions (with both rift and spreading-axes), 4) multiple failed rift axes, 5) post-breakup processes such as magmatism, 6) localised subduction, and 7) ambiguity in identification of oceanic isochrons. Comparison of different published reconstructions of the region show ambiguity in conducting conjugate margin studies. This demonstrates the need for a more pragmatic approach to the study of continental passive margin settings where a greater emphasis is placed on the inclusion of these possibly complicating features in palinspastic reconstructions, plate tectonic, and evolutionary models.

INTRODUCTION

Passive margins represent a first-order plate tectonic feature, formed as a result of rifting followed by continental breakup whereby new oceanic crust is produced at a spreading axis (Eldholm and Sundvor, 1979; Bradley, 2008). This process leaves a complex, and highly variable, transition from relatively undeformed continental crust, sometimes called the proximal zone/domain, through necking and possibly exhumed domains, to oceanic crust (Lundin et al., 2018; Nirrengarten et al., 2018; Peron-Pinvidic and Manatschal, 2019). Passive margins are structurally diverse, but are typically classified as either magma-rich or magma-poor, in

reference to the volume of widespread rifting and breakup-related magmatism (Geoffroy, 2005; Franke, 2013; Guan et al., 2019).

Numerous tactics have been deployed to research passive margins, including a wide array of both geological and geophysical methodologies. However, irrespective of the individual methods used, one approach that has contributed significantly to our understanding of rift systems and passive margins is the notion of 'conjugate margins' (Wilson et al., 2001). A conjugate margin pair comprises two passive margins now located on different tectonic plates, separated by oceanic crust (including a spreading axis), that were once adjoined in the rift system that preceded breakup. Conjugate margin studies have been conducted globally, for example in the NE Atlantic (Skogseid and Eldholm, 1987; Kvarven et al., 2015; Gernigon et al., 2015, 2019), the southern North Atlantic (Welford et al., 2012; Sandoval et al., 2019), the Labrador Sea (Chian et al., 1995; Peace et al., 2016), the South Atlantic (Blaich et al., 2009), the Nova Scotia-Morocco margins (Tari et al., 2012; Louden et al., 2013), the South China Sea (Pichot et al., 2014; Song et al., 2019), the Gulf of Aden (Nonn et al., 2019), as well as Antarctica and its conjugates during the breakup of Gondwana (Williams et al., 2011; Veevers, 2012; Ball et al., 2013). Conjugate margin studies allow us to appreciate the large-scale structure of the rift system, and also to extrapolate concepts derived on one margin to its conjugate. This is useful in areas of limited data coverage where acquiring additional data may not be feasible.

At some geographical locations, near-orthogonal spreading, with minimal geological complications, makes it relatively easy to conduct conjugate margin studies. However, numerous complicating geological aspects often make such reconstructions problematic. In this article, we outline geological phenomena that introduce complications into conjugate margin studies, and thus palinspastic and plate tectonic reconstructions. We then test the influence of these aspects on the passive margins of the southern North Atlantic (i.e. the passive margins of

Newfoundland, Labrador, Ireland, Iberia and southern Greenland) (Figure 1), and relevant nearby regions, using published plate models for the region (Matthews et al., 2016; Nirrengarten et al., 2018). We find that conjugate margin studies are sometimes overly simplistic, ignoring aspects that could have significant implications for such models.

GEOLOGICAL SETTING

Opening of the North Atlantic Ocean represents one of the final stages of the dispersal of Pangaea (Frizon De Lamotte et al., 2015; Peace et al., 2019a). As such, the Atlantic Ocean is nearly entirely surrounded by passive continental margins, which effectively provides a continuous record from continental rifting to current oceanic accretion at the active Mid-Atlantic Ridge spreading centre (Nirrengarten et al., 2018) (Figure 1). This aspect makes it an ideal location to conduct this type of study. In addition, although conjugate margin studies have been conducted globally, the present study area was chosen as this region has been intensively studied, yet understanding of some principle aspects of the geodynamic evolution remain elusive (Hansen et al., 2009). For example, the rift/breakup kinematics and processes (Nirrengarten et al., 2018), the relationship between tectonics and magmatism (Hansen et al., 2009; Peace et al., 2019a), and regional structure (Foulger et al., 2019). Thus, a fundamental reappraisal of the conjugate margins approach that underpins much of the regional understanding is appropriate and timely.

The structure and evolution of many of the passive margins of the southern North Atlantic are known in detail from decades of work (Shannon et al., 1995; Hitchen, 2004; Naylor and Shannon, 2005; Tucholke et al., 2007; Sibuet et al., 2007a; Welford et al., 2012; Magee et al., 2014; Gouiza et al., 2015, 2016; Dafoe et al., 2017; Roberts et al., 2018; Sandoval et al., 2019). As a result, some of the best-studied passive margins are located in this region, such as the Grand Banks, offshore Newfoundland, and the Iberian margin (Eddy et al., 2017) (Figure

1). However, the region also contains less-well-studied margins such as the northern Newfoundland Margin (i.e. the Orphan Basin; Figures 1 and 2), parts of the Irish Margin (i.e. the Rockall and Porcupine basins) (Roberts et al., 2018), southern Greenland, and Labrador (Peace et al., 2016). Geological research in the region (Figure 1) has been driven by both the promising hydrocarbon prospectivity of the marginal basins (Enachescu, 2006; Schofield et al., 2018), and because this region represents an ideal area to study some of the fundamental aspects of tectonics, including the "Wilson Cycle" (Wilson, 1966; Thomas, 2006, 2018).

Despite the research focus on the margins of the southern North Atlantic, the mechanisms driving extensional deformation in the continental domains leading to the creation of new oceanic crust, and thus passive margins, remains a topic of considerable current research interest (Nirrengarten et al., 2018; Gouiza and Paton, 2019). Current areas of research in this area include, but are not limited to: 1) timing of spatially and temporally overlapping and interacting rifting events (Gouiza et al., 2015), 2) sediment distribution, provenance and facies (Tyrrell et al., 2007), 3) timing of structural development and its relationship with hydrocarbon prospectivity (Enachescu et al., 2004), 4) the role of pre-existing structures in controlling rift evolution and margin architecture (Doré et al., 1999), and 5) the causes and consequences of rift- and breakup-related magmatism (Keen et al., 2014; Peace et al., 2018c).

Opening of the North Atlantic

Prior to breakup, the proto-North Atlantic was an amalgamation of Archean and Proterozoic terranes (Kerr et al., 1996; St-Onge et al., 2009), with the structures in these pre-existing terranes known to have exerted considerable influence on rift evolution (Doré et al., 1997; Ady and Whittaker, 2018; Peace et al., 2018a, 2018b; Schiffer et al., 2018a; Heron et al., 2019).

Between the Devonian collapse of the Caledonian Orogeny and breakup in the Mesozoic-Cenozoic, the proto-North Atlantic region experienced numerous discrete and overlapping extensional episodes, which are documented in the stratigraphic record (Umpleby, 1979; Sinclair, 1995; Stoker et al., 2017). Regional extension possibly started in the Permian, with events documented throughout the Jurassic, Triassic and Cretaceous (Stoker et al., 2017), as well as contemporaneous rift-related magmatism also suggesting regional extension (Larsen et al., 2009; Peace et al., 2018c, 2019a).

Following these regional rifting events, propagation of the Central Atlantic into the proto-North Atlantic began in Early Aptian time, producing the oldest oceanic crust in the present study area (Lundin, 2002; Eddy et al., 2017). This is recorded as the M0 anomaly offshore Iberia and Newfoundland (Funck, 2003). Seafloor spreading is believed to have reached the Galicia Bank (Figure 1) by the late Aptian (Boillot and Malod, 1988), followed by the formation of the Bay of Biscay triple junction in the Late Aptian or Early Albian (Lundin, 2002). In the Bay of Biscay (Figure 1), following the accretion of oceanic crust, partial subduction beneath Iberia occurred from the latest Cretaceous to the Eocene due to the NW movement of Iberia, and in the process formed the Pyrenees (Boillot and Malod, 1988). From the Bay of Biscay triple junction, seafloor spreading propagated to the NW reaching the Goban Spur (Figure 1) in middle to late Albian time (Tate, 1993). Breakup reached the Charlie Gibbs Fracture Zone (CGFZ) by the Santonian, and significant extension had also occurred in the Rockall Basin (Figure 1) by this time (Shannon et al., 1994; Hitchen, 2004). However, interpretation of the early syn-rift evolution of the Rockall Basin is hindered by overlying igneous rocks making seismic imaging difficult (Magee et al., 2014; Schofield et al., 2018).

The NW Atlantic (i.e. the Labrador Sea (Figure 1) and the adjacent Baffin Bay to the north) was the next region to partially break up (Abdelmalak et al., 2018). The NW Atlantic

formed via multiphase, divergent motion between Greenland and North America, resulting in oceanic crust in the Labrador Sea and Baffin Bay but not the Davis Strait (Chalmers and Pulvertaft, 2001; Hosseinpour et al., 2013; Peace et al., 2018b; Jauer et al., 2019). Estimates of breakup timing in the Labrador Sea (Figure 1) are variable depending on the interpretation of the earliest magnetic anomaly, ranging from approximately 62 to 80 Ma (Roest and Srivastava, 1989; Chalmers and Laursen, 1995; Srivastava and Roest, 1999; Keen et al., 2017).

During the Early Eocene, seafloor spreading began in the NE Atlantic (i.e. between SE Greenland and Rockall-Hatton Bank) (Figure 1) (Martinez et al., 2019) resulting in a major tectonic reorganisation across the whole North Atlantic region (Gaina et al., 2009). This resulted in a change in spreading direction in the Labrador Sea and Baffin Bay system, to a new orientation oblique to the earlier ridge system (Hosseinpour et al., 2013). The breakup of the NE Atlantic also produced a triple junction between the Labrador Sea, the NE Atlantic, and the southern North Atlantic, which was active until spreading ceased in the Labrador Sea in the earliest Oligocene (Srivastava and Roest, 1999). As a result, Greenland (Figure 1) became part of the North American plate, causing the Labrador Sea spreading centre to be abandoned (Osler and Louden, 1992), whilst spreading has continued to present on the Mid-Atlantic Ridge (Martinez et al., 2019).

WHY ARE CONJUGATE MARGIN STUDIES USEFUL?

According to Romm (1994) the earliest dated recognition of the similarity, and suggestion of separation, between the coastlines of the Americas and Europe and Africa may have been in the Thesaurus Geographicus by Ortelius (1596). In effect, this early observation represents one of the first conjugate margin studies, and demonstrates the appeal of such observations. It is also clear through the early development of plate tectonics that observations

on the now separate margins of the Atlantic Ocean (i.e. conjugate margin studies) provided crucial key lines of evidence (Bullard et al., 1965; Wilson, 1966).

Conjugate margin studies are useful for a number of reasons. The motivation behind using this concept to study passive margins is that in order to fully appreciate the "complete" rift, or plate separation, both sides must be included (Wilson et al., 2001). Through such studies globally, the large-scale structure of a rift system has been studied by numerous previous workers (Chian et al., 1995; Pichot et al., 2014; Kvarven et al., 2015; Peace et al., 2016). Such studies are useful because they reveal broad characteristics of rifting (Becker et al., 2014), such as rift asymmetry (Lister et al., 1986). These studies have shown that asymmetric rifts are common, with implications for exploration since structure, heat flow and thus hydrocarbon prospectivity vary between conjugate margins (Peace et al., 2016).

Another principle appeal of conjugate margin studies is that through reconstructing the margins into their pre-rift configuration we can extrapolate findings from one margin to its now separated partner (Sinclair, 1995; Sandoval et al., 2019). Moreover, understanding how currently separated rift-related basins may have once been linked or interacted is important for hydrocarbon exploration and production as it may allow explorers to find previously overlooked plays (Luheshi et al., 2012).

POSSIBLE COMPLICATING FEATURES IN CONJUGATE MARGIN STUDIES

Formation and evolution of the southern North Atlantic rift and spreading system was a complicated, multi-stage process (Hansen et al., 2009). Rifting and breakup were likely driven by numerous factors, with a strong influence of pre-existing structures, resulting in a structurally diverse region (Reston et al., 2004; O'Reilly et al., 2006; Sibuet et al., 2007a; Welford et al., 2012; Gouiza et al., 2015, 2016; Chen et al., 2018; Foulger et al., 2019). For example, in addition to the primary breakup axes, complex styles of deformation occurred on the continental margins

of this region prior to, during, and after breakup, as well as other processes such as oceanic transform development, magmatism, and localised subduction that all may have contributed to making conjugate margin studies more difficult. Specifically, these aspects include:

- 1) The preservation of relatively undeformed continental fragments (e.g., the Flemish Cap (Figure 1) Sibuet et al., 2007a; Peron-Pinvidic et al., 2010)
- 2) Formation of transform systems and also oblique rifts (e.g., the Charlie-Gibbs Fracture Zone (Figure 1) Olivet et al., 1974)
- Triple junctions (with both rift and spreading-axes) (e.g., the Bay of Biscay (Figure1) Sibuet and Collette, 1991)
- 4) Multiple failed rift axes (e.g., the Rockall Basin (Figure 1) Roberts et al., 2018)
- 5) Post-breakup processes such as magmatism (Keen et al., 2014; Peace et al., 2017)
- 6) Localised subduction (Duarte et al., 2013) and
- 7) Ambiguity in the interpretation of geoscience data on conjugate margins. For example, different interpretations of the earliest oceanic crust age (Hosseinpour et al., 2013).

Schematic examples of how these factors may influence conjugate margin studies are shown in Figure 3, and suggestions for mitigating these potential issues are provided at the end of this article.

Many of these potential complicating factors are linked to one another, which might make identification of specific factors problematic. A related issue is that basins may display similar stratigraphy without actually being conjugate (Sandoval et al., 2019). As such, extra care must be taken when making stratigraphic correlations between candidate connected, or conjugate, basins. In the following sections, geological aspects of the southern North Atlantic

passive margins are evaluated in detail for their potential to introduce complications into conjugate margin studies in the area.

Continental fragments

Numerous types of continental fragments have been recognised on passive margins and also stranded within the oceanic domain (Peron-Pinvidic and Manatschal, 2010). These include: microcontinents (e.g., Jan Mayen), continental ribbons (e.g., Flemish Cap and Porcupine Bank), outer highs (ODP-210-1277, Newfoundland Margin), and extensional allochthons (ODP 1069, Iberian Margin) (Peron-Pinvidic and Manatschal, 2010). Here, we use the term "continental fragment" to refer to any identifiable block of crust in a rift setting that has undergone less deformation relative to its present surroundings, but is larger than an individual fault block. This question of scale essentially refers to a block that is surrounded by rifts (or spreading centres) rather than a single graben. Although the aforementioned different types of continental fragments have distinct origins and structures, the preservation, and sometimes isolation of such entities is considered to be often highly controlled by structural inheritance (Schiffer et al., 2018b). Moreover, continental fragments have the potential to introduce complexities into conjugate margin studies for reasons that become apparent when considering the structural evolution of the present study area. The potential influence of independently rotating continental fragments is shown schematically in Fig. 3A1-A3, loosely based on the rotation of the Flemish Cap. Here, different starting positions for the rotating block are shown (Fig. 3A2 and A3) which could be hard to interpret given the post-breakup scenario (Fig. 3A1).

Varying degrees of internal deformation may occur within these fragments, again making conjugate margin studies problematic. On the margins of the southern North Atlantic for example, deformation may range from regions essentially devoid of any rift related deformation, to blocks that are only slightly less deformed than their surroundings. The Flemish

Cap, Porcupine Bank and Orphan Knoll (Figure 1) for example would all be reasonably classified as continental ribbons under the classification of Peron-Pinvidic et al. (2010). However, these blocks have undergone highly variable amounts of internal deformation (quantified by beta factors - Welford et al., 2012). This makes incorporating such features into models challenging, but necessary, for constructing more accurate and useful reconstructions of conjugate margins. The amount of extension across a rift system must be accounted for to make a valid full-fit reconstruction (Hosseinpour et al., 2013), which is difficult when deformation is highly variable, both spatially and temporally. A highly variable distribution of deformation is shown on the seismic reflection lines from across the Orphan Basin (Figure 2). Figure 2A shows the localisation of deformation into the East and West Orphan sub-basins, whilst Figure 2B shows the relatively undeformed Orphan Knoll compared to the surrounding rift.

The independent movement, and in particular rotation, of relatively coherent continental fragments within rift systems is a well-documented phenomenon (Sibuet et al., 2007a). As such, more recent plate tectonic models have sought to include separate poles of rotation for defined blocks of continental crust (Nirrengarten et al., 2018). However, developing such reconstructions is problematic, as constraints on the trajectories of continental fragments can be hard to obtain. The reason for this is because unlike in the oceanic domain where oceanic isochrons can be used for reconstructions (Hosseinpour et al., 2013; Matthews et al., 2016), constraints for the deformed continental domains have to be derived from proxies such as the age of syn-rift sediments and basin structure (Nirrengarten et al., 2018). This can often be complicated if the early syn-rift sediments are lacustrine or continental facies making age determinations difficult (Leleu et al., 2016). As such, a high level of ambiguity exists in reconstructing the past positions of continental fragments within rifts and passive margins. In addition, deriving poles of rotation for a coherent block (as in Nirrengarten et al., 2018) requires a hard boundary to be inferred around material that may have a diffuse structural relationship

with its surroundings. While in some cases continental fragments may be defined by a discrete fault structure, this represents an uncommon or even unrealistic assumption. Overall, ambiguity in the nature, timing and amount of rotation of continental fragments can have significant implications for plate tectonic reconstructions of conjugate margins.

In the present study area, the amount of rotation that the Flemish Cap and Porcupine Bank (Figure 1) have undergone results in different aspects of these features being conjugate. In particular, the connected, or conjugate relationship between the East and West Orphan subbasins on the Canadian margin and the Porcupine and Rockall basins on the Irish Margin (Figure 1) has been debated in previous work (Welford et al., 2012). Some interpretations suggest that the West Orphan Basin is more linked to the Rockall Basin, and East Orphan Basin to the Porcupine Basin (Figure 1). However, recent work suggests that East Orphan Basin may be more linked to the Rockall Basin, and that Porcupine Basin is in fact more comparable to the Galicia Bank (Nirrengarten et al., 2018; Sandoval et al., 2019) (Figure 1). This uncertainty partially arises from unclear past movements of the Flemish Cap, Orphan Knoll, Porcupine and Rockall/Hatton Bank (Figure 1) continental fragments. This relationship is explored later in this work through comparison of plate reconstructions.

Transforms, oblique rifting and spreading

Transforms are a common and integral part of many rift systems, often linking discrete structures (Basile, 2015; Farangitakis et al., 2019). The lateral movement of material in both rift and spreading systems can however complicate conjugate margin reconstructions, as often it is unclear just how much movement may have occurred on a transform-dominated, or oblique system. In addition, transform faults and systems can become particularly complex when the relative motion of the plates either side changes (Farangitakis et al., 2019), or a component of compression or extension is present, resulting in the development of transpressional and

transtensional systems (Peace et al., 2018b). In addition to true transform faults and systems, it has been shown that the majority of rifts preceding conjugate margin formation can be considered to be oblique, lying on a spectrum between truly orthogonal rifts and transform-type margins (Brune et al., 2018). Spreading on mid-ocean ridges can also be oblique, and vary through the lifespan of a ridge, such as on the Reykjanes Ridge (Martinez et al., 2019), again complicating plate tectonic reconstructions, and conjugate margin studies. The potential influence of an oblique separation is shown schematically in Fig. 3B1-B3. Here, different starting positions for the candidate conjugate margins are shown (Fig. 3B2 and B3) which could be hard to interpret given the post-breakup scenario (Fig. 3B1). It may however be possible to use geophysical interpretation of oceanic fracture patterns to constrain oblique divergent plate movement, as shown by Phethean et al. (2016) for Madagascar's separation from Africa.

The present study area of the Canadian Margin and its conjugates is affected by a number of such features in both the continental and oceanic domains. For example, to the north of the primary study area, the Davis Strait between the Labrador Sea and Baffin Bay is a complex region of predominantly continental crust between the aforementioned small oceanic basins (Abdelmalak et al., 2018; Peace et al., 2018b; Heron et al., 2019; Jauer et al., 2019). Here, interaction of rift processes with pre-existing structures has resulted in a complex region containing widespread transpressional and transtensional structures (Wilson et al., 2006; Abdelmalak et al., 2012; Peace et al., 2018b), that present difficulties in reconstructions (Hosseinpour et al., 2013).

In the oceanic realm, the southern North Atlantic is also bisected by numerous structures presenting complications in reconstructing past plate motions, and thus conducting kinematic analyses. For example, the Charlie-Gibbs Fracture Zone (CGFZ, Figure 1) (Olivet et al., 1974) is a large-offset oceanic transform occurring near the intersection of the extinct Labrador Sea

spreading axis and the main MAR (Fig. 1) that makes conjugate margin studies in the region more problematic. The CGFZ is interpreted to be related to the Iapetus suture (Buiter and Torsvik, 2014), again attesting to the role of structural inheritance in producing features that introduce complexities into conjugate margin studies.

Triple junctions

Triple junctions are a common feature of rifts and spreading systems (Sibuet and Collette, 1991; McClusky et al., 2010; Koptev et al., 2018). Although commonly thought of as the junction where three oceanic spreading ridges meet, we expand this definition to include junctions in rift systems, even if breakup was not achieved on any, or all limbs. Examples from the present study region include the North Sea, where the Moray Firth, South Viking and Central Grabens meet, forming a complex interaction between these rift systems (Davies et al., 1999), or where the Rockall Basin intersects oceanic crust produced at the main North Atlantic spreading centre (Shannon et al., 1999), and at the junction between the now extinct Labrador Sea spreading axis and the Mid-Atlantic Ridge (Srivastava, 1978). In the latter, this triple junction is further complicated by the presence of the CGFZ (Figure 1), as described above.

The potential influence of triple junctions is shown schematically in Fig. 3C1-C3. Here, different starting positions for the rotating block are shown (Fig. 3C2 and C3) which could be hard to interpret given the post-breakup scenario (Fig. 3C1). The reason that a triple junction has the potential to introduce complications into conjugate margin studies is that, at these locations, there is in essence more than one conjugate for a given margin segment (Figure 3). This can then be further complicated by oblique rifting and even transforms, leading to greater uncertainty.

Failed rifts and far-field deformation of proximal domains

A failed (or aborted/abandoned) rift is an area that underwent rifting but did not achieve breakup, and the production of new oceanic crust (Rattey and Hayward, 1993). Such features are common on passive margins where multiple rift axes often occur, before breakup is finally achieved, such as the Rockall Basin (Figure 1). Although originally interpreted as underlain by oceanic crust, most studies now conclude that the Rockall Basin is underlain by largely continental crust, albeit highly modified by the addition of igneous material (Magee et al., 2014). Another area where significant rifting occurred, but breakup did not, is the North Sea (Rattey and Hayward, 1993). In addition, regions of rifted continental crust lying between ocean basins can also present problems. To the north of the primary study area, an example of the latter is the Davis Strait, where previous work attempting a "full-fit reconstruction of the Labrador Sea and Baffin Bay" includes COBs despite such a boundary being unlikely in this region (Hosseinpour et al., 2013). The potential influence of intraplate deformation and failed rifts is shown schematically in Fig. 3D1-D3, loosely based on the opening of the Porcupine Basin. Here, the influence of including additional deformation (Fig. 3D2-D3) can be seen affecting the conjugate margins, which could be hard to interpret given the post-breakup scenario (Fig. 3A1).

Intraplate deformation is known to accompany rifting, with well documented deformation in the continental domains far from the loci of rifting during the opening of the Atlantic. This includes subtle intraplate deformation in Europe (Nielsen et al., 2007) and large-scale orogenesis such as the Eurekan Orogeny to the north of the present study area (Stephenson et al., 2013; Gion et al., 2017; Schiffer and Stephenson, 2017). The relevance of intraplate deformation to conjugate margin studies is that this deformation is not typically included in reconstructions that focus only on the oceanic domain (Peace et al., 2019b). Although inclusion of highly deformed domains remains a problem for traditional rigid plate tectonic models, it is being increasingly addressed by deformable plate models (Ady and Whittaker, 2018; Welford et al., 2018; Müller et al., 2019; Peace et al., 2019b).

Post-breakup processes

Post-separation, conjugate margins typically experience separate histories from one another. Thus, an appreciation of the margins as separate entities post-breakup is required when conducting conjugate margin studies. Comparison between conjugate margins may provide a means to decipher post-breakup processes; however, this requires careful interpretation and good temporal constraints. Some of the differences that margins experience post-breakup are ultimately controlled by the structures produced during the preceding rift phase, or earlier. For example, on the Labrador Sea conjugate margins, thicker post-rift deposits are documented on the Labrador Margin, compared to the Greenland Margin (Figure 1), which likely results from a combination of increased sediment supply on the Labrador side, as well as structural asymmetry inherited from an asymmetric rift (Peace et al., 2016). Post-breakup magmatism is a significant process that may influence one margin but not the other. This is significant because magmatism, such as overlying flood basalts, may prevent accurate interpretations of COTZs, hampering reconstructions, and thus hindering conjugate margin studies.

Subduction of oceanic crust

The conversion of passive to active margins is a key tenet of plate tectonic theory (i.e. the formation of subduction zones) (Hoffman, 2012; Heron, 2018). However, the mechanisms involved, and the nature of this transition, are relatively poorly understood. The Atlantic Ocean is nearly entirely surrounded by passive continental margins and is only locally affected by subduction zones (Duarte et al., 2013). This provides a near uninterrupted record from continental rifting to current oceanic accretion (Nirrengarten et al., 2018). Subduction of oceanic crust removes this record, making plate tectonic reconstructions of this material challenging, if not impossible. Recent work however has derived a methodology to interpret subducted slabs

for plate reconstructions using seismic tomography (Wu and Suppe, 2018; Suppe and Wu, 2019).

However, in the southern North Atlantic, where spatial and temporal constraints are plentiful, of all the issues outlined herein, subduction has the least impact on conjugate margin studies. Elsewhere, where subduction is much more prevalent, it may drastically influence conjugate margin studies, and thus reconstructions.

Ambiguity in oceanic isochrons and continent-ocean transition zones

The concept of a simple, convenient linear boundary between continental and oceanic crust at passive continental margins, known as a COB (continent-ocean boundary), is recognised to be an oversimplification of a highly variable geological setting (Eagles et al., 2015). A COTZ (continent-ocean transition zone) may be a more appropriate concept in many locations as this transition is complicated by factors such as exhumation of mantle material and magmatic addition (such as overlying flood basalts which may prevent accurate interpretations of COTZs) (Franke, 2013).

A review of global COBs by Eagles et al. (2015) showed that the location of the COB is rarely consistently estimated between separate studies within the ~10–100 km uncertainty that might be expected from the geophysical data used. This demonstrates a significant potential source of uncertainty in the reconstruction of candidate conjugate margins. Despite this, COBs are often mapped because of their value in palinspastic and plate kinematic reconstructions mainly because they remain one of the best approaches to reconstructing past plate motions (Eagles et al., 2015; Matthews et al., 2016; Ady and Whittaker, 2018).

Beyond breakup anomalies, the interpretation of magnetic anomalies in the oceanic crust remains the principle method for reconstructing the past trajectories of plates for the Cenozoic

and most of the Mesozoic (Seton et al., 2012; Matthews et al., 2016; Phethean et al., 2016). Prior to the Mesozoic however, due to the absence of large areas of preserved oceanic crust, geoscientists must primarily rely on palaeomagnetism to make such reconstructions (Buchan et al., 2000), which usually introduces greater ambiguity. The models described in this paper are primarily based on the interpretation of oceanic isochrons since minimal subduction has occurred in the southern North Atlantic (Duarte et al., 2013). However, for reconstructing older conjugate margins, poorer constraints on past plate kinematics could have a significant influence on resultant models.

Periods of magnetic quiescence (i.e. expanses of geological time when minimal reversals of the geomagnetic poles occurred) (Roots and Srivastava, 1984) may make interpretation of oceanic magnetic isochrons problematic, if not impossible. In addition, rifting and breakup magmatism can cause magnetic anomalies that may appear similar to those related to polarity reversals under steady-state seafloor spreading, as can serpentinization of exhumed mantle (Sibuet et al., 2007b). Ambiguity in the location of the first (oldest) oceanic crust also has the potential to hinder conjugate margin studies. For this reason, some work defines an "edge of continental crust" – ECC and a "last landward oceanic crust" – LaLOC (Nirrengarten et al., 2018).

COMPARISON OF PLATE TECTONIC RECONSTRUCTIONS

The role of the possible complicating factors outlined in the previous section on conjugate margin studies can be evaluated and observed through comparison of different plate tectonic reconstructions. Here, we use the GPlates software (version 2.2), an open-source plate tectonic reconstruction and modelling environment (Boyden et al., 2011; Cannon et al., 2014; Gurnis et al., 2018; Müller et al., 2018), to compare two published plate tectonic models (Matthews et al., 2016; Nirrengarten et al., 2018). Although various reconstructions of the North

Atlantic region exist (Roest and Srivastava, 1989; Gaina et al., 2009; Hosseinpour et al., 2013; Barnett-Moore et al., 2018), the fundamental difference between the two models compared here is that the Nirrengarten et al. (2018) models include independent plates for the Flemish Cap, Orphan Knoll, Porcupine Bank and Rockall-Hatton Bank (Figure 1), whereas the Matthews et al. (2016) model does not. This is not to imply either of these models is inferior, only that they fundamentally address different requirements. The Matthews et al. (2016) model is a global compilation, mostly using the Barnett-Moore et al. (2018) poles for the North Atlantic region, to produce a self-consistent global model. This is in contrast with the Nirrengarten et al. (2018) model, which is confined to the southern North Atlantic and includes continental fragments as separate plates. This difference allows us to investigate the implications for conjugate margin studies of including continental fragments in plate tectonic models. Through these reconstructions, we consider the reconstructed pre-rift locations of the undeformed domains, and in particular their inferred conjugate relationships.

No changes were made to the published versions of these models. Both of these models were designed with GPlates in mind, so each is provided with static polygons which were used to "cookie cut" the global crustal thickness model CRUST 1.0, which is a global compilation with a resolution of 1x1 degrees (Laske et al., 2013) (Figure 4). Although relatively coarse, this provides an appropriate background for the reconstruction, and location of the margin segments of interest.

Figure 5 shows selected time intervals in the southern North Atlantic reconstructions of Nirrengarten et al. (2018) and Matthews et al. (2016), allowing the potential conjugate relationships between the Orphan, Rockall and Porcupine Basins to be investigated. At 200 Ma in the Nirrengarten et al. (2018) reconstruction (Figure 5A1), the East Orphan Basin is conjugate to the Rockall Basin, whereas in the Matthews et al. (2016) (Fig. 5B1) model, East Orphan is

closer to conjugate with the Porcupine Bank and Basin. This is also apparent at 135 Ma where in the Nirrengarten et al. (2018) reconstruction (Figure 5A2), the East Orphan Basin has now opened and is truly conjugate to Rockall, whereas in the Matthews et al. (2016) model (Figure 5B2) the Orphan Basin area is still conjugate to the Porcupine Bank and Basin area. By 83 Ma, the approximate breakup age between the Grand Banks and Iberia, a different scenario is apparent. In particular, in both the Nirrengarten et al. (2018) (Figure 5A3) and Matthews et al. (2016) (Figure 5B3) models, the West Orphan Basin is now conjugate to the Rockall Basin.

These reconstructions demonstrate how through the evolution of a complex rift system, such as the southern North Atlantic, different basins can be connected or conjugate at different times. The significant differences between these two models during earlier intervals, followed by more similarities later on in time, is principally caused by the inclusion or absence of rotating continental fragments and their spatio-temporal trajectories. The trajectories of these fragments result from many of the complicating factors previously outlined. Overall, the implications for conjugate margin studies of different reconstructions have consequences for determining which basins might be more related, which is important from a hydrocarbon exploration standpoint.

The reconstructions (Figure 5) also show how the influence of the different complicating factors, as outlined previously, is highly variable across the study area, as are the implications. Determining the conjugate of the Orphan Basin is a key problem. The relative timing of the opening of the East and West Orphan sub-basins used in the model drastically changes what will be conjugate, and when. By contrast, the Labrador Sea is relatively easy to reconstruct due to the limited amount of oceanic crust production, lack of major transforms, or oblique rifting and separation.

CONCLUDING REMARKS AND SUGGESTIONS FOR CONJUGATE MARGIN
STUDIES

Conjugate margin studies have contributed greatly to the understanding of passive continental margins, particularly on the margins of the Atlantic Ocean, but also globally. However, determining exactly which margin segments are conjugate, and when they are conjugate, can be problematic and the influence of post-breakup processes can be significant. In this study, we have identified complicating factors to consider when conducting conjugate margin studies. These include: 1) the preservation of relatively undeformed continental fragments, 2) formation of transform systems and oblique rifts, 3) triple junctions (with both rift and spreading-axes), 4) multiple failed rift axes, 5) post-breakup processes such as magmatism, 6) localised subduction and, 7) ambiguity in identification of oceanic isochrons.

In some regions where complicating factors are absent, or are less influential over rift and margin architecture, conjugate margin studies may be easier to conduct, such as the Labrador Sea. Findings of this work are not limited to the passive margins of the southern North Atlantic as conjugate margins elsewhere are also influenced by the same, or similar, complicating factors. Given that, by many accounts, the margins of the southern North Atlantic represent the archetypical conjugate margins, additional complicating factors on passive margins are likely to be the norm rather than the exception. Hence, we make suggestions to assist reconstruction of candidate conjugate passive margins.

When appraising a complex area, such as the southern North Atlantic, considering multiple candidates as possible conjugates, and modelling multiple scenarios would be beneficial. In addition, the use of the term "connected basins", rather than "conjugate basins" may be more appropriate in certain circumstances. For example, the currently debated relationship between the East and West Orphan sub-basins and the Rockall and Porcupine basins might be better described in these terms. However, the degree of connectivity in terms of sediment supply and source is a separate issue. We also suggest that the use of COTZs, or

multiple different boundaries, rather than simple discrete linear COBs is more useful in reconstructions.

Many of the potential issues highlighted that may be encountered during the reconstruction of conjugate passive margins can be alleviated through the use of deformable plate tectonic models as opposed to the rigid-type shown herein. Deformable plate models allow us to incorporate the kinematics of "failed rifts" and pre-breakup deformation into reconstructions. In conclusion, a more 3-D approach to the study of rifts, including conjugate margins, generally is required, and could alleviate some of the issues outlined.

ACKNOWLEDGEMENTS

Although now at McMaster University, much of this work was undertaken at Memorial University of Newfoundland during Alexander L. Peace's postdoctoral fellowship, which was funded by the Hibernia Project Geophysics Support Fund and Innovate NL. We would like to thank the GPlates development and maintenance team and the members of the MAGRiT group at Memorial University of Newfoundland for valuable scientific discussions. Paul J. Post and William Dickson are gratefully acknowledged for providing constructive reviews that greatly improved the quality of this article, and Vsevolod Egorov is thanked for their editorial input.

REFERENCES

Abdelmalak, M.M., L. Geoffroy, J. Angelier, B. Bonin, J.P. Callot, J.P. Gélard, and C. Aubourg, 2012, Stress fields acting during lithosphere breakup above a melting mantle: A case example in West Greenland: Tectonophysics, **581**, 132–143,

doi:10.1016/j.tecto.2011.11.020.

Abdelmalak, M.M., S. Planke, S. Polteau, E.H. Hartz, J.I. Faleide, C. Tegner, D.A. Jerram, J.M. Millett, and R. Myklebust, 2018, Breakup volcanism and plate tectonics in the NW

- Atlantic: Tectonophysics, **760**, 267–296, doi:10.1016/j.tecto.2018.08.002.
- Ady, B.E., and R.C. Whittaker, 2018, Examining the influence of tectonic inheritance on the evolution of the North Atlantic using a palinspastic deformable plate reconstruction:

 Geological Society of London, Special Publications, 470, doi:10.1144/SP470.9.
- Ball, P., G. Eagles, C. Ebinger, K. McClay, and J. Totterdell, 2013, The spatial and temporal evolution of strain during the separation of Australia and Antarctica: Geochemistry, Geophysics, Geosystems, 14, 2771–2799, doi:10.1002/ggge.20160.
- Barnett-Moore, N., R.D. Müller, S. Williams, J. Skogseid, and M. Seton, 2018, A reconstruction of the North Atlantic since the earliest Jurassic: Basin Research, **30**, 160–185, doi:10.1111/bre.12214.
- Basile, C., 2015, Transform continental margins part 1: Concepts and models: Tectonophysics, **661**, 1–10, doi:10.1016/j.tecto.2015.08.034.
- Becker, K., D. Franke, R. Trumbull, M. Schnabel, I. Heyde, B. Schreckenberger, H. Koopmann, K. Bauer, W. Jokat, and C.M. Krawczyk, 2014, Asymmetry of high-velocity lower crust on the South Atlantic rifted margins and implications for the interplay of magmatism and tectonics in continental breakup: Solid Earth, 5, 1011–1026, doi:10.5194/se-5-1011-2014.
- Blaich, O.A., J.I. Faleide, F. Tsikalas, A.C. Gordon, W. Mohriak, D. Franke, and E. León, 2009, Crustal-scale architecture and segmentation of the Argentine margin and its conjugate off South Africa: Geophysical Journal International, **178**, 85–105, doi:10.1111/j.1365-246X.2009.04171.x.
- Boillot, G., and J. Malod, 1988, The north and north-west Spanish Continental Margin: a

- review: Revista de la Sociedad Geológica de España (Journal of the Geological Society of Spain), 1, 295–316.
- Boyden, J.A., R.D. Müller, M. Gurnis, T.H. Torsvik, J.A. Clark, M. Turner, H. Ivey-Law, R.J. Watson, and J.S. Cannon, 2011, Next-generation plate-tectonic reconstructions using GPlates, *in* G.R., K. and Baru, C. eds., Geoinformatics: Cyberinfrastructure for the Solid Earth Sciences, Cambridge University Press, p. 95–113.
- Bradley, D.C., 2008, Passive margins through earth history: Earth-Science Reviews, **91**, 1–26, doi:10.1016/j.earscirev.2008.08.001.
- Brune, S., S.E. Willliams, and R.D. Müller, 2018, Oblique rifting: the rule, not the exception: Solid Earth, **9**, 1187–1206, doi:10.5194/se-2018-63.
- Buchan, K.L., S. Mertanen, R.G. Park, L.J. Pesonen, S.-Å.Å. Elming, N. Abrahamsen, and G. Bylund, 2000, Comparing the drift of Laurentia and Baltica in the Proterozoic: The importance of key palaeomagnetic poles: Tectonophysics, **319**, 167–198, doi:10.1016/S0040-1951(00)00032-9.
- Buiter, S.J.H., and T.H. Torsvik, 2014, A review of Wilson Cycle plate margins: A role for mantle plumes in continental break-up along sutures? Gondwana Research, **26**, 627–653, doi:10.1016/j.gr.2014.02.007.
- Bullard, E., J.E. Everett, and A.G. Smith, 1965, The Fit of the Continents around the Atlantic: Philosophical Transactions of the Royal Society A: Mathematical, Physical and Engineering Sciences, **258**, 41–51, doi:10.1098/rsta.1965.0020.
- Cannon, J., E. Lau, and R.D. Müller, 2014, Plate tectonic raster reconstruction in GPlates: Solid Earth, 5, 741–755, doi:10.5194/se-5-741-2014.

- Chalmers, J.A., and K.H. Laursen, 1995, Labrador Sea: the extent of continental and oceanic crust and the timing of the onset of seafloor spreading: Marine and Petroleum Geology, 12, 205–217, doi:10.1016/0264-8172(95)92840-S.
- Chalmers, J.A., and T.C.R. Pulvertaft, 2001, Development of the continental margins of the Labrador Sea: a review: Geological Society, London, Special Publications, **187**, 77–105, doi:10.1144/GSL.SP.2001.187.01.05.
- Chen, C., L. Watremez, M. Prada, T. Minshull, R. Edwards, B. O'Reilly, T. Reston, G.
 Wagner, V. Gaw, D. Klaschen, and P. Shannon, 2018, From Continental
 Hyperextension to Seafloor Spreading: New Insights on the Porcupine Basin from
 Wide-angle Seismic Data: Journal of Geophysical Research: Solid Earth,
 doi:10.1029/2018JB016375.
- Chian, D., C. Keen, I. Reid, and K.E. Louden, 1995, Evolution of nonvolcanic rifted margins: new results from the conjugate margins of the Labrador Sea: Geology, **23**, 589–592, doi:10.1130/0091-7613(1995)023<0589:EONRMN>2.3.CO;2.
- Dafoe, L.T., C.E. Keen, K. Dickie, and G.L. Williams, 2017, Regional stratigraphy and subsidence of Orphan Basin near the time of breakup and implications for rifting processes: Basin Research, **29**, 233–254, doi:10.1111/bre.12147.
- Davies, R.J., D. O'Donnell, P.N. Bentham, J.P.C. Gibson, M.R. Curry, R.E. Dunay, and J.R. Maynard, 1999, The origin and genesis of major Jurassic unconformities within the triple junction area of the North Sea, UK: Geological Society, London, Petroleum Geology Conference Series, **5**, 117–131.
- Doré, A.G., E.R. Lundin, C. Fichler, O. Olesen, A.G. Dore, E.R. Lundin, C. Fichler, and O. Olesen, 1997, Patterns of basement structure and reactivation along the NE Atlantic

- margin: Journal of the Geological Society, 154, 85–92, doi:10.1144/gsjgs.154.1.0085.
- Doré, A.G., E.R. Lundin, L.N. Jensen, Ø. Birkeland, P.E. Eliassen, and C. Fichler, 1999,
 Principal tectonic events in the evolution of the northwest European Atlantic margin:
 Petroleum Geology of Northwest Europe: Proceedings of the 5th Conference, 5, 41–61,
 doi:10.1144/0050041.
- Duarte, J.C., F.M. Rosas, P. Terrinha, W.P. Schellart, D. Boutelier, M.A. Gutscher, and A. Ribeiro, 2013, Are subduction zones invading the atlantic? Evidence from the southwest iberia margin: Geology, **41**, 839–842, doi:10.1130/G34100.1.
- Eagles, G., L. Pérez-Díaz, and N. Scarselli, 2015, Getting over continent ocean boundaries: Earth-Science Reviews, **151**, 244–265, doi:10.1016/j.earscirev.2015.10.009.
- Eddy, M.P., O. Jagoutz, and M. Ibañez-Mejia, 2017, Timing of initial seafloor spreading in the Newfoundland-Iberia rift: Geology, **45**, G38766.1, doi:10.1130/G38766.1.
- Eldholm, O., and E. Sundvor, 1979, Geological events during the early formation of a passive margin: Tectonophysics, **59**, 233–237, doi:10.1016/0040-1951(79)90047-7.
- Enachescu, M.E., 2006, Structural Setting and Petroleum Potential of the Orphan Basin, offshore Newfoundland and Labrador: Canadian Society of Exploration Geophysicists Recorder, **31**, 5–13, http://www.cseg.ca/publications/recorder/2006/02feb.cfm.
- Enachescu, M., S. Kearey, J. Hogg, P. Einarsson, S. Nadar, and J. Smee, 2004, Orphan Basin, offshore Newfoundland, Canada: Structural and Tectonic Framework, Petroleum Systems and Exploration Potential, *in* SEG International Exposition and 74th Annual Meeting, Denver, Colorado, USA.
- Farangitakis, G.P., D. Sokoutis, K.J.W. McCaffrey, E. Willingshofer, L.M. Kalnins, J.J.J.

- Phethean, J. van Hunen, and V. van Steen, 2019, Analogue modelling of plate rotation effects in transform margins and rift-transform intersections: Tectonics, **38**, 823–841, doi:10.1029/2018TC005261.
- Foulger, G.R., T. Doré, C.H. Emeleus, D. Franke, L. Geoffroy, L. Gernigon, R. Hey, R.E.
 Holdsworth, M. Hole, Á. Höskuldsson, B. Julian, N. Kusznir, F. Martinez, K.J.W.
 McCaffrey, J.H. Natland, A. Peace, K. Petersen, C. Schiffer, R. Stephenson, et al., 2019,
 A continental Greenland-Iceland-Faroe Ridge: Earth-Science Reviews, 102926,
 doi:10.1016/j.earscirev.2019.102926.
- Franke, D., 2013, Rifting, lithosphere breakup and volcanism: Comparison of magma-poor and volcanic rifted margins: Marine and Petroleum Geology, **43**, 63–87, doi:10.1016/j.marpetgeo.2012.11.003.
- Frizon De Lamotte, D., B. Fourdan, S. Leleu, F. Leparmentier, and P. De Clarens, 2015, Style of rifting and the stages of Pangea breakup: Tectonics, **34**, 1009–1029, doi:10.1002/2014TC003760.
- Funck, T., 2003, Crustal structure of the ocean-continent transition at Flemish Cap: Seismic refraction results: Journal of Geophysical Research, **108**, 2531, doi:10.1029/2003JB002434.
- Gaina, C., L. Gernigon, and P. Ball, 2009, Palaeocene-Recent plate boundaries in the NE Atlantic and the formation of the Jan Mayen microcontinent: Journal of the Geological Society, **166**, 601–616, doi:10.1144/0016-76492008-112.
- Geoffroy, L., 2005, Volcanic passive margins: Comptes Rendus Geoscience, **337**, 1395–1408, doi:10.1016/j.crte.2005.10.006.

- Gernigon, L., A. Blischke, A. Nasuti, and M. Sand, 2015, Conjugate volcanic rifted margins, seafloor spreading, and microcontinent: Insights from new high-resolution aeromagnetic surveys in the Norway Basin: Tectonics, **34**, 907–933, doi:10.1002/2014TC003717.
- Gernigon, L., D. Franke, L. Geoffroy, C. Schiffer, G.R. Foulger, and M. Stoker, 2019, Crustal fragmentation, magmatism, and the diachronous opening of the Norwegian-Greenland Sea:, doi:https://doi.org/10.1016/j.earscirev.2019.04.011011.
- Gion, A., S. Williams, and D. Muller, 2017, A reconstruction of the Eurekan Orogeny incorporating deformation constraints: Tectonics, 304–320, doi:10.1002/2015TC004094.
- Gouiza, M., J. Hall, and G. Bertotti, 2015, Rifting and pre-rift lithosphere variability in the Orphan Basin, Newfoundland margin, Eastern Canada: Basin Research, 27, 367–386, doi:10.1111/bre.12078.
- Gouiza, M., J. Hall, and J.K. Welford, 2016, Tectono-stratigraphic evolution and crustal architecture of the Orphan Basin during North Atlantic rifting: International Journal of Earth Sciences, doi:10.1007/s00531-016-1341-0.
- Gouiza, M., and D.A. Paton, 2019, The role of inherited lithospheric heterogeneities in defining the crustal architecture of rifted margins and the magmatic budget during continental breakup.: Geochemistry, Geophysics, Geosystems,.
- Guan, H., L. Geoffroy, L. Gernigon, F. Chauvet, C. Grigné, and P. Werner, 2019, Magmatic ocean-continent transitions: Marine and Petroleum Geology, **104**, 438–450, doi:10.1016/j.marpetgeo.2019.04.003.
- Gurnis, M., T. Yang, J. Cannon, M. Turner, S. Williams, N. Flament, and R.D. Müller, 2018,

- Global tectonic reconstructions with continuously deforming and evolving rigid plates: Computers and Geosciences, **116**, 32–41, doi:10.1016/j.cageo.2018.04.007.
- Hansen, J., D.A. Jerram, K. McCaffrey, and S.R. Passey, 2009, The onset of the North Atlantic Igneous Province in a rifting perspective: Geological Magazine, **146**, 309, doi:10.1017/S0016756809006347.
- Heron, P.J., 2018, Mantle plumes and mantle dynamics in the Wilson cycle: Geological Society, London, Special Publications, SP470.18, doi:10.1144/SP470.18.
- Heron, P.J., A.L. Peace, K.J.W. McCaffrey, J.K. Welford, R.W. Wilson, J. van Hunen, and R.N. Pysklywec, 2019, Segmentation of rifts through structural inheritance: Creation of the Davis Strait: Tectonics, doi:10.1029/2019TC005578.
- Hitchen, K., 2004, The geology of the UK Hatton-Rockall margin: Marine and Petroleum Geology, **21**, 993–1012, doi:10.1016/j.marpetgeo.2004.05.004.
- Hoffman, P.F., 2012, The Tooth of Time: How do passive margins become active? Geoscience Canada, **39**.
- Hosseinpour, M., R.D. Müller, S.E. Williams, and J.M. Whittaker, 2013, Full-fit reconstruction of the Labrador Sea and Baffin Bay: Solid Earth, 4, 461–479, doi:10.5194/se-4-461-2013.
- Jauer, C.D., G.N. Oakey, and Q. Li, 2019, Western Davis Strait, a volcanic transform margin with petroliferous features: Marine and Petroleum Geology,.
- Keen, C.E., L.T. Dafoe, and K. Dickie, 2014, A volcanic province near the Western termination of the Charlie-Gibbs Fracture Zone at the rifted margin, offshore northeast Newfoundland: Tectonics, **33**, 1133–1153, doi:10.1002/2014TC003547.

- Keen, C.E., K. Dickie, and L.T. Dafoe, 2017, Structural characteristics of the ocean-continent transition along the rifted continental margin, offshore central Labrador: Marine and Petroleum Geology, doi:10.1016/j.marpetgeo.2017.10.012.
- Kerr, A., B. Ryan, C.F. Gower, and R.J. Wardle, 1996, The Makkovik Province: extension of the Ketilidian Mobile Belt in mainland North America: Geological Society, London,Special Publications, 112, 155–177, doi:10.1144/GSL.SP.1996.112.01.09.
- Koptev, A., T. Gerya, E. Calais, S. Leroy, and E. Burov, 2018, Afar triple junction triggered by plume-assisted bi-directional continental break-up: Scientific Reports, **8**, 1–7, doi:10.1038/s41598-018-33117-3.
- Kvarven, T., R. Mjelde, B.O. Hjelstuen, J.I. Faleide, H. Thybo, E.R. Flueh, and Y. Murai, 2015, Crustal composition of the Møre Margin and compilation of a conjugate Atlantic margin transect: Tectonophysics, **666**, 144–157, doi:10.1016/j.tecto.2015.11.002.
- Larsen, L.M., L.M. Heaman, R.A. Creaser, R.A. Duncan, R. Frei, and M. Hutchison, 2009, Tectonomagmatic events during stretching and basin formation in the Labrador Sea and the Davis Strait: evidence from age and composition of Mesozoic to Palaeogene dyke swarms in West Greenland: Journal of the Geological Society, **166**, 999–1012, doi:10.1144/0016-76492009-038.
- Laske, G., G. Masters, Z. Ma, and M.E. Pasyanos, 2013, CRUST1.0: An Updated Global Model of Earth's Crust: Geophys. Res. Abstracts, **15**, Abstract EGU2013--2658, http://igppweb.ucsd.edu/~gabi/rem.html.
- Leleu, S., A.J. Hartley, C. van Oosterhout, L. Kennan, K. Ruckwied, and K. Gerdes, 2016,

 Structural, stratigraphic and sedimentological characterisation of a wide rift system: the

 Triassic rift system of the Central Atlantic Domain: Earth-Science Reviews, **158**, 89–

- Lister, G.S., M. a Etheridge, and P. a Symonds, 1986, Detachment faulting and the evolution of passive continental margins Detachment faulting and the evolution of passive continental margins: Geology, **14**, 246–250, doi:10.1130/0091-7613(1986)14<246.
- Louden, K., Y. Wu, and G. Tari, 2013, Systematic variations in basement morphology and rifting geometry along the Nova Scotia and Morocco conjugate margins: Geological Society, London, Special Publications, **369**, 267–287, doi:10.1144/SP369.9.
- Luheshi, M., D.G. Roberts, K. Nunn, J. Makris, B. Colletta, H. Wilson, F. Monnier, G. Rabary, and M. Dubille, 2012, The impact of conjugate margins analysis on play fairway evaluation An analysis of the hydrocarbon potential of Nova Scotia: First Break, **30**, 61–72, doi:10.3997/1365-2397.2011037.
- Lundin, E., 2002, North Atlantic Arctic : Overview of sea-floor spreading and rifting history, *in* Mid Norway plate reconstructions atlas with global and Atlantic perspectives, p. 41–75.
- Lundin, E.R., A.G. Doré, and T.F. Redfield, 2018, Magmatism and extension rates at rifted margins: Petroleum Geoscience, **24**, 379–392, doi:10.1144/petgeo2016-158.
- Magee, C., C.A.L. Jackson, and N. Schofield, 2014, Diachronous sub-volcanic intrusion along deep-water margins: Insights from the Irish Rockall Basin: Basin Research, **26**, 85–105, doi:10.1111/bre.12044.
- Martinez, F., R. Hey, and Á. Höskuldsson, 2019, Reykjanes Ridge evolution: Effects of plate kinematics, small- scale upper mantle convection and a regional mantle gradient: Earth-Science Reviews, doi:https://doi.org/10.1016/j.earscirev.2019.102956.

- Matthews, K.J., K.T. Maloney, S. Zahirovic, S.E. Williams, M. Seton, and R.D. Müller, 2016, Global plate boundary evolution and kinematics since the late Paleozoic: Global and Planetary Change, **146**, 226–250, doi:10.1016/j.gloplacha.2016.10.002.
- McClusky, S., R. Reilinger, G. Ogubazghi, A. Amleson, B. Healeb, P. Vernant, J. Sholan, S. Fisseha, L. Asfaw, R. Bendick, and L. Kogan, 2010, Kinematics of the southern Red Sea-Afar Triple Junction and implications for plate dynamics: Geophysical Research Letters, 37, 1–5, doi:10.1029/2009GL041127.
- Müller, R.D., S. Zahirovic, S.E. Williams, J. Cannon, M. Seton, D.J. Bower, M. Tetley, C. Heine, E. Le Breton, S. Liu, S.H.J. Russell, T. Yang, J. Leonard, and M. Gurnis, 2019, A global plate model including lithospheric deformation along major rifts and orogens since the Triassic: Tectonics, doi:10.1029/2018TC005462.
- Müller, R.D., J. Cannon, X. Qin, and R.J. Watson, 2018, GPlates Building a Virtual Earth Through Deep Time: Geochemistry Geophysics Geosystems, doi:10.1029/2018GC007584.
- Naylor, D., and P.M. Shannon, 2005, The structural framework of the Irish Atlantic Margin, in Petroleum Geology: North-West Europe and Global Perspectives—Proceedings of the 6th Petroleum Geology Conference, p. 1009–1021.
- Nielsen, S.B., R. Stephenson, and E. Thomsen, 2007, Dynamics of Mid-Palaeocene North Atlantic rifting linked with European intra-plate deformations.: Nature, **450**, 1071–1074, doi:10.1038/nature06379.
- Nirrengarten, M., G. Manatschal, J. Tugend, N. Kusznir, and D. Sauter, 2018, Kinematic evolution of the southern North Atlantic: implications for the formation of hyperextended rift systems: Tectonics, 2, doi:10.1002/2017TC004495.

- Nonn, C., S. Leroy, M. Lescanne, and R. Castilla, 2019, Central Gulf of Aden conjugate margins (Yemen-Somalia): Tectono-sedimentary and magmatism evolution in hybrid-type margins: Marine and Petroleum Geology, **105**, 100–123, doi:10.1016/j.marpetgeo.2018.11.053.
- O'Reilly, B.M., F. Hauser, C. Ravaut, P.M. Shannon, and P.W. Readman, 2006, Crustal thinning, mantle exhumation and serpentinization in the Porcupine Basin, offshore Ireland: evidence from wide-angle seismic data: Journal of the Geological Society, **163**, 775–787, doi:10.1144/0016-76492005-079.
- Olivet, J., X. Le Pichon, S. Monti, and B. Sichler, 1974, Charlie-Gibbs fracture zone: Journal of Geophysical Research, **79**, 2059–2072.
- Ortelius, A., 1596, Thesaurus Geographicus.
- Osler, J.C., and K.E. Louden, 1992, Crustal structure of an extinct rift axis in the Labrador Sea: preliminary results from a seismic refraction survey: Earth and Planetary Science Letters, **108**, 243–258, doi:10.1016/0012-821X(92)90026-R.
- Peace, A.L., E.D. Dempsey, C. Schiffer, J.K. Welford, J.W. Ken, K. McCaffrey, J. Imber, and J.J.J. Phethean, 2018a, Evidence for Basement Reactivation during the Opening of the Labrador Sea from the Makkovik Province, Labrador, Canada: Insights from Field Data and Numerical Models: Geosciences, 8, 308, doi:10.3390/geosciences8080308.
- Peace, A.L., K.J.W. McCaffrey, J. Imber, R. Hobbs, J. van Hunen, and K. Gerdes, 2017,

 Quantifying the influence of sill intrusion on the thermal evolution of organic-rich
 sedimentary rocks in nonvolcanic passive margins: An example from ODP 210-1276,
 offshore Newfoundland, Canada: Basin Research, 29, 249–265, doi:10.1111/bre.12131.

- Peace, A., K.J.W. McCaffrey, J. Imber, J. van Hunen, R. Hobbs, and R. Wilson, 2018b, The role of pre-existing structures during rifting, continental breakup and transform system development, offshore West Greenland: Basin Research, **30**, 373–394, doi:10.1111/bre.12257.
- Peace, A.L., K.J.W. McCaffrey, J. Imber, J. Phethean, G. Nowell, K. Gerdes, and E. Dempsey, 2016, An evaluation of Mesozoic rift-related magmatism on the margins of the Labrador Sea: Implications for rifting and passive margin asymmetry: Geosphere, 12, doi:10.1130/GES01341.1.
- Peace, A.L., J.J. Phethean, D. Franke, G.R. Foulger, C. Schiffer, J.K. Welford, G. McHone, S. Rocchi, M. Schnabel, and A.G. Doré, 2019a, A review of Pangaea dispersal and Large Igneous Provinces In search of a causative mechanism: Earth-Science Reviews, doi:10.1016/j.earscirev.2019.102902.
- Peace, A.L., J.K. Welford, P.J. Ball, and M. Nirrengarten, 2019b, Deformable plate tectonic models of the southern North Atlantic: Journal of Geodynamics, doi:10.1016/j.jog.2019.05.005.
- Peace, A.L., J.K. Welford, M. Geng, H. Sandeman, B.D. Gaetz, and S.S. Ryan, 2018c, Rift-related magmatism on magma-poor margins: Structural and potential-field analyses of the Mesozoic Notre Dame Bay intrusions, Newfoundland, Canada and their link to North Atlantic Opening: Tectonophysics, **745**, 24–45, doi:10.1016/j.tecto.2018.07.025.
- Peron-Pinvidic, G., and G. Manatschal, 2010, From microcontinents to extensional allochthons: witnesses of how continents rift and break apart? Petroleum Geoscience, **16**, 189–197, doi:10.1144/1354-079309-903.
- Peron-Pinvidic, G., and G. Manatschal, 2019, Rifted Margins: State of the Art and Future

- Challenges: Frontiers in Earth Science, 7, 1–8, doi:10.3389/feart.2019.00218.
- Phethean, J., L. Kalnins, J. van Hunen, P.G. Biffi, R.J. Davies, and K.J.W. McCaffrey, 2016, Madagascar's escape from Africa: A high-resolution plate reconstruction for the Western Somali Basin and implications for supercontinent dispersal: Geochemistry, Geophysics, Geosystems, 17, 2825–2834, doi:10.1002/2016GC006406.
- Pichot, T., M. Delescluse, N. Chamot-Rooke, M. Pubellier, Y. Qiu, F. Meresse, G. Sun, D. Savva, K.P. Wong, L. Watremez, and J.L. Auxiètre, 2014, Deep crustal structure of the conjugate margins of the SW South China Sea from wide-angle refraction seismic data:

 Marine and Petroleum Geology, **58**, 627–643, doi:10.1016/j.marpetgeo.2013.10.008.
- Rattey, R.P., and A.B. Hayward, 1993, Sequence stratigraphy of a failed rift system: the Middle Jurassic to Early Cretaceous basin evolution of the Central and Northern North Sea: Petroleum Geology of Northwest Europe: Proceedings of the 4th Conference on Petroleum Geology of NW. Europe, at the Barbican Centre, London, 1, 215–249, doi:10.1144/0040215.
- Reston, T.J., V. Gaw, J. Pennell, D. Klaeschen, A. Stubenrauch, and I. Walker, 2004,

 Extreme crustal thinning in the south Porcupine Basin and the nature of the Porcupine

 Median High: implications for the formation of non-volcanic rifted margins: Journal of the Geological Society, **161**, 783–798, doi:10.1144/0016-764903-036.
- Roberts, A.M., A.D. Alvey, and N.J. Kusznir, 2018, Crustal structure and heat-flow history in the UK Rockall Basin, derived from backstripping and gravity-inversion analysis:

 Petroleum Geoscience,

 http://pg.lyellcollection.org/content/early/2018/05/04/petgeo2017-063.abstract.
- Roest, W.R., and S.P. Srivastava, 1989, Sea-floor spreading in the Labrador Sea: a new

- reconstruction: Geology, **17**, 1000–1003, doi:10.1130/0091-7613(1989)017<1000:SFSITL>2.3.CO;2.
- Romm, J., 1994, A new forerunner for continental drift: Nature, **367**, 407–408, doi:10.1038/367407a0.
- Roots, W.D., and S.P. Srivastava, 1984, Origin of the marine magnetic quiet zones in the Labrador and Greenland Seas: Marine geophysical researches, **6**, 395–408.
- Sandoval, L., J.K. Welford, H. MacMahon, and A.L. Peace, 2019, Determining continuous basins across conjugate margins: The East Orphan, Porcupine, and Galicia Interior basins of the southern North Atlantic Ocean: Marine and Petroleum Geology, **110**, 138–161, doi:10.1016/j.marpetgeo.2019.06.047.
- Sandwell, D.T., R.D. Müller, W.H.F. Smith, E. Garcia, and R. Francis, 2014, New global marine gravity model from CryoSat-2 and Jason-1 reveals buried tectonic structure.: Science, **346**, 65–7, doi:10.1126/science.1258213.
- Schiffer, C., A.L. Peace, J. Phethean, L. Gernigon, K.J.W. McCaffrey, K.D. Petersen, and G.R. Foulger, 2018a, The Jan Mayen Microplate Complex and the Wilson Cycle: in Tectonic Evolution: 50 Years of the Wilson Cycle Concept: Geological Society of London, Special Publications, 470, SP470–2, doi:10.1144/SP470.2.
- Schiffer, C., A. Peace, J. Phethean, L. Gernigon, K.J.W. McCaffrey, K.D. Petersen, and G.R. Foulger, 2018b, The Jan Mayen Microplate Complex and the Wilson Cycle: in Tectonic Evolution: 50 Years of the Wilson Cycle Concept: Geological Society of London, Special Publications, 470, doi:10.1144/SP470.2.
- Schiffer, C., and R. Stephenson, 2017, Regional crustal architecture of Ellesmere Island,

- Arctic Canada: Geological Society of London Special Publications,.
- Schofield, N., D. Jolley, S. Holford, S. Archer, D. Watson, A. Hartley, J. Howell, D. Muirhead, J. Underhill, and P. Green, 2018, Challenges of future exploration within the UK Rockall Basin: Petroleum geology of Northwest Europe: 50 years of learning.

 Proceedings of the 8th Petroleum Geology Conference, 1–19, doi:10.1144/PGC8.37.
- Seton, M., R.D. Müller, S. Zahirovic, C. Gaina, T. Torsvik, G. Shephard, A. Talsma, M. Gurnis, M. Turner, S. Maus, and M. Chandler, 2012, Global continental and ocean basin reconstructions since 200Ma: Earth-Science Reviews, 113, 212–270, doi:10.1016/j.earscirev.2012.03.002.
- Shannon, P.M., A.W.B. Jacob, J. Makris, B. O'Reilly, F. Hauser, and U. Vogt, 1994, Basin evolution in the Rockall region, North Atlantic: First Break, **12**, 515–522.
- Shannon, P.M., A.W.B. Jacob, J. Makris, B. O'Reilly, F. Hauser, and U. Vogt, 1995, Basin development and petroleum prospectivity of the Rockall and Hatton region: Geological Society, London, Special Publications, 93, 435–457, doi:10.1144/GSL.SP.1995.093.01.35.
- Shannon, P.M., A.W.B. Jacob, B.M. O'Reilly, F. Hauser, P.W. Readman, and J. Makris, 1999, Structural setting, geological development and basin modelling in the Rockall Trough: Petroleum Geology of Northwest Europe: Proceedings of the 5th Conference on the Petroleum Geology of Northwest Europe, 421–431, doi:10.1144/0050421.
- Sibuet, J.-C., and B.J. Collette, 1991, Triple junctions of Bay of Biscay and North Atlantic: New constraints on the kinematic evolution: Geology, **19**, 522–525.
- Sibuet, J.-C., S.P. Srivastava, M. Enachescu, and G.D. Karner, 2007a, Early Cretaceous

- motion of Flemish Cap with respect to North America: implications on the formation of Orphan Basin and SE Flemish Cap Galicia Bank conjugate margins: Geological Society, London, Special Publications, **282**, 63–76, doi:10.1144/SP282.4.
- Sibuet, J., S. Srivastava, and G. Manatschal, 2007b, Exhumed mantle-forming transitional crust in the Newfoundland-Iberia rift and associated magnetic anomalies: Journal of Geophysical Research: Solid Earth, 112.
- Sinclair, I.K., 1995, Sequence stratigraphic response to Aptian-Albian rifting in conjugate margin basins: a comparison of the Jeanne d'Arc Basin, offshore Newfoundland, and the Porcupine Basin, offshore Ireland: Geological Society, London, Special Publications, **90**, 29–49, doi:https://doi.org/10.1144/GSL.SP.1995.090.01.02.
- Skogseid, J., and O. Eldholm, 1987, Early Cenozoic crust at the Norwegian continental margin and the conjugate Jan Mayen Ridge: Journal of Geophysical Research, **92**, 11471, doi:10.1029/JB092iB11p11471.
- Smith, W.H., and D. Sandwell, 1997, Global Sea Floor Topography from Satellite Altimetry and Ship Depth Soundings: Science, **277**, 1956–1962, doi:10.1126/science.277.5334.1956.
- Song, T., C.-F. Li, S. Wu, Y. Yao, and J. Gao, 2019, Extensional styles of the conjugate rifted margins of the South China Sea: Journal of Asian Earth Sciences,.
- Srivastava, S.P., 1978, Evolution of the Labrador Sea and its bearing on the early evolution of the North Atlantic: Geophysical Journal International, **52**, 313–357, doi:10.1111/j.1365-246X.1978.tb04235.x.
- Srivastava, S.P., and W.R. Roest, 1999, Extent of oceanic crust in the Labrador Sea: Marine

- and Petroleum Geology, **16**, 65–84, doi:10.1016/S0264-8172(98)00041-5.
- St-Onge, M.R., J.A.M. Van Gool, A.A. Garde, and D.J. Scott, 2009, Correlation of Archaean and Palaeoproterozoic units between northeastern Canada and western Greenland: constraining the pre-collisional upper plate accretionary history of the Trans-Hudson orogen: Geological Society, London, Special Publications, 318, 193–235, doi:10.1144/sp318.7.
- Stephenson, R., G.N. Oakey, C. Schiffer, and B.H. Jacobsen, 2013, Ellesmere Island
 Lithosphere Experiment (ELLITE): Eurekan basin inversion and mountain building,
 Ellesmere Island, Nunavut: Geological Survey of Canada Current Research,.
- Stoker, M.S., M.A. Stewart, P.M. Shannon, M. Bjerager, T. Nielsen, A. Blischke, B.O.
 Hjelstuen, C. Gaina, K. McDermott, and J. Ólavsdóttir, 2017, An overview of the Upper Palaeozoic–Mesozoic stratigraphy of the NE Atlantic region: Geological Society,
 London, Special Publications, 447, 11–68.
- Suppe, J., and J. Wu, 2019, The second half of plate tectonics: finding the last~ 200 Ma of subducted lithosphere and incorporating it into plate reconstruction: Acta Geologica Sinica-English Edition, 93, 10.
- Tari, G., D. Brown, H. Jabour, M. Hafid, K. Louden, and M. Zizi, 2012, 8 The conjugate margins of Morocco and Nova Scotia, *in* Roberts, D.G. and Bally Cratonic Basins and Global Tectonic Maps, A.W.B.T.-R.G. and T.P.P.M. eds., Regional Geology and Tectonics: Phanerozoic Passive Margins, Cratonic Basins and Global Tectonic Maps, Boston, Elsevier, p. 284–323, doi:https://doi.org/10.1016/B978-0-444-56357-6.00007-X.
- Tate, M.P., 1993, Structural framework and tectono-stratigraphic evolution of the Porcupine

- Seabight Basin, offshore Western Ireland: Marine and Petroleum Geology, **10**, 95–123, doi:10.1016/0264-8172(93)90016-L.
- Thomas, W.A., 2006, Tectonic inheritance at a continental margin: GSA today, 16, 4–11.
- Thomas, W.A., 2018, Tectonic inheritance at multiple scales during more than two complete Wilson cycles recorded in eastern North America: Geological Society of London, Special Publications: Fifty Years of the Wilson Cycle Concept in Plate Tectonics, **470**, doi:10.1144/SP470.4.
- Tucholke, B.E., D.S. Sawyer, and J.-C. Sibuet, 2007, Breakup of the Newfoundland Iberia rift: Geological Society, London, Special Publications, **282**, 9–46, doi:10.1144/SP282.2.
- Tyrrell, S., P.D.W. Haughton, and J.S. Daly, 2007, Drainage reorganization during breakup of Pangea revealed by in-situ Pb isotopic analysis of detrital K-feldspar: Geology, **35**, 971–974.
- Umpleby, D.C., 1979, Geology of the Labrador Shelf: Geological Survey of Canada, 79–13.
- Veevers, J.J., 2012, Reconstructions before rifting and drifting reveal the geological connections between Antarctica and its conjugates in Gondwanaland: Earth-Science Reviews, **111**, 249–318, doi:10.1016/j.earscirev.2011.11.009.
- Welford, J.K., A.L. Peace, M. Geng, S.A. Dehler, and K. Dickie, 2018, Crustal structure of Baffin Bay from constrained three-dimensional gravity inversion and deformable plate tectonic models: Geophysical Journal International, doi:10.1093/gji/ggy193.
- Welford, J.K., P.M. Shannon, B.M. O'Reilly, J. Hall, B.M.O. Reilly, and J. Hall, 2012,

 Comparison of lithosphere structure across the Orphan Basin Flemish Cap and Irish

 Atlantic conjugate continental margins from constrained 3D gravity inversions: Journal

- of the Geological Society, 169, 405-420, doi:10.1144/0016-76492011-114.Comparison.
- Williams, S.E., J.M. Whittaker, and R.D. M??ller, 2011, Full-fit, palinspastic reconstruction of the conjugate Australian-Antarctic margins: Tectonics, **30**, TC6012, doi:10.1029/2011TC002912.
- Wilson, J.T., 1966, Did the Atlantic close and the re-open? Nature, **209**, 1246–1248, doi:10.1038/211676a0.
- Wilson, R.W., K.E.S. Klint, J.A.M. Van Gool, K.J.W. McCaffrey, R.E. Holdsworth, and J.A. Chalmers, 2006, Faults and fractures in central West Greenland: onshore expression of continental break-up and sea-floor spreading in the Labrador–Baffin Bay Sea:

 Geological Survey Of Denmark And Greenland Bulletin, 11, 185–204.
- Wilson, R.C.L., R.B. Whitmarsh, B. Taylor, and N. Froitzheim, 2001, Introduction: the land and sea approach: Geological Society, London, Special Publications, **187**, 1–8, doi:10.1144/GSL.SP.2001.187.01.01.
- Wu, J., and J. Suppe, 2018, Proto-South China Sea plate tectonics using subducted slab constraints from tomography: Journal of Earth Science, **29**, 1304–1318.

Figure Caption

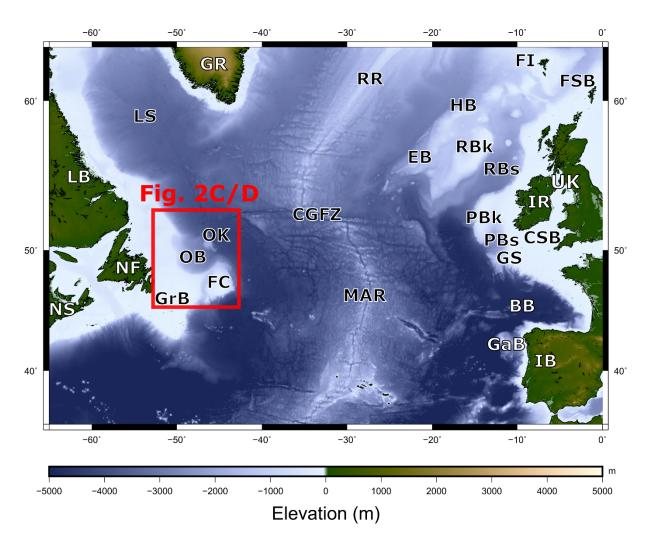


Figure 1 – Overview of the southern North Atlantic study area using the elevation data from Smith and Sandwell V18.1 (Smith and Sandwell, 1997). BB = Bay of Biscay, CGFZ = Charlie-Gibbs Fracture Zone, CSB = Celtic Sea Basin, EB = Edoras Bank, FC = Flemish Cap, FI = Faroe Islands, FSB = Faroe-Shetland Basin, GaB = Galicia Bank, GrB = Grand Banks, GR = Greenland, GS = Goban Spur, HB = Hatton Bank, IB = Iberia, IR = Ireland, LB = Labrador, LS = Labrador Sea, MAR = Mid-Atlantic Ridge, NF = Newfoundland, NS = Nova Scotia, OB = Orphan Basin, OK = Orphan Knoll, PBk = Porcupine Bank, PBs = Porcupine Basin, QB = Quebec, RBk = Rockall Bank, RBs = Rockall Basin, RR = Reykjanes Ridge, UK = United Kingdom

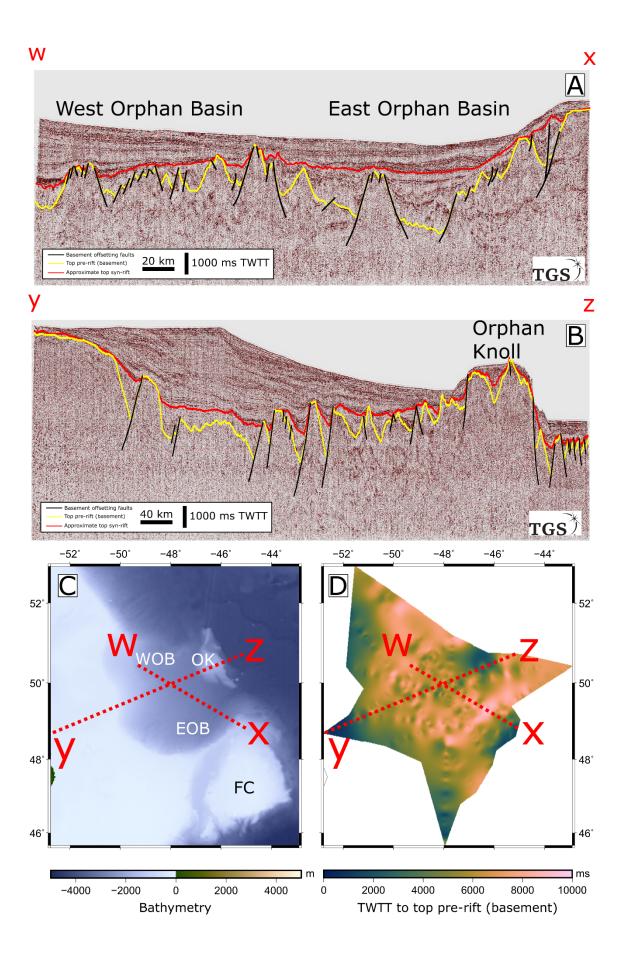


Figure 2 – A) An approximately NE-SW seismic reflection profile through both the East and West Orphan sub-basins. B) An approximately NW-SE seismic reflection profile showing the large-scale structure of the Orphan Knoll. The seismic lines in both A) and B) are from the 2001 TGS survey, and the top pre-rift basement horizon is shown in yellow and the approximate top syn-rift horizon is shown in red. C) Bathymetry of the Orphan Basin (Smith and Sandwell V18.1) (Sandwell et al., 2014). D) Depth to basement (TWTT) interpreted from the TGS 2001 seismic survey in the Orphan Basin. We would like to acknowledge TGS for the provision of this data shown in this figure. EOB = East Orphan Basin, FC = Flemish Cap, OK = Orphan Knoll and, WOB = West Orphan Basin.

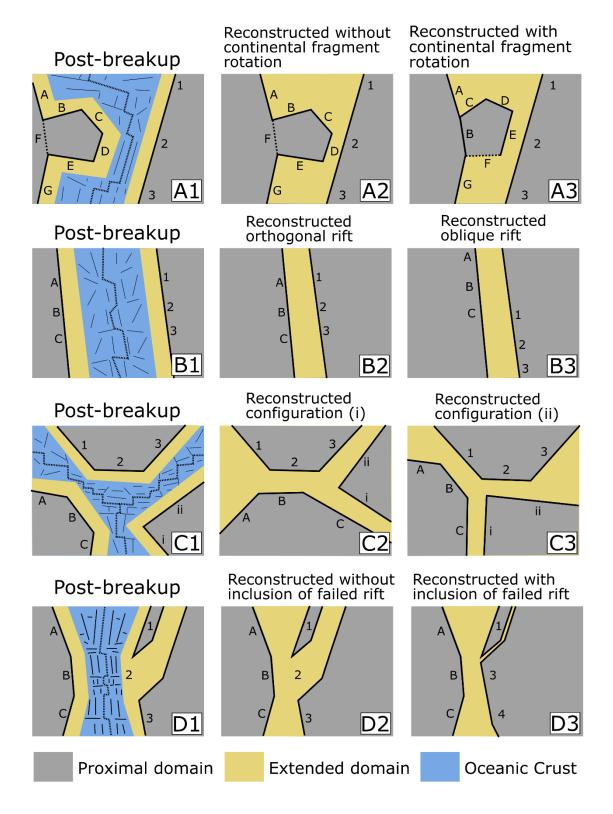


Figure 3 – Schematic diagrams of complications to conjugate margin studies that may occur generally but specifically in the North Atlantic.

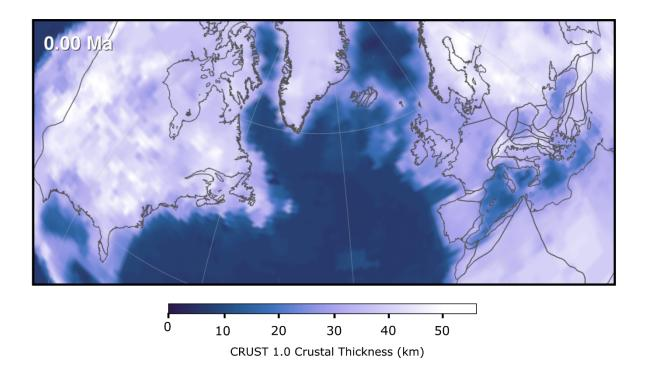


Figure 4 – Crustal thickness of the North Atlantic region from the CRUST 1.0 model (Laske et al., 2013) at present day (0 Ma), as used in the reconstructions shown in Figure 5.

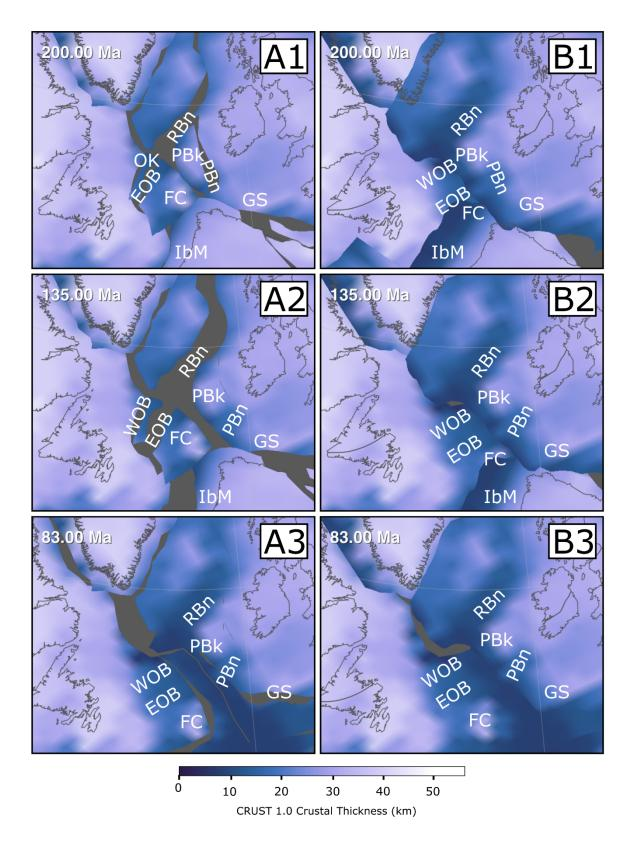


Figure 5 – Reconstructions of the southern North Atlantic using the models of Nirrengarten et al. (2018) (A1-3) and Matthews et al. (2016) (B1-3). For all reconstructions, Greenland is fixed and crustal thickness is the CRUST 1.0 model (Laske et al., 2013). EOB = East Orphan Basin,

FC = Flemish Cap, GS = Goban Spur, IbM = Iberian Margin, OK = Orphan Knoll, PBn = Porcupine Basin, PBk = Porcupine Bank, RBn = Rockall Basin, WOB = West Orphan Basin.