# Integrating the water planetary boundary with water

# 2 management from local to global scales

- 3 **Authors:** Samuel C. Zipper<sup>1,2,\*</sup>, Fernando Jaramillo<sup>3,4</sup>, Lan Wang-Erlandsson<sup>5</sup>, Sarah E. Cornell<sup>5</sup>, Tom
- 4 Gleeson<sup>2</sup>, Miina Porkka<sup>5,6</sup>, Tiina Häyhä<sup>5</sup>, Anne-Sophie Crépin<sup>5,7</sup>, Ingo Fetzer<sup>5</sup>, Dieter Gerten<sup>8,9</sup>, Holger
- 5 Hoff<sup>8,10</sup>, Nathanial Matthews<sup>11</sup>, Constanza Ricaurte-Villota<sup>12</sup>, Matti Kummu<sup>13</sup>, Yoshihide Wada<sup>14</sup>, Line
- 6 Gordon<sup>5</sup>
- 7 1. Kansas Geological Survey, University of Kansas, Lawrence KS, USA
- 8 2. Department of Civil Engineering, University of Victoria, Victoria BC, Canada
- 9 3. Department of Physical Geography, Stockholm University, Stockholm SE-106 91, Sweden
- 4. Baltic Sea Centre, Stockholm University, Stockholm SE-106 91, Sweden
- 11 5. Stockholm Resilience Centre, Stockholm University, Sweden
- 12 6. Bolin Centre for Climate Research, Stockholm University, Stockholm, Sweden
- Beijer Institute of Ecological Economics, Royal Swedish Academy of Sciences, Stockholm,
   Sweden
- 8. Potsdam Institute for Climate Impact Research (PIK), Member of the Leibniz Association, P.O.
   Box 60 12 03, 14412 Potsdam, Germany
- Department of Geography, Humboldt-Universität zu Berlin, Unter den Linden 6, 10099 Berlin,
   Germany
- 19 10. Stockholm Environment Institute, Stockholm, Sweden
- 20 11. Global Resilience Partnership, Stockholm, Sweden
- 12. Instituto de investigaciones marinas y costeras "José Benito Vives de Andreis" INVEMAR, Santa
   Marta, Colombia
- 23 13. Water and Development Research Group, Aalto University, Finland
- 24 14. International Institute for Applied Systems Analysis, Laxenburg, Austria
- 25 \*Corresponding author: samzipper@ku.edu
- 26 This is a non-peer-reviewed pre-print, currently in review at the journal Earth's Future.

#### Abstract

28

29

30

31

32

33

34

35

36

37

38

39

40

41

42

43

44

45

The planetary boundaries framework defines the 'safe operating space for humanity' represented by nine global processes which can destabilize the Earth System if perturbed. The water planetary boundary attempts to provide a global limit to anthropogenic water cycle modifications, but it has been challenging to translate and apply it to the regional and local scales at which water problems and management typically occur. We develop a cross-scale approach by which the water planetary boundary could guide sustainable water management and governance at sub-global contexts defined by physical features (e.g. watershed or aquifer), political borders (e.g. city, nation, or group of nations), or commercial entities (e.g. a corporation, trade group, or financial institution). The application of the water planetary boundary at these sub-global contexts occurs via two approaches: (i) calculating fair shares, in which local water cycle modifications are compared to that context's allocation of the global safe operating space, taking into account biophysical, socio-economic, and ethical considerations; and (ii) defining a local safe operating space, in which interactions between water stores and Earth System components are used to define local boundaries required for sustaining the local water system in stable conditions, which we demonstrate with a case study of the Cienaga Grande de Santa Marta wetlands in Colombia. By harmonizing these two approaches, the water planetary boundary can ensure that water cycle modifications remain within both local and global boundaries and complement existing water management and governance approaches.

#### 1. Local water resources and Earth System stability 47 48 Water is fundamental to Earth System functioning and human society. Due to the central role of water 49 for maintaining global biosphere integrity, regulating climate, and mediating carbon and nutrient 50 cycling, changes to the water cycle can propagate through the Earth System and disrupt processes 51 interacting across numerous scales. For example, land use change in one setting can alter 52 evapotranspiration and lead to precipitation change downwind (Wang-Erlandsson et al., 2018). Self-53 amplifying land-water interactions mean that deforestation may lead to regional forest die-back in areas 54 such as the Amazon (Zemp et al., 2017) with potential cascading impacts on Earth System stability as a 55 whole (Steffen et al., 2018). In addition to physical processes, socio-economic factors external to a 56 watershed can impact local hydrological conditions: agriculture, by far the largest user of freshwater, is 57 driven by global socio-economic decisions as crops are shipped all over the world (Hoekstra & 58 Mekonnen, 2012; Jaramillo & Destouni, 2015). Anthropogenic climate change, a global challenge, also 59 has diverse impacts on local water systems (Cook et al., 2018; Pfahl et al., 2017). In other words, the 60 local water cycle is shaped by global processes and local hydrological changes can have global 61 consequences. 62 This emerging understanding of interconnections between local and global water systems requires 63 integrated management and governance strategies across scales (Biermann et al., 2012; Sivapalan et al., 64 2014). However, developing generalizable understanding of the spatiotemporal scales spanned by the 65 water cycle has been a longstanding challenge in hydrology, water management, and at their 66 intersection (Blöschl et al., 2019; Blöschl & Sivapalan, 1995; Daniell & Barreteau, 2014; Klemeš, 1983). In 67 particular, recent work has identified translating understanding of coupled human and natural systems 68 across scales as a key future research priority to provide management-relevant science (Konar et al., 69 2016; Kramer et al., 2017). While socio-hydrology has been suggested as a potential tool to bridge the 70 gaps between watershed-scale and global-scale water management (Di Baldassarre et al., 2019), specific 71 approaches for integrating global water sustainability targets with local water management remain 72 lacking. 73 The planetary boundaries framework, introduced by Rockström et al. (2009) and further elaborated by 74 Steffen et al. (2015), offers one approach to bring a global perspective to local water management 75 (Konar et al., 2016). The planetary boundaries framework identifies nine boundaries representing critical 76 Earth System processes. Transgressing these boundaries substantially increases the risks of irreversibly

destabilizing these processes. For most of these processes, a quantifiable control variable has been

suggested, which may cause some response variable to destabilize, either alone or through interactions with other Earth System processes (Figure 1; Rockström et al., 2009; Steffen et al., 2015). For effective boundary-setting, the control variable should be quantifiable and subject to influence by human actions, while the response variable should describe Earth's stable conditions and be influenced by the control variable (Gleeson et al., 2019b). The boundary value of each control variable is set some distance upstream from departure of the response variable from stable conditions, typically at the lower end of uncertainty due to systemic and/or scientific factors (Figure 1). A given control-response variable relationship and corresponding boundary value may not be static through time, but subject to change due to interactions with other planetary boundaries as well as process lags and hysteretic effects. The safe operating space bounded by the nine planetary boundaries describes the Holocene-like Earth System conditions, which so far are the only ones in which human civilization has thrived. Regarding water - our focus here - the planetary boundary for freshwater use was originally based on the amount of freshwater that could be withdrawn while maintaining rivers' environmental flow requirements globally (Gerten et al., 2013; Steffen et al., 2015). Recently, Gleeson et al. (2019a, 2019b) proposed to distinguish six water sub-boundaries relating to the major stores of freshwater to more holistically represent the various functions of water in maintaining Earth system stability (Table 1). Environmental flow requirements are retained in this approach as the surface water sub-boundary, together with new water planetary sub-boundaries for frozen water, groundwater, soil moisture, and two sub-boundaries for different aspects of atmospheric water. Gleeson et al. (2019a, 2019b) suggested potential control and response variables for these new sub-boundaries (Table 1), but significant work remains to select and evaluate appropriate variables and boundary values. To provide a sound societal relevance for these efforts, it is necessary to first determine whether the water planetary boundary can be meaningfully integrated with existing water management approaches.

78

79

80

81

82

83

84

85

86

87

88

89

90

91

92

93

94

95

96

97

98

99

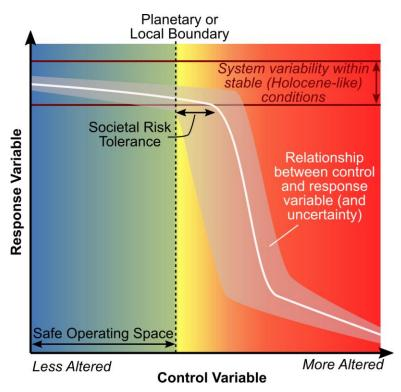


Figure 1. A planetary or local boundary (dashed line) is set where the system shifts from stable to possibly destabilized conditions in response to change in the control variable. A precautionary approach takes into account the system variability of the response variable (dark red horizontal lines), scientific and systemic uncertainty about the relationship between the control and response variables (zoning around the white curve) and societal tolerance of risk (setback of boundary from threshold). The relationship between the control and response variable shown here is just one possible relationship, and these relationships are not necessarily threshold-type or even monotonic.

Since there are no planetary-scale water management and governance institutions (Biermann et al., 2012), the water planetary boundary needs to be translated to the local and regional scales where water management and governance operate (CISL, 2019; Konar et al., 2016). In this study, we address three questions necessary to integrate local water management and governance with global water sustainability:

- (i) How can global-scale values be meaningfully disaggregated to the diverse spatial scales at which water management and governance occurs such as watersheds, nations, and commercial entities?
- (ii) How does the planetary boundary framework complement existing water management approaches at each of these spatial scales?

(iii) What scientific questions need to be addressed to move the planetary boundary framework forward as a potential water management approach?

119

120

121

122

123

124

125

126

127

128

129

130

131

132

133

134

135

136

137

138

139

We develop a flexible approach to applying the water planetary boundary across different scales and jurisdictions, in order to complement existing management and governance approaches by accounting for interactions across traditional water system borders and scales and for relationships among different components of the Earth System (Figure 2). In Section 2, we synthesize previous literature on sub-global use of the planetary boundary framework to classify and explore two approaches, fair shares and local safe operating space, in order to identify strengths, weaknesses, and principles for effective implementation of each approach. In Section 3, we present a methodology to integrate these two approaches to calculate harmonized boundaries with strong connections to both global and local water sustainability. We conclude that the water planetary boundary can be used in sub-global domains defined using physical features (e.g. watershed or aquifer management), political borders (e.g. a city, nation, or group of nations), or commercial entities (e.g. companies, industries, or trade groups operating within or across national borders). For brevity, we will use the term 'local contexts' to refer interchangeably to any of these sub-global applications. As one example, we demonstrate how the water planetary boundary can be used in the context of a degraded hydrological system, the Cienaga Grande de Santa Marta wetland complex, in Colombia. Furthermore, because the water sub-boundaries highlight key interactions between water cycle change, climate change, and land system change, we find that the term "water management" needs to be broadened to refer to any type of management of Earth System processes that have significant interactions with the water cycle, not only management of liquid water in surface water and aquifers.

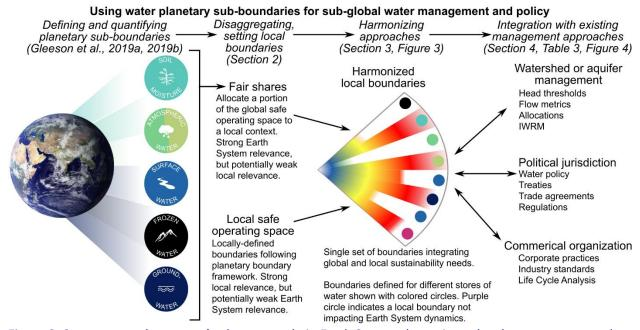


Figure 2. Steps to translate water's planetary role in Earth System dynamics to local management and governance. In the harmonized approach, colored circles indicate a water sub-boundary corresponding to a specific store of water and the red-yellow-blue color gradient corresponds with the current position of the control variable with respect to the boundary, as in Figure 1. The fair shares approach will subdivide each water planetary sub-boundary to the local context. The local safe operating space approach may have local boundaries corresponding to all or some of the sub-boundaries, as well as additional locally-relevant boundaries which may not have an impact on Earth System function. Further details about each step are provided in the text sections and figures referenced in the top of the figure.

## 2. Principles for using the planetary boundary in sub-global water management

#### 2.1 Fair shares approach

The *fair shares* approach is a top-down approach which treats the planetary boundary value of the control variable as a global safe operating space "budget", and then allocates a portion of that global safe operating space to a given local context. The fair shares approach has been used in diverse local contexts including nations, cities, companies, and industries (Table S1). This approach has strong Earth System relevance because it is directly connected to water's functions that define the planetary boundaries. This also means it may have limited local relevance because the globally defined control variable may not be the most effective descriptor or authoritative guidance for modifications of the water system in some local contexts. If global fair shares exceed socially and ecologically important thresholds defining the local safe operating space (discussed in Section 2.2), local decision-makers would

intervene in the water system well before the global boundary is reached and therefore the fair shares
 boundaries would not be a relevant local consideration.
 The fair shares approach requires three steps: (1) setting the planetary boundary value(s); (2) allocating

a fraction of the global safe operating space to a local context; and (3) comparing current performance

to the allocation (i.e. to the local fair share) for each control variable.

#### 2.1.1 Setting the planetary boundary

The first step in operationalizing the fair shares approach is defining the safe operating space by determining values for each of the water planetary sub-boundaries. While recent work has proposed new planetary sub-boundaries for different stores of water in the Earth system (Gleeson et al., 2019a, 2019b), previous efforts to operationalize the planetary boundaries framework using the fair shares approach have all used the control variable and estimated boundary values from Rockström *et al* (2009) and Steffen *et al* (2015) (Table S1). In the case of water, this means that the planetary boundary is typically taken as 4000 km³ yr⁻¹ of consumptive blue water use. To better account for the ecological impacts of human water use, Gerten et al. (2013) suggested a spatially explicit quantification of environmental flow requirements to focus on the impacts of freshwater use for local biosphere integrity. Using this approach, they calculated monthly environmental flow requirements for all surface water globally, which resulted in a boundary between 1100-4500 km³ yr⁻¹. Reframing the water planetary boundary for different stores of water as proposed by Gleeson et al. (2019a, 2019b) improves the ability of the fair shares approach to accurately represent water's role in Earth System dynamics, and therefore we suggest that future work on the fair shares approach should shift to these new control and response variables (Table 1).

#### 2.1.2 Allocating the global safe operating space to local contexts

The fair shares approach requires allocating the global safe operating space to sub-global scales and entities. For commercial organizations, economic indicators such as a corporation's global market share are typically used (Ryberg et al., 2018; Sandin et al., 2015). For political contexts (e.g. nations), allocation is most often implemented using a per capita approach in which the global value of the control variable of the planetary boundary is apportioned based on the number of people living in that nation (Dao et al., 2015; Hoff et al., 2014; Nykvist et al., 2013; O'Neill et al., 2018). The major flaw of per capita allocation is that it allocates a larger portion of the global safe operating space to more populous nations, without taking into account local hydrological factors nor people's capacity to respond to

environmental challenges (Häyhä et al., 2018). Alternative allocation principles, for example based on equality, rights, socio-economic capacity, and the responsibility of different groups of people could be used instead (see Häyhä et al., 2016; Lucas & Wilting, 2018; or literature on allocating greenhouse gas emissions reviewed in Zhou & Wang, 2016).

Choosing among allocation approaches requires ethical and political decisions that account for local differences in the contribution to global environmental challenges, the ability to respond to them, and differing definitions of 'fair' among stakeholders (Biermann, 2012; Häyhä et al., 2016). For instance, the suggested frozen water sub-boundary quantifies global ice melt (Table 1), which is strongly driven by anthropogenic climate change; however, the countries which contribute most to climate change are not the same countries that feel the strongest impacts, posing an ethical challenge (Althor et al., 2016; Biemans et al., 2019). Addressing ethical issues is particularly challenging because different definitions of equity and resulting allocation approaches can lead to substantial differences in what is estimated as a fair share of the global safe operating space (Häyhä et al., 2016; Ryberg et al., 2018). Regardless of the allocation approach used, any fair shares approach will also be sensitive to the estimated planetary boundary value, which may include substantial uncertainty that must be accounted for and communicated as part of the fair shares allocation.

#### 2.1.3 Comparing current performance to the allocation for each control variable

Previous planetary boundaries applications have used both production-based and consumption-based approaches to calculate a local context's performance relative to the allocation of a local fair share (Table S1). A production-based approach considers impacts of the production of goods and services on the water cycle only within the local context, such as within a nation. However, many environmental impacts are partially externalized via trade (Dalin et al., 2017; Marston et al., 2015; Wiedmann & Lenzen, 2018) and/or felt in locations distant from where the water use occurs (e.g., transboundary effects; Munia et al., 2016; Veldkamp et al., 2017). A consumption-based approach therefore considers the global impacts on the water cycle associated with the water used to supply all the goods and services consumed within the local context. This is known as embedded or virtual water, and there is growing consensus that it should be accounted for in sustainable resource-use decision making (D'Odorico et al., 2019). Geographically explicit approaches such as water footprints can be used for consumption-based quantification (Mekonnen & Hoekstra, 2011; Vanham et al., 2019). Companies and industries, which operate across borders, frequently use consumption-based life cycle analyses, which account for the various materials and impacts of processes required in complex global supply chains,

and have begun to integrate the planetary boundaries framework as a lens to interpret the results of life cycle analyses (Brejnrod et al., 2017; Wolff et al., 2017). Life cycle analyses can also use the water footprint approach to quantify the performance of a product, company, or supply chain for water impacts all over the world (Chapagain et al., 2005; Kounina et al., 2013; Pfister et al., 2009). The water footprint can be adjusted based on water scarcity at the location of production, i.e. where the consumptive use takes place, to more directly reflect environmental impacts (Ridoutt & Pfister, 2010). Gleeson et al.'s (2019a, 2019b) new control variables will require the development of novel approaches for consumption-based quantification. As an example, they suggest that the control variable for atmospheric water's role in hydroclimatic regulation may be the degree of human-caused change in evapotranspiration, for instance due to land use change and water use. The water footprint concept described above offers a way to link different changes in evapotranspiration to specific local actions such as land use change or irrigation (Schyns et al., 2019). Land use footprints and indirect land use change metrics (Searchinger et al., 2008; Weinzettel et al., 2013) can likely be adapted to meet the needs of the fair shares approach for assessing sub-global responsibility. However, these sorts of attribution studies are disputed due to the difficulties involved in tracing how national policies propagate through the global economic system to influence land use (Mathews & Tan, 2009; Zilberman, 2017).

## 2.2 Local safe operating space approach

221

222

223

224

225

226

227

228

229

230

231

232

233

234

235

236

237

238

239

240

241

242

243

244

245

246

247

248

249

The *local safe operating space* approach is a bottom-up approach that uses the principles of the planetary boundary framework to generate locally meaningful control variables, response variables, and boundary values defining the local stable conditions of the water system (Figure 1). Local variables may or may not be the same as the planetary boundary control and response variables, because the drivers of hydrological stability in local water systems can differ from drivers of stability at the Earth System scale. This approach allows stakeholders and water managers working on a specific region to define safe operating spaces that have a strong relevance to the local socio-environmental system and can inform efficient water management interventions. However, local safe operating spaces have potentially weak relevance at the Earth System scale due to their local focus.

The local safe operating space approach also typically contains three steps: (1) defining locally meaningful control and response variables, which may differ from the variables used for the planetary

boundaries; (2) setting boundary values which define the local safe operating space; and (3) quantifying the current state of each control variable.

#### 2.2.1 Defining the control and response variables

252

253

254

255

256

257

258

259

260

261

262

263

264

265

266

267

268

269

270

271

272

273

274

275

276

277

278

279

The local safe operating space approach focuses on the local water system and does not have an explicit relationship to Earth System stability (though local effects may scale up to affect Earth System stability). The definition of locally relevant control and response variables should be based on the biophysical and socio-economic limits of the local water system, which may already be identified in thresholds or allocations from existing water management agreements, and/or may be the same as the variables used in the fair shares approach. Like the planetary boundary control and response variables (Section 1), the control variable should be quantifiable and can be influenced by human actions, while the response variable should describe stable conditions for the local water system and be influenced by the control variable. In some cases, the local safe operating space may represent aggregated impacts across multiple sub-jurisdictional locations. For example, defining the local safe operating space for a city may require managing water in multiple watersheds. In this case, the local safe operating space may require individual control variables corresponding to each of sub-jurisdictional hydrological function (e.g., sufficient surface water availability in each watershed), or the local safe operating space could be defined using an aggregated approach (e.g., total available water for withdrawal). Past attempts to define local safe operating spaces have typically used consumptive freshwater use, the same control variable as the water planetary boundary (Table S1; Cole et al., 2014; Fanning & O'Neill, 2016; Teah et al., 2016). However, the local safe operating space approach may require alternative or additional control and response variables based on the unique conditions of the local water system context. This flexibility is well-aligned with multiple water sub-boundaries corresponding to different water stores (Table 1). For example, in an analysis of regional safe operating spaces for two regions in China, Dearing et al. (2014) did not include a freshwater use boundary because the primary regional water challenges were related to water quality and sedimentation, rather than water quantity.

#### 2.2.2 Setting the local boundary

For operational purposes, setting a boundary value requires a defined relationship between a control variable and the response variable. In local contexts, the stable conditions of the response variable may be defined using the observed range during the Holocene (as in the water planetary boundary) or using other locally-relevant environmental thresholds. Variables and boundaries identified in the safe

operating space approach may not be the same as existing local management thresholds, and will likely be more restrictive in areas that have experienced degradation of the hydrological cycle such as the Cienega Grande de Santa Marta wetlands (Box 1). For instance, Dearing et al. (2014) use historical measurements of hydrological and ecological variables to identify local boundary values. Local (and global) boundaries may be characterized by nonlinear relationships between the control and response variable, potentially including tipping-type or hysteretic behavior, which can make it highly unlikely that the system will go back within the boundary once transgressed (Bauch et al., 2016; Foufoula-Georgiou et al., 2015). As a result, once a local threshold is transgressed in a hydrological system, the control variable value required to re-enter the local safe operating space may be significantly lower than the original boundary value due to negative feedbacks associated with hysteresis preventing transitions back to the original state (van Nes et al., 2016). Therefore, potential water regime shifts such as those reviewed in Falkenmark et al. (2019) can be identified to define locally-relevant ranges of the response variable and corresponding control variables. Using the planetary boundary framework to define a local safe operating space has primarily been an academic exercise to date (Table S1), but for practical water management and governance, socioeconomic and equity concerns will come into play. During the setting of boundary values, both the characterization of stable hydrological conditions and assessments of acceptable levels of risk are likely to vary among stakeholders within a community as well as across local contexts. For example, poorer stakeholders may be less resilient to short-term hydrological variability (i.e., define stable conditions as a narrower range in Figure 1) and have fewer options to reduce exposure to risk (i.e., set the boundary further back from estimated thresholds in Figure 1). Community-level involvement has not been prioritized in past efforts to apply the planetary boundaries framework, but from a sustainable development perspective, local boundary setting can be rooted in environmental justice to define a

2.2.3 Quantifying the current value of each control variable

280

281

282

283

284

285

286

287

288

289

290

291

292

293

294

295

296

297

298

299

300

301

302

303304

305

306

307

308

309

310

(Martín-López et al., 2019).

Quantifying the current value of the control variable and comparing it to the local boundary value informs whether the local context is within its local safe operating space. Where data are available to define the relationship between the control and response variables, the current value of the control

"safe and just operating space" (Dearing et al., 2014; Leach et al., 2013; Raworth, 2012). This would

require that all communities within the local context - not just the historically advantaged groups in a

position of power - are meaningfully involved in defining and regulating the local safe operating space

variable can be quantified in a fairly straightforward manner (Dearing et al., 2014). In many cases, however, data and deep understanding of the system needed to accurately estimate control variable values are lacking for some or all local boundaries. This may provide an opportunity to further integrate local communities in the definition of the local safe operating space. In addition to quantifying biophysical limits for a portion of the Heihe River in China, Teah et al. (2016) surveyed local residents on their perceptions on the current status of the control variables and the potential impacts of regional boundary transgression, finding that resident perceptions of the values of the control variables relative to their regional boundaries were mostly consistent with the quantified values. While the social survey was not used to set boundaries, it does indicate that local stakeholder involvement has the potential to both identify relevant control variables, estimate the present value for control variables where monitoring data do not exist, and evaluate the potential impacts of transgression.

## 3. Harmonizing approaches to integrate local to global water sustainability targets

The fair shares and local safe operating space approaches each have benefits and drawbacks. The local safe operating space approach quantifies local limits to water system modifications, but does not provide any information about potential external impacts beyond the local context being considered. The fair shares approach complements the local safe operating space approach by providing a tool for systematic comparisons among regions or countries, assessing global responsibility, and allocating responsibility for local contribution to global processes. However, the fair shares approach does not provide any guidance for whether the water cycle remains within locally important limits, which is the primary concerns of water managers and policymakers, and therefore requires integration with the local safe operating space approach. To take advantage of the strengths of each of these two approaches, we propose a methodology to harmonize the fair shares and local safe operating space approaches to develop a set of local boundaries which are consistent with both local and global water sustainability.

# 3.1 Harmonizing fair shares and local safe operating space approaches

- For a given boundary, there are three potential relationships between the fair shares and local safe operating space approaches (Figure 3):
  - 1) Different stores: For stores of water that are relevant in only one of the two approaches, no harmonization is needed since there will only be a single boundary value. For example, frozen water is unimportant in many tropical catchments and would be ignored in the local safe

operating space approach, but still considered in the fair shares approach due to its impact on global sea level. One could also envision a situation where a locally important store of water for example, the water level in a lake - would be considered in the local safe operating space approach but not in the fair share approach due to its insignificant global impact. In this case, the local boundary could be defined based on the change in lake storage that would lead to a collapse of the aquatic food web (AghaKouchak et al., 2015; Kraft et al., 2012). In both examples, the control variable, response variable, and boundary value from whichever of the two approaches is relevant can be used.

- and global scales, the control variables may differ between the fair shares approach and the local safe operating space approach. For example, the primary function of groundwater globally is providing baseflow to rivers during dry periods to maintain environmental flow requirements (Table 1). For the fair shares approach, this suggests a potential control variable of streamaquifer flux, a response variable of aquatic biosphere integrity, and a boundary value based on global environmental flow requirements (Gerten et al., 2013; Gleeson et al., 2019a, 2019b). However, in some local contexts, the presence of groundwater-dependent terrestrial ecosystems suggests a potential control variable of groundwater depth below the land surface, a response variable of terrestrial biosphere integrity, and a boundary value when groundwater drops below the rooting depth (Eamus et al., 2015; Qiu et al., 2019; Rohde et al., 2017). For this type of relationship, a harmonized approach would require a unique set of sub-boundaries for this water store, with separate control and response variables for each of the two approaches (i.e., fair share and local safe operating space).
- 3) Same control variable: For stores where the same control variable is used in the local safe operating space and fair shares approaches, the relationship between the control and response variables may not be the same in the two approaches. Modifying our hypothetical example for the groundwater sub-boundary from the previous type, if the control variable is stream-aquifer flux and the response variable is aquatic biodiversity for both the local safe operating space and fair shares approaches, the boundary value may be different in the two approaches if small changes in aquatic biodiversity would transgress the local safe operating space, for example degrading a local fishery, without negative impact on Earth System function. Where the local safe operating space boundary is lower (more environmentally conservative) than the fair shares boundary prioritizing local management will be consistent with global Earth System

stability and therefore the local safe operating space boundary should be used. However, in cases where the local safe operating space boundary is higher (less environmentally conservative) than the fair shares approach, upscaling locally acceptable water management practices to the planetary level risks Earth System destabilization. In this case, the fair shares boundary should be used. Ethical and socio-economic considerations are necessary to reconcile this mismatch between scales (Häyhä et al., 2016). For example one may want to analyze tradeoffs to assess whether excessive local impacts can be compensated for by conservation elsewhere (Section 3.2).

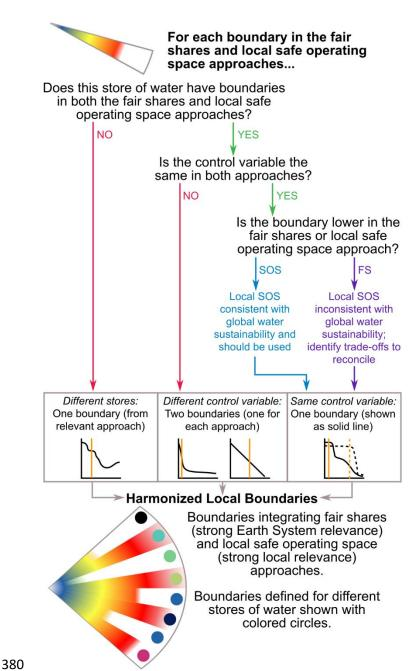


Figure 3. Decision tree for harmonizing fair shares and local safe operating space approaches. Each subboundary in the fair shares and local safe operating space approaches should be evaluated. The hypothetical plots corresponding to each type of boundary show the relationship between a control variable and response variable as in Figure 1, and the orange line shows the boundary value. Each of the colored circles indicates a water sub-boundary corresponding to a specific store of water from either the fair shares or the local safe operating space approach, as in Figure 2. The red-yellow-blue color gradient corresponds with the current position of the control variable with respect to the boundary, as in Figure 1

Based on these three types of relationships, the locally harmonized water boundary will always have at least as many sub-boundaries as the water planetary boundary, and may incorporate additional sub-boundaries derived from the local safe operating space approach. The harmonized local boundaries will thus always be consistent with both global and local water sustainability goals, and provide a framework for determining whether local water management is consistent with local socio-environmental processes and global Earth System function.

#### 3.2 Recognizing and respecting real-world complexity

390

391

392

393

394

395

396

397

398

399

400

401

402

403

404

405

406

407

408

409

410

411

412

413

414

415

416

417

418

419

Comparing the local safe operating space and fair shares approaches can provide valuable insight into the cross-scale relationships between sub-global water systems and Earth System function. For instance, Gleeson et al. (2019a) suggest that there may be 'keystone regions' where water cycle modifications have a disproportionate impact on Earth System function. In keystone regions, we hypothesize that the local safe operating space and fair shares approaches would have similar control and response variables and boundary values, since the degradation of the local water system would lead to outsize impacts at the global scale. To avoid the implication that local water cycle modifications outside of keystone regions are unimportant, harmonization with the fair shares approach as described above and existing management and governance approaches is essential. Thus, while this paper primarily focuses on disaggregation from global to local scales, comparison between the local safe operating space and fair shares approaches may also be useful for determining appropriate techniques to aggregate from local to global scales (CISL, 2019). While the typologies presented in Figure 3 are comprehensive of all potential local-global interactions, the complexity of the real world will introduce trade-offs among water sub-boundaries and other planetary boundaries across spatial scales, time scales, degrees of reversibility, stakeholders, and types of environmental impacts (Booth et al., 2016; Qiu et al., 2018; Rodríguez et al., 2006). In addition, boundaries in the real-world may not be expressed as two-dimensional plots as shown in Figure 1, but rather as multidimensional parameter spaces representing multiple interconnected ecohydrological processes. Groundwater withdrawals for irrigation may, for example, enhance local net primary productivity and food production, but alter regional-scale hydroclimate (spatial scale trade-off; DeAngelis et al., 2010; Harding & Snyder, 2012a, 2012b), impair groundwater-dependent ecosystems (stakeholder trade-off; Barlow & Leake, 2012; Gleeson & Richter, 2017; Zipper et al., 2018, 2019b), make groundwater resources unavailable for future generations (reversibility and time scale trade-off; Butler

420 et al., 2018; Wada & Bierkens, 2014; Whittemore et al., 2016), and increase cropland at the expense of 421 other ecosystem services or planetary boundaries, such as biodiversity and biochemical flows 422 (environmental impact trade-off; Anache et al., 2019; Foley et al., 2005, 2011; Hanaček & Rodríguez-423 Labajos, 2018; VanLoocke et al., 2017). There are numerous existing frameworks, models, and tools for understanding interactions and 424 425 managing trade-offs with diverse approaches including cluster analysis, integrated (nexus) modelling, 426 multi-criteria analyses, and trade-off curves (Cavender-Bares et al., 2015; Deng et al., 2016; Heck et al., 427 2018a, 2018b; Hurford et al., 2014). While it is beyond the scope of this paper to address how the water 428 planetary sub-boundaries can be integrated with existing trade-off analysis tools, we note that 429 managing trade-offs requires understanding interactions among the water sub-boundaries and other 430 planetary boundaries. This motivates further research on understanding cross-scale feedbacks between 431 local water systems, social-ecological conditions, and the Earth System. Managing trade-offs may 432 require tools to mobilize non-local financial resources as incentive or compensation for foregone local 433 benefits when contributing to global sustainability targets and thus help a region stay within both local 434 and global boundaries. This can follow examples from the climate finance and deforestation domain 435 such as the Amazon Fund (Forstater et al., 2013; Nakhooda et al., 2013) and direct country-to-country 436 payment mechanisms such as the UN REDD+ program (Roopsind et al., 2019).

# 4. Opportunities for complementing existing water management approaches

437

438

439

440

441

442

443

444

445

446

447

Numerous approaches to water management exist, most of which focus on either surface water or groundwater (Figure 4). In this section, we discuss how local applications of the water planetary boundary can complement these existing approaches (Table 2; CISL, 2019). Most importantly, the Earth System's focus of the planetary boundaries demonstrates the necessity of expanding 'water management' beyond the traditional focus on surface water and groundwater to include aspects of land management (related to atmospheric water, precipitation and soil moisture) and climate change governance (related to changes in frozen water and in water availability). In all cases, the degree to which the planetary boundaries are adopted by stakeholders will depend on socio-economic considerations, specifically the degree to which the perceived economic, social, and/or political benefits outweigh the perceived costs.

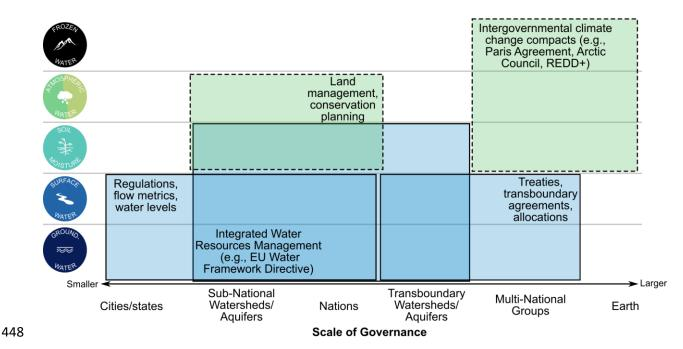


Figure 4. Examples of water management and governance approaches at different spatial scales targeting each store of water. Blue boxes are water management approaches and green dashed boxes are management approaches which are not designed specifically for water but are likely to have a strong effect on that water store.

#### 4.1 Watershed or aquifer management (single jurisdiction or transboundary)

At the watershed or aquifer scale, existing management approaches often identify critical threshold(s) of streamflow, aquifer or reservoir water levels, or some other metric describing stores or fluxes of water. When watersheds or aquifers cross administrative boundaries, relevant metrics include water allocations to different stakeholders. These metrics often balance socio-economic and biophysical considerations - for instance, how much water is necessary to support irrigated agriculture in the watershed while preserving sufficient in-stream flows for aquatic ecosystems. Integrated water resources management (IWRM) is a watershed-focused water management framework. Several core principles underlying IWRM and the planetary boundaries overlap: both frameworks treat different stores of water as inherently interconnected and include land surface processes in the scope of water management (Badham et al., 2019). Since IWRM is designed to be applied at the watershed scale, the water planetary boundary provides a complementary framework for considering water flows that cross watershed boundaries through pathways including:

(i) water use in the production of goods and services , i.e. through virtual water trade (Dalin et al., 2017, Marston et al., 2015, Zhang et al., 2020) or foreign direct investment;

468 (ii) flow through the atmosphere, i.e. moisture recycling (Wang-Erlandsson et al., 2018, Keys et al., 469 2012, 2014, 2016), surface, i.e. transboundary rivers (Munia et al., 2016, Earle, 2013), or 470 subsurface, i.e. regional groundwater flow (Ameli et al., 2018; Krakauer et al., 2014; Maxwell & 471 Condon, 2016); 472 (iii) (iii) through physical infrastructure, i.e. interbasin water transfers (Garrick et al., 2019; McDonald 473 et al., 2014); and (iv) 474 (iv) altered land-atmosphere-ocean interactions, i.e. local groundwater depletion leading to global 475 sea level rise (Döll et al., 2014; Wada et al., 2010). 476 In particular, recent studies have shown strong regional-scale connections across typical political and 477 hydrological boundaries through atmospheric moisture flows. Globally, 57% of terrestrial evaporation 478 eventually falls as precipitation over land, with substantial local and regional-scale variability (Van der 479 Ent et al., 2010). For example, the majority of summer precipitation in some European watersheds is 480 sourced from evaporation in other watersheds (Keune & Miralles, 2019), and Brazil supplies 13% to 32% 481 of precipitation to other South American countries (Keys et al., 2017). These cross-boundary 482 evaporation-driven fluxes indicate a need for integrating existing (blue) water management with 483 domains typically thought of as land or climate governance, for example via land use planning and thus 484 managing green water fluxes, within the planetary boundary framework (Figure 4; Keys et al., 2019b). 485 The European Water Framework Directive (WFD) illustrates how the water planetary boundary 486 framework may complement existing watershed-scale water management. The WFD aims to reach and 487 maintain "good" ecological and chemical status at the watershed scale, defined relative to natural 488 conditions (Kallis & Butler, 2001). However, the WFD does not establish or define any boundaries, nor 489 does it situate this status relative to potential broader scale feedbacks with Earth System processes 490 (Bishop et al., 2009). Thus, the water planetary boundary framework complements the WFD in two 491 primary ways. First, the fair shares approach to downscaling the water planetary sub-boundaries 492 provides a tool for assessing whether management actions in Europe are sufficient to maintain water 493 stocks and flows and good ecological conditions from an Earth System perspective, especially through 494 quantifying externalized environmental impacts via consumption-based methods. Second, the local safe 495 operating space approach provides a tool to set locally relevant boundaries within the context of the 496 WFD, which is particularly needed for heavily modified or artificial water features and to prioritize 497 outcomes based on the local social-ecological system. As of 2015, 47% of the European waters had not 498 reached good ecological status, so it can be argued that the Directive has fallen short in delivering

coherent and sustainable water management in Europe, reflecting the significant challenges for regional to global cooperation in water management (Voulvoulis et al., 2017). In sum, the water planetary boundary framework provides opportunities to better contextualize the WFD at local and Earth System scales.

#### 4.2 Political jurisdictions (state/province, national, multi-national)

499

500

501

502

503

504

505

506

507

508

509

510

511

512

513

514

515

516

517

518

519

520

521

522

523

524

525

526

527

528

Political jurisdictions use a number of policies, regulations, and incentives to govern water, which are applied at numerous and often overlapping spatial scales (Wardropper et al., 2015). States/provinces, cities, or other jurisdictions may supplement national water-related policies at sub-national scales. Multiple nations can be bound together through political and trade agreements, including political units such as the European Union and African Union; trade agreements such as North American Agreement on Environmental Cooperation and the ASEAN Free Trade Area; and intergovernmental organizations such as the United Nations. Chapron et al. (2017) argue the need for "legal boundaries" which translate the biophysical planetary boundaries into limits on human activities, designed and enforced to prevent transgression of planetary boundaries or to scale down the human pressures on boundaries that are already exceeded. At the scale of an individual political unit such as a nation, the planetary boundaries framework would provide a basis for considering the effects on stocks, flows, and processes of water external to the unit's borders, which activities within the unit may impact. Transboundary water management frameworks have been developed for some water sources (Eckstein, 2011; Puri & Aureli, 2005). However, these are unequally distributed globally and focus primarily on surface water watersheds and, to a lesser degree, aquifers (McCracken & Meyer, 2018). To our knowledge, no existing water management agreements address atmospheric water flows across watershed boundaries (Keune et al., 2019; Keys et al., 2017) even though land use change or human water use can alter precipitation remotely (Keune et al., 2018; Wang-Erlandsson et al., 2018; Zipper et al., 2019a). These transboundary atmospheric water flows indicate a need to expand the scope of water management beyond watershed and national scale and beyond blue water to include green and frozen water (see Section 4.1; Creed et al., 2019). Political jurisdictions are inherently limited in their ability to regulate outside their physical boundaries. The fair shares approach to planetary boundary downscaling is a tool that can be consistently applied in multiple locations, which can improve the equity and fairness of international agreements. A consistent

quantification approach will aid in the adoption of local operational goals which are compatible with

Earth System function, as there is increased likelihood of compliance among parties of agreements when the agreement is perceived as equitable and fair (Franck, 1988, Yihdego & Rieu-Clarke, 2016). Intergovernmental organizations such as the World Trade Organization may facilitate the consideration of such cross-border impacts. Additionally, this provides an approach to design agreements that address sustainability targets beyond their local geographic context, such as downwind and transboundary effects on water systems. One example of how the water planetary boundary may contribute to water management beyond the national scale is provided by Häyhä et al. (2018). Taking a fair shares approach to downscaling, Häyhä et al. find that a consumption-based approach to water use (e.g., water footprints) is essential to accurately calculate the European Union's total impact on water systems, because >40% of water use caused by EU consumption of goods and services takes place outside its borders, mainly through agricultural imports. By systematically applying the same method across all countries in the EU, the authors are able to provide a consistent framework for inter-regional comparisons. Additionally, Häyhä 542 et al. conclude that the primary benefit of the planetary boundary framework relative to existing management approaches is the focus on interconnections between the water planetary boundary and

529

530

531

532

533

534

535

536

537

538

539

540

541

543

544

545

546

547

548

549

550

551

552

553

554

555

556

557

558

### 4.3 Commercial organizations (corporations, industries, financial institutions)

other Earth System processes such as land system change and biogeochemical flows.

The water planetary boundary can also be used to guide decision-making of commercial organizations. It may benefit a private sector stakeholder by providing traceable metrics for demonstrating a commitment to global sustainability, and also assessing risk exposure along the value chain. Since the UN 2030 Agenda and Paris Agreement explicitly include the private sector as actors, there is a growing demand for the development of science-based sustainability targets for commercial organizations, which consider negative impacts on environmental and hydrological resources and societal spillover effects. Clift et al. (2017) discuss the challenges and opportunities for businesses to use the planetary boundaries in their decision-making strategies. In particular, they note that the planetary boundary framework may provide a consistent approach to compare performance among different regions or companies using the fair shares approach outlined above (Table 2). Effective use of the planetary boundaries can inform business decision-making by highlighting the interdependence between economic activity and global sustainability. As long as full lifecycle impacts on

water resources are accounted for, as described in Section 2, a corporation's fair share of the water

planetary boundary could provide a globally consistent way to assess the water sustainability of a product or company, similar to a 'fair trade' or 'ocean-wise' product branding. Since commercial organizations do not have physical borders (unlike watersheds/aquifers or political jurisdictions discussed previously), they may be more capable of effecting change in multiple jurisdictions via improved water sustainability actions. Additionally, corporations can use the water planetary boundary framework to identify risks to water along their global supply chain (CISL, 2019). A relatively small number of transnational corporations, deemed 'keystone actors' as an analogy to the ecological concept of keystone species, have a disproportionate influence over some Earth System functions including marine ecosystems (Österblom et al., 2015), deforestation in boreal forests and the Amazon (Galaz et al., 2018), and more (Folke et al., 2019). Identifying and working with keystone actors provides one mechanism to significantly improve environmental outcomes, and such science-business partnerships are currently emerging for global fisheries management (Österblom et al., 2017). Water risks and valuation frameworks have evolved from seeing water as a procurement cost, to understanding how water places assets and revenue at risk, to gaining an awareness of how water presents a strategic opportunity for value creation (Morgan et al. 2019). Existing frameworks such as the Alliance for Water Stewardship's International Water Stewardship Standard (AWS Standard) provide support for understanding sustainable water management within a catchment context, but do not link to planetary boundaries and the interdependence between economic activity and global sustainability. Several companies are exploring ways to implement the planetary boundary framework, indicating the potential economic benefits of this framework from a commercial perspective. L'Oréal, the multinational beauty company also include measures of freshwater ecotoxicity as well as water resource depletion (Vargas-Gonzalez et al., 2019). Houdini, the outdoor clothing company, now includes a planetary boundaries assessment in its sustainability reporting (Haeggman et al., 2018). Alpro, the plantbased foods company, has piloted the use of the planetary boundaries framework to set science-based targets for nature and translate corporate activities into environmental impacts (Gladek et al., 2019). They propose accounting for blue and green water use at the basin scale (Gillespy et al., 2017). The Kering fashion company has partnered with the University of Cambridge Institute for Sustainability Leadership to identify how businesses can best use the planetary boundary framework for assessing corporate sustainability (CISL, 2019). This report highlights the differences between 'downscaling' (i.e., fair shares) and 'upscaling' (i.e., local safe operating space approaches). CISL suggests that businesses should explore the opportunities of using the local safe operating space approach to guide corporate practices. Rather than trying to assess what is left to exploit, as might happen by comparing conditions

559

560

561

562

563

564

565

566

567

568

569

570

571

572

573

574

575

576

577

578

579

580

581

582

583

584

585

586

587

588

589

to the global safe operating space under the fair shares approach, the focus should shift to actions needed to maintain and/or restore local environmental functioning in affected areas that would be identified using the local safe operating space approach. This is particularly important for globally heterogeneous boundaries like water because it considers hydrological impacts along the whole value chain, beyond the immediate local context.

# Box 1. Local-global connections in the Cienaga Grande de Santa Marta Wetland

### Complex, Colombia

591

592

593

594

595

596

597

598

599

600

601

602

603

604

605 606

607

608

609

610

611

612

613

614

615

616

617

618

619

620

To demonstrate how the water planetary boundary framework may complement existing water management approaches, we present a case study of the Cienaga Grande de Santa Marta wetland complex in Colombia. This mangrove-dominated system is susceptible to changes in salinity (Figure 5; Cardona & Botero, 1998; Elster et al., 1999), which is driven by the balance of freshwater inputs from precipitation and rivers, saltwater inputs from the ocean, and concentration of salinity via evapotranspiration within the wetland. Human activity has disrupted exchange between the rivers, ocean, and lagoon. Road construction in the 1950s cut off most surface water and groundwater exchange between the ocean and the wetland. In the 1970s and 1980s road and berm construction along the Magdalena River decreased freshwater inflows, leading to an increase in water salinity. Concurrently, irrigation and changes in land cover upstream led to a decrease in freshwater inputs and an increase in sediment loading to the wetland (Jaramillo et al., 2018a, 2018b; Perdomo et al., 1998; Rodríguez-Rodríguez, 2015). Beginning in the 1990s, the Colombian government developed a long-term environmental management plan for the Cienaga wetlands (Botero & Salzwedel, 1999; Vilardy et al., 2011), focused on restoring hydrological and ecological conditions by mangrove reforestation and dredging to increase freshwater inflows (Figure 5). Mangrove cover has increased since the mid-1990s (Jaramillo et al., 2018a), but recovery is slower than expected (Röderstein et al., 2014). The planetary boundaries framework helps identify multiple feedback mechanisms occurring at nested spatial scales which define the local safe operating space of the Cienaga wetlands (Figure 5). The primary goal of local management in the Cienaga wetlands is protecting the mangrove ecosystem. For the local safe operating space approach, biosphere integrity (response variable) depends on keeping water salinity (control variable) within a narrow optimal range (Figure 5, top row). Three hydrological mechanisms occurring at three different spatial scales influence salinity and thereby bound the local safe operating space. At the local scale, freshwater inflows to the wetlands are influenced by upstream

blue water withdrawals for intensive agriculture (Botero & Salzwedel, 1999; Vilardy et al., 2011). At the regional scale, the amount of incoming precipitation to the Cienaga wetland is influenced by oceanatmosphere cycles such as ENSO (Blanco et al., 2006; Hoyos et al., 2019; Restrepo et al., 2014) and also by terrestrial moisture recycling from the wetland's precipitationshed which has areas of high deforestation (Keys et al., 2016; Zemp et al., 2014). At the global scale, sea level rise linked to ice-sheet melt and climate change increases ocean-wetland exchange. However, attention to the global scale alone could lead to a perverse incentive to allow increases in sea levels to improve wetland biosphere integrity, since sea salinity (~35 ppm) is lower than the current hypersaline conditions causing mangrove mortality (>100 ppm). These hydrological processes are additionally modified and affected by ongoing environmental change in the Cienega wetlands, for instance upstream erosion and sedimentation associated with land use change reducing the hydrological connectivity between the river and the wetland (Botero & Salzwedel, 1999; Jaramillo et al., 2018b). Applying the fair shares approach would apportion the water planetary sub-boundaries to the Cienaga wetlands. Using the sub-boundaries tentatively proposed by Gleeson et al. (2019a, 2019b), we see a mixture of relationships between the local safe operating space and fair shares approaches. The surface water and groundwater sub-boundaries have different control variables. For the fair shares approach, the control variables primarily focus on in-stream conditions (environmental flows and low flow thresholds), while in the local safe operating space approach the control variable is concerned with net inflows into the wetland lagoon which is a function of blue water use. The soil moisture sub-boundary is only relevant in the fair shares approach because local net primary productivity is not strongly dependent on soil moisture since the mangrove wetlands are frequently inundated. The atmospheric water sub-boundaries also have different control variables in the two approaches: the fair shares approach uses changes in evaporation and precipitation change as control variables, and the local safe operating space approach uses deforestation in the precipitationshed of the contributing watershed. Finally, the frozen water sub-boundary has the same control variable (global ice volume) for both the fair shares and local safe operating space approaches, but the local safe operating space creates a perverse incentive for rising sea levels due to the historic construction of a coastal road. This mismatch indicates that the local safe operating space approach for frozen water is inconsistent with global water sustainability (Figure 3), and thus only the fair shares approach would be used for defining the safe operating space for frozen water in the Cienaga.

621

622

623

624625

626

627

628

629

630

631

632

633

634

635

636

637

638

639

640

641642

643

644

645

646

647

648

649

Combined, this analysis reveals several insights unaccounted for in current management efforts. First, the local safe operating space approach in particular can be used as a tool for setting limits to modification and targets for restoration of the local water system. Second, all aspects of the water cycle are important to the restoration of the Cienaga wetlands, though management focuses primarily on surface water and, to a lesser degree, groundwater (Vilardy et al., 2011). Third, accounting for atmospheric water and frozen water requires a broad and cross-scale perspective that addresses drivers and risks at the local, regional, and global scales (Keys et al., 2019a). In summary, the water planetary boundary framework discussed here provides additional useful insight into actions at multiple spatial scales from local to global which can help sustain the Cienaga wetlands. These nested spatial scales of Earth System processes and feedbacks among management and other factors indicate that collaborative, multi-scale governance approaches will be necessary to halt or reverse the degradation of the Ciénaga wetlands.

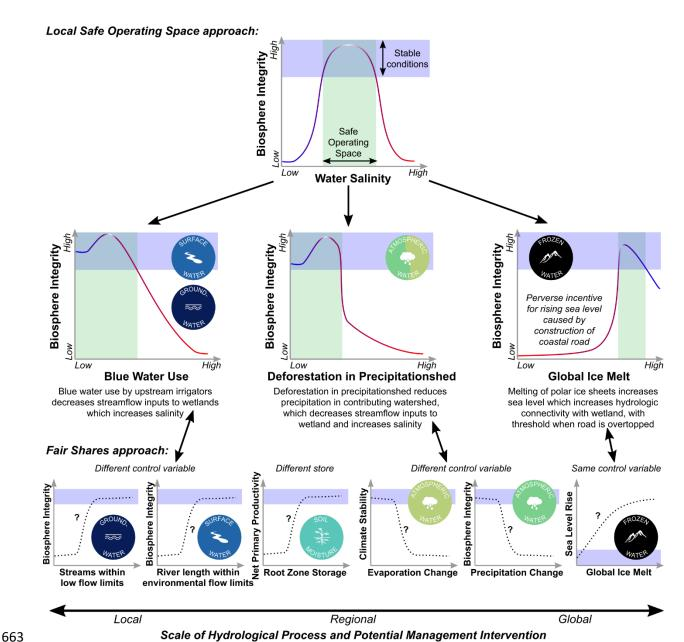


Figure 5. Qualitative definition of local safe operating space for Cienaga wetlands including underlying Earth System processes at local, regional, and global scales (top section) and the suggested control and response variables for the fair shares approach (bottom section). The lines on the local safe operating space plots show hypothesized relationships based on feedbacks described below plots, and the lines on the fair shares plots are placeholders since global relationships necessarily for downscaling are not yet known.

current water management and governance approaches 671 672 While the planetary boundaries framework is recognized to have value in policy integration and 673 coherence, the studies we cite have generally remained as points for science-policy discussion rather 674 than actual policy shifts. Here, we highlight three research priorities that will enable better integration 675 of planetary boundaries framework with existing water management and governance approaches. 676 First, the planetary boundaries framework can be regarded as a snapshot of a complex adaptive system. 677 To integrate the planetary boundary framework with water management and governance, it is essential 678 to consider not just the current value of the water sub-boundaries, but also their temporal dynamics 679 and the current values, trajectories and potential systemic changes of the other boundaries, over the 680 course of a policy-relevant timeframe. In addition, changes in planetary boundaries are likely to have 681 knock-on effects on socio-economic dynamics, with potential feedbacks influencing the water sub-682 boundaries (Crépin et al., 2017). Each of the planetary boundaries is defined in terms of Holocene-like 683 conditions, which means that the control variables reflect the predominant interconnections and 684 feedbacks of the Holocene Earth System - but these properties are changing in the Anthropocene, in 685 particular because socio-economic feedbacks play an increasing role in the trajectory of the Earth 686 system (Waters et al., 2018). Policies based on water planetary boundary quantification should 687 investigate not just the current status of a control variable, but also its trajectory and relationship to the 688 temporal dynamics of other ecological and socio-economic components (Dearing et al., 2014). 689 Integrating the planetary boundaries into management frameworks will drive the creation and adoption 690 of new data analytics and modelling tools that can better handle the complex behavior of water in the 691 Earth system, where it plays multiple physical, ecological and biogeochemical roles (Chang et al., 2018; 692 Fan et al., 2019; Milly et al., 2014; Sippel et al., 2015). 693 Second, accounting for scientific uncertainty is a longstanding challenge for water management 694 (Badham et al., 2019; Merz et al., 2015; Poff et al., 2016; Varela-Ortega et al., 2011; Wei et al., 2011). 695 Given the complexities inherent in Earth System dynamics, numerous aleatoric and epistemic 696 uncertainties are embedded in the planetary boundaries framework. These will need to be estimated 697 and communicated to policymakers and others (Westerberg et al., 2017) including: (i) uncertainty 698 regarding the complex and nonlinear feedbacks in the Earth System (Steffen et al., 2018); (ii) uncertainty 699 regarding the relationship between the control and response variables at both local and global scales;

5. Further development of the water planetary boundary forward to complement

700 (iii) uncertainty inherent in both observational data and models used to quantify the current value of the 701 control variable (Long et al., 2014; Sperna Weiland et al., 2015); (iv) uncertainty in the approaches for 702 aggregating/disaggregating control variables and allocating the safe operating space globally (Mace et al., 2014); (v) uncertainty in the harmonization process of the two approaches here discussed; etc. These 703 704 uncertainties will most directly manifest in the definition of stable and unstable conditions for the 705 response variable and integrating uncertainty into water management and governance, particularly 706 aleatoric uncertainty which is inherently unpredictable (Poff et al., 2016). The precautionary principle 707 suggests that, as uncertainty increases, so should the setback from the estimated threshold value, 708 particularly given the large impacts of crossing these thresholds (Crépin & Folke, 2015; Margolis & 709 Nævdal, 2008) and the presence of substantial time-lags (Crépin & Nævdal, 2019). 710 Third, the scientific community needs to work closely with policy and decision makers to transparently 711 identify pathways that can meet existing local water management constraints while satisfying the Earth 712 System sustainability defined by the water planetary boundary, and indicate how performance on a 713 harmonized approach will be evaluated. This will require international commitment to transdisciplinary 714 fundamental and solutions-oriented research, for example through existing science-to-policy 715 approaches and boundary organizations such as Future Earth (Suni et al., 2016). If we adopt the mindset 716 that the planetary boundaries are guardrails defining a 'corridor' which can be navigated through 717 multiple socio-political pathways (Biermann, 2012; Qiu et al., 2018a), changes to other planetary 718 boundaries (e.g., land system change) may alter the effective size and shape of the hydrological corridor bounded by the water sub-boundaries due to feedbacks between the water cycle and other 720 components of the Earth System. As scientific understanding increases about these interactions and 721 other changes in interrelated aspects of the Earth System, care needs to be taken to ensure that this shifting information baseline informs adaptive policy making rather than confounds it (Galaz et al., 722 723 2012a). This further highlights the need for iterative approaches, such as adaptive management, that 724 provide the opportunity to regularly update management strategies and targets (Gleeson et al., 2012; 725 Pahl-Wostl, 2007, 2008). In addition to its benefits, the planetary boundaries perspective may highlight 726 new governance needs at both local and global scales (Biermann, 2012; Galaz et al., 2012b, 2012a), for 727 instance fundamental incompatibilities between existing economic and environmental treaties 728 (Biermann et al., 2012). But many of the integrated assessment models currently used for resource use 729 assessments are essentially "black box" tools, where assumptions about human behavior, social 730 structures, and economic priorities are invisible to the user. From an evaluation perspective, as more 731 societal actors become engaged in water management, care needs to be taken to avoid 'greenwashing' -

creating the perception of water-friendly practices without having tangible impacts on the control variable of interest. The harmonization of fair shares and local safe operating space approaches can help avoid greenwashing by providing ways to evaluate local management based on quantified changes in the value of a control variable, rather than practices intended or believed to have a positive benefit.

#### 6. Conclusions

732

733

734

735

736

737

738

739

740

741

742

743

744

745

746

747

748

749

750

751

752

753

754

755

756

757

The planetary boundaries are a useful framework for defining the global safe operating space for humanity. However, the use of the planetary boundary for water management and governance at subglobal scales encounters major challenges in reconciling the global-scale definition of the planetary boundary with the sub-global scales in which water decisions are made. Previous work to translate the water planetary boundary to local contexts has primarily adopted either a fair shares approach or a local safe operating space approach. The fair shares approach calculates the maximum allowable local contribution to the global planetary boundary and quantifies the global responsibility (contribution) of the local water use while the local safe operating space approach uses the principles of the planetary boundary framework to define locally-relevant boundaries. We present a harmonized approach to local use of the water planetary boundary which combines the advantages of the fair shares approach (Earth System relevance and global responsibility) and the local safe operating space approach (local relevance). This approach can be used in both socially-defined contexts (cities, nations, companies, industries) and physically-defined contexts (watersheds, aguifers, continents). Using these harmonized water sub-boundaries will ensure that actions in a local context are contributing to water sustainability at all scales from local to global. Integrating the water planetary boundary with existing water management and governance approaches provides a framework to incorporate effects on water systems beyond the local, national, or watershed context; integrates socioeconomic and ethical considerations with biophysical constraints; and provides a consistent approach for inter-regional comparisons and quantification of the impact of water management solutions. Furthermore, the water planetary boundary further highlights the need for adaptive water management approaches that can respond to complex, nonlinear changes in Earth System processes.

# Acknowledgments

759	SCZ and LWE were funded by the Swedish Research Council Formas (Project 2018-02345, Ripples of
760	Resilience). LWE, IF, SEC, and DG were also funded by the European Research Council (Project ERC-2016-
761	ADG 743080, Earth Resilience in the Anthropocene). FJ was funded by the Swedish Research Council
762	(VR, project 2015-06503) and the Swedish Research Council for Environment, Agricultural Sciences and
763	Spatial Planning FORMAS (942-2015-740). MP was funded by Research Area 7 of The Bolin Centre for
764	Climate Research.

# 766 Tables

767 768 Table 1. Proposed water planetary sub-boundaries from Gleeson et al. (2019a, 2019b) which correspond to water stores and functions. Note that control variables are not defined.

Water Store	Core function of this water store in Earth System	Possible response variable(s)	Possible control variable(s)	Cross-scale interaction not considered in traditional water management approaches
Atmospheric water	Hydroclimatic regulation	Climate pattern stability or land-atmosphere coupling	Land area with evaporation change	Changes in precipitation due to upwind changes in land use or irrigation (Keys et al., 2017)
	Hydroecological regulation	Terrestrial biosphere integrity	Land area with precipitation change	
Soil moisture	Hydroclimatic regulation	Carbon uptake or net primary productivity	Global root zone storage capacity	Trade-offs between global CO <sub>2</sub> budget and local water availability (Heck et al., 2018b)
Surface water	Hydroecological regulation	Aquatic biosphere integrity	Watersheds or total river length within environmental flow limits	Importance of local aquatic systems to global biodiversity pool (Mace et al., 2014)
Groundwater	Storage	Terrestrial or aquatic biosphere integrity	Watersheds with sufficient low flows	Groundwater coupling with global climate system (Cuthbert et al., 2019)
Frozen water	Storage	Sea level rise	Volume of ice melt	Local responsibility for global sea level rise (Hardy & Nuse, 2016) and knock-on impacts on other planetary boundaries (Crépin et al., 2017)

# Table 2. Methods by which the water planetary boundary complements typical water management approaches in different contexts.

Context	Typical Management Approaches or Metrics	Value added by fair shares approach	Value added by local safe operating space approach
Watershed or aquifer management (single jurisdiction or transboundary)	Flow metrics, groundwater levels, allocations, IWRM	<ul> <li>Integrating water with other Earth System functions, socio-economic, and ethical considerations</li> <li>Account for impacts outside the local context (global citizenship).</li> </ul>	<ul> <li>Integrating water with other Earth System functions, socio-economic, and ethical considerations</li> <li>Considering water fluxes beyond traditional water system boundaries</li> </ul>
Political jurisdiction (state, national, multi-national)	Water policy and regulations, trade agreements, treaties	<ul> <li>Integrating water with other Earth System functions, socio-economic, and ethical considerations</li> <li>Account for impacts outside the local context (global citizenship).</li> <li>Provides consistency for comparing different countries or members</li> </ul>	<ul> <li>Integrating water with other Earth System functions, socio-economic, and ethical considerations</li> <li>Considering water fluxes beyond jurisdiction boundaries</li> </ul>
Commercial organization (corporation, industry)	Life cycle analysis, industry standards, water footprinting	Demonstrate commitment to global sustainability     Provides consistency for comparing different companies or regions	Evaluate resilience of supply chain

# Table S1. Previous use of the planetary boundaries in local contexts. Shaded rows indicate studies which did not define a water boundary.

Study	Context	Approach (all planetary boundaries)	Details related to water planetary boundary
Nykvist et al. (2013)	National (Sweden)	Fair shares: compare Sweden's performance to Rockström et al. (2009) boundaries using per-capita downscaling	Control variable: Consumptive blue water use Response variable: Not stated Details: Argue that fair shares approach not relevant for water since it does not account for regional variation in water availability
Cole et al. (2014)	National (South Africa)	Local safe operating space: develop local indicators and boundaries based on primary environmental concerns in South Africa	Control variable: Consumptive blue water use  Response variable: Biosphere integrity (implicitly by defining boundary based on local environmental flow needs)  Details: Quantified surface water availability after accounting for environmental flow needs, added estimated safe groundwater yield
Dearing et al. (2014)	Sub-national (two regions within China)	Local safe operating space: develop local control and response variables based on time-series data for primary environmental concerns	Water boundary was not defined - primary regional issues are water quality, air quality, and sedimentation.

Hoff et al. (2014)	National (all nations within European Union)	Fair shares: compare national performance to Rockström et al. (2009) boundaries using per-capita downscaling	Control variable: Consumptive blue water use Response variable: Not stated  Details: Acknowledges limited utility of per capita downscaling, suggest future work should use context-specific factors such as environmental flows and also green water
Dao et al. (2015)	National (Switzerland)	Fair shares: compare national performance to Rockström et al. (2009) boundaries using per-capita downscaling with consideration of past and future generations	Water boundary was not defined - authors argue that only regional limits exist and global threshold not relevant.
Kahiluoto et al. (2015)	National (Finland and Ethiopia)	Local safe operating space: estimated local biochemical flows boundary based on historical data  Fair shares: per-capita downscaling of Carpenter & Bennett (2011) and Steffen et al. (2015) boundaries	Water boundary was not studied.
Sandin et al. (2015)	Industry (clothing in Sweden)	Fair shares: compare industry performance to Rockström et al. (2009) boundary using four ethical approaches	Control variable: Consumptive blue water use  Response variable: Not stated  Details: Compared four different ethical approaches to apportioning impacts. Note that framework could be adopted for regional, context-specific analysis.
Fanning & O'Neill (2016)	National (Canada and Spain) and sub-national (Nova Scotia and Andalusia)	Local safe operating space: calculate carbon, nutrient, water, and land footprint relative to local thresholds	Control variable: Consumptive blue water use  Response variable: Biosphere integrity, implicitly by defining boundary based on local environmental flow needs following Steffen et al. (2015).  Details: Use threshold of blue water consumption exceeding blue water availability for >3 months annually
Teah et al. (2016)	Sub-national (Middle reaches of Heihe River, China)	Local safe operating space: develop local indicators and boundaries based on primary environmental concerns in South Africa	Control variable: Consumptive blue water use Response variable: Not stated  Details: Separately calculated low-risk and high-risk boundaries.
Brejnrod et al.	Individual building	Fair shares: calculate performance of a single building relative to the	Control variable: Consumptive blue water use

(2017)	(comparison of two types of houses)	per-capita carrying capacity	Response variable: Not stated  Details: Primary water savings could be obtained by reducing living area per person.
Wolff et al. (2017)	Company (mass- market retailer)	Fair shares: Assess only one step in supply chain (agricultural production for food portfolio); full assessment of entire supply chain not feasible.	Water boundary was not defined - case study focused on biodiversity only.
Häyhä et al. (2018)	National (all nations within European Union)	Fair shares: compare per-capita and consumption-based downscaling of Rockström et al. (2009) boundaries	Control variable: Consumptive blue water use Response variable: Not stated Details: Suggest future work constrain freshwater use based on regional environmental flow limits
O'Neill et al. (2018)	National (all nations)	Fair shares: compare national performance to Rockström et al. (2009) boundaries using per-capita downscaling	Control variable: Consumptive blue water use  Response variable: Not stated  Details: Acknowledge limitations of per-capita downscaling
Ryberg et al. (2018)	Industry (laundry washing within European Union)	Fair shares: compare national performance to Rockström et al. (2009) boundaries using four downscaling approaches	Control variable: Consumptive blue water use Response variable: Not stated  Details: Downscaling approaches based on economic indicators (consumption expenditure and gross value added). Choice of downscaling approach significantly affected results.

#### References

- AghaKouchak, A., Norouzi, H., Madani, K., Mirchi, A., Azarderakhsh, M., Nazemi, A., ... Hasanzadeh, E. (2015). Aral Sea syndrome desiccates Lake Urmia: Call for action. *Journal of Great Lakes Research*, *41*(1), 307–311. https://doi.org/10.1016/j.jglr.2014.12.007
- Althor, G., Watson, J. E. M., & Fuller, R. A. (2016). Global mismatch between greenhouse gas emissions and the burden of climate change. *Scientific Reports*, *6*, 20281. https://doi.org/10.1038/srep20281
  - Ameli, A. A., Gabrielli, C., Morgenstern, U., & McDonnell, J. J. (2018). Groundwater Subsidy From Headwaters to Their Parent Water Watershed: A Combined Field-Modeling Approach. *Water Resources Research*, *54*(7), 5110–5125. https://doi.org/10.1029/2017WR022356
- Anache, J. A. A., Wendland, E., Rosalem, L. M. P., Youlton, C., & Oliveira, P. T. S. (2019). Hydrological trade-offs due to different land covers and land uses in the Brazilian Cerrado. *Hydrology and Earth System Sciences*, 23(3), 1263–1279. https://doi.org/10.5194/hess-23-1263-2019
  - Badham, J., Elsawah, S., Guillaume, J. H. A., Hamilton, S. H., Hunt, R. J., Jakeman, A. J., ... Bammer, G. (2019).

    Effective modeling for Integrated Water Resource Management: A guide to contextual practices by phases and steps and future opportunities. *Environmental Modelling & Software*, 116, 40–56.

    https://doi.org/10.1016/j.envsoft.2019.02.013
  - Barlow, P. M., & Leake, S. A. (2012). Streamflow depletion by wells--Understanding and managing the effects of groundwater pumping on streamflow (No. Circular 1376). Reston VA: U.S. Geological Survey.
  - Bauch, C. T., Sigdel, R., Pharaon, J., & Anand, M. (2016). Early warning signals of regime shifts in coupled human–environment systems. Proceedings of the National Academy of Sciences, 201604978. https://doi.org/10.1073/pnas.1604978113
  - Biemans, H., Siderius, C., Lutz, A. F., Nepal, S., Ahmad, B., Hassan, T., ... Immerzeel, W. W. (2019). Importance of snow and glacier meltwater for agriculture on the Indo-Gangetic Plain. *Nature Sustainability*, *2*(7), 594. https://doi.org/10.1038/s41893-019-0305-3
  - Biermann, F. (2012). Planetary boundaries and earth system governance: Exploring the links. *Ecological Economics*, 81, 4–9. https://doi.org/10.1016/j.ecolecon.2012.02.016
  - Biermann, F., Abbott, K., Andresen, S., Bäckstrand, K., Bernstein, S., Betsill, M. M., ... Zondervan, R. (2012).

    Transforming governance and institutions for global sustainability: key insights from the Earth System Governance Project. *Current Opinion in Environmental Sustainability*, 4(1), 51–60.

    https://doi.org/10.1016/j.cosust.2012.01.014
  - Bishop, K., Beven, K., Destouni, G., Abrahamsson, K., Andersson, L., Johnson, R. K., ... Hjerdt, N. (2009). Nature as the "Natural" Goal for Water Management: A Conversation. *AMBIO: A Journal of the Human Environment*, 38(4), 209–214. https://doi.org/10.1579/0044-7447-38.4.209
  - Blanco, J. A., Viloria, E. A., & Narváez B., J. C. (2006). ENSO and salinity changes in the Ciénaga Grande de Santa Marta coastal lagoon system, Colombian Caribbean. *Estuarine, Coastal and Shelf Science*, *66*(1), 157–167. https://doi.org/10.1016/j.ecss.2005.08.001
  - Blöschl, G., & Sivapalan, M. (1995). Scale issues in hydrological modelling: A review. *Hydrological Processes*, *9*(3–4), 251–290. https://doi.org/10.1002/hyp.3360090305
  - Blöschl, G., Bierkens, M. F. P., Chambel, A., Cudennec, C., Destouni, G., Fiori, A., ... Zhang, Y. (2019). Twenty-three unsolved problems in hydrology (UPH) a community perspective. *Hydrological Sciences Journal*, *64*(10), 1141–1158. https://doi.org/10.1080/02626667.2019.1620507
  - Booth, E. G., Zipper, S. C., Loheide, S. P., & Kucharik, C. J. (2016). Is groundwater recharge always serving us well? Water supply provisioning, crop production, and flood attenuation in conflict in Wisconsin, USA. *Ecosystem Services*, 21, Part A, 153–165. https://doi.org/10.1016/j.ecoser.2016.08.007
  - Botero, L., & Salzwedel, H. (1999). Rehabilitation of the Cienaga Grande de Santa Marta, a mangrove-estuarine system in the Caribbean coast of Colombia. *Ocean & Coastal Management*, 42(2–4), 243–256. https://doi.org/10.1016/S0964-5691(98)00056-8
  - Brejnrod, K. N., Kalbar, P., Petersen, S., & Birkved, M. (2017). The absolute environmental performance of buildings. *Building and Environment*, *119*, 87–98. https://doi.org/10.1016/j.buildenv.2017.04.003
- Butler, J. J., Whittemore, D. O., Wilson, B. B., & Bohling, G. C. (2018). Sustainability of aquifers supporting irrigated agriculture: a case study of the High Plains aquifer in Kansas. *Water International*, *43*(6), 815–828.

```
828 https://doi.org/10.1080/02508060.2018.1515566
```

830

831

835

836

837

838

839

840

841

842

843

844

845

846

847

848

849

850

851

852

853

854

855

856

857

858

859

860

861

862

863

864

865

866

867

871

872

- Butz, C., Liechti, J., Bodin, J., & Cornell, S. E. (2018). Towards defining an environmental investment universe within planetary boundaries. *Sustainability Science*, *13*(4), 1031–1044. https://doi.org/10.1007/s11625-018-0574-1
- Cardona, P., & Botero, L. (1998). Soil characteristics and vegetation structure in a heavily deteriorated mangrove forest in the Caribbean Coast of Colombia. *Biotropica*, *30*(1), 24–34. https://doi.org/10.1111/j.1744-7429.1998.tb00366.x
  - Carpenter, S. R., & Bennett, E. M. (2011). Reconsideration of the planetary boundary for phosphorus. Environmental Research Letters, 6(1), 014009. https://doi.org/10.1088/1748-9326/6/1/014009
  - Cavender-Bares, J., Polasky, S., King, E., & Balvanera, P. (2015). A sustainability framework for assessing trade-offs in ecosystem services. *Ecology and Society*, *20*(1). https://doi.org/10.5751/ES-06917-200117
  - Chapagain, A., Hoekstra, A. Y., & Savenije, H. H. (2005). *Saving water through global trade* (Value of Water Research Report Series No. 17). Delft: UNESCO-IHE. Retrieved from https://waterfootprint.org/media/downloads/Report17 1.pdf
  - Chapron, G., Epstein, Y., Trouwborst, A., & López-Bao, J. V. (2017). Bolster legal boundaries to stay within planetary boundaries. *Nature Ecology & Evolution*, *1*, 0086. https://doi.org/10.1038/s41559-017-0086
  - CISL. (2019). Linking planetary boundaries to business: The first White Paper in Kering's series on Planetary Boundaries for Business. Cambridge, UK: University of Cambridge Institute for Sustainability Leadership.
  - Clift, R., Sim, S., King, H., Chenoweth, J. L., Christie, I., Clavreul, J., ... Murphy, R. (2017). The Challenges of Applying Planetary Boundaries as a Basis for Strategic Decision-Making in Companies with Global Supply Chains. Sustainability, 9(2), 279. https://doi.org/10.3390/su9020279
  - Cole, M. J., Bailey, R. M., & New, M. G. (2014). Tracking sustainable development with a national barometer for South Africa using a downscaled "safe and just space" framework. *Proceedings of the National Academy of Sciences*, 111(42), E4399–E4408. https://doi.org/10.1073/pnas.1400985111
  - Cook, B. I., Mankin, J. S., & Anchukaitis, K. J. (2018). Climate Change and Drought: From Past to Future. *Current Climate Change Reports*, 4(2), 164–179. https://doi.org/10.1007/s40641-018-0093-2
  - Creed, I. F., Jones, J. A., Archer, E., Claassen, M., Ellison, D., McNulty, S. G., ... Xu, J. (2019). Managing Forests for Both Downstream and Downwind Water. Frontiers in Forests and Global Change, 2. https://doi.org/10.3389/ffgc.2019.00064
  - Crépin, A.-S., & Folke, C. (2015). The economy, the biosphere and planetary boundaries: Towards biosphere economics. *International Review of Environmental and Resource Economics*, 8(1), 57–100.
  - Crépin, A.-S., & Nævdal, E. (2019). Inertia Risk: Improving Economic Models of Catastrophes. *The Scandinavian Journal of Economics*. https://doi.org/10.1111/sjoe.12381
  - Crépin, A.-S., Gren, Å., Engström, G., & Ospina, D. (2017). Operationalising a social—ecological system perspective on the Arctic Ocean. *Ambio*, 46(3), 475–485. https://doi.org/10.1007/s13280-017-0960-4
  - Cuthbert, M. O., Gleeson, T., Moosdorf, N., Befus, K. M., Schneider, A., Hartmann, J., & Lehner, B. (2019). Global patterns and dynamics of climate—groundwater interactions. *Nature Climate Change*, *9*(2), 137. https://doi.org/10.1038/s41558-018-0386-4
  - Dalin, C., Wada, Y., Kastner, T., & Puma, M. J. (2017). Groundwater depletion embedded in international food trade. *Nature*, *543*(7647), 700–704. https://doi.org/10.1038/nature21403
- Daniell, K. A., & Barreteau, O. (2014). Water governance across competing scales: Coupling land and water management. *Journal of Hydrology*, *519*, *Part C*, 2367–2380. https://doi.org/10.1016/j.jhydrol.2014.10.055
  - Dao, Q.-H., Peduzzi, P., Chatenoux, B., De Bono, A., Schwarzer, S., & Friot, D. (2015). *Environmental limits and Swiss footprints based on Planetary Boundaries*. Geneva: Swiss Federal Office for the Environment (FOEN).

    Retrieved from https://archive-ouverte.unige.ch/unige:74873
- DeAngelis, A., Dominguez, F., Fan, Y., Robock, A., Kustu, M. D., & Robinson, D. (2010). Evidence of enhanced precipitation due to irrigation over the Great Plains of the United States. *Journal of Geophysical Research:*Atmospheres, 115(D15), D15115. https://doi.org/10.1029/2010JD013892
- Dearing, J. A., Wang, R., Zhang, K., Dyke, J. G., Haberl, H., Hossain, Md. S., ... Poppy, G. M. (2014). Safe and just operating spaces for regional social-ecological systems. *Global Environmental Change*, *28*, 227–238. https://doi.org/10.1016/j.gloenvcha.2014.06.012
- Deng, X., Li, Z., & Gibson, J. (2016). A review on trade-off analysis of ecosystem services for sustainable land-use

- 881 management. *Journal of Geographical Sciences*, *26*(7), 953–968. https://doi.org/10.1007/s11442-016-882 1309-9
- Di Baldassarre, G., Sivapalan, M., Rusca, M., Cudennec, C., Garcia, M., Kreibich, H., ... Blöschl, G. (2019). Sociohydrology: Scientific Challenges in Addressing a Societal Grand Challenge. *Water Resources Research*. https://doi.org/10.1029/2018WR023901
  - D'Odorico, P., Carr, J., Dalin, C., Dell'Angelo, J., Konar, M., Laio, F., ... Tuninetti, M. (2019). Global virtual water trade and the hydrological cycle: patterns, drivers, and socio-environmental impacts. *Environmental Research Letters*, *14*(5), 053001. https://doi.org/10.1088/1748-9326/ab05f4
    - Döll, P., Mueller Schmied, H., Schuh, C., Portmann, F. T., & Eicker, A. (2014). Global-scale assessment of groundwater depletion and related groundwater abstractions: Combining hydrological modeling with information from well observations and GRACE satellites. *Water Resources Research*, 50(7), 5698–5720. https://doi.org/10.1002/2014WR015595
    - Eamus, D., Zolfaghar, S., Villalobos-Vega, R., Cleverly, J., & Huete, A. (2015). Groundwater-dependent ecosystems: recent insights from satellite and field-based studies. *Hydrology and Earth System Sciences*, *19*(10), 4229–4256. https://doi.org/10.5194/hess-19-4229-2015
    - Earle, A. (2013). Transboundary Water Management: Principles and Practice. Earthscan.

- Eckstein, G. E. (2011). Managing buried treasure across frontiers: the international Law of Transboundary Aquifers. *Water International*, *36*(5), 573–583. https://doi.org/10.1080/02508060.2011.598642
- Elster, C., Perdomo, L., & Schnetter, M. (1999). Impact of ecological factors on the regeneration of mangroves in the Cienaga Grande de Santa Marta, Colombia. *Hydrobiologia*, 413, 35–46. https://doi.org/10.1023/A:1003838809903
- Falkenmark, M., Wang-Erlandsson, L., & Rockström, J. (2019). Understanding of water resilience in the Anthropocene. *Journal of Hydrology X, 2,* 100009. https://doi.org/10.1016/j.hydroa.2018.100009
- Fanning, A. L., & O'Neill, D. W. (2016). Tracking resource use relative to planetary boundaries in a steady-state framework: A case study of Canada and Spain. *Ecological Indicators*, *69*, 836–849. https://doi.org/10.1016/j.ecolind.2016.04.034
- Foley, J. A., DeFries, R., Asner, G. P., Barford, C., Bonan, G., Carpenter, S. R., ... Snyder, P. K. (2005). Global Consequences of Land Use. *Science*, *309*(5734), 570–574. https://doi.org/10.1126/science.1111772
- Foley, J. A., Ramankutty, N., Brauman, K. A., Cassidy, E. S., Gerber, J. S., Johnston, M., ... Zaks, D. P. M. (2011). Solutions for a cultivated planet. *Nature*, 478(7369), 337–342. https://doi.org/10.1038/nature10452
- Folke, C., Österblom, H., Jouffray, J.-B., Lambin, E. F., Adger, W. N., Scheffer, M., ... Zeeuw, A. de. (2019).

  Transnational corporations and the challenge of biosphere stewardship. *Nature Ecology & Evolution*, 3(10), 1396–1403. https://doi.org/10.1038/s41559-019-0978-z
- Forstater, M., Nakhooda, S., & Watson, C. (2013). *The effectiveness of climate finance: a review of the Amazon Fund*. London: Overseas Development Institute.
- Foufoula-Georgiou, E., Takbiri, Z., Czuba, J. A., & Schwenk, J. (2015). The change of nature and the nature of change in agricultural landscapes: Hydrologic regime shifts modulate ecological transitions. Water Resources Research, 51(8), 6649–6671. https://doi.org/10.1002/2015WR017637
- Franck, T. M. (1988). Legitimacy in the International System. The American Journal of International Law, 82(4), 705–759. https://doi.org/10.2307/2203510
- Galaz, V., Crona, B., Dauriach, A., Scholtens, B., & Steffen, W. (2018). Finance and the Earth system Exploring the links between financial actors and non-linear changes in the climate system. *Global Environmental Change*, 53, 296–302. https://doi.org/10.1016/j.gloenvcha.2018.09.008
- Garrick, D., Stefano, L. D., Yu, W., Jorgensen, I., O'Donnell, E., Turley, L., ... Wight, C. (2019). Rural water for thirsty cities: a systematic review of water reallocation from rural to urban regions. *Environmental Research Letters*, *14*(4), 043003. https://doi.org/10.1088/1748-9326/ab0db7
- Gerten, D., Hoff, H., Rockström, J., Jägermeyr, J., Kummu, M., & Pastor, A. V. (2013). Towards a revised planetary
   boundary for consumptive freshwater use: role of environmental flow requirements. *Current Opinion in Environmental Sustainability*, *5*(6), 551–558. https://doi.org/10.1016/j.cosust.2013.11.001
- Gillespy, M., Dando, N., Vigerstol, K., Ofosu-Amaah, N., Shiao, T., Morrison, J., ... Dobson, R. (2017). Exploring the
   case for corporate context-based water targets. CEO Water Mandate. Retrieved from
   https://ceowatermandate.org/files/context-based-targets.pdf

- 933 Gladek, E., van Hoogen, J., Grooten, M., Venderheyden, G., & Moreau, D. (2019). *Setting science-based targets for nature*. A report by Metabolic for Alpro and WWF Netherlands. Retrieved from https://www.metabolic.nl/publications/setting-science-based-targets-for-nature/
- Gleeson, T., Alley, W. M., Allen, D. M., Sophocleous, M. A., Zhou, Y., Taniguchi, M., & VanderSteen, J. (2012).
   Towards sustainable groundwater use: Setting long-term goals, backcasting, and managing adaptively.
   Ground Water, 50(1), 19–26. https://doi.org/10.1111/j.1745-6584.2011.00825.x

- Gleeson, T., Wang-Erlandsson, L., Porkka, M., Zipper, S. C., Jaramillo, F., Gerten, D., ... Famiglietti, J. S. (2019a).
   Illuminating water cycle modifications and Earth System resilience in the Anthropocene. EarthArXiv; in review at Water Resources Research. https://eartharxiv.org/vfg6n/
  - Gleeson, T., Wang-Erlandsson, L., Zipper, S. C., Porkka, M., Jaramillo, F., Gerten, D., ... Famiglietti, J. S. (2019b). The water planetary boundary: evaluation and revision. EarthArXiv; in revision at One Earth. https://eartharxiv.org/swhma/
  - Gleeson, T., & Richter, B. (2017). How much groundwater can we pump and protect environmental flows through time? Presumptive standards for conjunctive management of aquifers and rivers. *River Research and Applications*. https://doi.org/10.1002/rra.3185
  - Haeggman, M., Moberg, F., & Sandin, G. (2018). Planetary Boundaries analysis for Houdini Sportswear—a Pilot Study: Assessment of company performance from a planetary boundaries perspective. In *Planetary Boundaries Assessment 2018 This is Houdini* (pp. 37–66). Houdini Sportswear.
  - Hanaček, K., & Rodríguez-Labajos, B. (2018). Impacts of land-use and management changes on cultural agroecosystem services and environmental conflicts—A global review. *Global Environmental Change*, *50*, 41–59. https://doi.org/10.1016/j.gloenvcha.2018.02.016
  - Harding, K. J., & Snyder, P. K. (2012a). Modeling the Atmospheric Response to Irrigation in the Great Plains. Part I: General Impacts on Precipitation and the Energy Budget. *Journal of Hydrometeorology*, 13(6), 1667–1686. https://doi.org/10.1175/JHM-D-11-098.1
  - Harding, K. J., & Snyder, P. K. (2012b). Modeling the atmospheric response to irrigation in the Great Plains. Part II: The precipitation of irrigated water and changes in precipitation recycling. *Journal of Hydrometeorology*, 13(6), 1687–1703. https://doi.org/10.1175/JHM-D-11-099.1
  - Hardy, R. D., & Nuse, B. L. (2016). Global sea-level rise: weighing country responsibility and risk. *Climatic Change*, 137(3), 333–345. https://doi.org/10.1007/s10584-016-1703-4
  - Häyhä, T., Lucas, P. L., van Vuuren, D. P., Cornell, S. E., & Hoff, H. (2016). From Planetary Boundaries to national fair shares of the global safe operating space How can the scales be bridged? *Global Environmental Change*, 40, 60–72. https://doi.org/10.1016/j.gloenvcha.2016.06.008
  - Häyhä, T., Cornell, S. E., Hoff, H., Lucas, P., & van Vuuren, D. (2018). *Operationalizing the concept of a safe operating space at the EU level first steps and explorations* (Stockholm Resilience Centre Technical Report, prepared in collaboration with Stockholm Environment Institute (SEI) and PBL Netherlands Environmental Assessment Agency). Stockholm University, Sweden: Stockholm Resilience Centre.
  - Heck, V., Hoff, H., Wirsenius, S., Meyer, C., & Kreft, H. (2018a). Land use options for staying within the Planetary Boundaries Synergies and trade-offs between global and local sustainability goals. *Global Environmental Change*, 49, 73–84. https://doi.org/10.1016/j.gloenvcha.2018.02.004
  - Heck, V., Gerten, D., Lucht, W., & Popp, A. (2018b). Biomass-based negative emissions difficult to reconcile with planetary boundaries. *Nature Climate Change*, 8(2), 151. https://doi.org/10.1038/s41558-017-0064-y
  - Hoekstra, A. Y., & Mekonnen, M. M. (2012). The water footprint of humanity. *Proceedings of the National Academy of Sciences of the United States of America*, 109(9), 3232–3237. https://doi.org/10.1073/pnas.1109936109
  - Hoff, H., Nykvist, B., & Carson, M. (2014). "Living well, within the limits of our planet"? Measuring Europe's growing external footprint. *Stockholm Environment Institute*, 2014–5.
  - Hoyos, N., Correa-Metrio, A., Jepsen, S. M., Wemple, B., Valencia, S., Marsik, M., ... Velez, M. I. (2019). Modeling Streamflow Response to Persistent Drought in a Coastal Tropical Mountainous Watershed, Sierra Nevada De Santa Marta, Colombia. *Water*, 11(1), 94. https://doi.org/10.3390/w11010094
- 982 Hurford, A. P., Huskova, I., & Harou, J. J. (2014). Using many-objective trade-off analysis to help dams promote 983 economic development, protect the poor and enhance ecological health. *Environmental Science & Policy*, 984 38, 72–86. https://doi.org/10.1016/j.envsci.2013.10.003

- Jaramillo, F., & Destouni, G. (2015). Local flow regulation and irrigation raise global human water consumption and footprint. *Science*, *350*(6265), 1248–1251. https://doi.org/10.1126/science.aad1010
- Jaramillo, F., Licero, L., Åhlen, I., Manzoni, S., Rodríguez-Rodríguez, J. A., Guittard, A., ... Espinosa, L. F. (2018a).
   Effects of Hydroclimatic Change and Rehabilitation Activities on Salinity and Mangroves in the Ciénaga
   Grande de Santa Marta, Colombia. Wetlands, 38(4), 755–767. https://doi.org/10.1007/s13157-018-1024 7

992

993

994

995

996

1002

1003

1004

1005

1006

1007

1008

1009

1010

1011

1012

1013

1014

1015

1016

1017

1018

1019

1020

1021

1022

1023

1024

1025

1028

1029

- Jaramillo, F., Brown, I., Castellazzi, P., Espinosa, L., Guittard, A., Hong, S.-H., ... Wdowinski, S. (2018b). Assessment of hydrologic connectivity in an ungauged wetland with InSAR observations. *Environmental Research Letters*, 13(2), 024003. https://doi.org/10.1088/1748-9326/aa9d23
- Kahiluoto, H., Kuisma, M., Kuokkanen, A., Mikkilä, M., & Linnanen, L. (2015). Local and social facets of planetary boundaries: right to nutrients. *Environmental Research Letters*, *10*(10), 104013. https://doi.org/10.1088/1748-9326/10/10/104013
- 997 Kallis, G., & Butler, D. (2001). The EU water framework directive: measures and implications. *Water Policy*, *3*(2), 125–142. https://doi.org/10.1016/S1366-7017(01)00007-1
- Keune, J., & Miralles, D. G. (2019). A precipitation recycling network to assess freshwater vulnerability: Challenging the watershed convention. Water Resources Research. https://doi.org/10.1029/2019WR025310
   Keune, J., Sulis, M., Kollet, S., Siebert, S., & Wada, Y. (2018). Human Water Use Impacts on the Strength of the
  - Keune, J., Sulis, M., Kollet, S., Siebert, S., & Wada, Y. (2018). Human Water Use Impacts on the Strength of the Continental Sink for Atmospheric Water. *Geophysical Research Letters*, *45*(9), 4068–4076. https://doi.org/10.1029/2018GL077621
  - Keys, P. W., Galaz, V., Dyer, M., Matthews, N., Folke, C., Nyström, M., & Cornell, S. E. (2019a). Anthropocene risk. *Nature Sustainability*, *2*(8), 667–673. https://doi.org/10.1038/s41893-019-0327-x
  - Keys, P. W., Porkka, M., Wang-Erlandsson, L., Fetzer, I., Gleeson, T., & Gordon, L. J. (2019b). Invisible water security: Moisture recycling and water resilience. Water Security, 8, 100046. https://doi.org/10.1016/j.wasec.2019.100046
  - Keys, P. W., Wang-Erlandsson, L., Gordon, L. J., Galaz, V., & Ebbesson, J. (2017). Approaching moisture recycling governance. *Global Environmental Change*, 45, 15–23. https://doi.org/10.1016/j.gloenvcha.2017.04.007
    - Keys, P. W., Wang-Erlandsson, L., & Gordon, L. J. (2016). Revealing invisible water: Moisture recycling as an ecosystem service. *PLOS ONE*, *11*(3), e0151993. https://doi.org/10.1371/journal.pone.0151993
    - Keys, P. W., Wang-Erlandsson, L., & Gordon, L. J. (2018). Megacity precipitationsheds reveal tele-connected water security challenges. *PLOS ONE*, *13*(3), e0194311. https://doi.org/10.1371/journal.pone.0194311
    - Klemeš, V. (1983). Conceptualization and scale in hydrology. *Journal of Hydrology*, *65*(1), 1–23. https://doi.org/10.1016/0022-1694(83)90208-1
    - Konar, M., Evans, T. P., Levy, M., Scott, C. A., Troy, T. J., Vörösmarty, C. J., & Sivapalan, M. (2016). Water resources sustainability in a globalizing world: who uses the water? *Hydrological Processes*, *30*(18), 3330–3336. https://doi.org/10.1002/hyp.10843
  - Kounina, A., Margni, M., Bayart, J.-B., Boulay, A.-M., Berger, M., Bulle, C., ... Humbert, S. (2013). Review of methods addressing freshwater use in life cycle inventory and impact assessment. *The International Journal of Life Cycle Assessment*, *18*(3), 707–721. https://doi.org/10.1007/s11367-012-0519-3
  - Kraft, G. J., Clancy, K., Mechenich, D. J., & Haucke, J. (2012). Irrigation Effects in the Northern Lake States: Wisconsin Central Sands Revisited. *Groundwater*, 50(2), 308–318. https://doi.org/10.1111/j.1745-6584.2011.00836.x
- Krakauer, N. Y., Li, H., & Fan, Y. (2014). Groundwater flow across spatial scales: importance for climate modeling.

  Environmental Research Letters, 9(3), 034003. https://doi.org/10.1088/1748-9326/9/3/034003
  - Kramer, D., Hartter, J., Boag, A., Jain, M., Stevens, K., Nicholas, K., ... Liu, J. (2017). Top 40 questions in coupled human and natural systems (CHANS) research. *Ecology and Society*, 22(2). https://doi.org/10.5751/ES-09429-220244
- Leach, M., Raworth, K., & Rockström, J. (2013). Between social and planetary boundaries: navigating pathways in the safe and just space for humanity. In *World Social Science Report 2013: Changing Global Environments* (pp. 84–89). UNESCO. Retrieved from https://unesdoc.unesco.org/ark:/48223/pf0000246073
- Long, D., Longuevergne, L., & Scanlon, B. R. (2014). Uncertainty in evapotranspiration from land surface modeling,
   remote sensing, and GRACE satellites. Water Resources Research, 50(2), 1131–1151.
   https://doi.org/10.1002/2013WR014581
- 1037 Lucas, P., & Wilting, H. (2018). Using planetary boundaries to support national implementation of environment-

- related Sustainable Development Goals (No. PBL publication number 2748). The Hague: PBL Netherlands
  Environmental Assessment Agency. Retrieved from https://www.pbl.nl/en/publications/using-planetary-boundaries-to-support-national-implementation-of-environment-related-sustainable-development-goals
- Mace, G. M., Reyers, B., Alkemade, R., Biggs, R., Chapin, F. S., Cornell, S. E., ... Woodward, G. (2014). Approaches to
   defining a planetary boundary for biodiversity. *Global Environmental Change*, 28, 289–297.
   https://doi.org/10.1016/j.gloenvcha.2014.07.009
- Margolis, M., & Nævdal, E. (2008). Safe Minimum Standards in Dynamic Resource Problems: Conditions for Living
   on the Edge of Risk. *Environmental and Resource Economics*, 40(3), 401–423.
   https://doi.org/10.1007/s10640-007-9162-z
- Marston, L., Konar, M., Cai, X., & Troy, T. J. (2015). Virtual groundwater transfers from overexploited aquifers in
   the United States. *Proceedings of the National Academy of Sciences of the United States of America*,
   1049
   112(28), 8561–8566. https://doi.org/10.1073/pnas.1500457112
- Martín-López, B., Felipe-Lucia, M. R., Bennett, E. M., Norström, A., Peterson, G., Plieninger, T., ... Locatelli, B.
   (2019). A novel telecoupling framework to assess social relations across spatial scales for ecosystem
   services research. *Journal of Environmental Management*, 241, 251–263.
   https://doi.org/10.1016/j.jenvman.2019.04.029
- 1054 Mathews, J. A., & Tan, H. (2009). Biofuels and indirect land use change effects: the debate continues. *Biofuels,* 1055 *Bioproducts and Biorefining, 3*(3), 305–317.

1057

1058

1059

1060

1061

1062

1063

1064

1065

1066

1067

1068

1069

1070

1071

1072

1073

1074

1075

1076

10771078

1079

1080

- Maxwell, R. M., & Condon, L. E. (2016). Connections between groundwater flow and transpiration partitioning. *Science*, *353*(6297), 377–380. https://doi.org/10.1126/science.aaf7891
- McCracken, M., & Meyer, C. (2018). Monitoring of transboundary water cooperation: Review of Sustainable Development Goal Indicator 6.5.2 methodology. *Journal of Hydrology*, *563*, 1–12. https://doi.org/10.1016/j.jhydrol.2018.05.013
- McDonald, R. I., Weber, K., Padowski, J., Flörke, M., Schneider, C., Green, P. A., ... Montgomery, M. (2014). Water on an urban planet: Urbanization and the reach of urban water infrastructure. *Global Environmental Change*, 27, 96–105. https://doi.org/10.1016/j.gloenvcha.2014.04.022
- Mekonnen, M. M., & Hoekstra, A. Y. (2011). The green, blue and grey water footprint of crops and derived crop products. *Hydrol. Earth Syst. Sci.*, *15*(5), 1577–1600. https://doi.org/10.5194/hess-15-1577-2011
- Merz, B., Vorogushyn, S., Lall, U., Viglione, A., & Blöschl, G. (2015). Charting unknown waters—On the role of surprise in flood risk assessment and management. *Water Resources Research*, *51*(8), 6399–6416. https://doi.org/10.1002/2015WR017464
- Munia, H., Guillaume, J. H. A., Mirumachi, N., Porkka, M., Wada, Y., & Kummu, M. (2016). Water stress in global transboundary river basins: significance of upstream water use on downstream stress. *Environmental Research Letters*, 11(1), 014002. https://doi.org/10.1088/1748-9326/11/1/014002
- Nakhooda, S., Watson, C., & Schalatek, L. (2013). *The global climate finance architecture*. London: Overseas Development Institute.
- Morgan, A.J., Orr, S. and Matthews, N., 2019. Valuing Water in Food Systems and Beyond. In The Oxford Handbook of Food, Water and Society eds. Allan, T, Bromwich B, Keulertz, M and Coleman T, p.154. Oxford University Press.
- Nykvist, B., Persson, Å., Moberg, F., Persson, L., Cornell, S. E., & Rockström, J. (2013). *National Environmental Performance on Planetary Boundaries* (No. ISBN: 978-91-620-6576-8). The Swedish Environmental Protection Agency.
- O'Neill, D. W., Fanning, A. L., Lamb, W. F., & Steinberger, J. K. (2018). A good life for all within planetary boundaries. *Nature Sustainability*, 1(2), 88–95. https://doi.org/10.1038/s41893-018-0021-4
- Österblom, H., Jouffray, J.-B., Folke, C., Crona, B., Troell, M., Merrie, A., & Rockström, J. (2015). Transnational
   Corporations as 'Keystone Actors' in Marine Ecosystems. *PLOS ONE, 10*(5), e0127533.
   https://doi.org/10.1371/journal.pone.0127533
- Österblom, H., Jouffray, J.-B., Folke, C., & Rockström, J. (2017). Emergence of a global science–business initiative
   for ocean stewardship. *Proceedings of the National Academy of Sciences*, *114*(34), 9038–9043.
   https://doi.org/10.1073/pnas.1704453114
- Perdomo, L., Ensminger, I., Espinosa, L., Elster, C., Wallner-Kersanach, M., & Schnetter, M. (1998). The mangrove ecosystem of the Cienaga Grande de Santa Marta (Colombia): Observations on regeneration and trace metals in sediment. *Marine Pollution Bulletin*, *37*(8–12), 393–403.

- 1091 Pfahl, S., O'Gorman, P. A., & Fischer, E. M. (2017). Understanding the regional pattern of projected future changes 1092 in extreme precipitation. Nature Climate Change, 7(6), 423-427. https://doi.org/10.1038/nclimate3287
- 1093 Pfister, S., Koehler, A., & Hellweg, S. (2009). Assessing the Environmental Impacts of Freshwater Consumption in 1094 LCA. Environmental Science & Technology, 43(11), 4098-4104. https://doi.org/10.1021/es802423e

1096

1097

1107

1108

1109

1110

1111

1112

1113

1114

1115

1116

1117

1121

1122

1123

1124

1128

1129

- Poff, N. L., Brown, C. M., Grantham, T. E., Matthews, J. H., Palmer, M. A., Spence, C. M., ... Baeza, A. (2016). Sustainable water management under future uncertainty with eco-engineering decision scaling. Nature Climate Change, 6(1), 25–34. https://doi.org/10.1038/nclimate2765
- 1098 Puri, S., & Aureli, A. (2005). Transboundary Aquifers: A Global Program to Assess, Evaluate, and Develop Policy. 1099 Groundwater, 43(5), 661–668. https://doi.org/10.1111/j.1745-6584.2005.00100.x
- 1100 Qiu, J., Zipper, S. C., Motew, M., Booth, E. G., Kucharik, C. J., & Loheide, S. P. (2019). Nonlinear groundwater 1101 influence on biophysical indicators of ecosystem services. Nature Sustainability, 1. 1102 https://doi.org/10.1038/s41893-019-0278-2
- 1103 Qiu, J., Carpenter, S. R., Booth, E. G., Motew, M., Zipper, S. C., Kucharik, C. J., ... Turner, M. G. (2018). 1104 Understanding relationships among ecosystem services across spatial scales and over time. Environmental 1105 Research Letters, 13(5), 054020. https://doi.org/10.1088/1748-9326/aabb87
- 1106 Raworth, K. (2012). A safe and just space for humanity: Can we live within the doughnut? discussion paper. Oxford: Oxfam. Retrieved from https://www.oxfam.org/sites/www.oxfam.org/files/dp-a-safe-and-just-space-forhumanity-130212-en.pdf
  - Restrepo, J. C., Ortíz, J. C., Pierini, J., Schrottke, K., Maza, M., Otero, L., & Aguirre, J. (2014). Freshwater discharge into the Caribbean Sea from the rivers of Northwestern South America (Colombia): Magnitude, variability and recent changes. Journal of Hydrology, 509, 266-281. https://doi.org/10.1016/j.jhydrol.2013.11.045
  - Ridoutt, B. G., & Pfister, S. (2010). A revised approach to water footprinting to make transparent the impacts of consumption and production on global freshwater scarcity. Global Environmental Change, 20(1), 113-120. https://doi.org/10.1016/j.gloenvcha.2009.08.003
  - Rockström, J., Steffen, W., Noone, K., Persson, A., Chapin, F. S. I., Lambin, E., ... Foley, J. (2009). Planetary Boundaries: Exploring the Safe Operating Space for Humanity. Ecology and Society, 14(2). https://doi.org/10.5751/ES-03180-140232
- 1118 Röderstein, M., Perdomo, L., Villamil, C., Hauffe, T., & Schnetter, M.-L. (2014). Long-term vegetation changes in a 1119 tropical coastal lagoon system after interventions in the hydrological conditions. Aquatic Botany, 113, 19-1120 31. https://doi.org/10.1016/j.aquabot.2013.10.008
  - Rodríguez, J., Beard, J., Bennett, E., Cumming, G., Cork, S., Agard, J., ... Peterson, G. (2006). Trade-offs across Space, Time, and Ecosystem Services. Ecology and Society, 11(1). https://doi.org/10.5751/ES-01667-110128
    - Rodríguez-Rodríguez, J. A. (2015). Trayectorias de rehabilitación del bosque de manglar de la Ciénaga Grande de Santa Marta, luego de su reconexión con el río Magdalena (M.S.). Universidad Nacional de Colombia.
- 1125 Rohde, M. M., Froend, R., & Howard, J. (2017). A Global Synthesis of Managing Groundwater Dependent 1126 Ecosystems Under Sustainable Groundwater Policy. Groundwater, n/a-n/a. 1127 https://doi.org/10.1111/gwat.12511
  - Roopsind, A., Sohngen, B., & Brandt, J. (2019). Evidence that a national REDD+ program reduces tree cover loss and carbon emissions in a high forest cover, low deforestation country. Proceedings of the National Academy of Sciences. https://doi.org/10.1073/pnas.1904027116
- 1131 Ryberg, M. W., Owsianiak, M., Clavreul, J., Mueller, C., Sim, S., King, H., & Hauschild, M. Z. (2018). How to bring 1132 absolute sustainability into decision-making: An industry case study using a Planetary Boundary-based 1133 methodology. Science of The Total Environment, 634, 1406–1416. 1134 https://doi.org/10.1016/j.scitotenv.2018.04.075
- 1135 Sandin, G., Peters, G. M., & Svanström, M. (2015). Using the planetary boundaries framework for setting impact-1136 reduction targets in LCA contexts. The International Journal of Life Cycle Assessment, 20(12), 1684–1700. 1137 https://doi.org/10.1007/s11367-015-0984-6
- 1138 Schyns, J. F., Hoekstra, A. Y., Booij, M. J., Hogeboom, R. J., & Mekonnen, M. M. (2019). Limits to the world's green 1139 water resources for food, feed, fiber, timber, and bioenergy. Proceedings of the National Academy of 1140 Sciences, 116(11), 4893-4898. https://doi.org/10.1073/pnas.1817380116
- 1141 Searchinger, T., Heimlich, R., Houghton, R. A., Dong, F., Elobeid, A., Fabiosa, J., ... Yu, T.-H. (2008). Use of U.S. 1142 croplands for biofuels increases greenhouse gases through emissions from land-use change. Science, 1143 319(5867), 1238–1240. https://doi.org/10.1126/science.1151861

- Sivapalan, M., Konar, M., Srinivasan, V., Chhatre, A., Wutich, A., Scott, C. A., ... Rodríguez-Iturbe, I. (2014). Sociohydrology: Use-inspired water sustainability science for the Anthropocene. *Earth's Future*, *2*(4), 2013EF000164. https://doi.org/10.1002/2013EF000164
- Sperna Weiland, F. C., Vrugt, J. A., van Beek, R. (L. ) P. H., Weerts, A. H., & Bierkens, M. F. P. (2015). Significant uncertainty in global scale hydrological modeling from precipitation data errors. *Journal of Hydrology*, 529, Part 3, 1095–1115. https://doi.org/10.1016/j.jhydrol.2015.08.061
- Steffen, W., Rockström, J., Richardson, K., Lenton, T. M., Folke, C., Liverman, D., ... Schellnhuber, H. J. (2018).
   Trajectories of the Earth System in the Anthropocene. *Proceedings of the National Academy of Sciences*,
   1152
   115(33), 8252–8259. https://doi.org/10.1073/pnas.1810141115
- Steffen, W., Richardson, K., Rockström, J., Cornell, S. E., Fetzer, I., Bennett, E. M., ... Sörlin, S. (2015). Planetary
  boundaries: Guiding human development on a changing planet. *Science*, *347*(6223), 1259855.
  https://doi.org/10.1126/science.1259855
- Suni, T., Juhola, S., Korhonen-Kurki, K., Käyhkö, J., Soini, K., & Kulmala, M. (2016). National Future Earth platforms
   as boundary organizations contributing to solutions-oriented global change research. *Current Opinion in Environmental Sustainability*, 23, 63–68. https://doi.org/10.1016/j.cosust.2016.11.011
  - Teah, H. Y., Akiyama, T., San Carlos, R., Rayo, O. V., Khew, Y. T. J., Zhao, S., ... Onuki, M. (2016). Assessment of Downscaling Planetary Boundaries to Semi-Arid Ecosystems with a Local Perception: A Case Study in the Middle Reaches of Heihe River. *Sustainability*, 8(12), 1233. https://doi.org/10.3390/su8121233
- Van der Ent, R. J., Savenije, H. H. G., Schaefli, B., & Steele-Dunne, S. C. (2010). Origin and fate of atmospheric
   moisture over continents. Water Resources Research, 46, W09525.
   https://doi.org/10.1029/2010WR009127

1160

1161

1168

1169

1170

1171

1172

1173

1181

1182

- van Nes, E. H., Arani, B. M. S., Staal, A., Bolt, B. van der, Flores, B. M., Bathiany, S., & Scheffer, M. (2016). What Do You Mean, 'Tipping Point'? Trends in Ecology & Evolution, 31(12), 902–904. https://doi.org/10.1016/j.tree.2016.09.011
  - Vanham, D., Leip, A., Galli, A., Kastner, T., Bruckner, M., Uwizeye, A., ... Hoekstra, A. Y. (2019). Environmental footprint family to address local to planetary sustainability and deliver on the SDGs. *Science of The Total Environment*, 693, 133642. https://doi.org/10.1016/j.scitotenv.2019.133642
  - VanLoocke, A., Twine, T. E., Kucharik, C. J., & Bernacchi, C. J. (2017). Assessing the potential to decrease the Gulf of Mexico hypoxic zone with Midwest US perennial cellulosic feedstock production. *GCB Bioenergy*, *9*(5), 858–875. https://doi.org/10.1111/gcbb.12385
- Varela-Ortega, C., Blanco-Gutierrez, I., Swartz, C. H., & Downing, T. E. (2011). Balancing groundwater conservation
   and rural livelihoods under water and climate uncertainties: An integrated hydro-economic modeling
   framework. Global Environmental Change-Human and Policy Dimensions, 21(2), 604–619.
   https://doi.org/10.1016/j.gloenvcha.2010.12.001
- Vargas-Gonzalez, M., Witte, F., Martz, P., Gilbert, L., Humbert, S., Jolliet, O., ... L'Haridon, J. (2019). Operational Life
   Cycle Impact Assessment weighting factors based on Planetary Boundaries: Applied to cosmetic products.
   Ecological Indicators, 107, 105498. https://doi.org/10.1016/j.ecolind.2019.105498
  - Veldkamp, T. I. E., Wada, Y., Aerts, J. C. J. H., Döll, P., Gosling, S. N., Liu, J., ... Ward, P. J. (2017). Water scarcity hotspots travel downstream due to human interventions in the 20th and 21st century. *Nature Communications*, 8, ncomms15697. https://doi.org/10.1038/ncomms15697
- Vilardy, S. P., González, J. A., Martín-López, B., & Montes, C. (2011). Relationships between hydrological regime
   and ecosystem services supply in a Caribbean coastal wetland: a social-ecological approach. *Hydrological Sciences Journal*, *56*(8), 1423–1435. https://doi.org/10.1080/02626667.2011.631497
- Voulvoulis, N., Arpon, K. D., & Giakoumis, T. (2017). The EU Water Framework Directive: From great expectations
   to problems with implementation. *Science of The Total Environment*, *575*, 358–366.
   https://doi.org/10.1016/j.scitotenv.2016.09.228
- Wada, Y., & Bierkens, M. F. P. (2014). Sustainability of global water use: past reconstruction and future projections. *Environmental Research Letters*, *9*(10), 104003. https://doi.org/10.1088/1748-9326/9/10/104003
- Wada, Y., van Beek, L. P. H., van Kempen, C. M., Reckman, J. W. T. M., Vasak, S., & Bierkens, M. F. P. (2010). Global depletion of groundwater resources. *Geophysical Research Letters*, *37*(20), L20402.
  https://doi.org/10.1029/2010GL044571
- 1195 Wada, Y., van Beek, L. P. H., Wanders, N., & Bierkens, M. F. P. (2013). Human water consumption intensifies

hydrological drought worldwide. *Environmental Research Letters*, *8*(3), 034036. https://doi.org/10.1088/1748-9326/8/3/034036

1211

1212

1213

1217

1218

1219

1220

1221

1222

1223

1224

1225

1226

1227

1228

1229

1230

1231

1232

1233

1234

1235

- Wang-Erlandsson, L., Fetzer, I., Keys, P. W., Ent, R. J. van der, Savenije, H. H. G., & Gordon, L. J. (2018). Remote land
   use impacts on river flows through atmospheric teleconnections. *Hydrology and Earth System Sciences*,
   22(8), 4311–4328. https://doi.org/10.5194/hess-22-4311-2018
- Wardropper, C. B., Chang, C., & Rissman, A. R. (2015). Fragmented water quality governance: Constraints to spatial targeting for nutrient reduction in a Midwestern USA watershed. *Landscape and Urban Planning*, *137*, 64–75. https://doi.org/10.1016/j.landurbplan.2014.12.011
- Waters, C. N., Zalasiewicz, J., Summerhayes, C., Fairchild, I. J., Rose, N. L., Loader, N. J., ... Edgeworth, M. (2018).
   Global Boundary Stratotype Section and Point (GSSP) for the Anthropocene Series: Where and how to
   look for potential candidates. *Earth-Science Reviews*, 178, 379–429.
   https://doi.org/10.1016/j.earscirev.2017.12.016
- Wei, Y., Langford, J., Willett, I. R., Barlow, S., & Lyle, C. (2011). Is irrigated agriculture in the Murray Darling Basin well prepared to deal with reductions in water availability? *Global Environmental Change-Human and Policy Dimensions*, 21(3), 906–916. https://doi.org/10.1016/j.gloenvcha.2011.04.004
  - Weinzettel, J., Hertwich, E. G., Peters, G. P., Steen-Olsen, K., & Galli, A. (2013). Affluence drives the global displacement of land use. *Global Environmental Change*, 23(2), 433–438. https://doi.org/10.1016/j.gloenvcha.2012.12.010
- Westerberg, I. K., Baldassarre, G. D., Beven, K. J., Coxon, G., & Krueger, T. (2017). Perceptual models of uncertainty for socio-hydrological systems: a flood risk change example. *Hydrological Sciences Journal*, *62*(11), 1705–1713. https://doi.org/10.1080/02626667.2017.1356926
  - Whittemore, D. O., Butler, J. J., & Wilson, B. B. (2016). Assessing the major drivers of water-level declines: new insights into the future of heavily stressed aquifers. *Hydrological Sciences Journal-Journal Des Sciences Hydrologiques*, 61(1), 134–145. https://doi.org/10.1080/02626667.2014.959958
  - Wolff, A., Gondran, N., & Brodhag, C. (2017). Detecting unsustainable pressures exerted on biodiversity by a company. Application to the food portfolio of a retailer. *Journal of Cleaner Production*, *166*, 784–797. https://doi.org/10.1016/j.jclepro.2017.08.057
  - Yihdego, Z., & Rieu-Clarke, A. (2016). An exploration of fairness in international law through the Blue Nile and GERD. Water International, 41(4), 528–549. https://doi.org/10.1080/02508060.2016.1196321
  - Zemp, D. C., Schleussner, C. F., Barbosa, H. M. J., van der Ent, R. J., Donges, J. F., Heinke, J., ... Rammig, A. (2014).

    On the importance of cascading moisture recycling in South America. *Atmospheric Chemistry and Physics*, 14(23), 13337–13359. https://doi.org/10.5194/acp-14-13337-2014
  - Zemp, D. C., Schleussner, C.-F., Barbosa, H. M. J., Hirota, M., Montade, V., Sampaio, G., ... Rammig, A. (2017). Self-amplified Amazon forest loss due to vegetation-atmosphere feedbacks. *Nature Communications*, 8, 14681. https://doi.org/10.1038/ncomms14681
  - Zhang, C., He, G., Zhang, Q., Liang, S., Zipper, S. C., Guo, R., ... Wang, J. (2020). The evolution of virtual water flows in China's electricity transmission network and its driving forces. Journal of Cleaner Production, 242, 118336. https://doi.org/10.1016/j.jclepro.2019.118336
  - Zhou, P., & Wang, M. (2016). Carbon dioxide emissions allocation: A review. Ecological Economics, 125, 47–59. https://doi.org/10.1016/j.ecolecon.2016.03.001
- Zilberman, D. (2017). Indirect land use change: much ado about (almost) nothing. GCB Bioenergy, 9(3), 485–488.
   https://doi.org/10.1111/gcbb.12368
- Zipper, S. C., Dallemagne, T., Gleeson, T., Boerman, T. C., & Hartmann, A. (2018). Groundwater pumping impacts
   on real stream networks: Testing the performance of simple management tools. Water Resources
   Research, 54(8), 5471–5486. https://doi.org/10.1029/2018WR022707
- Zipper, S. C., Keune, J., & Kollet, S. J. (2019a). Land use change impacts on European heat and drought: Remote
   land-atmosphere feedbacks mitigated locally by shallow groundwater. *Environmental Research Letters*.
   https://doi.org/10.1088/1748-9326/ab0db3
- Zipper, S. C., Gleeson, T., Kerr, B., Howard, J. K., Rohde, M. M., Carah, J., & Zimmerman, J. (2019b). Rapid and
   Accurate Estimates of Streamflow Depletion Caused by Groundwater Pumping Using Analytical Depletion
   Functions. Water Resources Research, 55(7), 5807–5829. https://doi.org/10.1029/2018WR024403