# Early exhumation of the Frontal Cordillera (Southern Central Andes) and implications for Andean mountain-building at ~33.5°S.

Magali Riesner <sup>1-2</sup>, Martine Simoes <sup>1</sup>, Daniel Carrizo <sup>3</sup> and Robin Lacassin <sup>1</sup>

(1) Institut de Physique du Globe de Paris, Sorbonne Paris Cité, Univ. Paris Diderot, CNRS UMR7154, Paris, France; (2) now at Earth Observatory of Singapore, Singapore; (3) Advanced Mining Technology Center, Univ. de Chile, Santiago, Chile.

magali.riesner@gmail.com - simoes@ipgp.fr - dcarrizo@amtc.cl - lacassin@ipgp.fr

This EarthArXiv preprint is a revised version of a paper submitted to Scientific Reports in November 2018. Present version (March 2019) takes into account the comments by 4 reviewers, but has not yet been accepted by the scientific editor and will possibly be sent for another round of peer reviews. Formally, it should be considered as a non peer-reviewed manuscript.

# Early exhumation of the Frontal Cordillera (Southern Central Andes) and implications for Andean mountain-building at ~33.5°S.

Magali Riesner <sup>1</sup> <sup>2</sup>\*, Martine Simoes <sup>1</sup>, Daniel Carrizo <sup>3</sup> and Robin Lacassin <sup>1</sup> *Magali Riesner* @ *gmail.com* 

The Andes are the modern active example of a subduction-type orogen, with mountain-building and crustal thickening within the upper plate of a subduction zone. Despite numerous studies of this emblematic mountain range, several primary traits of this orogeny remain unresolved or poorly documented. The onset of uplift and deformation of the Frontal Cordillera basement culmination of the Southern Central Andes is such an example, even though this structural unit appears as a first-order topographic and geological feature. To solve for this, we provide new (U-Th)/He ages on apatite and zircon from granitoids of the Frontal Cordillera at ~33.5°S. These data, interpreted as an age-elevation thermochronological profile, imply continuous exhumation initiating well before ~12-14 Ma, and at most by ~22 Ma when considering the youngest zircon grain from our lowermost sample. Such continuous exhumation needs to have been sustained by tectonic uplift on an underlying crustal-scale thrust ramp, since probably ~20 Ma. Such early uplift of the Frontal Cordillera invalidates the classically proposed east-vergent models of the Andes at this latitude. Additionally, it provides further support to recent views on Andean mountain-building proposing that the Andes at ~33.5°S grew firstly over west-vergent basement structures.

#### Introduction

The Andes extend over ~4500 km along the western margin of the South America continental plate (Fig. 1a). This mountain belt stands as one of the highest topographic regions on Earth and is the only present-day active example of a subduction-type orogen, i.e. of mountain-building within the upper plate of a subduction zone. Despite the long-lived subduction along the western margin of South America since the Early Mesozoic, Andean mountain-building only prevailed during the Cenozoic. Initiation of mountain-building has been proposed to be related to the existence of flat-slab segments (e.g. <sup>1,2</sup>), to the evolving age of the subducting slab <sup>3</sup>, to the large dimensions of the subduction zone <sup>4</sup>, to the westward drift of South America <sup>5</sup> or to the penetration of the slab into the lower mantle <sup>6</sup>. The Andes are characterized by significant lateral variations in width (Fig. 1a) and cumulative shortening (e.g. <sup>7,8</sup>), which have been interpreted as either related to the structural inheritance of a laterally segmented South American foreland (e.g. <sup>9</sup>), to varying boundary conditions along the subduction zone (e.g. <sup>7,10,11</sup>), to variable rates and timing of deformation (e.g. <sup>12</sup>), or a combination of these factors. The first-order kinematics as well as mechanics of Andean mountain-building remain in fact unresolved, at the large continental scale as well as at the more regional scale of some of the best geologically documented structural sections.

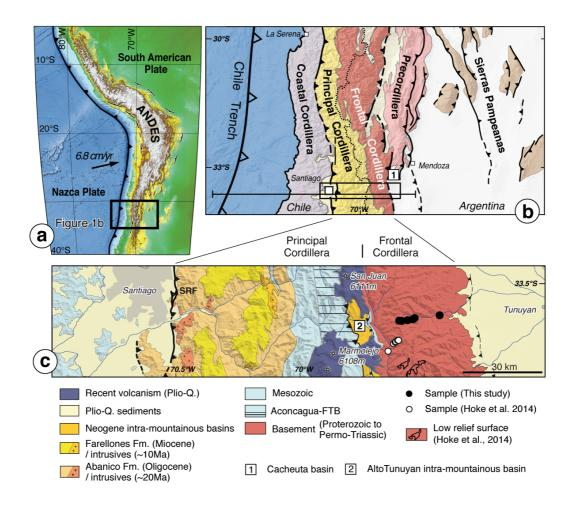
Two regions have been mostly investigated and documented at the scale of the whole orogen, to the north ( $\sim$ 18-21 °S) and to the south ( $\sim$ 33-34°S) of the Central Andes. To the north, the Andes reach their largest width of  $\sim$ 700 km and highest average elevations, with the presence of the

<sup>1</sup> Institut de Physique du Globe de Paris, Sorbonne Paris Cité, Univ. Paris Diderot, CNRS UMR7154, Paris, France

<sup>2</sup> now at Earth Observatory of Singapore, Singapore

<sup>3</sup> Advanced Mining Technology Center, Univ. de Chile, Santiago, Chile

emblematic Altiplano-Puna Plateau (Fig. 1a). Compressional deformation is here complex and long-lived since the Late Cretaceous - Early Cenozoic (e.g. <sup>10,12-14</sup>), and cumulative shortening amounts to a maximum of ~300-350 km with the progressive accretion of various structural units to the range (e.g. <sup>12,14-17</sup>). At ~33-34 °S latitude, the Andes are narrow and structurally more simple (Fig. 1a-b), with significantly less than 100 km of cumulative shortening (e.g. <sup>18-22</sup>) since ~20-25 Ma (e.g. <sup>18,21-24</sup>). Some emblematic structures, such as the Aconcagua fold-and-thrust belt (hereafter: Aconcagua FTB), have for long attracted structural or modelling investigations (e.g. <sup>18,20,22,25-29</sup>). As such, this southern part of the Central Andes is expected to offer the opportunity to retrieve eventual initial stages and first-order processes of Andean mountain-building.



**Figure 1:** Location and geological background of our study area. (a) Topography of the Andes, along the boundary between South America and the subducting Nazca Plate. Box locates Fig. 1b. (b) Structural scheme of the Southern Central Andean subduction margin, picturing the principal structural units. At ~33.5°S the Andes are structurally relatively simple and are constituted of the Principal and Frontal Cordilleras. The crustal-scale cross-sections of Fig 5 are located. Box locates Fig. 1c. (c) Structural scheme of our study region compiled from geological maps (<sup>22</sup> and references therein), reporting the location of existing thermochronological ages within the Frontal Cordillera basement with black (this study) and white dots <sup>40</sup>. Black contour on the basement represent low relief surfaces as mapped by Hoke et al <sup>40</sup>. FTB: fold-and-thrust belt; SRF: San Ramon Fault; (1): Cacheuta Basin (in Fig 1b); (2): Alto Tunuyan intra-mountainous basin (in Fig 1c). Digital Elevation model is extracted from SRTM3 data.

At ~33.5°S, the Andes are composed of fold-and-thrust belts affecting Meso-Cenozoic sedimentary and volcanic rocks of the Principal Cordillera to the west (e.g.<sup>21-23,30</sup>), and of the Proterozoic to Permo-Triassic pre-Andean basement of the Frontal Cordillera to the east <sup>26,31,32</sup> (Fig.

1c). The regional topography, with altitudes reaching ~5-6 km within the Frontal Cordillera, gently tapers westward, in parallel to the overall-westward younging of the stratigraphy. Within the Principal Cordillera, the West Andean fold-and-thrust belt (hereafter: West Andean FTB) is westvergent <sup>33</sup> and its basal decollement reaches the surface along the western mountain front at the active San Ramón fault <sup>23,34</sup>. In contrast, further east, the Aconcagua FTB is a shallow east-vergent unit thrusted over the Frontal Cordillera (e.g. <sup>20,25,26,29</sup>) (Fig. 1c). To the east, the Frontal Cordillera basement high is composed of Paleo-Proterozoic series affected by faults (e.g. <sup>35</sup>), sealed by the unconformable Permo-Triassic Choiyoi series and with probable limited displacements after deposition of this Permo-Triassic series in particular at ~33.5°S <sup>22</sup>. Such unconformable contact presently outlines a broad ~30-50 km wide antiformal culmination, interpreted to be related to - and illustrative of - the recent Andean deformation of the Frontal Cordillera <sup>22</sup>. At ~33.5°S, the amount of thrusting along the eastern front of the Frontal Cordillera is limited (e.g. <sup>21</sup>).

Even though the Frontal Cordillera appears as a first-order topographic and geological feature of the Andes at ~33.5°S (Fig. 1c), comparable to other basement culminations observed in the interior of other mountain ranges worldwide (e.g. 36,37), the timing of its Andean uplift and deformation remains poorly solved and ambiguous. At ~33.5°S, the common perception is that Andean deformation started in the Principal Cordillera and propagated from west to east, implying that the Frontal Cordillera was accreted to the mountain range and uplifted only after ~10 Ma (e.g., <sup>19,20,26</sup>). But most recent provenance analyses of detrital sediments from the Alto Tunuyan intramountainous basin <sup>38</sup> or from the eastern Cacheuta foreland basin <sup>39</sup> (Fig. 1b-c) indicate that the Frontal Cordillera has been a sedimentary source for these basins since ~16-20 Ma. These results have been interpreted as reflecting either an early uplift of the Frontal Cordillera or the presence of an inherited paleobasement high that has been subsequently and only recently uplifted 38. In addition to these sedimentary archives, recent results from (U-Th)/He thermochronology on apatites from the source rocks of the Frontal Cordillera by Hoke et al 40 (Fig. 1c) give more direct constraints on the exhumation of this basement high at ~33.5°S. Based on their data, these authors propose that exhumation of the Frontal Cordillera initiated early by ~25 Ma at a slow rate of ≤0.1 km/Myr. Following an indirect reasoning based on the extrapolation of their apparent exhumation rate at lower elevations and with some assumptions on the geothermal gradient, they propose that exhumation accelerated sometime after ~10 Ma, related to the onset of Andean deformation of the Frontal Cordillera. However, their single and multi-grain (U-Th)/He ages on apatite show a large degree of dispersion (Fig. 2a), making these deductions on the ages of initiation and acceleration of exhumation clearly debatable.

This ambiguity in the timing of uplift of the Frontal Cordillera, from the point of view of either the sedimentary source or of the sedimentary record in basins, has fed diverging tectonic models of the Andes at ~33-34°S. These models have considered either that this basement high was uplifted recently by 8-9 Ma in keeping with the idea of a sequential eastward propagation of deformation (e.g. <sup>18,20,21,26,29</sup>), or that its uplift has been sustained over the last ~20-25 Myr by westward slip on an underneath crustal-scale ramp <sup>22,23</sup>. To refine existing data on the uplift and associated exhumation of the Frontal Cordillera, we hereafter provide new better-resolved low-temperature thermochronological ages from plutons located in the core of this basement high in Argentina at ~33.5°S (Fig. 1c and 2). We then discuss the implications of our findings in terms of total exhumation and of onset of exhumation, as well as of Andean mountain-building at this latitude.

# Methodology and sampling strategy

Thermochronology allows for deriving the cooling of rocks on their way up to the surface, and therefore provides quantitative constraints on their exhumation history (e.g. 41). Here, we use (U-Th)/

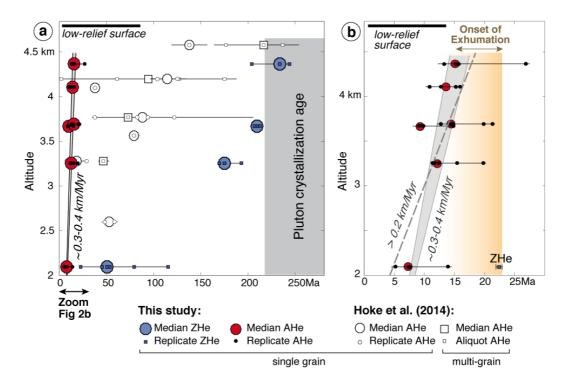
He thermochronology on apatites (AHe) and zircons (ZHe) to assess the exhumation history of rocks of the Frontal Cordillera through temperatures of ~40-80°C <sup>42</sup> and ~160-200°C <sup>43</sup>, respectively, typically encountered at shallow crustal depths (< 10 km depth). The range of closure temperatures is referred to as the partial retention zone (hereafter PRZ) for each system. The combination of two thermochronological systems, with samples taken at different altitudes along an elevation profile, is commonly used in an age-elevation plot to retrieve the apparent exhumation rate through the underlying geothermal gradient and the evolving surface topography, and in some favorable cases the timing of onset of exhumation when total exhumation has not been sufficient to erase this record (e.g. <sup>41,44</sup>). Because samples are most of the time collected over a certain horizontal distance, retrieved exhumation rates are apparent, and can only be used as proxys for the actual exhumation rates (e.g. <sup>41,45,46</sup>). Finally, these exhumation and cooling ages are in turn often used as estimates for the age and/or rate of orogenic uplift.

At ~33-33.5°S, Hoke et al <sup>40</sup> recently obtained AHe ages along two elevation profiles in Permo-Triassic rocks (Choiyoi Group) from the western flank of the Frontal Cordillera (Fig. 1c). The sampled lithologies were not clearly reported by the authors, but based on published regional description of the Choiyoi group <sup>47</sup>, we infer that most of their samples correspond to volcanic (lavas, ignimbrites and tuffs) or plutonic (granitoids) rocks. Their single and multi-grain AHe ages show a large degree of dispersion, of often several tens of Ma (Fig. 2a), which Hoke et al. <sup>40</sup> interpreted as due to radiation damage during the slow cooling of the samples through the PRZ of the AHe system.

With the idea of refining Hoke et al <sup>40</sup>'s previous results, we specifically sampled two granite-granodiorite plutons of Permo-Triassic age (Cerro Punta Negra and Punta Blanca - <sup>47,48</sup>) within the core of the Frontal Cordillera (Argentina) at ~33.5°S (Fig. 1c). Our samples come from a ~2.3 km-high elevation profile extending over a horizontal distance of ~17 km along the Rio Tunuyan valley (Fig. 1c, 2 and S1 of Supplementary materials). AHe ages were obtained for 6 samples, in addition to ZHe ages for 4 of these samples. At least 4 and 3 single-grain measurements of apatite and zircon crystals, respectively, were dated for each sample. All AHe analyses were performed at the California Institute of Technology (Pasadena, CA, USA). ZHe dating was conducted at the University of Colorado (Boulder, CO, USA). Details about analytical procedures and sample analysis are reported in the supplementary materials. Representing average sample ages with their standard deviation may artificially minimize age dispersions. Therefore, we report in the various figures our AHe and ZHe ages in terms of single grain ages, sample median age and the overall obtained age interval for each sample. All sample locations, obtained grain ages and analytical results are reported in Tables S1 to S3 (Supplementary material).

## Thermochronology results

Our AHe ages are similar to or younger than the youngest ages of Hoke et al  $^{40}$  taken at the same elevations (Fig. 2a). Our results appear much better resolved than those of Hoke et al  $^{40}$  - with a dispersion of single grain ages of at most  $\sim 13.8$  Ma in the case of the sample collected at 4366 m -, which we interpret to result from our sampling of granitoids and careful selection of dated grains. Our single grain AHe ages range from  $5.0 \pm 0.4$  to  $26 \pm 0.9$  Ma, with median ages of 7.2 to 15.2 Ma increasing with altitude (Fig. 2b). All AHe ages are significantly younger that the crystallization age of the sampled plutons (Fig. 2a). Young and well-resolved ages imply that all samples were located significantly deeper than the PRZ for AHe when exhumation started. Given this, our AHe ages can be interpreted as exhumational ages and as indicating the time when each sample crossed the PRZ for AHe. Our AHe ages thus reflect Andean continuous exhumation of the Frontal Cordillera from at least  $\sim 12$ -14 Ma (as deduced from the youngest single grain AHe age of our highest sample) to  $\sim 4$ -6



**Figure 2:** Age-elevation plots of available thermochronological data. (a) (U-Th)/He apatite (AHe) and zircon (ZHe) cooling ages (data from Hoke et al <sup>40</sup> and this study with white and colored symbols, respectively) as a function of sample altitudes. Large symbols show median ages for each sample and smaller ones report the ages of each single grain or aliquot for a given sample. The overall age dispersion within each sample is represented by horizontal lines (following Gourbet et al <sup>52</sup>). All our data are provided in detail in Tables S1 to S3 (supplementary material). The pluton crystallization age is taken from published maps and data <sup>47,48</sup>. (b) Detail of our age-elevation profile for the 0-25 Ma time frame. All AHe ages are reported. The youngest single grain ZHe age of our lowest sample is also indicated. Exhumation of the Frontal Cordillera basement was already ongoing by ~12-14 Ma (as suggested by the youngest single grain AHe age of 13.0± 0.7 Ma of our highest sample) and started sometime after ~22 Ma (as derived from the youngest single grain ZHe age of 22.3± 0.2 Ma of our lowest sample). Minimum and most probable apparent exhumation rates as inferred from our data are reported. Top of low relief surface extracted from Hoke et al <sup>40</sup>.

Ma (as deduced from the youngest single grain AHe age of our lowest sample) (Fig. 2b). It follows that exhumation was already ongoing for some time when our highest sample crossed the PRZ for AHe: the age of this sample therefore provides a minimal estimate for the age of the onset of exhumation.

Our ZHe ages are systematically older than – and therefore consistent with - AHe ages at the same altitude (Fig. 2a). ZHe single grain ages from the 3 highest samples range between  $169.1 \pm 1.1$  and  $243.9 \pm 2.3$  Ma, close to - or slightly younger than - the Permo-Triassic crystallization age of the plutons, implying that these samples were likely shallower than the PRZ for ZHe when Andean exhumation initiated. In contrast, the lowermost sample yields significantly younger single grain ages, ranging from  $22.3 \pm 0.2$  to  $115.6 \pm 2.1$  Ma (Fig. 2a). This, together with the relatively large degree of age dispersion (Fig. 2a), suggest that this sample was located within the PRZ for ZHe when Andean exhumation started. In this case, the youngest ZHe single grain age of this sample could thus be close to the age of exhumation initiation, or at most provide a maximum upper bound on this age.

Our AHe and ZHe ages indicate that exhumation of the Frontal Cordillera basement was already

clearly ongoing by  $\sim$ 12-14 Ma (as derived from the youngest single grain AHe age of 13.0± 0.7 Ma of our highest sample), and that it started sometime between  $\sim$ 12-14 Ma and  $\sim$ 22 Ma (as derived from the youngest single grain ZHe age of 22.3± 0.2 Ma of our lowest sample) (Fig. 2b). More precisely, we discuss below the hypothesis that the youngest ZHe grain age in fact approximates the

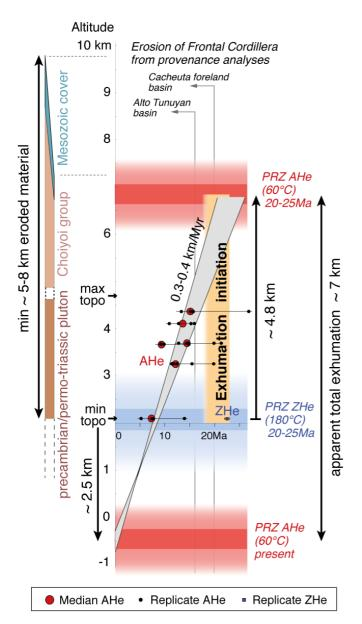


Figure 3: Interpreted apparent thermal and exhumation first-order history of the Frontal Cordillera basement at ~33.5°S based on our AHe and ZHe data (center), compared with geological constraints on exhumation (left) and with results on sedimentary provenance analyses of nearby basins 38,39 (top). See text for futher details, and Tables S2 and S3 (supplementary material) for details on the AHe and ZHe ages. PRZ: Partial Retention Zone; AHe and ZHe: apatite and zircon (U-Th)/He ages, respectively. Only average temperatures of ~60 and ~180 °C for the PRZs for AHe and ZHe, respectively, are considered in our first-order reasoning. This results in a simplification of their probable temperature intervals and associated crustal thicknesses, tentatively represented by the red and blue colored bands.

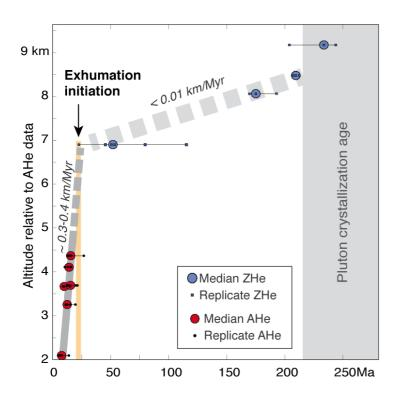
age of exhumation initiation by testing its consistency with AHe exhumation ages and published data on nearby syntectonic basins.

# Discussion: Exhumation and uplift of the Frontal Cordillera basement at ~33.5°S, and tectonic implications

Our interpretation in terms of age-elevation profile benefits from a significant vertical altitudinal extent (Fig. 2), but suffers from being collected over a quite large horizontal distance (~17km), as often in this type of studies (Fig. S1 in supplementary material). Over such distances and topographic lengthscales, low-temperature isotherms are deflected and only partially follow the topography. The bending of the ~60°C isotherm is expected to be of ~50% relative to topography, such that obtained AHe ages are closer to each other and actual exhumation rates are consequently ~50% of the obtained apparent rates <sup>46</sup>. On the other hand, we cannot discard the possibility that local relief increased over recent times, in particular in the glaciated valleys of the Southern Andes. Our youngest AHe age is too capture exhumation driven glaciations. However, changes in topographic relief after our samples crossed the PRZ for AHe may impact the apparent exhumation rate retrieved at the surface from our AHe ages. In this case, the apparent exhumation rate retrieved from our AHe ages could be a minimum of the actual rate <sup>45</sup>. These questions cannot be properly addressed without any further appropriate sampling and modeling. This is beyond the scope of this manuscript, and does not have implications on our interpretation in terms of onset of exhumation of the Frontal Cordillera. However, we emphasize that we are only capable of retrieving an apparent total exhumation and apparent exhumation rate from age-elevation profile. Our subsequent reasoning will therefore only be based on

apparent rates, and will accordingly consider our lowest sample as the reference for altitudes and exhumation (Fig. 3-4).

As already noted, our linear AHe age-elevation profile suggests continuous apparent exhumation from at least ~12-14 Ma to ~4-6 Ma (Fig. 2b). From this profile, we infer a minimum apparent exhumation rate of ~0.2 km/Myr and a preferred value of 0.3-0.4 km/Myr using a simple fit-by-eye to all AHe age intervals, from at least ~12-14 to ~4-6 Ma (Fig. 2b). The downward extrapolation of our apparent exhumation rate of ~0.3-0.4 km/Myr at depth suggests that a null AHe age is reached ~2.5 km below the modern river level, a depth consistent with the probable modern AHe PRZ when assuming a classical 25°C/km geotherm (Fig. 3). Furthermore, the large dispersion of ZHe ages of the lowermost sample, with single grain ages significantly younger than the crystallization age of the pluton (Fig. 2a), indicates that this sample was probably located within the PRZ for ZHe when exhumation started (Fig. 3). In this case, given the average temperature difference between both PRZs and a ~25°C/km geotherm, the AHe PRZ at the time of exhumation initiation would be presently ~4.8 km above our lowermost sample (Fig. 3). The upward extrapolation of our apparent exhumation rate suggests that this pre-exhumational AHe PRZ is intercepted at  $\sim 20-25$  Ma (Fig. 3), a time consistent with our former inference on the maximum age of exhumation initiation of ~22 Ma deduced from our youngest ZHe single grain age. Another way to illustrate this reasoning is to display our AHe and ZHe ages in an age-elevation plot with altitudes given relative to our AHe data, i.e. by shifting the ZHe data upwards by the assumed distance between the AHe and ZHe PRZs (here 4.8km for a ~25°C/km gradient and a ~120°C temperature difference between both PRZs) (Fig. 4).



**Figure 4:** Composite AHe and ZHe age-elevation profile, with altitudes given relative to the altitudes of our AHe data. Elevation of ZHe samples relative to AHe data are determined by considering classical values of 25 °C/km for the upper crustal geothermal gradient and of ~120 °C for the temperature difference between the PRZs for AHe and ZHe. This composite age-elevation plot illustrates a transition from slow crustal cooling to more rapid exhumational cooling by ~20-25 Ma.

Such representation classically allows for artificially considering data from various thermochronometers in a single thermochronometric system. With this representation, the change from slow crustal cooling to exhumational cooling at an apparent exhumation rate of ~0.3-0.4 km/Myr is clearly illustrated from the break in slope in the age-elevation profile at ~20-25 Ma (Fig. 4). This further supports the idea of exhumation initiation by ~20-25 Ma, ie by the time of ~22 Ma recorded by our youngest ZHe grain (Fig. 4).

Based on the AHe age-elevation profile and its extrapolation (Fig. 3-4), our newly acquired data are therefore consistent with overall continuous exhumation since its onset. We acknowledge that our reasoning using the AHe and ZHe PRZs may seem simplistic as we reduce these PRZs to their average temperatures of ~60 and ~180 °C, respectively (Fig. 3-4), and use here a classical value for the geotherm in the shallow upper crust. However, it should be viewed as a first-order test to verify the internal consistency of the data and interpretation. Our conclusions meet Hoke

et al <sup>40</sup>'s on the probable age for exhumation initiation. They differ however in that our better-resolved higher apparent exhumation rate does not require a recent (<10 Ma) acceleration of exhumation (Fig. 3).

Our results imply that total exhumation since its onset was not sufficient to exhume rocks with fully exhumational ZHe ages, i.e. rocks that were initially deeper than the former ZHe PRZ. This suggests an overall maximum apparent exhumation of ~7 km, consistent with what can be proposed by comparing the probable altitudes of the pre-exhumational and present-day AHe PRZs (Fig. 3). On the other hand, all our samples were collected in Permo-Triassic plutons intruding Precambrian rocks, which were likely initially buried under the ~2-4 km thick Permo-Triassic volcanic series of the Choiyoi group <sup>47</sup> and eventually under a thin Mesozoic cover (0.5-1 km thick, as extrapolated from Riesner et al. <sup>22</sup>). Given these geological constraints, the pre-Andean paleo-topography would be at the present-day altitude of at least ~7-10 km, implying a minimum apparent total exhumation of ~5-8 km with respect to our lowest sample (Fig. 3). These independent reasonings, either based on thermochronology or on geology, both confirm an apparent total exhumation of ~7 km. This value is significantly larger that the  $\leq 3$  km total exhumation proposed by Hoke et al. <sup>40</sup>, even though both Hoke et al <sup>40</sup>'s data and ours are overall consistent (Fig. 2a). We cannot discard the possibility that exhumation is lower where Hoke et al 40 collected their samples, 10-20 km kilometers further southwest along the western flank of the Frontal Cordillera (Fig. 1c). Exhumation may slightly vary laterally within the large-scale basement antiform of the Frontal Cordillera, but significant lateral variations in exhumation are not expected. Indeed reactivation of discrete basement faults during Andean deformation is probably limited <sup>22</sup>. Furthermore, both datasets are expected to record an overall similar cooling history since some of the highest samples of both sets are at a similar structural position within the mountain range (Fig. 1c) and have similar youngest ages (Fig 2a). Most importantly, the lower estimate of  $\leq 3$  km was based on the idea that the complex AHe age pattern of Hoke et al 40 reflected an exhumed AHe PRZ, an interpretation refuted by our better-resolved data (Fig. 2, 4). In addition, Hoke et al <sup>40</sup>'s former analysis also relied on interpreting high altitude (~4.5-5 km high) low-relief surfaces observed regionally (Fig. 1c and 2) as preserved relicts of a pre-Andean peneplain. However, the nature and origin of these surfaces has not yet been clearly investigated. We indeed note that the Tupungato geological map <sup>49</sup> reports "Plio-Quaternary alluvial deposits" on top of these surfaces. Recent work in contexts other than the Andes suggests that the meaning of similar surfaces may not be straightforward as low-relief landscapes may develop in situ by the disruption of the river network during and in response to ongoing tectonic deformation 50. In any case, our young and better-resolved AHe exhumational ages beneath these low-relief surfaces indicate that these morphological features are syn- (and not pre-) exhumational. Indeed, the ~500 m separating our highest AHe sample from these morphological features (Fig. 2b) are not sufficient to include the entire pre-Andean AHe PRZ as well as the few km of upper crust above it (Fig. 2b, 3).

Our data imply that the exhumation of the Frontal Cordillera at ~33.5°S has been overall continuous from at least ~12-14 Ma to ~4-6 Ma (Fig. 2b), and probably since its onset around ~20-25 Ma (Fig. 3-4). This is in accordance with the observation that the Frontal Cordillera has been a sedimentary source to the intra-mountainous basins located between the Principal and Frontal Cordilleras since ~16 Ma <sup>38</sup>, as well as for the Cacheuta eastern foreland basin since the first stages of foreland sedimentation at ~20 Ma <sup>39</sup> (Fig. 3). This indicates that the Frontal Cordillera basement has never been buried under a foreland basin during Andean deformation, a conclusion already reached by Hoke et al. <sup>40</sup> but contrary to classical tectonic interpretations (e.g. <sup>18,20,21,26,29</sup>). The continuity in the apparent basement exhumation over this time period also requires that the exhumation of the Frontal Cordillera has been sustained by tectonic uplift rather than related to the erosion of a pre-existing topographic high. We interpret our data as reflecting the early uplift of the

Frontal Cordillera at ~33.5°S, starting well before ~12-14 Ma and probably by ~20 Ma when combining sedimentary and thermochronological evidence for the exhumation of the Frontal Cordillera (Fig. 3), or slightly before in case of a delay in erosion following the onset of uplift.

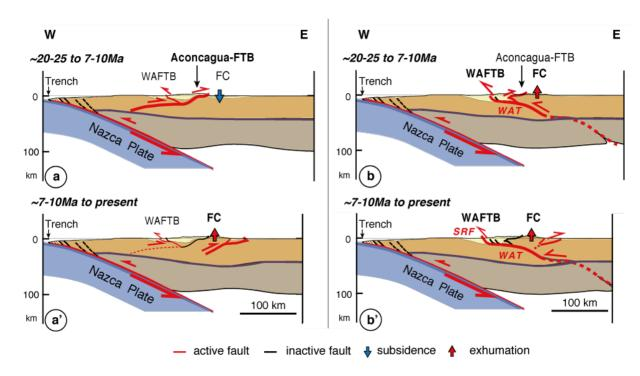


Figure 5: Schematic tectonic evolution of the Andes at ~33.5°S (cross-section located on Fig. 1b) and associated exhumation of the Frontal Cordillera, according to two conceptual models of this mountain range at this latitude. Moho geometry derived from published receiver functions 53. (left) Tectonic evolution of the Andes considering that deformation initiated on the east-vergent Aconcagua FTB (a) and then propagated east of the Frontal Cordillera (a') in an eastward sequential propagation of deformation (e.g. <sup>18-21,26,29</sup>). In this case uplift and exhumation of the Frontal Cordillera would be sustained by an east-vergent crustal-scale ramp, but would initiate by ~7-10 Ma, ie much later than documented by thermochronology (40; this study) and provenance studies of nearby sedimentary basins <sup>38,39</sup>. (right) Tectonic evolution of the Andes considering that deformation is primarily sustained along a west-vergent crustal-scale basal detachment termed the West Andean Thrust (WAT) <sup>22,23</sup>. Deformation on the WAT has been proposed to initiate by ~20-25 Ma (b) (e.g. <sup>22</sup>), in accordance with the here documented onset of exhumation and uplift of the Frontal Cordillera. Uplift and exhumation of the Frontal Cordillera would have been sustained to present-day by a crustal-scale ramp of the WAT that transfers slip westward to the West Andean FTB along the western front of the Andes (b'). SRF: San Ramon Fault; WAT: West Andean Thrust; Aconcagua FTB: Aconcagua foldand-thrust belt; WAFTB: West Andean fold-and-thrust belt; FC: Frontal Cordillera...

Given the large scale of the Frontal Cordillera basement culmination at ~33.5°S (Fig. 1c), its exhumation and uplift needs to be sustained by slip on a crustal-scale thrust ramp at depth. Presently, such structure is proposed by various structural cross-sections of the Andes at this latitude. These structural interpretations can be simplified into two main conceptual views (Fig. 5). On one side, most models propose two main east-vergent crustal-scale ramps, one connected to the emblematic Aconcagua FTB, the other at depth beneath the Frontal Cordillera (Fig 5a-a'). It is suggested that deformation initiated on the east-vergent Aconcagua FTB (Fig. 5a). There is geological evidence that this fold-and-thrust belt has been active from at least ~17-18 Ma to ~9 Ma (e.g. <sup>22</sup> and references therein). It is proposed that deformation subsequently propagated east and beneath the Frontal Cordillera by ~7-10 Ma, in a sequential eastward propagation of deformation (e.g. <sup>18-21,26,29</sup>) (Fig.

5a'). These models imply that during the progressive formation of the Aconcagua FTB, the Frontal Cordillera basement was in the undeformed footwall or foreland of this fold-and-thrust belt, thus underthrust, downflexed and eventually buried beneath an eastern foreland basin. This is in clear contradiction with the ongoing exhumation of the Frontal Cordillera at the same time as documented by thermochronological data (40; this work), as well as by that on sedimentary provenances of nearby basins <sup>38,39</sup>. Alternatively, a latest structural model proposes a west-vergent crustal-scale ramp beneath the Frontal Cordillera that connects at shallow depth with the West Andean FTB along the western flank of the mountain belt <sup>22,23</sup> (Fig. 5b-b'). Such basement structure beneath the orogen is termed the West Andean Thrust (WAT). This model suggests that protracted westward motion on the WAT has sustained continuous uplift of the Frontal Cordillera, coeval with the westward propagating deformation within the West Andean FTB <sup>22,23</sup> (Fig. 5b-b'). Deformation within the West Andean FTB is documented to have initiated by ~20-25 Ma (Fig. 5b) and to be still active <sup>33</sup>, as illustrated by the presently active most frontal San Ramon Fault east of Santiago de Chile 34 (Fig. 5b'). In this model, the concomitant Aconcagua FTB is interpreted as a secondary shallow roof structure, passively back-thrusted over the uplifting Frontal Cordillera basement <sup>22</sup> (Fig. 5b). This recent structural model of the Andes at ~33-33.5°S is compatible with an early onset of uplift of the Frontal Cordillera by ~20 Ma, together with its probable continuous exhumation and uplift since then (Fig. 5b-b').

#### Conclusion

In this study, we provide new low-temperature thermochronological data along an elevation profile within the core of the Frontal Cordillera basement at ~33.5°S. Total apparent exhumation has remained limited to ~7 km, allowing for keeping a record of the probable earlier stages of exhumation in the ZHe thermochronometric system. We show that the exhumation of the Frontal Cordillera basement initiated well before ~12-14 Ma, and most probably by ~20 Ma. Because the apparent exhumation of this large-scale basement antiform appears overall continuous over time, we propose that it has been sustained by tectonic uplift related to slip on a crustal-scale ramp. Existing models of the Andes at ~33-33.5°S are discussed in light of these findings and we find that only the most recent models implying an initial westward basement vergence of the Andes at these latitudes <sup>22,23</sup> are consistent with our data on the exhumation of the Frontal Cordillera. At a larger scale, an overall westward basement vergence of the Andes at ~33.5°S would also fit to the first-order the documented westward aging of low-temperature thermochronological ages within the Principal Cordillera further west <sup>51</sup>. Future modeling of the thermochronologic data is therefore needed to further quantitatively explore the existing structural models of the Southern Central Andes (~33.5°S).

# **Acknowledgments**

Work supported by a PhD grant to MR from the French Ministry of Higher Education and Research, and funded by ANR project MegaChile (grant ANR-12-BS06-0004-02) and LABEX project UnivEarthS (Sorbonne Paris Cité, WP 1). All AHe analyses were performed at the Geological and Planetary Science Department of the California Institute of Technology (Pasadena, CA, USA). ZHe dating was conducted at the Geological Sciences Department of the University of Colorado (Boulder, CO, USA). We thank K. Farley, R. Flowers, L. Hedges and J. Metcalf for the picking and (U-Th)/He dating. M. Lefevre is also thanked for her contribution during fieldwork, and T. Shreve for reading the manuscript. This manuscript also benefitted from the comments of A. Margirier, P. Reiners and N. McQuarrie on an earlier version, as well as from four anonymous reviewers. This is IPGP contribution number \*\*\*\*

# **Author Contribution Statement.**

MR, MS and RL wrote the main manuscript text. All figures were prepared by MR. MR, RL and DC participated to sampling in the field. All authors contributed to the science and reviewed the manuscript.

## **Competing Interests**

The authors declare no competing interests.

# **Data availability**

All data used in this study are available from the supplementary information files (location of samples and details on (U-Th)/He analyses in Tables S1 to S3) and from cited references ((U-Th)/He ages from Hoke et al. <sup>40</sup>)

### References

- Gunther, E. & Reutter, A. Evolutionary cycles during the Andean orogeny: repeated slab breakoff and flat subduction? *Terra Nova* **14**, 49-55 (2002).
- 2 Ramos, V. & Folguera, A. Andean flat-slab subduction through time. *Geological Society London Special Publications* **327**, 31-54 (2009).
- Capitanio, F. A., Faccenna, C., Zlotnik, S. & Stegman, D. R. Subduction dynamics and the origin of Andean orogeny and the Bolivian orocline. *Nature* **480**, 83-86, doi:10.1038/nature10596 (2011).
- Schellart, W. P., Freeman, J., Stegman, D. R., Moresi, L. & May, D. Evolution and diversity of subduction zones controlled by slab width. *Nature* **446**, 308-311, doi:10.1038/nature05615 (2007).
- 5 Russo, R. M. & Silver, P. G. Cordillera formation, mantle dynamics, and the Wilson cycle. *Geology* **24**, 511-514 (1996).
- Faccenna, C., Oncken, O., Holt, A. F. & Becker, T. W. Initiation of the Andean orogeny by lower mantle subduction. *Earth and Planetary Science Letters* **463**, 189-201 (2017).
- Horton, B. K. Tectonic regimes of the central and southern Andes: Responses to variations in plate coupling during subduction. *Tectonics* **37**, doi:10.1002/2017TC004624 (2018).
- 8 Ramos, V. A., Zapata, T., Cristallini, E. & Introcaso, A. in *Thrust Tectonics and Hydrocarbon Systems* Vol. 82 (ed K. R. McClay) 30-50 (American Association of Petroleum Geology, 2004).
- 9 Kley, J., Monaldi, C. & Salfity, J. Along-strike segmentation of the Andean foreland: causes and consequences. *Tectonophysics*. **301**, 75-94 (1999).
- 10 Charrier, R., Pinto, L. & Rodríguez, M. P. Tectonostratigraphic evolution of the Andean orogen in Chile. *The Geology of Chile*, 21-114 (2007).
- Yáñez, G. & Cembrano, J. Role of viscous plate coupling in the late Tertiary Andean tectonics. *Journal of Geophysical Research* **109**, doi:10.1029/2003JB002494 (2004).
- Armijo, R., Lacassin, R., Coudurier-Curveur, A. & Carrizo, D. Coupled tectonic evolution of Andean orogeny and global climate. *Earth-Science Reviews* **143**, 1-35 (2015).
- Barnes, J. B. & Ehlers, T. A. End member models for Andean Plateau uplift. . *Earth-Science Reviews* **97**, 105-132, doi:10.1016/j.earscirev.2009.08.003 (2009).
- Oncken, O., Kley, J., Elger, K., Victor, P. & Schemmann, K. in *The Andes, Active Subduction Orogeny* (ed O. Oncken) 3-27 (Springer, 2006).

- Elger, K., Oncken, O. & Glodny, J. Plateau-style accumulation of deformation: Southern Altiplano. *Tectonics* **24**, doi:10.1029/2004TC001675 (2005).
- Mcquarrie, N. The kinematic history of the central Andean fold-thrust belt, Bolivia: Implications for building a high plateau. *Bulletin of the Geological Society of America* **114**, 950-963 (2002).
- Mcquarrie, N., Horton, B. K., Zandt, G., Beck, S. & DeCelles, P. G. Lithospheric evolution of the Andean fold–thrust belt, Bolivia, and the origin of the central Andean Plateau. *Tectonophysics*. **399**, 15-37 (2005).
- Farías, M. *et al.* Crustal-scale structural architecture of the central Chile Andes based on 3D seismic tomography, seismicity, and surface geology: Implications for mountain building in subduction zones. *Tectonics* **29**, TC3006 (2010).
- Giambiagi, L., Mescua, J., Bechis, F., Tassara, A. & Hoke, G. Thrust belts of the southern Central Andes: Alongstrike variations in shortening, topography, crustal geometry, and denudation. *Geological Society of America Bulletin* **124**, 1339-1351, doi:10.1130/B30609.1 (2012).
- Giambiagi, L. & Ramos, V. Structural evolution of the andes in a transitional zone between flat and normal subduction (33°30'-33°45's), Argentina and Chile. *Journal of South American Earth Sciences* **15**, 101-116 (2002).
- Giambiagi, L. *et al*. Evolution of shallow and deep structures along the Maipo-Tunuyan transect (33 40'S): from the Pacific coast to the Andean foreland. *Geological Society London Special Publications*, doi:10.1144/SP399.14 (2014).
- Riesner, M., Lacassin, R., Simoes, M., Carrizo, D. & Armijo, R. Revisiting the crustal structure and kinematics of the Central Andes at 33.5°S: implications for the mechanics of Andean mountain-building. *Tectonics*, doi: 10.1002/2017TC004513 (2018).
- Armijo, R. *et al*. The West Andean thrust, the San Ramon Fault, and the seismic hazard for Santiago, Chile. *Tectonics* **29**, doi:10.1029/2008TC002427 (2010).
- Charrier, R. *et al*. Evidence for Cenozoic extensional basin development and tectonic inversion south of the flatslab segment, southern Central Andes, Chile (33°–36°S.L.). *Journal of South American Earth Sciences* **15**, 117-139, doi:10.1016/S0895-9811(02)00009-3 (2002).
- Cegarra, M. & Ramos, V. A. in *Geología de la región del Aconcagua*, provincias de San Juan y Mendoza Vol.
  (ed V. A. Ramos) 387-422 (Subsecretaría de Minería de la Nación, Dirección Nacional del Servicio Geológico, 1996).
- Giambiagi, L. B., Ramos, V. A., Godoy, E., Alvarez, P. P. & Orts, S. Cenozoic deformation and tectonic style of the andes, between 33 and 34 south latitude. *Tectonics* **22**, 4 (2003).
- Hilley, G. E., Strecker, M. R. & Ramos, V. A. Growth and erosion of fold-and-thrust belts with an application to the Aconcagua fold-and-thrust belt, Argentina. *Journal of Geophysical Research* **109**, doi:10.1029/2002JB002282 (2004).
- Ramos, V. in *Processes in continental lithospheric deformation* Vol. 218 (eds S. Clark & D. Burchfiel) 31-54 (Geological Society of America, 1988).
- Ramos, V., Cegarra, M. L. & Cristallini, E. Cenozoic tectonics of the high Andes of west central Argentina (30°–36°S latitude). *Tectonophysics*. **259**, 185-200, doi:10.1016/0040-1951%20(95)00064-X (1996).
- Thiele, R. (Instituto de Investigaciones Geologicas, Santiago, Chili, 1980).
- Gregori, D. A., Fernández-Turiel, J. L., López-Soler, A. & Petford, N. Geochemistry of Upper Palaeozoic-Lower Triassic granitoids of the central Frontal Cordillera (33°100–33°450), Argentina. *Journal of South American Earth Sciences* **9**, 141-151 (1996).
- Heredia, N., Farias, P., García Sansegundo, J. & Giambiagi, L. The basement of the Andean Frontal Cordillera in the Cordón del Plata (Mendoza, Argentina): Geodynamic evolution. *Andean Geology* **39**, 242-257 (2012).
- Riesner, M. *et al.* Kinematics of the active West Andean fold-and-thrust belt (Central Chile): structure and long-term shortening rate. *Tectonics* **36**, doi:10.1002/2016TC004269. (2017).
- Vargas, G. *et al.* Probing large intraplate earthquakes at the west flank of the Andes. *Geology* **42**, 1083-1086, doi:10.1130/G35741.1 (2014).
- Giambiagi, L., Mescua, J., Bechis, F., Martínez, A. & Folguera, A. Pre-andean deformation of the Precordillera southern sector, southern central Andes. *Geosphere* **7**, 219-239 (2011).
- Boyer, S. E. & Elliott, D. Thrust Systems. *American Association of Petroleum Geologiy Bulletin* **66**, 1196-1230 (1982).
- 37 McClay, K. & Whitehouse, P. S. Analog modeling of doubly vergent thrust wedges. *American Association of Petroleum Geology Memoir* **82**, 184-206 (2004).

- Porras, H., Pinto, L., Tunik, M., Giambiagi, L. & Deckart, K. Provenance of the Miocene Alto Tunuyán basin (33°40' S, Argentina) and its implications for the evolution of the Andean range: Insights from petrography and U–Pb La–ICPMS zircon ages. *Tectonophysics*. **690**, 298-317 (2016).
- Buelow, E. K. *et al.* Sedimentologic and stratigraphic evolution of the Cacheuta basin: Constraints on the development of the Miocene retroarc foreland basin, south-central Andes. *Lithosphere* **10**, 366-391, doi: 10.1130/L709.1 (2018).
- Hoke, G. D. et al. in Geodynamic Processes in the Andes of Central Chile and Argentina Vol. 399 (eds S. A. Sepúlveda et al.) (Geological Society, 2014).
- Braun, J., Van der Beek, P. & Batt, G. *Quantitative thermochronology: numerical methods for the interpretation of thermochronological data*. (Cambridge University Press., 2006).
- Farley, K. A. (U-Th)/He dating: Techniques, calibrations, and applications. *Reviews in Mineralogy and Geochemistry* **47**, 819–844. (2002).
- Reiners, P. W., Spell, T. L., Nicolescu, S. & Zanetti, K. A. Zircon (U-Th)/He thermochronometry: He diffusion and comparisons with 40Ar/39Ar dating. *Geochimica et Cosmochimica Acta* **68**, 1857-1887 (2004).
- Reiners, P. W. & Brandon, M. T. Using thermochronology to understand orogenic erosion. *Annual Review of Earth and Planetary Sciences* **34**, 419-466, doi:10.1146/annurev.earth.34.031405.125202 (2006).
- Braun, J. Quantifying the effect of recent relief changes on age–elevation relationships. *Earth and Planetary Science Letters* **200**, 331-343, doi:10.1016/S0012-821X(02)00638-6 (2002).
- Reiners, P. W. *et al.* Post-orogenic evolution of the Dabie Shan, eastern China, from (U-Th)/He and fission-track thermochronology. *American Journal of Science* **303**, 489-518, doi:10.2475/ajs.303.6.489 (2003).
- 47 Martínez, A. & Giambiagi, L. Evolución petrológica y geoquímica del magmatismo bimodal Permo-Triásico del grupo Choiyoi en el Cordón del Portillo, Mendoza, Argentina. *Trabajos de geología* **30** (2010).
- Gregori, D. & Benedini, L. The Cordon del Portillo Permian magmatism, Mendoza, Argentina, plutonic and volcanic sequences at the western margin of Gondwana. *Journal of South American Earth Sciences* **42**, 61-73, doi:10.1016/j.jsames.2012.07.010 (2013).
- 49 SEGEMAR. (Instituto de Geología y Recursos Minerales, Servicio Geológico Minero Argentino, Buenos Aires, 2010).
- Yang, R., Willett, S. D. & Goren, L. In situ low-relief landscape formation as a result of river network disruption. *Nature* **520**, doi:10.1038/nature14354 (2015).
- Farias, M. *et al.* Late Miocene high and rapid surface uplift and its erosional response in the Andes of central Chile (33°–35°S). *Tectonics* **27**, TC1005, doi:10.1029/2006TC002046 (2008).
- Gourbet, L. *et al.* River network evolution as a major control for orogenic exhumation: Case study from the western Tibetan plateau. *Earth and Planetary Science Letters* **456**, 168-181, doi:10.1016/j.epsl.2016.09.037 (2016).
- Gans, C. R. *et al.* Continental and oceanic crustal structure of the Pampean flat slab region, western Argentina, using receiver function analysis: New high-resolution results. *Geophysical Journal International* **186**, 45-58, doi:10.1111/j.1365-246X.2011.05023.x (2011).